International Civil Aviation Organization



Guidelines for the Implementation of OPMET Data Exchange using IWXXM in the AFI Region

First Edition - 2020

PREPARED BY THE ESAF and WACAF REGIONAL OFFICES OF ICAO

EDITION DATE 06/10/2020

CONTENTS

PREPARED BY THE ESAF AND WACAF REGIONAL OFFICES OF ICAO EDITION DATE 06/10/2020

TAE	TABLE of CONTENTS1			
TAE	BLE of I	FIGURES	3	
1 Introduction				
	1.1 Purp	oose	4	
	1.2 Bac	kground	4	
	1.3 Inte	ended Audience	5	
2 Ci	urrent	Operations and Capabilities	5	
	2.1 Cur	rent Capabilities	5	
	2.2 Data	a Producer/Originating Unit	5	
	2.3 Data	a Aggregator	5	
	2.4 Data	a Switch	5	
	2.5 Nati	ional OPMET Centre (NOC)	5	
	2.6 Reg	ional OPMET Centre (ROC)	6	
	2.7 Inte	erregional OPMET Gateway (IROG)	6	
	2.8 Inte	ernational OPMET Databank	6	
3In	clusio	n of IWXXM within ICAO Annex 3	7	
4 Pr	opose	d service concept	7	
4.1		Operating principles	7	
4.1	.1	Managing the transition	7	
	4.1.2	Variances to the IWXXM Model	8	
	4.1.3	Translation	8	
	4.1.4	Data collection	8	
	4.1.5	Transmission & Routing	9	
	4.1.6	Compliance Testing	9	
	4.1.7	Databank	9	
	4.1.8	Aeronautical Information Metadata	10	
5 Fu	unction	al requirements - Framework	11	
	5.1 Fun	ctionalities definitions	12	
	5.1.1	Data Producer/Originating Unit	12	
	5.1.2	55 5	12	
	5.1.3		13	
	5.1.4		14	
	5.1.5		16	
	5.2 Reg	ional Centres Definitions	19	

5.2.1	National OPMET Centre (NOC)	19
5.2.2	Regional OPMET Centre (ROC)	19
5.2.3	Interregional OPMET Gateway (IROG)	19
5.2.4	Regional OPMET Databank	19
6 Generatio	on and use of IWXXM	21
6.1 Oper	ational Status Indicator (PermissableUsage)	21
6.1.1	Definition of Operational and Non-Operational messages	21
6.1.2	Technical Detail on the Operational Status Indicator	22
6.2 Translating TAC to IWXXM		
6.2.1	Pre-requisites for Translation Centres	23
6.2.2	Data Validation	24
6.2.3	Incomplete (Partial) Translation	24
6.2.4	Monitoring Functions	25
6.2.5	Validation of the Translator	25
6.2.6	Commencement of Translation Services	25
6.2.7	Translation Agreement	26
7 Requirem	ents to Transition	26
7.1 Pha s	e 1 Pre–Requisites to Transition	26
7.1.1	Managing the transition	27
7.1.2	Documentation	27
7.1.3	Processes	27
7.2 Pha s	e 2 From Nov 2016 until applicability date	28
7.2.1	Operations	28
7.2.2	Processes	29
7.3 Phas	e 3 After applicability date	31
8 Data Vali	dation and Statistics	32
8.1 IWXX	M Validation Statistics to be Gathered by ROCs an RODBs	32
	-	32
8.1.1	Data and Type of Data	32 33
	-	33
8.1.1 8.1.2 8.1.3	Data and Type of Data Proposed Statistics	-

TABLE of FIGURES

Figure 1: Comparison of IWXXM and TAC Producers	
Figure 2: Data aggregation	
Figure 3: Data Translator generating IWXXM from TAC	
Figure 4: Example of showing the aggregation of TAC and IWXXM data	
Figure 5: The implementation of a combined TAC & IWXXM Databank	
Figure 6: Phase 2, interregional exchange of OPMET with Region 2 (IWXXM &	TAC
capable) and Region 3 (TAC capable)	

1 Introduction

1.1 Purpose

The main intention of this document is to describe the activities relating to the transition of intraand interregional operational meteorological (OPMET) data exchange until 2020 and operational exchange beyond. During this period the amendments to ICAO Annex 3, *Meteorological Service for International Air Navigation*, requiring this transition towards digital data exchange will become applicable for the international exchange of OPMET data.

1.2 Background

The bilateral exchange of IWXXM (ICAO Meteorological Information Exchange Model) based information was introduced in November 2013 through amendment 76 to ICAO Annex 3, enabling States to exchange their OPMET data not only in TAC (Traditional Alphanumeric Code form) but also in Extensible Mark-up Language (XML) and more precisely geography markup language (GML).

This represented the start of a significant change from the provision and exchange of textual OPMET data towards a digital environment supporting the ICAO Global Air Navigation Plan (GANP) and transition towards a SWIM (System Wide Information Management) environment.

Since their inception, OPMET data has been promulgated systems with the data products initially designed to be human readable. Due to bandwidth limitations, these products are highly compact to facilitate a regular and efficient flow of data.

The exchange of IWXXM information became a recommendation through Amendment 77 to ICAO Annex 3 from November 2016, with some States exchanging digital products (IWXXM) from early 2017. The exchange of IWXXM will be a standard from November 2020, as indicated in Amendment 78 to ICAO Annex 3.

The use of OPMET in a TAC format presents an obstacle to the digital use of the data as it often contains typographical errors, is poorly structured and lacks validation. This makes the handling of global data difficult to use correctly and expensive to maintain. These significant difficulties have been highlighted during past code changes. The coding practices in text form also presents an obstacle to efficient automation as State coding exceptions are commonly used.

IWXXM represents the first step to move to an environment where the systems handling this data can make more use of standard applications and techniques. The development of new systems which provide and support digital OPMET requires initial investment but the use of enabling data exchange standards for other domains such as AIXM (Aeronautical Information Exchange Model) and FIXM (Flight Information eXchange Model) along with IWXXM will lead to cost reduction due to the implementation of widely used data modelling techniques including OGC (Open Geospatial Consortium) segments. Consequently, users are presented with opportunities to create new products at lower cost by fusing this data.

It is essential that the transition towards the use of IWXXM is adequately planned and equipped to make reliable data sets available to users for exploitation as soon as possible at a Regional and a Global scale. This guidance document provides elements and steps for consideration in achieving that

aim by defining common definitions and concepts, as well as structured phases to be implemented in relation to the International exchange of OPMET data.

1.3 Intended Audience

This document is intended to be used by centres considering being involved in the exchange of IWXXM data, both within a region and inter-regionally.

2 Current Operations and Capabilities

2.1 Current Capabilities

The current capabilities are dedicated to Traditional Alphanumeric Code (TAC) data exchange, via the Aeronautical Fixed Service (AFS), primarily the aeronautical fixed telecommunications network through AFTN and AMHS protocols, SADIS and WIFS.

AMHS provides a mechanism for the exchange of IWXXM information as attachments by utilising the AMHS File Transfer Body Part (FTBP) feature over the AFS.

2.2 Data Producer/Originating Unit

The TAC Data Producer provides TAC data only.

2.3 Data Aggregator

The function of the Data Aggregator is to take individual TAC reports, perform limited data validation and aggregates them into bulletins. Bulletins shall consist of one or more reports of the same type (e.g. METAR).

2.4 Data Switch

A Data Switch will route the data according to the WMO abbreviated header structure, TTAAiiCCCC, of the bulletin. The bulletin header fulfils the regulations described in WMO doc No 386, *Manual on the Global Telecommunication System*.

2.5 National OPMET Centre (NOC)

The role of the NOC is to collect and validate all - international required OPMET messages – required AOP and agreed exchanged non AOP - (refer to the Regional (electronic) Air Navigation Plans for AOP) generated by all originating units within a State, to compile national data into bulletins and to distribute them internationally according to the regional distribution schema.

- A NOC should perform the following functions:
 - Data Aggregator;
 - Data Validator; and
 - Data Switch.

2.6 Regional OPMET Centre (ROC)

A ROC is responsible for the collection from NOCs and validation of all required AOP and agreed exchanged non AOP OPMET data in its area of responsibility (AoR) according to the regional distribution schema.

Each ROC is responsible for the collection of all required OPMET data and agreed exchanged non AOP OPMET data from the other ROCs in the region and the dissemination to the other ROCs of these data from its AoR.

A ROC should perform the following functions:

- Data Aggregator; and
- Data Switch.

2.7 Interregional OPMET Gateway (IROG)

An IROG is responsible for the collection of all required OPMET data and agreed non AOP exchanged OPMET data from its interregional area(s) of responsibility (IAOR) and its dissemination to the ROCs in its region.

Furthermore, the IROGs are responsible for collection and dissemination of their region's required AOP and agreed non AOP exchanged OPMET data to their partner IROGs.

The IROG is responsible for the validation of the bulletins sent to the IROGs of its IAoR and received from their IAoR.

For TAC data exchange, an IROG should perform the following functions:

- Data Aggregator; and
- Data Switch.

2.8 International OPMET Databank

An International OPMET Databank provides the capability for users to interrogate TAC data through the AFTN or AMHS. In some regions the databank is known as a Regional OPMET Databank (RODB).

Operational principles:

- OPMET Databank Requests
- Requests for TAC data can be sent via the AFS using AFTN or AMHS. These requests work as described in current Regional OPMET Data Bank (RODB) Interface Control Documents (ICD).
- \circ $\,$ The above example describes the syntax of TAC requests:
 - "RQM/" is used as the start of the query
 - only the T₁T₂ message types defined by the World Meteorological Organization (WMO) are allowed

For example: RQM/SALOWW/WSEBBR/WSLFFF=

• the request is sent to the AFTN address of the International Databank

- OPMET Databank Replies
- Replies to TAC requests are described in the current RODB Interface Control Documents.
- Reply reports of a request will be aggregated into one or more messages, according to the same rules used by the Data Aggregators, e.g. no mixing of message types in one file.
- The RODB Interface Control Documents should specify a set of standardized information & error replies, specifically when the required data are not defined (example: request for a SIGMET with a wrong location indicator)

3 Inclusion of IWXXM within ICAO Annex 3

ICAO Annex 3 defines what IWXXM capability is required at different time frames. These capabilities can also be considered in context of the ICAO SWIM-concept (Doc 10039, *Manual on System Wide Information Management (SWIM) Concept*).

The Amendment 78 to Annex 3 introduced the requirement for the international exchange of the METAR/SPECI, TAF, AIRMET, SIGMET, VAA and TCA XMLformatted messages as a standard with effect from November 2020. In addition, Space Weather Advisories in XML format are a recommended practice and a standard from 2019 and 2020, respectively.

<u>Note:</u> The initial intention of this Guidelines document is not to define Net Centric services but to provide guidance for a swift transition to IWXXM implementation as a first step towards SWIM.

4 Proposed service concept

4.1 Operating principles

This section outlines the general principles for transitioning the international exchange of OPMET data. These principles are still based on continued use of the WMO abbreviated header structure and all participating States using the ICAO Extended AMHS. The intention is to support the different identified phases that will lead to a managed IWXXM based international exchange of METAR/SPECI, TAF, TCA, VAA, AIRMET and SIGMET, Space Weather data by the Amendment 78 to Annex 3 applicability date.

4.1.1 Managing the transition

A group responsible for managing the transition will be identified in AFI and preferably in each ICAO region for the necessary intra- and inter-regional coordination and should be guided by a global ICAO body with the support of WMO.

It is assumed that different regions will progress at different rates. It is necessary to create a plan that facilitates this different implementation pace.

The Meteorological Panel (METP) Working Group on Meteorological Information Exchange (WG-MIE) has developed a global Guidelines document to assist all ICAO regions with the transition to IWXXM exchange. Each ICAO region may also establish a regional version of the document to provide regional information and references but it is important that this should maintain alignment to the global guidelines to ensure the inter-regional exchange is not affected. To simplify management of both the global and regional documentation, regions are encouraged to only modify or add appendices.

One example of regional information would be tests for National OPMET Centres for exchanging IWXXM via the Aeronautical Fixed Service using AMHS with FTBP and AMHS profile for IWXXM data, as referred in Attachment A of this document.

<u>Note</u>: Groups such as the APIRG IIMSG MET Project 1, Data Management Group for EUR, the Bulletin Management Group for MID and the Meteorological Information Exchange working group (MET/IE) for APAC could be the right groups to manage this transition (or equivalent groups in other regions). Where AMHS is being used, close cooperation with the State COM Centre is advised to assure an efficient management of AMHS links and interconnections between adjacent regions.

4.1.2 Variances to the IWXXM Model

National Extensions (such as remark sections) could only be supported when accompanied by necessary XML tags and in a globally agreed standard way. The international exchange of these national extensions will only be supported for data fully compliant to the IWXXM model and abuse of extensions must be prevented.

<u>Note</u>: The term "IWXXM model" should here be understood as the XML schema including all necessary GML components (including metadata) necessary for the exchange of IWXXM data. The use of extensions within the IWXXM is discouraged and should only be utilised where absolutely necessary.

4.1.3 Translation

States will be required to produce IWXXM data in addition to TAC data for international exchange from November 2020. Generating both formats will help minimize, as much as possible, the translation between formats. It will also avoid operational translation/conversion from IWXXM to TAC for and onward forwarding, as the bi-directional conversion will not necessary result in the same TAC.

Where a translation from TAC to IWXXM is necessary and conducted, the translation centre and date/time of when the translation occurred will be identified within the XML message (refer to section 6.3).

4.1.4 Data collection

When creating a feature collection of the same type of IWXXM data (e.g. METAR), further named as "bulletin", the aggregating centre identifier and date/time group of when the collection was

created will be indicated within the XML message. The aggregating centre metadata will be defined as part of a globally accepted GML/XML model.

Only regular reports (e.g. METAR and TAF) will be aggregated. Non regular reports (e.g. SIGMET, SPECI, AIRMET and VAA) will NOT be aggregated.

A single bulletin will only contain TAC or XML, never both.

A single file will contain only one bulletin.

4.1.5 Transmission & Routing

Given the size and character set of IWXXM messages, it will not be possible for these messages to be transmitted via AFTN. The file containing the bulletin will be compressed and FTBP (File Transfer Body Part) under Extended AMHS (ATS Message Handling System) will be used to exchange IWXXM data internationally through the AFS.

The principles of exchanging IWXXM data on AMHS are further described in section **5.1.4** but, in general, rules close to the ones governing the TAC transmission are applied.

The WMO abbreviated header structure (TTAAiiCCCC) is part of the filename of the FTBP and used as data identifier. The routing of IWXXM messages should associate this data identifier with AMHS address(es) that the message should be sent to.

As a file name extension, the gzip (.gz) suffix will be used to identify a compressed file containing meteorological data.

<u>Note</u>: The number of FTBPs and the maximum message size are subject to the AMHS specifications and recipients User Capabilities. It would be highly desirable to have a common agreed maximum limit size for AMHS messages between all ICAO regions. A total size of AMHS message (including FTBP) up to 4MB should be considered, as already defined in some regions. The available network path between the Originator and Recipient must be completely AMHS with FTBP support for successful message delivery. It does not necessarily require each COM Centre in the path to operate AMHS in Extended Services to relay an AMHS message with FTBP. To ensure that delivery is within the capabilities of the recipient, it is advised that the User Capabilities are coordinated before the establishment of regular communications. In some regions, this information may be available through Directory Services (X.500/EDS). The available bandwidth for each 'hop' in the network should be considered by COM Centres when switching to AMHS FTBP operations.

4.1.6 Compliance Testing

IWXXM compliance testing platforms or software will be made available in order to allow States to test the compliance of their XML data to the IWXXM model before operational international exchange. This is meant to assure that the future internationally disseminated data are operationally usable.

4.1.7 International OPMET Databank

In order to allow IWXXM data retrieval from International OPMET Databanks, a standard set of queries for IWXXM data will also need to be developed, agreed and documented. An Interface Control Document will be provided to describe the query structure, structure of the answer(s) and bulletin header(s) to be used by the International Databank, as well as all other information necessary for the automatic use of the query answers. The initial interface for ad hoc requests for IWXXM data will follow similar rules as the TAC-requests (refer to section 5.1.5). It is expected that the range of queries and the method of access will become more extensive as we migrate into a SWIM environment.

4.1.8 Aeronautical Information Metadata

The Aeronautical Information metadata are part of the XML model and should be transported by the IWXXM data by means of an external reference to AIXM.

The metadata is additional information relevant to the type of the aeronautical information object i.e. an airport, a FIR. A challenge resides in getting the correct state of this aeronautical information, especially for centres that will perform translation from TAC to XML that will require this. Therefore, obtaining this from an authorized source (details to be determined) is implied, in order to provide the right piece of information that characterizes the data (e.g. for a METAR, which airport location indicator and official name, its altitude, longitude, latitude etc ...).

The access to aeronautical metadata should be better provided by a link to the AIXM model, therefore avoiding possible inconsistencies between the transported metadata inside the IWXXM data and the current status of this aeronautical information as part of the AIXM model.

5 Functional requirements - Framework

This section is intended to describe the generalized elements which can be used to establish a framework for the exchange of IWXXM data, both intraregionally and interregionally. One key aspect is, that the framework needs to be flexible to permit development of an intra-regional structure suitable to the requirements, but at the same time allowing establishment of controlled and coordinated exchange between regions.

The framework is organized into a basic set of functions/type of operations as described in section 5.1. A list of requirements that should be met to carry out each respective function as well as illustrations on how these functions may be performed/combined are provided in the same section.

In section 5.2, more complex regional entities which comprise some of the above functions are described.

5.1 Functionalities definitions

5.1.1 Data Producer/Originating Unit

TAC Data Producer

This producer provides TAC data only.

IWXXM Data Producer

In line with the stated assumptions, this producer provides information in both TAC (until no longer requested in Annex3) and IWXXM forms.

The Data Producer-function may be performed by an aeronautical meteorological station (e.g. producing a METAR), a MWO producing AIRMET or SIGMETS or as well by an Aerodrome Meteorological Office (AMO) providing TAFs.

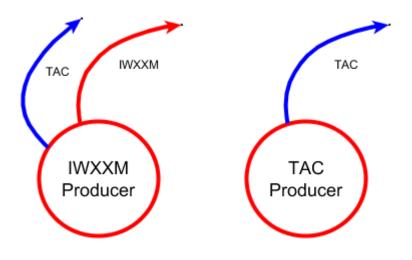


Figure 1: Comparison of IWXXM and TAC Producers

For an IWXXM Producer, the following functions could be the subject to compliance testing:

- --- The Producer output will conform to the IWXXM Schema
- The Producer output will pass IWXXM Schematron/business rules
- The Producer will apply appropriate (defined) metadata following agreed ICAO rules and regulations.

5.1.2 Data Aggregator

This function takes individual IWXXM reports - decompresses them if already compressed - aggregates them (when multiple METAR or TAF reports), applies the Feature Collection Model into bulletins and compresses the file containing the resulting information. The aggregation shall consist of one or more reports of the same type (e.g. METAR, SIGMET).

The 'Feature Collection Model' (COLLECT) is currently used to represent a collection of one or more GML feature instances of the same type of meteorological information. The intent is to allow XML encoded meteorological information to be packaged in a way that emulates the existing data distribution practices used within Aeronautical Fixed System (AFS).

Note: The collection of meteorological information is often referred to as a bulletin.

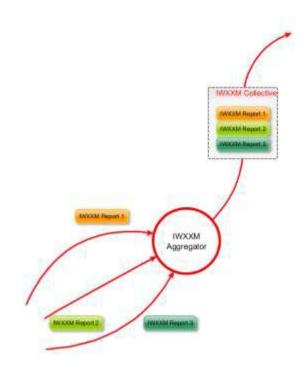


Figure 2: Data aggregation

For an IWXXM Aggregator, the following functions could be the subject of compliance testing.

- The Aggregator output will conform to the IWXXM Schema
- The Aggregator output will pass IWXXM Schematron/business rules
- The Aggregator will apply a correct filename to its output
- The Aggregator correctly compresses data applying an appropriate suffix.
- The Aggregator will apply appropriate (defined) metadata following agreed ICAO rules e.g. for monitoring and validation issues.

5.1.3 International functions for Data Translation Centre

A data translator converts TAC data into IWXXM on behalf of their State and/or another State (i.e. when the data producer is unable to do so). A bi-lateral or regional agreement should be defined for such circumstances. To do so, it shall be able to parse incoming TACs and apply the data to IWXXM

schema. It is expected that this will be carried out on a bulletin basis so that the translator will always be associated with a Data Aggregator function.

It is highly likely that not all incoming TACs will be translatable because of non-conformance with TAC standards. There will be a need to have procedures in place to deal with any non-compliant data, which may involve further translation where predefined arrangements have been made. Refer to section 6.3 for more details.

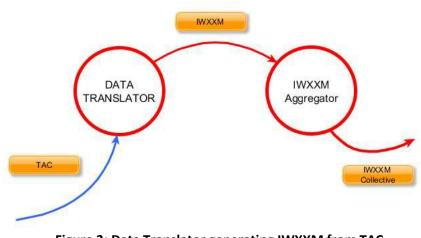


Figure 3: Data Translator generating IWXXM from TAC

<u>Note</u>: A Translation centre should also perform Data Aggregator functions. Whilst the IWXXM Schema may be extended for national translation purposes, an emphasis on maintaining the purity of the schema should be maintained. Where extensions to the schema are proposed to be disseminated internationally, these should follow WMO extension mechanism for extending the schema and the extensions should be standardised where possible with other States, so that the benefits of the extensions use can be realised by all ICAO members.

5.1.4 Data Switch

A Data Switch will route IWXXM data according to the TTAAiiCCCC part of the filename of the File Transfer Body Part. The filename including the current WMO bulletin header will be structured as follows (WMO naming convention A):

A_TTAAiiCCCCYYGGggBBB_C_CCCCC_YYYYMMddhhmmss.xml.gz

Where the elements in black and bold are fixed elements and: TTAAiiCCCCYYGGgg is the current WMO header with the date time group BBB is **optional** (as usual), CCCC is the repeated CCCC part from TTAAiiCCCC, YYYYMMddhhmmss is the date/time group <u>Note</u>: gzip is used in the MET domain. The ideal situation is to define the same compression techniques for all types of ICAO data. If different compression technique were to be required, this will need to be coordinated and agreed globally.

The routing table will associate this TTAAiiCCCC data identifier with the AMHS addresses where the data should be sent to. The compressed file will be named with the suffix appropriate to the compression and sent onto AMHS.

FTBP name examples with METAR from LFPW:

A_LAFR31LFPW171500_C_LFPW_20151117150010.xml.gz

1st retarded bulletin: A_LAFR31LFPW171500RRA_C_LFPW_20151117150105.xml.gz

1st corrected bulletin: A_LAFR31LFPW171500CCA_C_LFPW_20151117150425.xml.gz

WMO defined T1T2 (from TTAAii) for the following IWXXM data types:

 Aviation Routine Report (METAR): 	LA
 Aerodrome Forecast ("short" TAF) (VT < 12 hours): 	LC
 Tropical Cyclone Advisory 	LK
 Special Aviation Weather Reports (SPECI): 	LP
 Aviation General Warning (SIGMET): 	LS
Aerodrome Forecast ("long" TAF) (VT >= 12 hours):	LT
 Volcanic Ash Advisory 	LU
 Aviation Volcanic Ash Warning (VA SIGMET): 	LV
AIRMET	LW
 Aviation Tropical Cyclone Warning (TC SIGMET): 	LY

Space Weather Advisory (SWXA)

LN

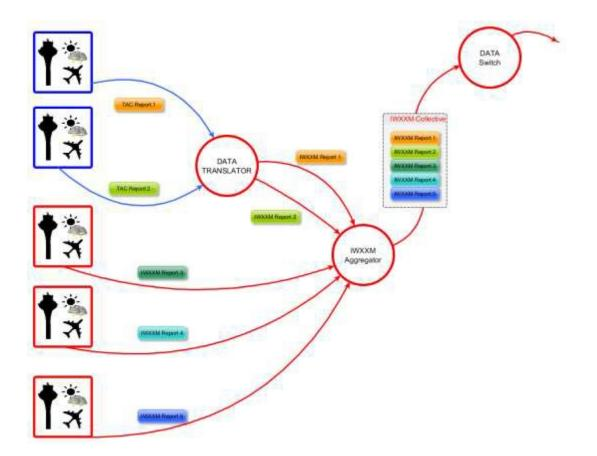


Figure 4: Example of showing the aggregation of TAC and IWXXM data

5.1.5 International OPMET Databank

An International Databank (called Regional OPMET databank (RODB) in some regional documentation) will provide the capability for users to interrogate IWXXM data through the AFS in much the same way as the RODBs currently provide global TAC data.

There will be no TAC to IWXXM translation taking place by the Databank in case the requested OPMET is only available in TAC, as this translation should be done upstream by a Translation Centre unless the databank has formal arrangements to convert TAC to IWXXM on behalf of a State.

Although the implementation of Net Centric Services is beyond the scope of this CONOPS, the Databank element could provide Net Centric services in addition to the AFS based IWXXM interrogation capabilities. As soon as agreed descriptions of the interface to request data via webservices are available, this additional feature may be added for the databank.

For an IWXXM Databank, the following functions could be the subject of compliance testing.

- The Databank output shall conform to the IWXXM Schema
- The Databank output shall pass IWXXM Schematron/business rules
- The Databank has an AMHS interface supporting FTBP or is interconnected with a Data switch with an AMHS Gateway supporting FTBP

- The Databank shall only send the response back to the originator.
- The Databank shall aggregate the reply reports according to the same rules used by the Data Aggregators
- The Databank shall apply a correct filename to its output
- The Databank base correctly compresses data applying an appropriate suffix.
- The Databank shall respond correctly to the standard interrogations.

The picture below illustrates a possible implementation of a RODB with combined TAC and IWXXM functionalities.

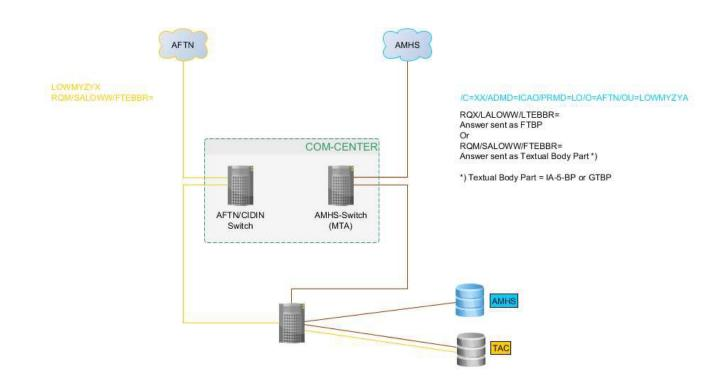


Figure 5: The implementation of a combined TAC & IWXXM Databank

Technical principles:

- Interfaces:

- the Databank has an AMHS P3 connection to the AMHS Message Transfer Agent (MTA) of a COM centre; and
- in case the COM Centre still serves AFTN users, the Databank may have a separate AFTN connection to the COM Centres AFTN switch or alternatively, the COM Centre will take care of the AFTN-AMHS conversion.
 - Databank tables: data in IWXXM and data in TAC are stored in separate sets of tables.

Operational principles:

- DB Requests

- Requests for TAC data can be sent via AFTN or via AMHS as international reference alphabet number 5 (ia5 text). These requests will continue to work as described in the current RODB Interface Control Documents
- Requests for IWXXM data shall be sent via AMHS as Textual Body Part.
- Requesting data in IWXXM will work in a similar way as requesting TAC data. The above example uses a syntax similar to the TAC requests, but:
 - "RQX/" is used as the start of the query
 - only the IWXXM T₁T₂ message types defined by WMO (see 5.1.4) are allowed For example: RQX/LALOWW/LTEBBR/LSLFFF=
- Requests for TAC data and requests for IWXXM data shall not be mixed
- Any violation of the above principles (e.g. the request "RQX/LSLOWW=" received via AFTN), will result in an automatic reply sent by the databank, informing the user that this is not allowed.

- DB Replies

- Replies to TAC requests will continue to work as described in the current RODB Interface Control Documents.
- Reply reports of an IWXXM request will be aggregated into one or more files, according to the same rules used by the Data Aggregators, e.g. no mixing of message types in one file.
- $\circ\,$ These files will be compressed and a correct file name with appropriate suffix supplied.
- These files will be sent as FTBP through AMHS and directory services should be used to ensure the recipient is capable to receive this
- The RODB Interface Control Documents will specify an extended set of standardized information & error replies.

5.2 Regional Centres Definitions

5.2.1 National OPMET Centre (NOC)

The role of the NOC is to collect and validate all required AOP and agreed exchanged non AOP OPMET messages generated by all originating units within a State, to compile national data into bulletins and to distribute them internationally according to the regional distribution schema.

<u>Note:</u> It is assumed that the data provided by NOCs is in accordance with the similar specifications as applicable for an International Data Aggregator

5.2.2 Regional OPMET Centre (ROC)

In its Area of Responsibility (AoR) according to the regional distribution schema, a ROC is responsible for the collection from NOCs of all required AOP and non AOP agreed exchanged OPMET data and for the validation of these OPMET data.

Each ROC is responsible for the collection of these OPMET data from the other ROCs in the region and the dissemination to the other ROCs of these data from its AoR.

For IWXXM exchange, a ROC should perform the following functions:

- Data Aggregator
- Data Translation centre
- Data Switch

5.2.3 Interregional OPMET Gateway (IROG)

An IROG is responsible for the collection of all required AOP and all non AOP agreed exchanged OPMET data from its Interregional Area(s) of Responsibility (IAOR) and its dissemination to the ROCs in its region.

Furthermore, the IROGs are responsible for collection and dissemination of their region's required OPMET data to their partner IROGs.

The IROG is responsible for the validation of the bulletins sent to the IROGs of its IAoR and received from their IAoR.

For IWXXM exchange, an IROG should perform the following functions:

- Data Aggregator
- Data Translation Centre
- Data Switch

5.2.4 Regional OPMET Databank

The International OPMET Databank(s) (called Regional OPMET databank (RODB) in regional documentation and further labelled RODB in this document) are supplied with required OPMET data by the ROCs. These databases can be queried via the AFS by using a specified query language.

Details on the query language as well as the supported data types can be found in EUR Doc 018, Appendix A (EUR Regional Interface Control Document for OPMET Database Access Procedures).

A RODB shall be able to fulfil the requirements to handle IWXXM-code as described in paragraph 5.1.5.

6 Generation and use of IWXXM

The IWXXM format is not intended to be read in its raw form by humans. It is intended as a structured, 'machine to machine' message that is then subsequently processed for human interpretation/interaction.

6.1 Operational Status Indicator (PermissableUsage)

Under certain circumstances, it has been and will continue to be necessary to distribute meteorological information for test and exercise purposes. To support this need, the IWXXM schema incorporates operational or non-operational flags.

6.1.1 Definition of Operational and Non-Operational messages

An operational message is one that is intended to be used as the basis for operational decision making. As such, the content of the message may result in decisions that may affect any or all phases of flight by any authorised and competent stakeholder (i.e. air navigation service providers, airport authorities, pilots, flight dispatchers etc). Recipients of such messages (either automatic or human) would therefore expect that the information is sourced from a competent entity and that originating equipment (sensors etc) are serviceable and that any human involvement is carried out by qualified, competent personnel.

A non-operational message is one that is not intended to be used for operational decision making, even though it may contain realistic data (particularly during an exercise). Recipients of such messages shall ignore the content of the message with regard to decision making. Non-operational messages may be further classified as either being related to TEST or EXERCISE.

Definition of Test and Exercise.

There is no known official definition of TEST or EXERCISE within the ICAO lexicon. In some instances, the two words are used interchangeably. Since the use of TEST or EXERCISE would only be used in messages identified as NON-OPERATIONAL, there are circumstances where one may be more appropriate than the other.

TEST messages may be issued for the following reasons:

- As an ad-hoc message to test distribution of a particular message, such as SIGMET when, for example, a new system is installed at an originating centre.
- As part of a more organised test of message routing for non-scheduled messages such as SIGMET.
- As part of the process to introduce IWXXM messages by a particular entity. In this instance, IWXXM messages may be issued on a regular basis over a period of weeks or months in advance of OPERATIONAL status.

In the above cases the messages may contain either realistic data or no data.

EXERCISE messages may be issued for the following reasons:

- As a national or regional (or more rarely 'global') organised event intended to permit stakeholders to become familiar with the data content of messages. An example would be for Regional Volcanic Ash Exercises where stakeholders wish to provide training and 'desk top' scenarios for rare events.
- Under exercise scenarios, the messages will contain realistic data (though not necessarily valid data). For instance, volcanic ash exercises sometimes use volcanic ash data based on historical wind patterns to ensure that the requisite training is provided (i.e. to ensure the volcanic ash data impacts particular FIRs).

6.1.2 Technical Detail on the Operational Status Indicator

Operational Messages:

- Every IWXXM message that is issued for operational purposes shall set the IWXXM element name 'permissibleUsage' to OPERATIONAL.
- Under such circumstances no other information relating to OPERATIONAL status shall be included

Non-Operational Messages:

- Every IWXXM message that is issued for non-operational purposes shall set the IWXXM element name 'permissibleUsage' to NON-OPERATIONAL.
- Under such circumstances, it will be necessary to provide additional information relating to the reason for the non-operational status.
- The 'permissibleUsageReason' field shall be set to either TEST or EXERCISE.
- The 'permissibleUsageReason' field should contain a short description to provide further information. This is a free text field and is intended to contain the reason for the TEST or EXERCISE. For example;
 - \circ A Volcanic Ash Exercise message may include the name of the exercise in this field 'EUR VOLCEX16'.
 - \odot An organised regional SIGMET test may likewise include 'APAC SIGMET TEST 02 Nov 2016'.
 - For an entity initially issuing IWXXM data as it enters the final phase of transition to IWXXM, production may include 'TEST IWXXM DATA PRE-OPERATIONAL' or similar.
 - Whilst the 'permissibleUsageReason' field may be left empty, this is not considered to be good practice. Where possible, the field should contain some description of the reason for the TEST or EXERCISE.

The examples below are provided for reference:

Example 1: Operational IWXXM data

<IWXXM:CLASSNAME ... permissibleUsage ="OPERATIONAL">...</IWXXM:CLASSNAME>

Example 2: 'Test' IWXXM data

<IWXXM:CLASSNAME ... permissibleUsage ="NON-OPERATIONAL" permissibleUsageReason ="TEST" permissibleUsageSupplementary ="EUR SIGMET TEST 17/09/2018">...</IWXXM:CLASSNAME>

Example 3: 'Exercise' IWXXM data

<IWXXM:CLASSNAME ... permissibleUsage ="NON-OPERATIONAL" permissibleUsageReason ="EXERCISE" permissibleUsageSupplementary ="EUR VOLCEX 12/03/2018">...</IWXXM:CLASSNAME>

Notwithstanding the explicit inclusion of TEST and EXERCISE indicators in all IWXXM messages, it is considered to be best practice to always forewarn stakeholders of TEST events, and in particular EXERCISE events, whenever possible. The message originator, and/or the EXERCISE coordinator where applicable, should consider the most appropriate method to notify stakeholders. A non-exhaustive list of methods would include, State Letter, Exercise Directives, administrative messages, and emails.

It should be noted that, independently of the status of the data, the distribution of data should remain the same (whether the permissibleUsage is OPERATIONAL or NON-OPERATIONAL).

6.2 Unique GML.ID

The gml.id attribute is required to be unique within a XML/GML document. it is not difficult for an IWXXM message creator to make all gml:id unique with the use of, say, natural keys, however when similar types of IWXXM messages like METAR/SPECI or TAF are aggregated (with the use of the COLLECT schema for example), there may be cases of overlap if natural keys are used.

Therefore it is recommended Version 4 of Universal Unique Identifier (UUID - a 128-bit number) is used for gml:id to uniquely identify the object or entity. A fragment of IWXXM METAR message aggregated with COLLECT schema showing the use of UUIDv4 in gml:ids is as follow:

```
<collect:MeteorologicalBulletin ... gml:id= "uuid.6f353602-12a1-40a7-b6b5-3edb14c6241e">
<collect:meteorologicalInformation>
<iwxxm:METAR ... gml:id="uuid.15ff064a-6dc4-41e0-bafa-8ee78ed4dc25">
...
```

A schematron rule should be added from IWXXM v3 to mandate the use of UUIDs in gml:id for IWXXM messages.

6.3 Translating TAC to IWXXM

A Translation Centre will typically be placed after the National OPMET Centre (NOC) or Regional OPMET Centre (ROC) or Regional OPMET Data Bank (RODB) and its correction facilities, if any. Correction will not typically be applied by the Translation Centre but the ROC, NOC or RODB.

When generating the IWXXM, the translator shall include IWXXM fields which define where and when the translation has been carried out in order to provide traceability. This shall be achieved by introducing agreed metadata elements (centre identifier and time stamp) that are part of IWXXM.

Amendment 78 to ICAO Annex 3 includes TEST and EXERCISE fields in the TAC templates for SIGMET, AIRMET, VAA and TCA (with applicability of November 2019) since these non-scheduled messages are, from time to time, issued during tests and exercises. Until the changes in Annex 3 are implemented following its templates, it will be difficult for the translator to identify test messages. When uncertain, such as when translation fails, the IWXXM should always be presumed to be operational (refer to section 6.1) so that the original TAC message is available for reviewing by a human.

6.3.1 Pre-requisites for Translation Centres

The following items are considered pre-requisite for data translation centres:

- Operate on a permanent 24/7 basis with 24-hour support;
- Robust network between MET node and national AFS node (example, redundant or dual connectivity for the telecommunication links);
- Access to the incoming TAC data and outgoing IWXXM (AMHS enabled AFS Centre supporting FTBP that is able to send the IWXXM data to AFS;
- Provide bulletin compilation (collection) capability; and
- Archive of at least the last 28 days data and logs of at least on the last 2 months translation details (at minimum, full WMO header received, time of reception, rejection or not).

6.3.2 Data Validation

The data validation should be based upon the following:

- Annex 3 provisions / WMO regulations should be used as the basis of validating received TAC information.
- The most recent official version of the IWXXM schema/Schematron should be applied, unless an explicit agreement between the requiring centre and the Translation Centre is agreed.
- The format should be based upon WMO No. 306, Manual on Codes, Volume I.1, Part A Alphanumeric Codes FM where applicable; and the WMO FM201 (collect) and FM 205 (Met Information Exchange Model) should be followed.
- The aeronautical metadata descriptions follow AIXM schema. The process for updating metadata should be documented.

An online validator is being provided by WMO & ICAO (http:wmo-icao-validator.rap.ucar.edu) to validate the adherence of the IWXXM data to the WMO schemas and schematrons.

6.3.3 Incomplete (Partial) Translation

When TAC to IWXXM translation is necessary but fails, an IWXXM message of the corresponding type (METAR, TAF, etc.) without any translated MET parameters but containing the original TAC message should be disseminated to users for their manual interpretation. It is also recommended that, if possible and where agreed, an error message be sent to the TAC originator encouraging the TAC originator to re-issue a valid TAC message for subsequent translation and distribution. Another possible policy would consist in having regular monitoring for a past period and communicate back pertinent elements on errors in coding policy to data originators, regional data exchange working groups and/or some users, where agreed.

Transmitting an IWXXM message with minimum data will allow users to monitor only a single meteorological data stream, reducing the dependency on the TAC stream.

The following minimum set of data should be considered:

METAR:

METAR (COR) CCCC YYGGggZ

TAF :

TAF (COR/AMD) CCCC YYGGggZ

SIGMET/AIRMET: CCCC SIGMET | AIRMET ... VALID YYGGgg/YYGGgg VAA : DTG, VAAC TCA: DTG, TCAC SWXA : DTG, SWXC

where " | " indicates a logical "OR", "(group)" indicates an optional group

6.3.4 Monitoring Functions

The Translation Centre should monitor incoming TAC messages and keep statistics on the data received and IWXXM generated. The statistics collected should be based upon the detail of IWXXM Validation Statistics to be Gathered by ROCs an RODBs (section 8.1).

6.3.5 Validation of the Translator

A TAC to IWXXM Translator could be the subject of compliance testing of the following:

- The Translator output will conform to the agreed IWXXM Schema;
- The Translator output will pass IWXXM Schematron/business rules;
- --- The Translator will successfully translate a standard set of TAC test data;
- The Translator provides metadata related to when and where data have been translated (section 4.1.3)- such metadata conforms to the agreed metadata structure; and
- The Translator will apply appropriate (defined) metadata following agreed ICAO rules e.g.
 for monitoring and validation issues.

The tests cases and operated tests to demonstrate the capability of the translator should be made available on request.

The expected data quality on incoming TAC data should be clearly stated and the limitation on the translator (what will be done/what will not or cannot be done) should be stated.

6.3.6 Commencement of Translation Services

It is recommended that initially the Translator should generate data and set the Operational Status Indicator field as "non operational" and disseminate the IWXXM to a reduced number of recipients wishing to receive the IWWXM to ensure that all the relevant procedures and operations are in place and are clearly understood. If felt necessary, a learning strategy could be applied such as the reception for an agreed defined period, prior to the operational emission of the IWXXM data. During that period, there could also be another defined contact point on the TAC-producer side to be reached during business hours. In case of an incorrect/rejected TAC message, a procedure should be in place to contact the appropriate State and to request corrections to the incoming TAC.

The date to start the exchange of data operationally should be agreed.

6.3.7 Translation Agreement

The following elements should be contained in the service agreement between the Translation Centre and applicant State:

- Hours of Translation Centre operations (24 hours, 365 days a year);
- Business contact details (e.g. name, phone, email) for both the Translation Centre and the applicant State;
- Operational (24Hr) contact details for both the Translation Centre and the applicant State;
- Details of which data is to be translated (e.g. WMO Header(s) of TAC data, locations indicators, frequency);
- Details of whether and when the originator should be notified when translation of individual messages fails;
- IWXXM distribution details (AMHS addresses);
- Details of which metadata should be used to derive the limits of airspace (boundaries, base, top).
- The aeronautical metadata descriptions follow AIXM schema. The process for updating metadata should be documented.
- Archiving requirements; and
- Procedure on what will be done in case of a failure of all or part of the Translation Centre functionality.

7 Requirements to Transition

The first necessary step is to define the prerequisites in order to be able to exchange IWXXM OPMET data. This will impact not only the network itself, but also the Message Switching Systems and most of the end-user systems.

7.1 **Phase 1** Pre-Requisites to Transition – until Nov 2016

Phase 1 was enabled by Amendment 76 to Annex 3 in November 2013.

To achieve an efficient transition towards IWXXM, Phase 1 activities should be focused in the following areas and the particular elements identified per area.

7.1.1 Managing the transition

Regional group(s) should be designated to deal with the transition in order to further define and monitor:

- Intra-regional plan on AMHS infrastructure/links planning and IWXXM data exchange between the three ROCs, and between ROC and RODB

- Intra-regional implementation plan on IWXXM data exchange planning by the States to their ROC

- Agreement to define how testing platform and software should be made available and accessible for every State should be reached.

It is desirable that responsible group(s) for managing the transition in other ICAO regions be established, that could be responsible for defining the Regions structure and capabilities in the context of the framework.

Furthermore a full liaison should be established and maintained between the ICAO groups in charge of meteorology & data exchange and groups in charge of the AFS network.

For data translation purposes, if there is a systematic need for the translation of data on behalf of a State, this may be performed by the dedicated ROC for the part of the region under its Area of Responsibility and the IROGs for the interregional distribution.

7.1.2 Documentation

The region should define and have a plan in place to provide IWXXM data. This plan shall be published and maintained by the designated responsible groups (FAQ's etc. should be available).

ICAO and WMO documentation and provisions should be published/available describing the IWXXM code itself as well as documentation referencing the appropriate schemas and rules made available in order to handle this new format.

Cyber Security

Appropriate AFS security elements should be defined by the ICAO groups in charge of information management / networks in order to introduce the operational exchange of IWXXM data via extended AMHS.

It is recommended that appropriate malware and anti-virus precautions are exercised as a bare minimum when dealing with FTBP messages.

7.1.3 Processes

An agreed process should be defined to ensure that data generated by Data Producers are compliant. In order to promote the use of IWXXM, the process should be widely known and shared and some tools to check the compliance state of the data easily accessible and usable.

An identical process should be agreed to initiate and enable the IWXXM exchange between regions.

An AMHS network will be available to support exchange IWXXM data by the use of FTBP between those States wishing to do so. Corresponding AMHS connections should be made available between those regions exchanging IWXXM data.

Source of Metadata

Update process or notification on modifications about Aeronautical information metadata by the States should be in place at the end of the period or metadata sources should be defined and agreed.

Action plan to reduce Formatting Errors

Actions plans based on monitoring results about OPMET data not following the agreed coding rules should be undertaken in order to assist States in detecting and correcting wrong coding policies.

A task should be started to define a procedure that the ROC may use on how to deal with errors in IWXXM-messages, in particular taking into account errors detected in converting TAC-reports. This procedure would ideally provide a clear description on how to report errors to a State that provides these data and clearly define the service and its limitation.

Interregional cooperation/coordination

The following tasks should be started:

- The update process and notification on modifications on IWXXM bulletins headers between the EUR and the adjacent regions.

- Identification of the interregional exchanges solely based on required AOP and agreed exchanged non AOP data: actions plans to define clearly the interregional data/bulletins to be exchanged.

- Interregional plan to follow the AMHS infrastructure/links planning between AFS nodes supporting interregional data exchange of neighbouring IROGs.

- Implementation plan for I/R exchange between IROGs.
- An update process to introduce IWXXM in the contingency plans for the IROGs.

7.2 **Phase 2** From Nov 2016 until IWXXM Exchange is a Standard

The following elements should be ready prior the exchange of OPMET data in IWXXM format becoming an ICAO Annex 3 standard, which is defined in Amendment 78, with effect in November 2020.

7.2.1 Operations

- The ROCs & IROGs should have the capability to aggregate and switch IWXXM data.
- The ROCs & IROGs may have the capability to act as translation centres.
- Each NOC should be ready to exchange IWXXM data at the end of the period.
- The RODBs should have all the capabilities to deal with IWXXM data as well as TAC data.

- Update process or notification on modifications about metadata should be in place not later than the end of the period

- The standard set of queries for IWXXM data for a RODB should be implemented and documented.

- Updated processes and notification on modifications on IWXXM bulletins headers between adjacent regions should be in place and tested.

7.2.2 Processes

Institutional issues and Technical issues

- A communication plan should be established and enacted to inform States and users - both on ICAO and WMO side - about the IWXXM code, the metadata use, and the new procedures to access the RODBs.

- The IWXXM model should integrate the metadata related to Data Aggregator and Data Translator functions.

- A procedure used by the ROC should be in place on how to deal with errors in IWXXM-messages, in particular taking into account errors detected when converting TAC-reports. This procedure includes items on how to report errors to a State that provides these data.

Action plan about data validation

- 'Validation' (validation against the XML schema) is the specific monitoring and gathering of statistics on schema conformance rather than meteorological data quality.

- Action plans based on monitoring results about TAC data not following the agreed coding rules should be in place in order to assist States in detecting and correcting wrong coding policies.

- A procedure that the ROC can use on how to deal with errors in IWXXM-messages, in particular taking into account errors detected in converting TAC-reports, should be agreed on and made available. This procedure would ideally provide information on how to report errors to a State that provides these data and clearly define this service and its limitation.

- Messages that do not pass validation against the XML schema will continue to be passed and not rejected by ROCs/RODBs.

- States shall arrange the validation of their IWXXM messages against the corresponding XML schema, and make corrections to the process of generating their IWXXM messages as necessary, as per quality management processes.

- The ROC/RODB should conduct validation of IWXXM messages within their region/area of responsibility, excluding validation of 'State extensions'.

- ROC/RODBs should collect statistics on long-term validation results, broken down by State and Region, and provide this information to the relevant ICAO Regional Office and the METP (in particular WG-MIE and WG-MOG) to identify common or troublesome data quality issues.

- Users should be encouraged to continue to validate messages and they will remain responsible for making sure that the received IWXXM messages are suitable for their purposes.

- Users should review the IWXXM PermissableUsage field to determine whether the message is suitable for operational, test or exercise purposes.

Regional Coordination/planning

- The regional group(s) designated to deal with the transition should define and monitor:

- Intra-regional plan about AMHS infrastructure/links planning and IWXXM data exchange between the three ROCs, and between ROCs and RODBs.
- Intra-regional plan regarding the IWXXM data exchange by the States to their ROC.

- The Contingency plans for the ROCs should integrate the IWXXM data and be ready before the end of the period.

- Testing platform and software are made available and accessible for every State.

Interregional cooperation/coordination

- The interregional mechanism to follow the AMHS infrastructure/links planning between AFS nodes supporting interregional data exchange between IROGs should be in place, as should the interregional procedure to notify the changes and new IWXXM bulletins introduction.

- The Contingency plans for the IROGs should integrate the IWXXM data exchange and be ready at the end of the period

- It is proposed that bilateral agreements between IROGs are set up for the translation of TAC data. This agreement should include notification process on IWXXM data newly produced by the specific Region.

figure 6 below provides an example of a Region interfacing with 2 other Regions.

In this example, it is assumed that:

- There is no operational exchange of IWXXM data between Region 1 and 3.
- There is operational exchange of IWXXM data between Region 2 and 1.

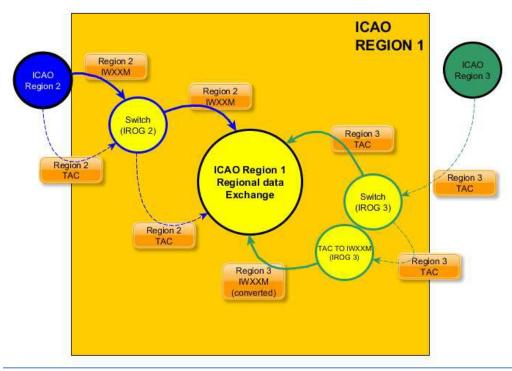


Figure 6: Phase 2, interregional exchange of OPMET with Region 2 (IWXXM & TAC capable) and Region 3 (TAC capable)

7.3 **Phase 3** After Amendment 78 applicability date

This section is reserved for capability that should be ready from ICAO Annex 3 Amendment 79 applicability date and is yet to be populated.

8 Data Validation and Statistics

8.1 IWXXM Validation Statistics to be Gathered by ROCs an RODBs

Regions should invite their ROCs, IROGs, and/or RODBs to provide statistics about IWXXM data reception, state of compliance of the received data, IWXXM version used, data volume etc. as a measure of the state of IWXXM implementation.

This section defines the general rules about gathering statistics with the aim of providing and proposing a globally consistent way of defining such statistics, assisting the inter-regional comparison and providing a solid bases for the regions to use those statistics as a way to measure IWXXM implementation progression.

8.1.1 Data and Type of Data

Regular Data

The location indicators for regular data should be ICAO compliant indicators (as available on integrated Safety Trend Analysis and Reporting System (iSTARS)) and in conformance with the MET tables defined in the eANPs. For METAR and TAF, it should be noted that the eANP is only required to reference the AOP aerodromes and therefore the **minimum** set of statistics should be the regular data (i.e. METAR, TAF) related to AOP aerodromes. In addition, if desired, statistics on the agreed exchanged non-AOP aerodromes data can be provided. A clear distinction should appear while presenting statistics to easily discriminate data related to AOP aerodromes from non-AOP aerodromes, where those last ones are presented.

The statistics for IWXXM data should be identical to those provided for TAC data, so as to provide a clear comparison between TAC and IWXXM data produced for the same location and to provide the number of received messages per day (not NIL, not corrected or amended).

Whilst the validation of all messages is encouraged, NIL data, TAF amendments and corrections should not be taken into consideration while producing statistics. The type of TAF (short or long) is defined in eANP Volume II and may be considered to measure the ad-equation to the requirements, if some indices are used in addition to basic statistics.

Non-regular data

The location indicators for non-regular data should also be ICAO compliant indicators (as available on iSTARS) and in conformance with the MET tables defined in the eANPs. For SIGMET, and where applicable AIRMET, they refer to FIR, FIR/UIR, CTA.

The statistics should also be available for VAA and TCA, and for space weather when implemented.

8.1.2 Proposed Statistics

Availability

Availability statistics for IWXXM data should be identical to those provided for TAC data, so as to provide a clear comparison between TAC and IWXXM data produced for the same location and provide the number of received messages per day, not NIL, not corrected, not amended (including not cancelled for TAF). For AIRMET and SIGMET, the cancelled data should not be considered. For VAA and TCA, the number of VAA and TCA per VAAC and TCAC respectively should be provided.

The statistics for VAA/TCA is by nature more complex as the VAA/TCA may refer to VA/TC in other regions, cover multiple FIRs and does not directly refer to location indicators. The distinction between a VAA/TCA that concerns specific region can only be derived by analysing the MET content. Therefore, basic statistics about VAA/TCA reception by the ROC/RODB from the VAAC/TCAC may be considered as a starting point, without any consideration of the content.

Timeliness

Timeliness statistics for IWXXM data should be identical to those provided for TAC data, so as to provide a clear comparison between TAC and IWXXM data produced for the same location. The statistics should take into consideration the same source of information as for availability.

Specific statistics about IWXXM model or version

IWXXM validation

The validation against schema/Schematron (i.e. success rate) should be provided. Statistics about the validation should be provided per IWXXM version, and will provide a good indication on what data are produced for which IWXXM version.

Acceptance of different versions of IWXXM model

It should be determined whether IWXXM data which is in conformance with a previous version of IWXXM could be considered as "valid" or only the last published official version of IWXXM by the World Meteorological Organization (WMO). A clear policy is yet to be developed by ICAO.

It should be understood that, for statistics purposes, the production of statistics for all received versions is the only correct way to have a good measure of the disseminated products. Therefore, a statistic per station and per version (with the limits previously explained) should be provided even if it should be unlikely to have different versions of IWXXM schema disseminated for the same location and same type of data. The statistics should provide which version is used for the dissemination of which data per location indicator (and VAAC/TCAC for VAA/TCA).

Operational/non-operational data

The statistics of non-operational versus the total number of data.

Incomplete/Partial Translations

The statistics of incomplete/partially translated versus the total number of reports.

Data volume

Statistics of total data volume for the same location indicator (VAAC/TCAC for VAA/TCA) and daily average/daily total volume.

Additional groups (extensions)

Some statistics could be presented about the number of data with extensions versus the total number of data (with and without extension) per location indicator (VAAC/TCAC for VAA/TCA).

Another statistic about the daily average/ daily total volume of extensions compared to the total volume of data per location indicator (VAAC/TCAC for VAA/TCA) could also be provided.

Optional statistics

Some ROCs/RODBs could choose to provide additional statistics about validation failure, to indicate which deviations from the models have been monitored which could be used to derive systematic errors or variation such as additional groups not using global agreed way to indicate it, non-respect on cardinality, NIL reason for mandatory Annex 3 elements.

8.1.3 Statistics Presentation

Statistics should be made available and presented per ICAO region, then per State, then per location indicator (CCCC) with each time an aggregation of the provided statistics from the sub-levels to the upper level (CCCC \rightarrow State \rightarrow Region). For VAA/TCA, it should be presented per Region and then per VAAC/TCAC.

The statistics should be gathered on a daily basis, then by monthly basis. The statistics could be provided offline, the day after or some days after.

8.2 IWXXM Validation Statistics to be Gathered by SADIS & WIFS

The SADIS and WIFS Provider States are investigating the value and effort to produce global sets of statistics based upon the data received at their gateway. The details are likely to be the same or similar to those produced by ROCs or RODBs but this is yet to be confirmed.

Acronyms and Terminology

AFS	Aeronautical Fixed Service
AFTN	Aeronautical Fixed Telecommunication Network
AIXM	Aeronautical Information Exchange Model
AMHS	ATS Message Handling System
AMO	Aerodrome Meteorological Office
AoR	Area of Responsibility
APAC	ICAO Asia/Pacific Region
AvXML	Aviation XML
COM	Communication
DB	Databank
EUR	ICAO European Region
FAQ	Frequently Asked Questions
FASID	Facilities and Services Implementation Document
FIR	Flight information Region
FIXM	Flight Information Exchange Model
FTBP	File Transfer Body Part
GML	Geography Markup Language
IAoR	Interregional Area of Responsibility
ICAO	International Civil Aviation Organization
ICD	Interface Control Document
IHE	IPM Heading Extension(s)
IPM	Interpersonal Messaging (AMHS)
IROG	Interregional OPMET Gateway
IUT	Implementation Under Test
IWXXM	ICAO Meteorological Information Exchange Model
METAR	Meteorological Aerodrome Report
METP	ICAO Meteorology Panel
MTA	Message Transfer Agent
MWO	Meteorological Watch Office
NDR	Non-Delivery Report
NOC	National OPMET Centre
OGC	Open Geospatial Consortium
OID	Object Identifier
OPMET	Operational Meteorological information
P3	Message Submission and Delivery Protocol
ROC	Regional OPMET Centre
RODB	Regional OPMET Databank (International OPMET Databank)
RQM	Meteorological Databank Request in TAC-format
RQX	Meteorological Databank Request in IXXXM-format
SIGMET	Significant Meteorological Information
SPECI	Special Meteorological Report
SWIM	System Wide Information Management
TAC	Traditional Alphanumeric Code Form
TAC	Aerodrome Forecast
ТСА	Tropical Cyclone Advisory

UA	User Agent
VAA	Volcanic Ash Advisory
WMO	World Meteorological Organization
XML	Extensible Markup Language

ATTACHMENT A

Please Refer to the AFI AMHS Manual, Appendix H