

17/05/2016

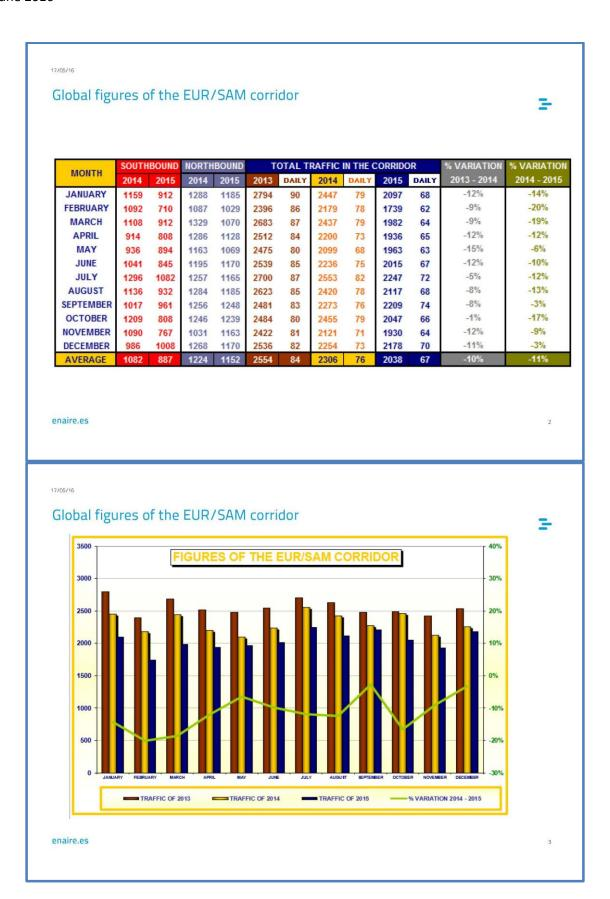
Scope

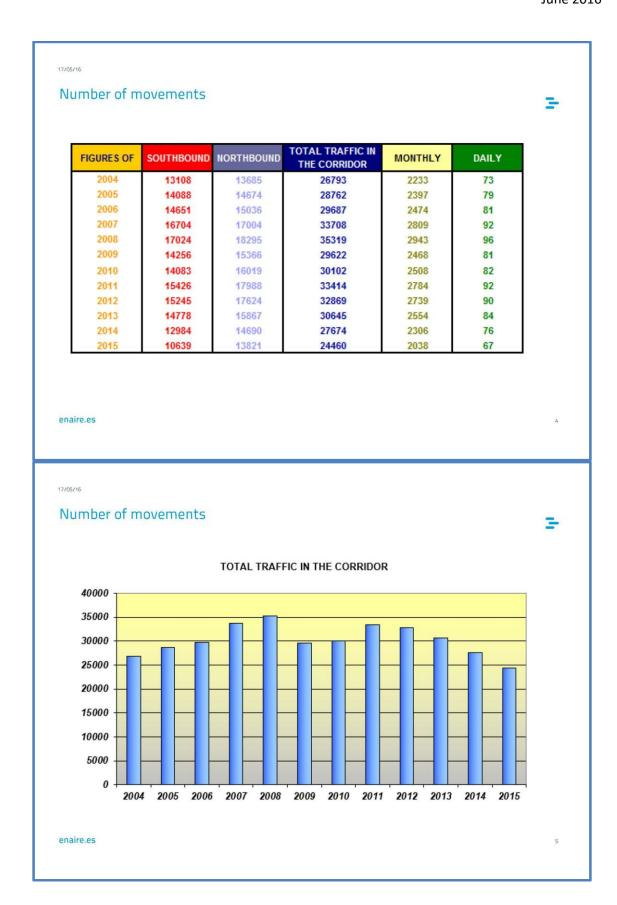


- The necessary flight plan information to perform this study is obtained from PALESTRA (ENAIRe's data base):
 - -this flight plan data contains initial flight plan information that is updated by radar and controllers with pilot position reports.
 - -the air traffic movements reflected in this study are:
 - > all traffics using UN741, UN866, UN873 and UN857 whose flight plans contains information about EDUMO, TENPA, IPERA and GUNET waypoints.
 - > traffic using the random route.
 - -this study does not reflect:
 - > traffic not overflying Canaries FIR/UIR.
 - > data from east-west flows crossing the EUR-SAMcorridor.
 - > southbound traffic to/ from Cape Verde.


enaire.es

1

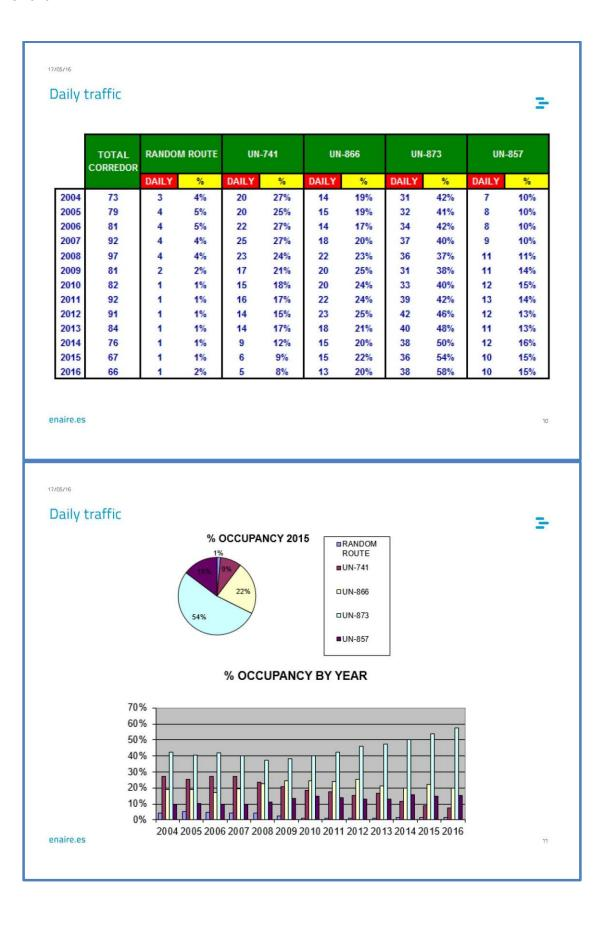


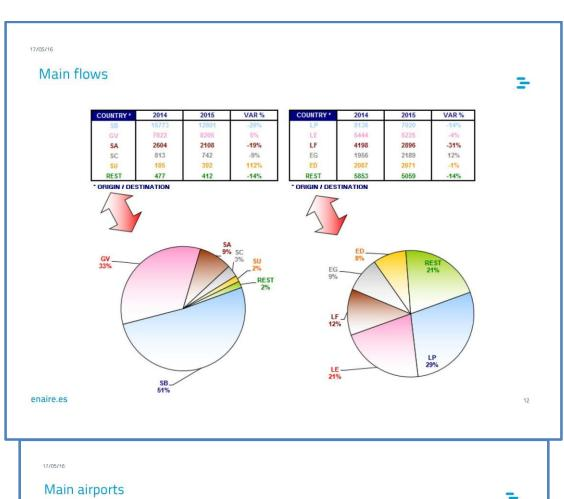


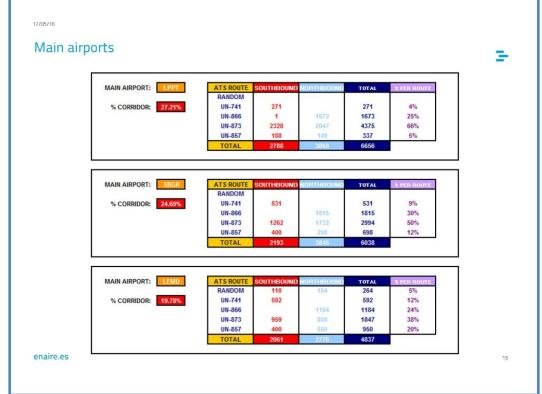


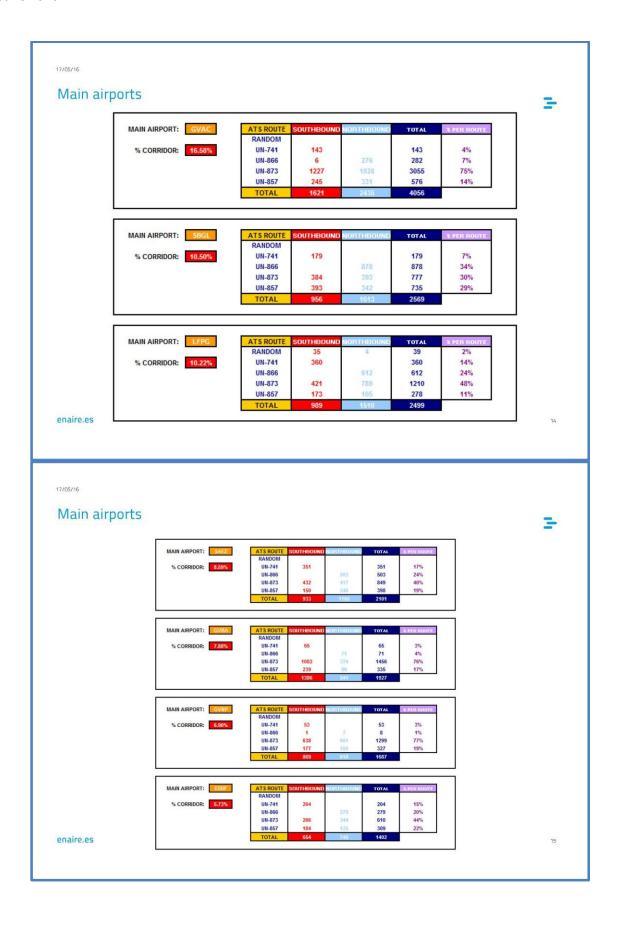


■2004 ■2005 ■2006 10000 ■2007 ■2008 ■2009 8000 ■ 2010 6000 **2011** 2012 4000 ■ 2013 2014 2015 2000 0 RANDOM UN-857 UN-741 UN-866 UN-873 ROUTE enaire.es









17/05/16 Main city-pair CITY PAIR TOTAL % TOTAL SBGR <-> LEMD 1732 GVNP <-> LPPT 4.59% 1122 SBGR <-> LFPG SBGR <-> LPPT GVAC <-> LPPT SBGL <-> LPPT 3.45% SBGR <-> EDDF SBGL <-> LFPG 2.27% SBRF <-> LPPT 2.24% SCEL <-> LEMD 2.13% SBGR <-> EGLL SBGL <-> LEMD 2.02% GVAC <-> GCLP 1.86% SBSV <-> LPPT GVSV <-> LPPT 1.78% SAEZ <-> LFPG SBCF <-> LPPT GVAC <-> EGKK 1.61% SUMU <-> LEMD REST 11088 enaire.es

Evolution of AO's



AIRCRAFT OPERATOR	2014	2015	VARIATION
TAP	6985	5883	-15.8%
IBE	2835	2885	1.8%
AFR	3027	1887	-37.7%
TAM	2175	1450	-33.3%
TCV	1276	1111	-12.9%
TOM	856	1029	20.2%
AEA	753	936	24.3%
DLH	971	867	-10.7%
TUI	655	717	9.5%
BAW	563	584	3.7%
REST	7578	7111	-6.2%

enaire.es

17

