

NAM/CAR Regional Performance-based Air Navigation Implementation Plan (RPBANIP)

Luis Sánchez Regional Officer, Aeronautical Meteorology and Environment



Outline

- ★ NAM/CAR Regional Performance-based Air Navigation Implementation Plan (RPBANIP)
- ★ Regional Performance Objectives- Our Air Navigation priorities
- ★ ASBU adopted modules
- ★ CAR/SAM eANP Vol III- Regional follow-up/ Operational improvements
- ★ Follow-up to mandatory requirements and operational improvements



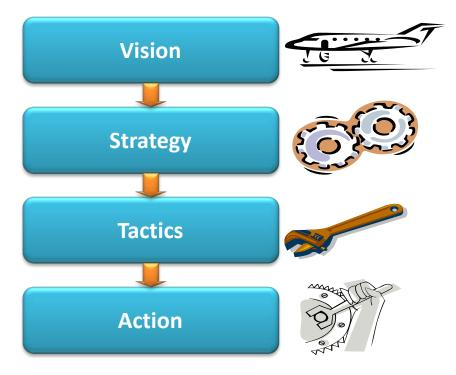


NAM/CAR Regional Performancebased Air Navigation Implementation Plan (RPBANIP)?





RPBANIP



The concepts to implement the safety and capacity/efficiency strategic objectives (Global ATM Operational Concept)

Global Air Navigation Plan Global Aviation Safety Plan

Global Performance ASBU approach Global Safety Initiatives (GSI)

Global and regional work plans (eANP) and action plans (States)

RPBANIP





Global ATM Operational Concept Air Navigation Implementation Overview Global ATM Operational Concept

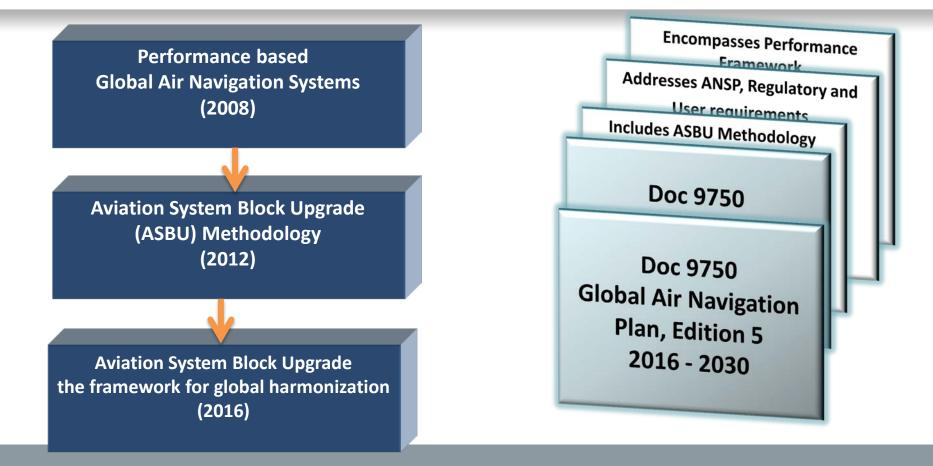
- The Global Air Traffic Management System Operational Concept;
 - describes how an integrated global air navigation system should operate
 - ★ describes what is envisaged on the basis of services
 - \bigstar describes how the services form an integrated system
 - ★ utilizes an information rich environment, that solves most problems strategically, through a collaborative process
 - ★ provides States and industry with clearer objectives for the design and implementation of ATM and supporting CNS systems
- ★ ATM user expectations are drivers for change, requiring:
 - ★ Safety case
 - ★ Business case



Technical Enablers Operational Enablers procedures Socio-economic Enablers



RPBANIP







NAM/CAR Regional Performance-based Air Navigation Implementation Plan (RPBANIP)?

- Performance-based Plan and ASBU oriented plan
- Official Plan that contains all Air Navigation Areas of implementation: AIM, AGA, ATM, CNS, MET, SAR
- Encompasses our mandatory and optional Air Navigation requirements
- High Level Regional (NAM/CAR) Action Plan for implementing Air Navigation matters
- Live document to be reviewed and updated every 3 years



NAM/CAR Regional Performance-based Air Navigation Implementation Plan (RPBANIP)?

- Approved by the North America, Central America and Caribbean Directors of Civil Aviation (NACC/DCAs)
- Guidance and reference for implementation: NACC/WG, ANI/WG, ANSPs and other regional implementation groups and States (National Plans)
- First edition in 2008: Performance Approach
- Second edition in 2011: RPO updates
- Third edition in 2014: ASBU methodology compliant
- Main source for new Volume III CAR/SAM eANP



ICAO CAPACITY & EFFICIENCY

RPBANIP



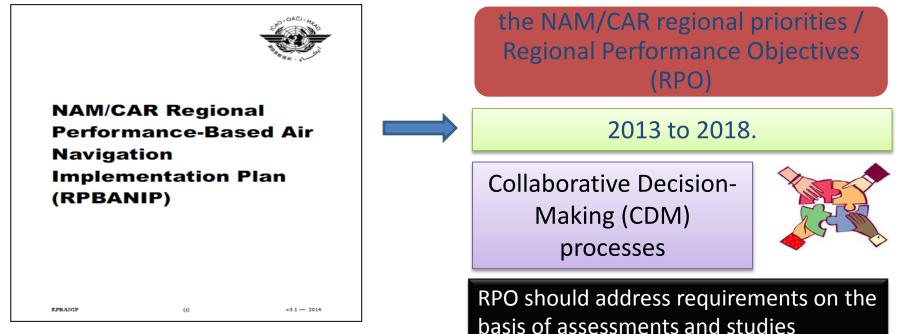
v3.1 — April 2014 International Civil Aviation Organization

	Table of Contents	
Contents		Page
Foreword		v
Chapter 1	Growth and Distribution of Air Traffic in the NAM/CAR Regions	1-1
Chapter 2	Regional Performance Objectives (RPOs)	2-1
Chapter 3	Aviation System Block Upgrade (ASBU) Air Navigation Reporting Forms (ANRFs)	3-1
Appendix A	Aviation System Block Upgrades	A-1
Appendix B	Categorization of ASBU Block 0 Modules for the NAM/CAR Regions	B-1
Appendix C	Terms and Definitions	C-1



Regional Performance Objectives-Our Air Navigation priorities

Regional Performance Objectives (RPO) Our Air Navigation priorities





Regional Performance Objectives- Our Air Navigation priorities

Regional Performance Objectives (RPO) Our Air Navigation priorities

high-level tasks, establishing the expected operational benefits and the metrics for progress measurements, benefits and achievements Further detailed actions plans for the RPOs shall be developed by the regional implementation groups as needed group of common benefits for all stakeholders that can be achieved through the implementation strategies.







Regional Performance Objectives- Our Air Navigation priorities

	1. IMPLEMENTATION OF PERFORMANCE BAS	ED NAVIGAT	ION (PBN)	
	Benefits			
Environment	 Reductions in fuel consumption 			
Efficiency	 Ability of aircraft to conduct flight more closely to pref Increase in airspace capacity Facilitate the utilization of advanced technologies (e.g. tools (e.g. metering and sequencing) 	-		sion support
	Strategy			
ATM Component	TASK DESCRIPTION	START- END	RESPONSIBLE	STATUS
	 Implement Collaborative Decision-Making (CDM) process in coordination with stakeholders 	2013-2016	States, Territories, Int. Orgs	Valid
	b) Implement PBN airspace concept for oceanic, continental and terminal areas in accordance with the ICAO PBN Manual	2013-2016	States, Territories, Int. Orgs	Valid
	 Update Letters of Agreement between ATC units 	2013-2016	States, Territories, Int. Orgs	Valid
	 Publish regulations and procedures for PBN operational approval 	2013-2016	States, Territories, Int. Orgs	Valid
	 Evaluate and implement PBN requirements for ATC automated systems, as required 	2013-2016	States, Territories, Int. Org	Valid
	 Analyze and enhance air communication, navigation (ground navaids GNSS) and surveillance infrastructure in accordance with PBN requirements 	2013-2018	States, Territories, Int. Orgs	Valid
	 g) Develop and implement PBN training programme for pilots, ATCOs, operators and regulators, as well as implementation of GNSS technologies 	2013-2018	States, Territories, Int. Orgs	Valid
AOM	 Dptimize the ATS route structure through implementation of RNAV routes between major city pairs with navigation specification RNAV-5 /2 for en- route operations 	2013-2016	States, Territories, Int. Orgs	Valid
	 Implement CDOs/CCOs for SIDs/STARS in terminal areas based on RNAV 1-2 and RNP 1-/2 navigation specification, as required 	2013-2016	States, Territories, Int. Org	Valid
	Design and implement PBN APV in accordance with Assembly Resolution A37-11	2013-2016	States, Territories, Int. Orgs	Valid
	 k) Conduct PBN safety assessment based ATC simulations (fast time and/or real time), live trials, etc., as required 	2013-2016	States, Territories, Int. Orgs	Valid
	 Develop performance measurement programme 	2013-2016	States, Territories, Int. Orgs	Valid
	m) Develop post-implementation PBN Safety Assessment Programme	2013-2016	States, Territories, Int. Orgs	Valid
	n) Monitor implementation progress	2013-2018	States, Territories, Int. Orgs	Valid
GPIs	GPU/5: Performance-Based Navigation; GPU/7: Dynamic Collaborative Airspace Design And Management; GPU/10: RNP and RNAV SIDS and STARS; and GPU/12: FMS-Based	Terminal Area	Design and Managem	

Regional Performance Objectives (RPO) Our Air Navigation priorities

1. IMPLEMENTATION OF PERFORMANCE BASED NAVIGATION (PBN)

- 2. IMPLEMENTATION OF FLEXIBLE USE AIRSPACE (FUA)
- 3. IMPROVE DEMAND AND CAPACITY BALANCING (DCB)
- 4. IMPROVE SITUATIONAL AWARENESS

5. ENHANCE CAPACITY AND EFFICIENCY OF AERODROME OPERATIONS IN THE CAR REGION



Regional Performance Objectives-Our Air Navigation priorities

Regional Performance Objectives (RPO) Our Air Navigation priorities

6. OPTIMIZATION AND MODERNIZATION OF COMMUNICATION INFRASTRUCTURE

7. IMPLEMENTATION OF AERONAUTICAL INFORMATION MANAGEMENT (AIM)

8. IMPROVE AVAILABILITY OF METEOROLOGICAL INFORMATION

9. IMPROVE SEARCH AND RESCUE (SAR) SERVICES

	9. IMPROVE SEARCH AND RESCU	E (SAR) SEE	RVICES	
	Benefits			
Efficiency Safety	 Enhanced traffic surveillance Enhanced collaboration among stakeholders Improved operational efficiency Improved safety management 			
Salety	Improved safety management Strategy			
ATM Component	TASK DESCRIPTION	START- END	RESPON- SIBLE	STATUS
	 a) Conduct comprehensive analysis of State SAR requirements based on risk assessment and quality assurance principles 	2013- 2016	States, Territories, Int. Orgs, ICAO	Valid
	b) Foster the harmonization of policies, regulations, practices, and procedures of the aeronautical/maritime SAR services in accordance with ICAO and IMO provisions	2013- 2016	States, Territories, Int. Orgs, ICAO	Valid
SDM	c) Develop and update SAR agreements between Rescue Coordination Centres (RCCs) of adjacent States and SAR service international agencies, as required	2013- 2016	States, Territories, Int. Orgs	Valid
3031	d) Foster the establishment of joint aeronautical/maritime SAR Committees, including the integration of voluntary SAR organizations as well as the development of agreements between all stakeholders of the national SAR service	2013- 2016	States, Territories, Int. Orgs, ICAO	Valid
	 e) Develop human resource and training planning strategy in line with ICAO SAR provisions 	2013- 2016	States, Territories, Int. Orgs, ICAO	Valid
	f) Monitor implementation progress	2013- 2016	ICAO, States/ Territories	Valid
GPIs	GPI/6: Air Traffic Flow Management; GPI/9: Situational Av	vareness		



the NAM/CAR Regions adopted, in principle, the 18 Block 0 (B0) modules

15 of the modules are detailed in RPBANIP

RPOs contain the basic elements to be implemented for the different ASBU B0 Modules



ASEP, OFPL and WAKE - shall be included in future reviews of the RPBANIP, if required



RPO and ASBU Block 0 relationship

ASBU		Airp	PIA1 ort Opera	tions			PIA2 SWIM				Global (PIA3 Collaborat	tive ATM				PIA4 jectory-ba Operation	
RPO	B015 RSEQ	B0 65 APTA	B070 WAKE	B075 SURF	B0 80 ACDM	B025 FICE	B030 DAIM	B0105 AMET	B010 FRTO	B035 NOPS	B084 ASUR	B085 ASEP	B086 OPFL	B0101 ACAS	B102 SNET	B005 CDO	B020 CCO	B040 TBO
PBN Implementation		X							х							X	х	
FUA									Х									
DCB	X									Х								
ATM Situational Awareness	X			х							х				Х			X
Improve SAR																		
Improve Cap/Efficiency Aerodrome Operations				x	x													
COM					X	X								Х				X
AIM							Х											
MET								X										



SAMPLE of TARGETS : RPBANIP

ASBU B0 Module	Element	Targets
B0-10/FRTO: Improved Operations	1. Airspace Planning	100% of States to have completed a PBN plan by Dec. 2018
through Enhanced En-Route Trajectories	2. Flexible Use Airspace	50% of selected segregated airspaces available for civil operations by Dec. 2016
B0-15/RSEQ: Improve	3. AMAN And Time-Based Metering	10% of selected aerodromes with AMAN and time based metering by Dec. 2016
Traffic Flow Through Runway Sequencing	4. Departure Management (DMAN)	10% of selected aerodromes with DMAN by Dec. 2016
(AMAN/DMAN)	5. Movement Area Capacity Optimization	20% of selected aerodromes with Airport-capacity calculated by Dec. 2016
B0-40/TBO: Improved Safety and	6. ADS-C Over Oceanic and Remote Areas	80% of selected FIRs with ADS-C implemented by December 2016
Efficiency through the initial application of En- Route Data Link	7. CPDLC	80% of selected FIRs with CPDLC implemented by June 2018
	8. APV with Baro VNAV	80% of instrument runways to have APV with Baro VNAV implemented by December 2016 – Service Providers and users
D0 65 (ADTA: Ordenization	9. APV with SBAS (WAAS)	20% of instrument runways to have APV with SBAS/WAAS implemented by December 2018– Service Providers and users
B0-65/APTA: Optimization of Approach Procedures Including Vertical Guidance	10. APV with GBAS	20% of instrument runways to have APV with GBAS by December 2018 – Initial implementation at some States (services providers)
	11. LNAV	60% of instrument runways to have LNAV procedure implemented by December 2016 – Service Providers and users as per Assembly Resolution A37-11
B0-75/SURF Safetv and Efficiency of	12. Surveillance System for Ground Surface Movement (PSR, SSR, ADS B or Multilateration)	30% of selected aerodromes with SMR/ SSR Mode S/ ADS-B/ Multilateration for ground surface movement by June 2018 States/airport operator



Recommendation 6/1 – Regional performance framework – planning methodologies and tools

That States and PIRGs:

a) finalize the alignment of regional air navigation plans with the Fourth Edition of the *Global Air Navigation Plan* (Doc 9750, GANP) by May 2014;

b) focus on implementing aviation system block upgrade Block 0 Modules according to their operational needs, recognizing that these modules are ready for deployment;

c) use the eANPs as the primary tool to assist in the implementation of the agreed regional planning framework for air navigation services and facilities;

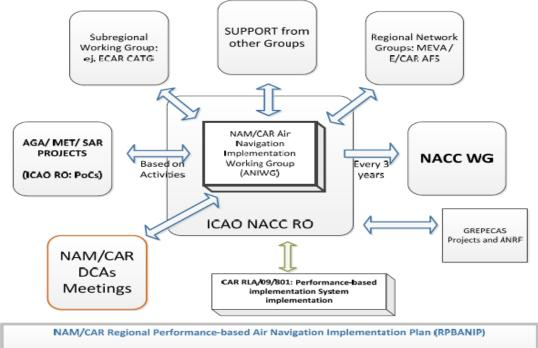
d) involve **regulatory and industry personnel** during all stages of planning and implementation of aviation system block upgrade modules;

e) develop action plans to address the <u>identified impediments</u> to air traffic management modernization as part of aviation system block upgrade planning and implementation activities;



NAM/CAR SUPPORT AND IMPLEMENTATION WORKING GROUP

http://www.icao.int/NACC/Pages/ nacc-regionalgroups-aniwg.aspx



AVIATION SYSTEM BLOCK UPGRADES (ASBU)



CAPACITY & EFFICIENCY

ASBU adopted modules

North American, Central American and Caribbean Regional Office (NACC) Office

NACC Home

Overview

About NACC

Holidays

eDocuments

Regional Groups

Port-of-Spain Declaration

Meetings

Global Aviation Dialogues (GLADs)

NAM/CAR Regional Performance-Based Air Navigation Implementation Plan - RPBANIP ICAO > North American, Central American and Caribbean Regional Office (NACC) Office > Regional Groups

Regional Groups

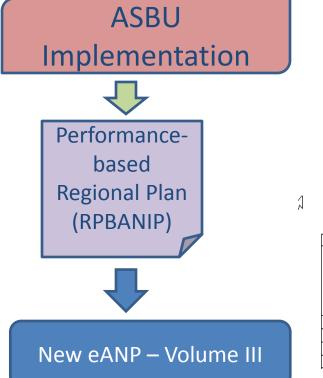
Links to Regio	onal Groups
CAR/SAM Regional Planning and Implementation Group (GREPE)	CAS)
Regional Aviation Safety Group – Pan America (RASG-PA)	
Collaborative Arrangement for the Prevention and Managemen	t of Public Health Events in Civil Aviation (CAPSCA)
NAM/CAR Air Navigation Implementation Working Group (ANI/W	G)
Haiti Civil Aviation Steering Committee (Haiti CASC)	
Eastern Caribbean Civil Aviation Technical Group (E/CAR/CATG)	
Eastern Caribbean Network Technical Group (E/CAR/NTG)	
MEVA III Operational Site (MEVA III)	
NAM/CAR Civil Aviation Training Centres Working Group (NAM/C	CAR/CATC/WG)

http://www.icao.int/NACC/Pages/regional-groups.aspx



ICAO CAPACITY & EFFICIENCY

CAR/SAM eANP Vol III- Regional follow-up/ Operational improvements



Volume III contains dynamic/flexible plan elements related to the implementation of the air navigation system and its modernization in line with the ICAO Aviation System Block Upgrades (ASBUs) and associated technology roadmaps described in the Global Air Navigation Plan (GANP).

Appendix B - Main Planning Table Template

			Objecti	ves			Priorities and targe	ts	Reference
Block	ASBU modules and elements Enablers	Performance Improvement Area	Applicable or not in [<mark>Region</mark>] (Yes/No)	Regional planning elements	Enablers	Priority allocated in [<mark>Region</mark>]	Target(s) in [<u>Region</u>]	Indicator(s) / Metric(s)	Supporting Planning Document (ANRF, other)



CAR/SAM eANP Vol III- Regional follow-up/ Operational improvements

	TABLE OF CONTENTS
(CAR/SAM) AIR NAVIGATION PLAN	PART 0 — Introduction
	PART I — General Planning Aspects (GEN)
	Table GEN III-1 – Implementation Indicator(s) for each ASBU Block 0 Module
VOLUME III	Appendix A – Sample Template for Air Navigation Report Form (ANRF)
	Appendix B – Main Planning Table Template
	PART II — Air Navigation System Implementation
2002 337, Values III	



CAR/SAM eANP Vol III- Regional follow-up/ Operational improvements

<u>Planning</u>: objectives set, priorities and targets planned at regional or sub-regional levels;

Implementation monitoring and reporting: monitoring of the progress of implementation towards targets planned.

<u>Guidance</u>: providing regional guidance material for the implementation of specific system/procedures in a harmonized manner.





The management of Volume III is the responsibility of the GREPECAS.



N

CAPACITY & EFFICIENCY CAR/SAM eANP Vol III- Follow-up to mandatory requirements and operational improvements

Follow-up to operational improvements

TABLE GEN III-1 a)_ CAR IMPLEMENTATION INDICATOR(S) FOR EACH ASBU BLOCK 0 MODULE

Explanation of the Table

- 1 Block 0 Module Code
- 2 Block 0 Module Title
- 3 High level Implementation Indicator/ Module elements
- 4 Remarks (include any specific selection or applicable ATS units, aerodromes, etc.)

Module Code	Module Title	Implementation Indicator	Remarks
В0- АРТА	Optimization of Approach Procedures including vertical guidance	% of international aerodromes having at least one runway end provided with APV <u>Baro</u> -VNAV or LPV procedures	4

\mathbf{v}

Appendix B - Main Planning Table Template

			Objecti	ves			Priorities and targe	ts	Reference
Block	ASBU modules and elements Enablers	Performance Improvement Area	Applicable or not in [<mark>Region</mark>] (Yes/No)	Regional planning elements	Enablers	Priority allocated in [<mark>Region</mark>]	Target(s) in [<mark>Region</mark>]	Indicator(s) / Metric(s)	Supporting Planning Document (ANRF, other)

23



CAPACITY & EFFICIENCY CAR/SAM eANP Vol III- Follow-up to mandatory requirements and operational improvements

Follow-up to mandatory requirements

Volume II represents the CAR/SAM Region requirements to fulfil the air navigation agreements reached in respect of the facilities and services necessary to support



General and Specific Regional Requirements n the Region.

	TABLE/TABLA CNS II-2007													
Colum 1 2 3	Adı Ad		TABLE MET II-1 - M	ETEORO	DLOGICAL WATC	H OFFIC	ES							
·	Ang	L3	FIR or CTA Where Meteorologi is Required	cal Service	Responsible Meteorolog Office	gical Watch	Meteo	Be Pro	al Servi ovided	ice To				
S New Orle Miami SF	Antig	State	Name	ICAO Location Indicator	Name	ICAO Location Indicator	SIGMET (WS)	SIGMET (WV)	SIGMET (WC)	SIGMET (WA)				
vew Yor		1	2	3	4	5	6	7	8	9				
ntral /	Arger		Ezeiza	SAEF	BUENOS AIRES/ Aeroparque, Jorge Newbery	SABE	Y	Y		N				
l		Argentina	Comodoro Rivadavia	SAVF	COMODORO RIVADAVIA/General Mosconi	SAVC	Y	¥		N				
			Córdoba	SACF	CORDOBA/ing. Aer. A.L. Taravela	SACO	Y	Y		N				



Volume III, Part II provides the implementation status of the requirements detailed in Volume II.



ICAO CAPACITY & EFFICIENCY CAR/SAM eANP Vol III- Follow-up to mandatory requirements and operational improvements

CAR/SAM eANP Vol III- Current Status

GREPECAS Decision PPRC/4-3 POSPOSTMENT OF APPROVAL OF CAR/SAM eANP VOLUME III

Considering the upcoming GANP update by ICAO and the importance of aligning the Volume III to these requirements:

a) The Secretariat the circulation of Vol III until the Sixth Version of the GANP is available;

b) States to continue using their Regional Performance-based Air Navigation Plans (SAM-PBIP y RPBANIP) for the development of their National Air Navigation Plans



