NACC Office



Regional Implementation



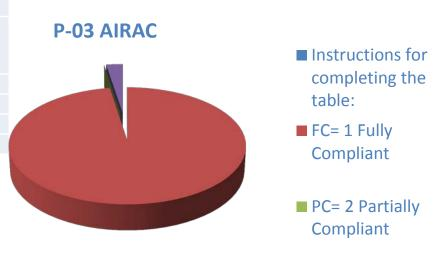
Regional Performance Framework for Air Navigation System linked to new GANP and ASBU





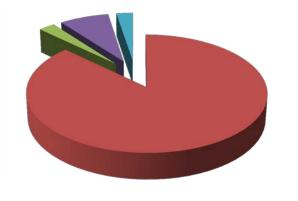
Roadmap Phase 1

		P-03 AIRAC	
Instructions for completing the table:		Count	Percentage no segmented
FC= 1	Fully Compliant	38	97.43%
PC= 2	Partially Compliant	0	0.00%
NC= 3	Not Compliant	1	2.56%
N/A= 0	Not Applicable	0	0



P-04 (EFOD)

		P-04 (EFOD)	
Instructions for completing the table:		Count	Percentage no segmented
FC= 1	Fully Compliant	34	87.18%
	Partially Compliant	1	2.56%
NC= 3	Not Compliant	3	7.69%
N/A= 0	Not Applicable	1	2.56%

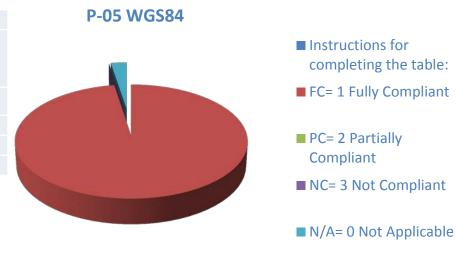


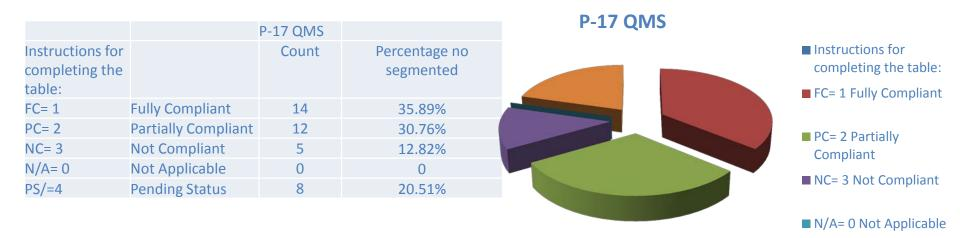
- Instructions for completing the table:
- FC= 1 Fully Compliant
- PC= 2 Partially Compliant
- NC= 3 Not Compliant
- N/A= 0 Not Applicable



Roadmap Phase 1 cont...


		P-05 WGS84	
Instructions for completing the table:		Count	Percentage no segmented
FC= 1	Fully Compliant	38	97.43%
PC= 2	Partially Compliant	0	0.00%
NC= 3	Not Compliant	0	2.56%
N/A= 0	Not Applicable	1	0







Phase 1





St. Kitts & Nevis (T&T)

St. Vincent and the

Grenadines (T&T)
Trinidad & Tobago

St. Lucia (T&T)

United States

Phases 1 to 3

Phase 3

25%

25%

25%

45%

95%

State	Phase 1 Consolidation	Phase 2 Going Digital (estimated)	Information Management (estimated)
Antigua & Barbuda (T&T)	87.5%	40%	25%
Bahamas	62.5%	11%	0%
Barbados	87.5%	40%	20%
Belize (COCESNA)	87.5%	55%	35%
Canada	100%	100%	89%
Costa Rica	100%	20%	0%
Cuba	100%	44%	30%
Dominican Republic	100%	60%	35%
El Salvador	87.5%	11%	0%
Grenada (T&T)	7 5%	40%	25%
Guatemala	7 5%	11%	0%
Haiti	25%	10%	0%
Honduras (COCESNA)	87.5%	55%	35%
Jamaica	60%	10%	0%
Mexico	100%	78 %	50%
Nicaragua	100%	11%	10%

40%

40%

40%

65%

100%

87.5%

87.5%

87.5%

100%

100%

NACC Region eAIP Status

• eAIP Implementation :

States

- Canada, Dominican Repúblic, Mexico, Trinidad and Tobago ECAR eAIP (Antigua and Barbuda, Grenada, St. Kitts and Nevis, St. Lucia, St. Vincent and the Granadinas, Anguila, British Virgin Islands, Montserrat, Turks and Caicos)
- United States. COCESNA (Belize, Costa Rica, El Salvador, Guatemala, Honduras, Nicaragua)

Territories

France: Antillas Francesas (Guadaloupe, Martinique, St. Barthelemy, St. Martin, St. Pierre et Miquelon

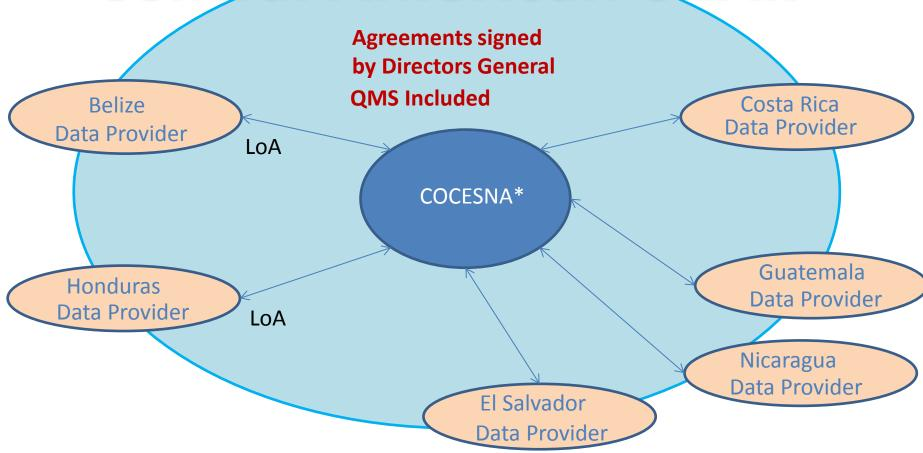
- United Kingdom: Anguila, Bermuda, British Virgin Islands, Cayman Islands, Montserrat, Turks and Caicos
- United States: Puerto Rico, Virgin Islands

AIP printed version:

- Haiti, Jamaica, Cayman Islands
- Barbados
- Cuba (eAIP on development)

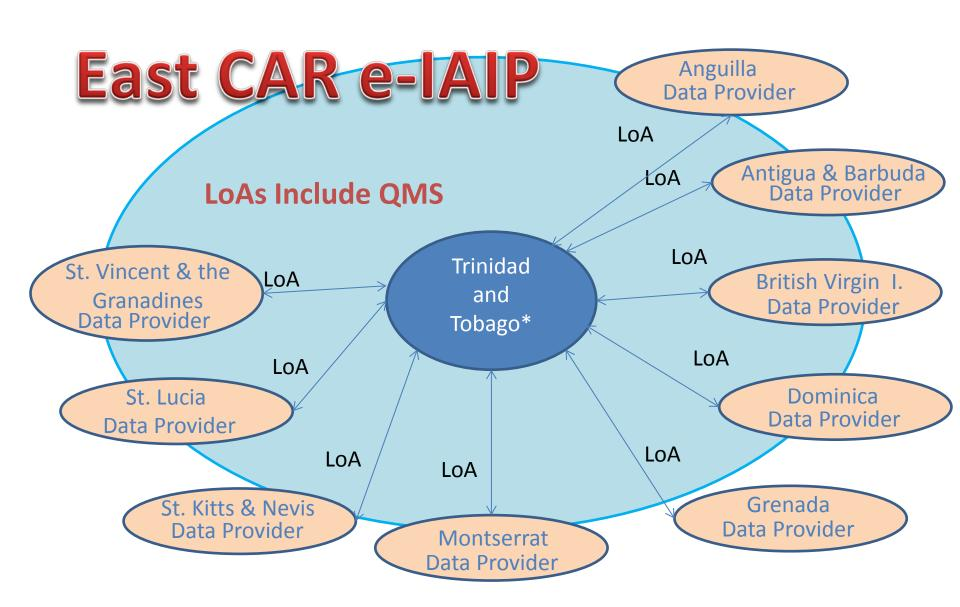


Central American e-IAIP

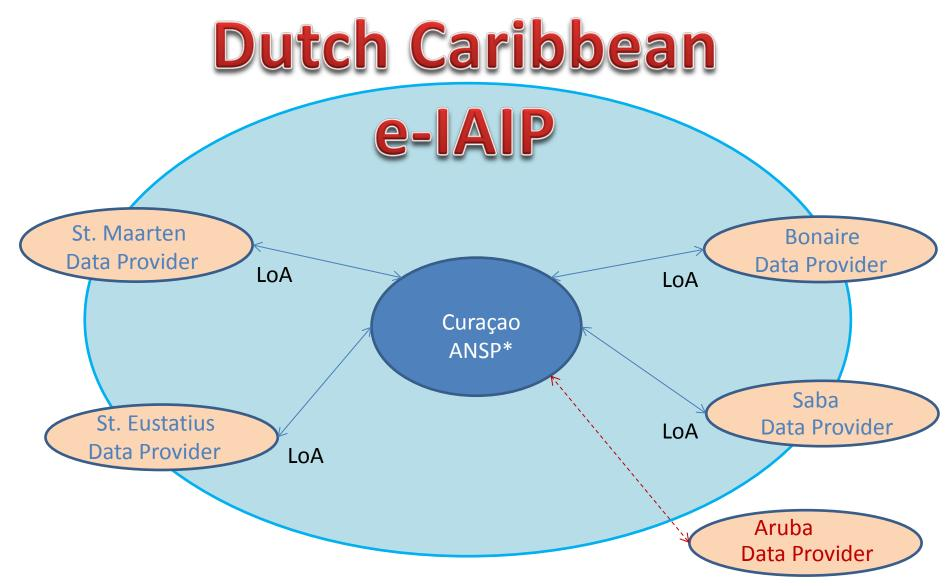


*Corporación Centroamericana de Navegación Aérea









LoA under preparation between Authorities (not yet included in Dutch e-IAIP)



