
ATCSCC HURRICANE DESK



Air Traffic Control System Command Center Briefing



Federal Aviation Administration

ATCSCC Hurricane Desk May 2016

Hurricane History

Data from 1949 in the Pacific, from 1851 in the Atlantic





ATCSCC Hurricane Desk

May 2016



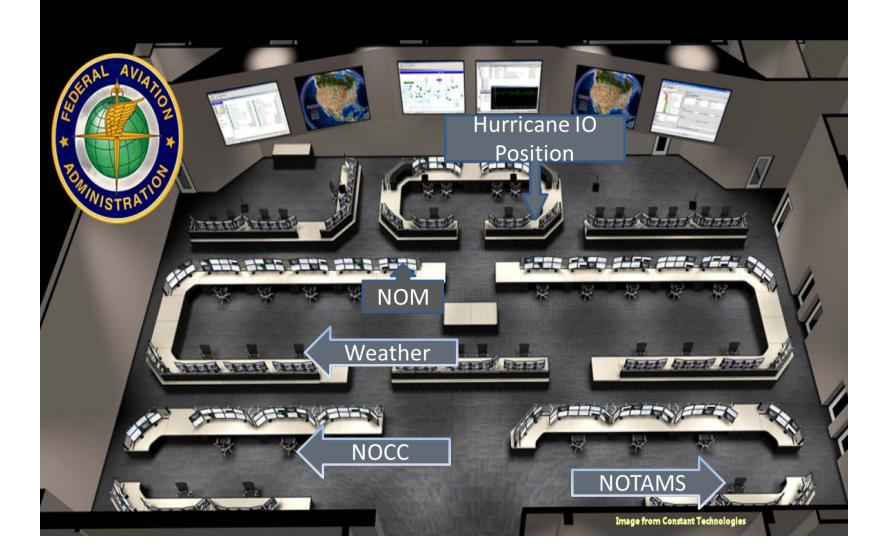


ATCSCC Hurricane Desk May 2016












BRIEFING CONTENT

- Air Traffic Control System Command Center (ATCSCC) Responsibilities
- ATCSCC Hurricane Desk
 - Overview
 - Information Gathering
- Reconnaissance Flights (TEAL and National Oceanic Atmospheric Administration (NOAA)
- Hurricane Teleconferences (Telcons)
 - Procedures
 - Format
 - Advisories



NATIONAL HURRICANE OPERATIONS PLAN (NHOP)



National guidance for Hurricane operations is covered in the NHOP.

www.ofcm.gov/nhop

ATCSCC responsibilities in the NHOP are covered in the DCC 7200.100 (DCC SOP) and listed below.

ATCSCC Hurricane Desk May 2016



ATCSCC National Operations Manager (NOM) must:

- 1. Review the Tropical Cyclone Plan of the Day (TCPOD) at http://www.nhc.noaa.gov/reconlist.shtml by 1830 UTC. Normal notification of scheduled National Hurricane Operations Plan (NHOP) flights is accomplished through the TCPOD (1 June through 30 November).
- 2. Activate a Hurricane Desk, when required.



ATCSCC National Operations Manager (NOM) must:

- Give the Hurricane Desk at International Operational (IO) a copy of the Tropical Cyclone Plan of the Day (TCPOD).
- Review the Mission Coordination Sheet provided by the flying unit. Give a copy to the Hurricane Desk at the International Operational (IO) position.



The Hurricane Desk/IO must:

- Review the TCPOD at http://www.nhc.noaa.gov/reconlist.shtml, by 1830 UTC.
 Normal notification of schedule NHOP flights is accomplished through the TCPOD (1 June through 30 November)
- 2. Activate the Hurricane Desk, when required. (Consider emailing an advisory and/or announcing the activation of the Hurricane Desk on the Planning Telcon.)



The Hurricane Desk/IO must:

 Prepare a public FEA (Flow Evaluation Area) based on the latitude/longitude points specified in the Mission Coordination sheet when a mission is scheduled to be flown. The FEA naming convention is the aircraft call sign. Modify the FEA when requested by the affected facilities.

(The flying unit will fax their Mission Coordination Sheet to the ATCSCC and affected ARTCCs 1-2 hours prior to the flight departure time.)



The Hurricane Desk at the IO position must:

4. Coordinate with the impacted ARTCCs as required and designate a Primary ARTCC when the Operations Area includes multiple ARTCCs.

5. Conduct hurricane and customer telecons, as necessary



HURRICANE DESK OVERVIEW

THE INTENT OF THE ATCSCC "HURRICANE DESK"

Provide an informational conduit for the impact of hurricanes on Air Traffic.



HURRICANE DESK OVERVIEW

Hurricane impact to Air Traffic can include, but not limited to:

- Airport closures
- ATC-0 events
- Evacuation assistance
- Route closures
- Reconnaissance flight coordination



HURRICANE DESK OVERVIEW

Hurricane impact to Air Traffic can include, but not limited to:

- Airport Customs
- TSA-Security
- Airport and Airline personal
- Disaster recovery assistance
- Fuel availability



HURRICANE DESK FOCUS

- Determine the impact to Air Traffic caused by Hurricanes.
- Host special telcons to open lines of communication and create common situational awareness between ANSPs, customers and the FAA.
- Coordinate, as needed, the movement of Reconnaissance flights with Air Traffic Facilities.
- Assist the ATCSCC (Command Center) Emergency Management Center (EMC) when directed by the NOM.



INFORMATION GATHERING

- 1. DCC Weather Unit
- 2. National Hurricane Center

http://www.nhc.noaa.gov/

3. Weather Underground

http://www.wunderground.com/tropical/

4. Weather Channel

http://www.weather.com/newscenter/

hurricanecentral/?from=sitemap



INFORMATION GATHERING

- National Hurricane Center (NHC) issues forecasts and advisories at 0500/1100/1700/2300 EDT.
- NHC issues updated advisories every three hours once landfall is imminent.
- NHC public advisories/forecasts is the only data DCC uses for the public telcons.



HURRICANE RECON FLIGHTS



Background:

Air Force 53rd Reserve Weather Reconnaissance Squadron (53WRS) <u>TEAL flights</u> and National Oceanic and Atmospheric Administration (NOAA) have responsibility for flying hurricane reconnaissance missions. The flights are flown in support of the NHOP and are coordinated through the ATCSCC. The ATCSCC and ARTCCs are responsible for coordination in support of the NHOP.



HURRICANE RECON FLIGHTS



Due to the important nature of hurricane reconnaissance flights, ATC priority handling is provided to TEAL and NOAA flights to ensure the necessary meteorological data is collected as specified in FAA Order 7110.65.



HURRICANE TELCON OVERVIEW

- The intent of the DCC Hurricane Telcon is to provide common situational awareness of a hurricane's impact to Air Traffic.
- The telcon procedures and format are detailed at the International Operations area located in the "Hurricane Telcon Guidelines" binder.



During the hurricane season (June 1-November 1) the IO Position will be responsible to take the lead in initiating U.S. and International Hurricane Telcons. These telcons are designed to bring all affected FAA Facilities, Aviation Navigation Service Providers (ANSPs) and customers together to provide common situational awareness of a hurricane's impact to Air Traffic. (High profile Hurricane events can greatly increase participants on the telcons.)



HURRICANE TELCON OVERVIEW

- The telcons will follow a preset format to provide for consistency and thoroughness.
- Telcons will begin once the NHC determines that landfall is imminent within 48 hours.
- Telcons will be held at 1230Z and 2200Z.



- **Step 1:** Telcons For Atlantic and Gulf of Mexico will be triggered at 1230Z and 2200Z when a Hurricane Telcon is requested or impact to FAA facilities is expected. Telcons for Pacific storms will be coordinated as needed with the twice daily format.
- **Step 2:** ATCSCC Planner position briefs the telcon time on the Ops Planning Telcon and add it to the Operations Plan Advisory.



The ATCSCC Weather Unit will provide a copy of the National Hurricane Center's Atlantic Tropical Outlook. Once a Tropical Storm or Hurricane has developed the synopsis will be updated every six hours. Part of the update shows the forecasted track of the storm. Once the storm has developed to hurricane force and it is projected to make landfall within 48 hours the Hurricane Desk/IO will trigger a "Hurricane Telcon".

Note: Telcons can be conducted on an "as needed" tactical basis when conditions warrant.



- **Step 3:** Post the Hurricane Telcon time/phone number/pin on the Operational Information System (OIS) Summary page.
- **Step 4:** Create an Adhoc Telcon with the pin 2333#. Determine needed participants and call the facilities prior to the telcon start. Ensure the DCC WX Unit is prepared to provide an overview of the hurricane on your telcon. Ensure the NOCC is prepared to provide an equipment/navaid update.



- **Step 5:** Conduct the Hurricane Telcon. Follow the telcon format in the next section.
- **Step 6:** Brief the NOM on the Hurricane Telcon outcomes. The NOMs will page out all the Hurricane Telcon information.
- **Step 7:** Send out an advisory addressing the Hurricane Telcon outcomes.



DCC 10/28/12 HURRICANE SANDY TELCON_FYI IMPACTED AREA: U.S. EAST COAST WIND ESTIMATES: MONDAY MORNING: DC METROS 34030G45, NY METROS 02030G55 MONDAY EVENING: DC METROS 34035G55, NY METROS 04040G65 TUESDAY: DC METROS 24030G50, NY METROS 15035G55 WEDNESDAY: DC METROS SW 10G20, NY METROS SOUTH 15G30 STORM SURGE: DC METRO CHANCES OF SURGE GREATER THAN 2' IS LOW NY METROS 6' TO 11' SURGE POSSIBLE PHL SURGE 2'-4' POSSIBLE NY HIGH TIDE: (BATTERY PARK) MONDAY 1232Z/0053Z ATCSCC TUESDAY 1307Z/0133Z WEDNESDAY 1341Z-0214Z SANDY PUBLIC ADVISORY – NHC ADVISORY 25 LOCATION - 575 MILES SOUTH OF NY MAX SUSTAINED WINDS - 75 MPH - NORTHEAST AT 14 MPH MOVEMENT Hurricane NY/DC/PHL/BOS AIRPORTS. ALL REPORT NORMAL OPERATIONS AT PRESENT. CONTINGENCY PLANNING FOR MOST AIRPORTS WILL BE CONDUCTED TODAY AND TOMORROW. MASS TRANSIT: MASS TRANSIT AURHORITY OF NEW YORK ADVISES THE TRAIN AND SUBWAY SYSTEM WILL CEASE OPERATIONS AT 2300Z. THE BUS SYSTEM WILL BE DISCONTINUED AT 0100Z. BOS MASSPORT ADVISES WINDS OF 50KTS COULD STOP SERVICE. Advisory WASHINGON DC, NO DECISIONS MADE AT THIS TIME. PHL HOLDING A MEETING AT 1600Z TO DISCUSS THE SCENARIO. AIRPORT INFORMATION: .. LGA, NYPA ADVISES A 4' STORM SURGE COULD PUT THE RWY'S UNDERWATER. .. JFK IS A LITTLE BETTER THAN LGA REGARDING SURGE. RWY'S 4L AND 31R TEND TO FLOOD LAST. .. IAD OPEN, SEEING A REDUCTION IN THE SCHEDULE. THE EMERGENCY OPERATION CENTER WILL BE ACTIVATED LATER TODAY. ... PHL'S BRIDGE TO THE AIRPORT COULD BE EFFECTED BY HIGH WINDS, NO DEFINITE PARAMETERS AT PRESENT. CONTROL TOWER WIND THRESHOLDS TOLERANCES. WINDS IN THE RANGES BELOW COULD PROMPT EVACUATIONS: IAD-75 KTS EWR-70 KTS PHL-65 KTS BWI-70 KTS JFK-70 KTS BOS-70 KTS DCA-60 KTS LGA-CAT III WINDS FLIGHT STATUS: FOR NY/DC/PHL/BOS SEVERAL AIRLINES ARE STILL IN THE PLANNING STAGES. OVERALL CONSENSUS IS A SCHEDULE REDUCTION TODAY AND TONIGHT. SEVERAL CARRIERS ARE CANCELLING SERVICE MONDAY. TUESDAY IS BEING EVALUATED AT PRESENT. WINDS WILL STILL BE STRONG ON TUESDAY AND POTENTIAL DAMAGE COULD PROMPT FURTHER CANCELLATIONS. DAILY TELCONS WILL OCCUR AT 1215Z AND 2200Z. CUSTOMERS AND FACILITIES NOTE NEXT PLANNING TELCON 28/2200Z TO PARTICIPATE CALL USA NUMBER 540-359-3200, PIN 2333#. ALTERNATE USA PHONE NUMBER 540-422-3158 QUESTION: ATCSCC INTERNATIONAL POSITION 540-422-4158 **REPLACES ATCSCC ADVZY 024** 281540-282200

Sandy



Step 8: Enter a telcon synopsis in the (NTML).

National Traffic Management Log (NTML)

	-	ndpes Photo Viewer			- 0 -
	Print :	* E-mail Burn * Open *			
				NTML DCC NE 04 Apr 2016 1752	
		iew Tools Information Print Reports Link Search			
	1012	ATL VMC ANR:287/27L/28 AAR(Strat/Syn):132/132 (splates at 1020 by ABO) - LMK: ATL	AT		
SO ISC atry	2040	CLE VMC ARR:6. DEF:0E ANF(Strat/Dyn):4),40 ADF:43 (updated at 1036 by CLE)	28		
	3040	0.7 VMC AFFL18F/18C/23 DEFL18C/18L AFF(Strat/Syn)192/92 ASE80 (updated at 2038 by 0.7) Fed by 0.17/MMC/FC - LW2 0.7	28		
TN STN	1105	DAY VMC ARR:246,/248 DEP:246,/248 AAR(Strat/Dyn):45/45 ADR:45 (updated at 1052 by 220) Fed by 220/TC/25	м		
	1305	180 VMC ARR:28L/298 50F128,/298 AAR(Strat/Dyn)152/52 ADR:52 (spdated at 1052 by 203) Fwd by 203/7C/25	м		
fing (1305	CVC VMC ARR:150C/DBL 567:130C/DBL/27 AAR(Strat/Dyw):64,64 ADR:64 (updates at 2052 by 220) Fee by 220/7C/13	38		
	1143	LGA VMC ARR:21.5 04 DEF:13 AAR(Strat,0ye))36/38 ARR:38 (updated at 1039 by LGA) Fee by LGA/LGR/DY - LMX: LGA	vī		
	1200	CHE VHC ARE:28, DEP;28, AAR(Strat/Dyn);28/28 ADR:28 (splates at 1156 by 220) FHE by 223/TC/25	VI.		
	1204	LEX VMC ARE:22 DEF:22 AAR(Strat/Dyn):28/28 ADA:28 (updated at 1156 by ZID) Fwd by ZID/TC/23	vt		
	1247	PIT VMC ARR/286/286 06P1286/28C AAR(Strat/Dyn):80,00 AD4:30 (Ventet at 1245 By PIT)	UL.		
	1307	RCE VMC ARR:26L/25R DEF:R3RL/25L AMI(3Crat/3yn):08/64 A03:Chosed Rumsigs/Tachegos ARR:54 RBC:RMY 308/38L CLSP UFA RMC 359/37L CLSP 1300-13002 (spdated at 1356 by F11) Fed by F11/7B-/CL	м		
	1324	RES INC. ARTICLE INFORMATION AND CONTRACTORY (2017) RELEARCH INTERVIEW OF 2017 AND ARTICLE INFORMATION WILL DIVISION, FOR EMBADY CONDITION/SINK, DEPICTION MASSING Some Releand, DEPICTION AND ARTICLE AND ARTICLE INFORMATION THEODODICATI THE SAY AS INCERS. (updated at 1315 by ADV) - Ling: RES.	vt		
	1537	PES VMC ARR:101/308 0EF130L/308 AAR(Strat/AyA):32/28 AD310THER ADR:28 (updated at 1523 by 2MA)	72		
	1555	PHL VHC ARE:279/75/26 DEF:27L/75 ARE(Strat/Syn):050/52 ADI:Closed Rammps/Taximays ARE:52 (updated at 1545 by PHL) - LMC: PHL	vī		
	1558	IAD LVMC ANRIERCISC DEPIDO ANRICERVAL/DVV):74/64 ADIUSTMER ADRIAG EMULTORCASTED LUMERING VISIBELITY AT 19002. POSSIBLE SIMULS OPERATION. (updated at 1900 by PCT) - LMU IAD	vi		
	1558	ATL VMC 007:282/278 ADR:300 FMC:84/282 Open. (speated at 1545 by ATL) Fwd by ATL/TMDC/80 - LMC: ATL	74		

ATCSCC Hurricane Desk May 2016



Step 9: Update the Operational Information System (OIS). Post the time, phone number/pin of the next Hurricane Telcon.

				OIS - Moz	ila Firefox								- 9
Ele Edit View History Bookr	marks <u>T</u> oois <u>H</u> elp												
OIS	4D-												
tims.timi.nas.faa.gov/o	bis/							r 🕄 🔡 🖬 G	oogle				R 🕹 🖆
													× -
ATCSCC Intranet 🚸 Advisory	/ Database 🧇 OIS 👳 P	koute Mgmt 1001 🦧	DTO Recap Report										
NUNTERN ADMINIST	(Note: This page will refresh every minute. Last updated Fri, 22 Jul 2016 15:57:50 UTC.)												
	NATIONAL PROGRAMS												Edit
	PROGRAM NAME	START	END	SCOPE			REASON		AVG	AAR	PR	ADVZY	DA
	SEA	1500	0359	ALL+CZV AP		WEATHE	R / LOW CEILIN	GS	30	38	38	053	DA
WINDLY SYSTEM COM	GROUND STOPS East												
ATCSCC	ARPT UPD	ATE	POE	SCOPE	GROUND STOP	5		REASON					ADVZY
			FUL	SCOPE				READON					ADVZ1
OIS			DELAVIN	FO	F R R				LIESTS				Edit
SYSTEM	ARPT AD DD TIME			DELAY INFO Edit		AREA REO/APVL		ALTITUDE	CAPES REQUESTS		REMARK		
07 22 16	SEA					AREA	REQIAPVE	ALITODE		WIE		REMARKS	
07 22 10	SEA	+15 15	31	WX:Low Ceilings									
1558:31													
			CANCELLED INI					AIRPORT CLOSURES					Edit
S Main Menu Summary	ARPT	TYPE		TIME CANCELLED		ARPT	TIME	R	EASON			REOPEN	
Contingency Plan													
Planned Outages	PRECISION RUNWAY MONITOR UTILIZATION										Edit		
System Impact Reports Int'l Summary		ARPT		START			END				AA	R	
Schedules													
Day Mid	MISCELLANEOUS MISCELLANEOUS NEXT PLANNING TELCON: 1715Z CLT NEW METROPLEX TELCON THROUGH 7/23/16										Edit		
Mid Eve													
East Directory													
West Directory													
Severe WX OPS Plans													

ATCSCC Hurricane Desk

May 2016



Step 10: Keep all NHC's public advisories along with any DCC advisories. Create a hurricane folder and keep all NHC's public advisories, DCC's Hurricane advisories and any related materials.

Step 11: The time to discontinue the Hurricane Telcons will be determined by the NOM after consulting the Hurricane Desk/IO Position and the Planner. These conferences will generally end once the impact to Air Traffic has passed.



TELCON Format/Guidelines

INTRODUCTION:

- Welcome to the 1200z/2200z Hurricane (name) Operational Telcon, (introducing yourself is optional).
- Provide a brief overview of your telcon format, i.e. DCC WX Unit first followed by FAA Facilities/ANSP's, Airport Authorities, NOCC, additional input and questions.

GO TO THE DCC WEATHER UNIT FOR AN UPDATE ON THE HURRICANE STATUS:

• DCC WX will provide an overview of the Hurricane. Some things they may include are the storm direction, speed and forecasted path. Include a recap of all warnings and watches as specified in the NHC Public Advisory.

GO TO THE FAA FACILITIES/ANSP's:

- Discuss the Hurricane's Previous impact the Air Traffic (if practical) followed by the expected future impact.
- Ask about route closures, staffing (will employees be sent home before the storm), equipment/NAVAID status, ATC Alerts/Zero. Will ATC Towers be evacuated, what wind velocity might cause the evacuation? Any flooding concerns?

GO TO THE AIRPORT AUTHORITIES:

• Discuss planned closures, Flight cancellations, flooding concerns, staffing (will employees be sent home before the storm?), can the airport/s accept diversions? Will mass transit be available (what wind velocity will shut down the system, will there be staffing limitations?).

GO TO NOCC:

- They will provide an update on the equipment/navaid status.
- Are there any planned radar shutdowns? What will the trigger be, i.e. wind velocity?

GO TO THE DCC MILITARY UNIT *IF CONDITIONS WARRANT*

• Depending on the strength of the storm, the Military may decide to re-position aircraft to a safer location. The DCC Military Cell will have this information and provide a briefing. You may have to ask them to participate on your telcon. This is typically of interest to the ARTCCs.

GO TO THE CUSTOMERS FOR QUESTIONS, CONCERNS, INPUT

- Questions you may have for the customers might include, planned flight cancellations or perhaps a planned increase in flights for evacuation/recovery efforts.
- Based on the stage of the storm you may want to ask when they expect to resume normal operations.

ANNOUNCE THE NEXT HURRICANE TELCON AND ISSUE THE ADVISORY

May 2016



Introduction:

- Welcome to the 1230z/2200z Hurricane (name) Operational Telcon.
- Provide a brief overview of your telcon format, i.e. DCC WX Unit first, followed by FAA Facilities/ Air Navigation Service Provider (ANSP's), Airport Authorities, National Operation Control Center (NOCC), additional input and questions.



Go to the DCC Weather Unit for an update on the Hurricane status:

 DCC WX will provide an overview of the Hurricane. Some things they may include are the storm direction, speed and forecasted path. Include a recap of all warnings and watches as specified in the NHC Public Advisory.



Go to the FAA Facilities/ANSP's:

- Discuss the Hurricane's Previous impact to Air Traffic (if practical) followed by the expected future impact.
- Ask about route closures, staffing (will employees be sent home before the storm), equipment/NAVAID status, ATC Alerts/Zero. Will ATC Towers be evacuated, what wind velocity might cause the evacuation? Any flooding concerns?



Go to the Airport Authorities:

 Discuss planned closures, flight cancellations, flooding concerns, staffing (will employees be sent home before the storm), can the airport/s accept diversions, will mass transit be available (what wind velocity will shut down the system, will there be staffing limitations).

Go to NOCC:

- They will provide an update on the equipment/navaid status.
- Are there any planned radar shutdowns? What will the trigger be, i.e. wind velocity?



Go to the Air Traffic Services CELL *If Conditions Warrant*

 Depending on the strength of the storm, the Military may decide to re-position aircraft to a safer location. The DCC Military Cell will have this information and provide a briefing. You may have to ask them to participate on your telcon. This is typically of interest to the ARTCCs.



Go to the customers for questions, concerns, input:

- Questions you may have for the customers might include planned flight cancellations or perhaps a planned increase in flights for evacuation/recovery efforts.
- Based on the stage of the storm, you may want to ask when they expect to resume normal operations.

ANNOUNCE THE NEXT HURRICANE TELCON AND ISSUE THE ADVISORY



TELCON ADVISORY TEMPLATE

This template is saved in the email tool.

Select: View/Import, Saved Msgs, hurricane_telcon_ advisory.adzy DCC XX/XX/XX TROPICAL STORM/HURRICANE TELCON_FYI

IMPACTED AREA: [STATE NAME OF STORM AND DESCRIBE IMPACT FOR NEXT 24 HOURS. IF MULTIPLE STORMS LIST SEPERATELY HERE AND IN BODY]

1. [STORM NAME] PUBLIC ADVISORY - [NHC ADVISORY REFERENCED] LOCATION - [AS STATED IN NHC ADVISORY] - HURRICANE WARNING FOR XXX - HURRICANE WATCH XXX

AIRPORT CLOSURES- REFER TO NOTAMS FOR UPDATED LISTING ROUTE CLOSURES - XXX

EASTERN CARIB - PIARCO - ZNY OCEAN - ZSU

CENTRAL CARIB - ZMA - SANTO DOMINGO - KINGSTON - HAVANA

WESTERN CARIB - ZHU - CCFMEX/ZMR - COCESNA

DAILY TELCONS WILL OCCUR AT 1230Z AND 2200Z. CUSTOMERS AND FACILITIES NOTE NEXT PLANNING TELCON XX/XXXZ TO PARTICIPATE CALL USA NUMBER 540-359-3200, PIN 2333#. ALTERNATE USA PHONE NUMBER 540-422-5318

REMARKS: FOLLOWING FACILITIES ARE ENCOURAGED TO PARTICIPATE: [LIST EXPECTED IMPACTED FACILITIES]

REPLACES ATCSCC ADVZY XXX DDHHMM-DDHHMM



Sample Hurricane Advisory

If you are going to add NOTAM numbers to the advisory, it is recommended to add a disclaimer:

"These NOTAM numbers were current at the time this advisory was issued but are subject to change. Check current NOTAMS for updates."

HURRICANE IRENE UPDATE_FYI

UPDATES ADVISORY 045

OVERVIEW:

THE TROPICAL STORM WARNING FROM OCRACOKE INLET NORTH CAROLINA TO CAPE CHARLES LIGHT VIRGINIA...INCLUDING PALMICO...ALBERMARLE...AND CURRITUCK SOUNDS AND CHESAPEAKE BAY SOUTH OF NEW POINT COMFORT...IS DISCONTINUED.

A HURRICANE WARNING IS IN EFFECT FOR...CHINOTEAGUE VIRGINIA NORTHWARD TO SAGAMORE BEACH MASSACGUSETTS...INCLUDING DELAWARE BAY...NEW YORK CITY...LONG ISLAND...LONG ISLAND SOUND...COASTAL CONNECTICUT AND RHODE ISLAND...BLOCK ISLAND...MARTHAS VINEYARD AND NANTUCKET.

A TROPICAL STORM WARNING IS IN EFFECT FOR NORTH OF CAPE CHARLES LIGHT TO SOUTH OF CHINCOTEAGUE VIRGINIA...INCLUDING CHESAPEAKE BAY NORTH OF NEW POINT COMFORT AND THE TIDAL POTOMAC...NORTH OF SAGAMORE BEACH TO EASTPORT MAINE.

THE CENTER OF IRENE WILL MOVE NEAR NEW YORK CITY THIS MORNING...AND MOVE INLAND OVER SOUTHERN NEW ENGLAND BY THIS AFTERNOON...IRENE IS FORECAST TO MOVE INTO EASTERN CANADA TONIGHT.

MAX SUSTAINED WINDS: 75 MPH MOVEMENT: N-NE NEAR 25 MPH

TERMINAL CONSTRAINTS:

BOS/PHL/NY METROS-WIND/RAIN/LOCIGS

AIRPORT INFORMATION:

ACY-NOTAM 08/088

CDW-NOTAM 08/006

EWR-NOTAM 08/182 HPN-NO AD NOTAM IN PLACE...TOWER IS CLOSED

ISP-NOTAM 08/151

JFK-NOTAM 08/272 LGA-NOTAM 08/082

MMU-NOTAM 08/024

PHL-NOTAM 08/187.... POSSIBLE RE-OPENING AT 2000Z

SWF-NOTAM 08/084 TEB-NOTAM 08/140 ENROUTE CONSTRAINTS:

ZNY/ZBW-TSTMS

HURRICANE DESK:540-359-3158 NEXT HURRICANE TELCON: XX/XXXXZ.

540–359–3200 PIN 2333#



Questions?

Thank you tom.a.nielson@faa.gov

ATCSCC Hurricane Desk May 2016

