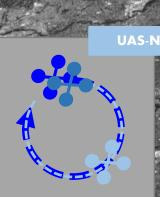
Geofencing and Volumetric Separation Concepts

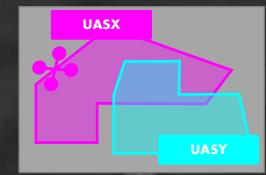
Aaron McFadyen and Terrence Martin

Queensland University of Technology, Australia

aaron.mcfadyen@qut.edu.au



What is the actual air risk of operating here? How high is "high"?



Requires Separation Manned-Unmanned Unmanned-Unmanned

UASZ

QUT

Qualitative, Rule-based Single Operations Semi-automated Approval and Allocation Limited Operational Options Static Allocation

3nm

R

Current Approach

UASY 350

QUT

5nm

3nm

Quantitative, Risk-based (TLS) Single, Multiple Operations Automated Approval and Allocation Flexible Operational Options Static and Dynamic Allocation

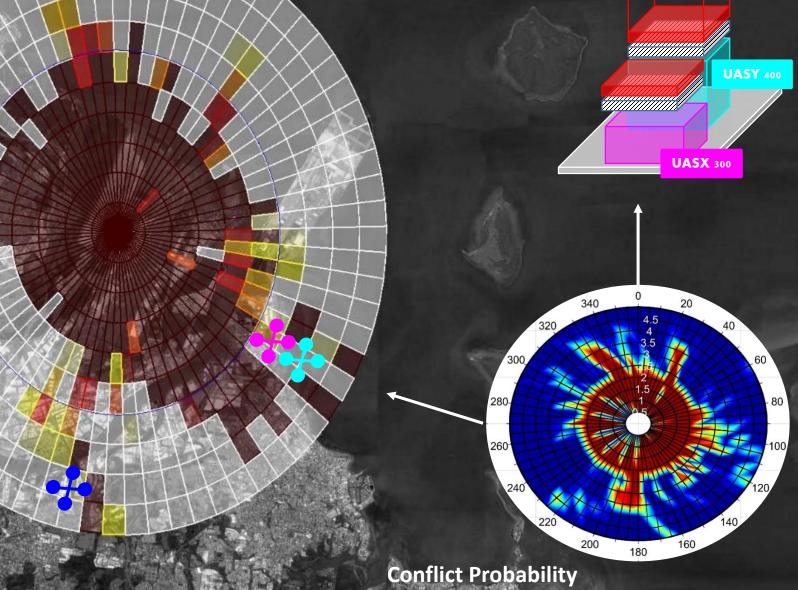
3nm

5nm

Max Safe Altitude



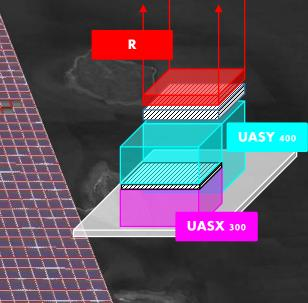
300



Aerodrome Analysis (and Exposure)

R

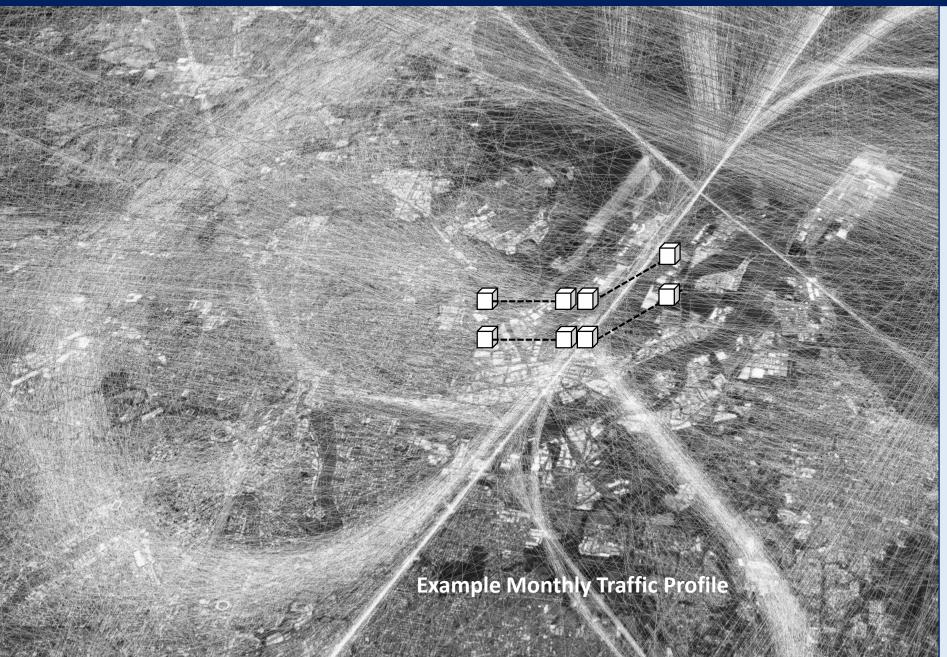
Quantitative, Risk-based (TLS) Single, Multiple Operations Automated Approval and Allocation Flexible Operational Options Static and Dynamic Allocation

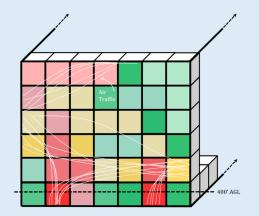


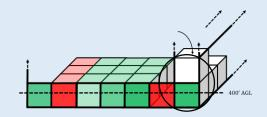
Proposed Approach

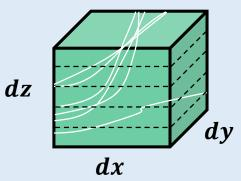
QUT

Airspace Modelling







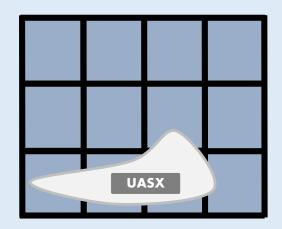


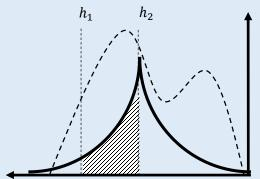
Geofencing and Volumetric Separation Concepts - Single Unmanned Aircraft

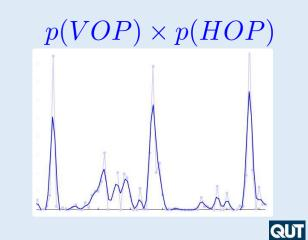


Geofencing and Volumetric Separation Concepts - Single Unmanned Aircraft





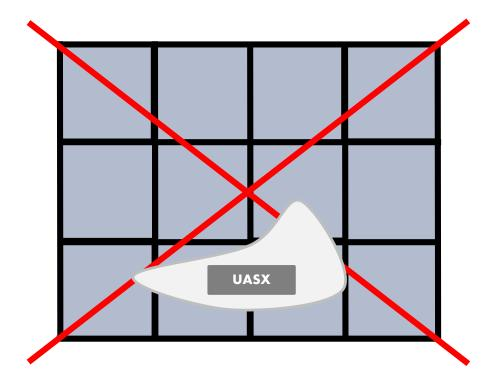


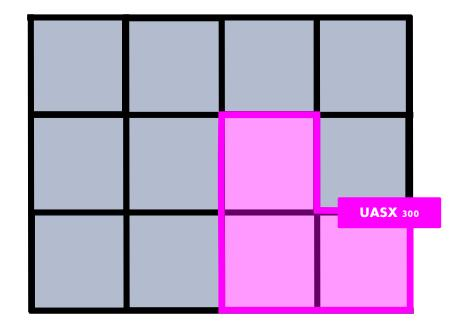


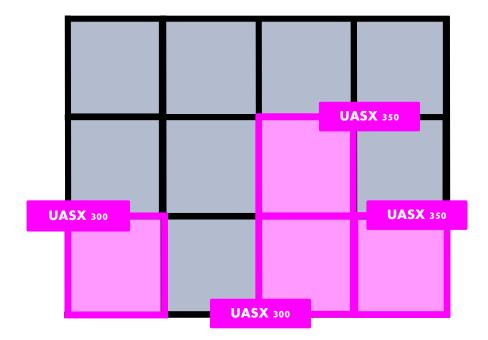
Queensland University of Technology, Australia

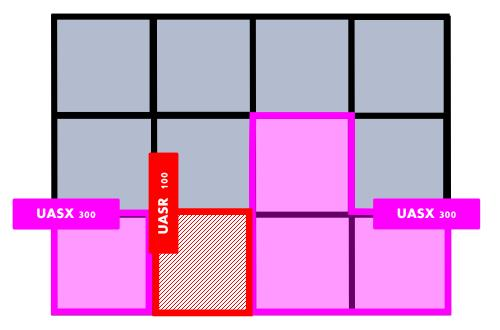
Geofencing and Volumetric Separation Concepts - Single Unmanned Aircraft







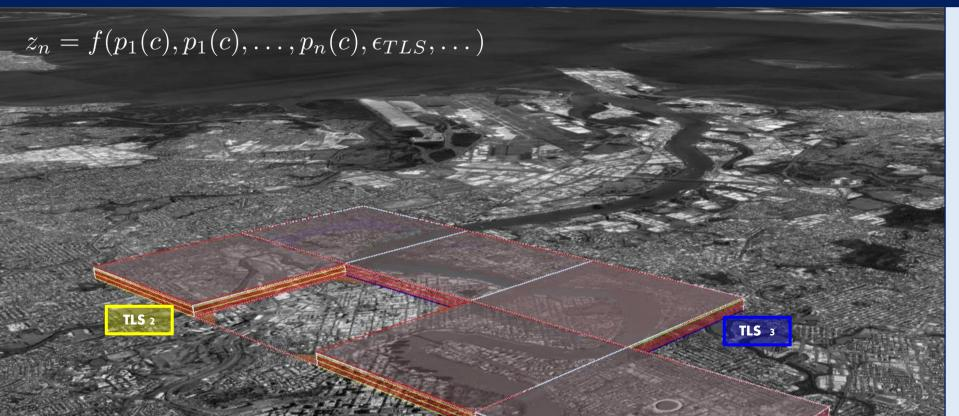




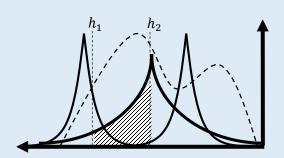
Geofencing and Volumetric Separation Concepts – Multiple Unmanned Aircraft



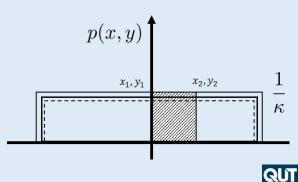
Geofencing and Volumetric Separation Concepts – Multiple Unmanned Aircraft



UASY UASX



 $p_n(VOP) \times p_n(HOP)$



Separation Buffer (manned – unmanned)

TLS 1

Separation Buffer (unmanned – unmanned) Unmanned Flight Layers (TLS 2)

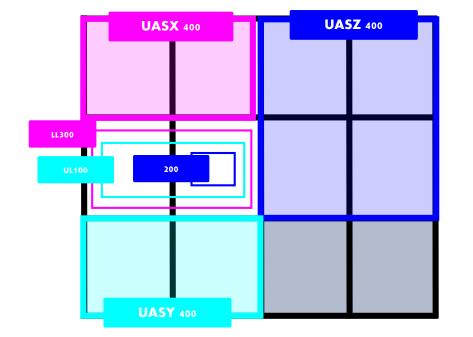
MAP NOT TO SCALE - NOT FOR NAVIGATIONAL PURPOSES

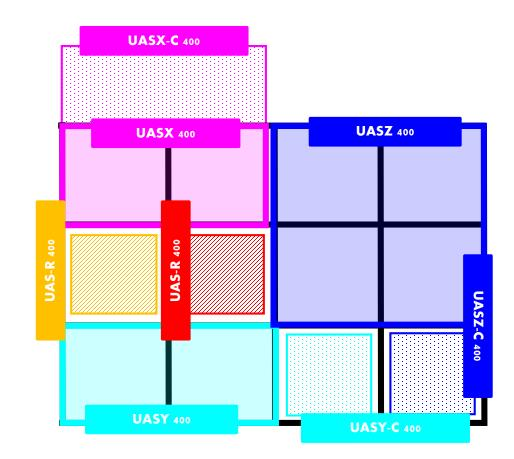
Queensland University of Technology, Australia

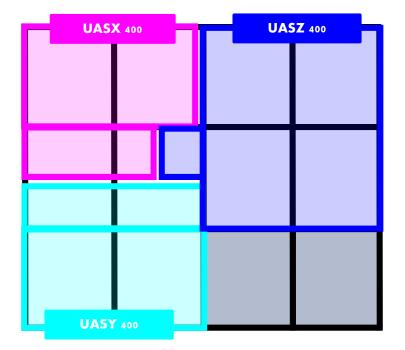
Geofencing and Volumetric Separation Concepts - Multiple Unmanned Aircraft

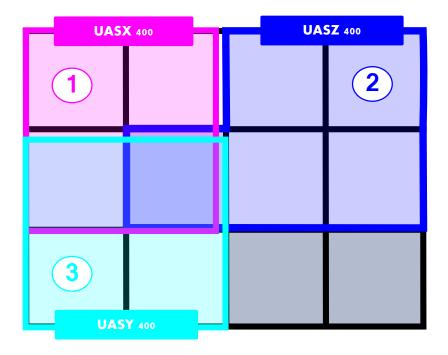


Geofencing and Volumetric Separation Concepts – Multiple Unmanned Aircraft










Geofencing and Volumetric Separation Concepts - Brisbane



Geofencing and Volumetric Separation Concepts - Brisbane



Thanks

Aaron McFadyen Terrence Martin aaron.mcfadyen@qut.edu.au

Acknowledgements (traffic modelling component)

Airservices Australia Queensland Government Thales Australia Ltd.

QUT