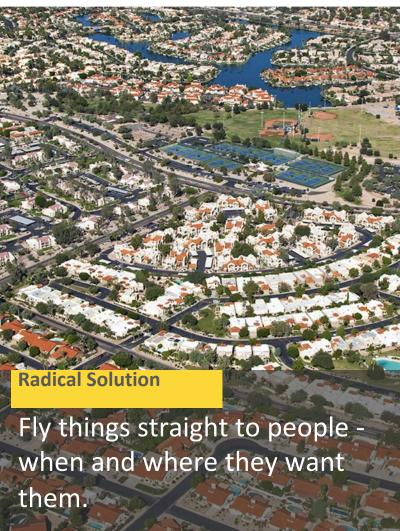

Wing's Delivery Vision








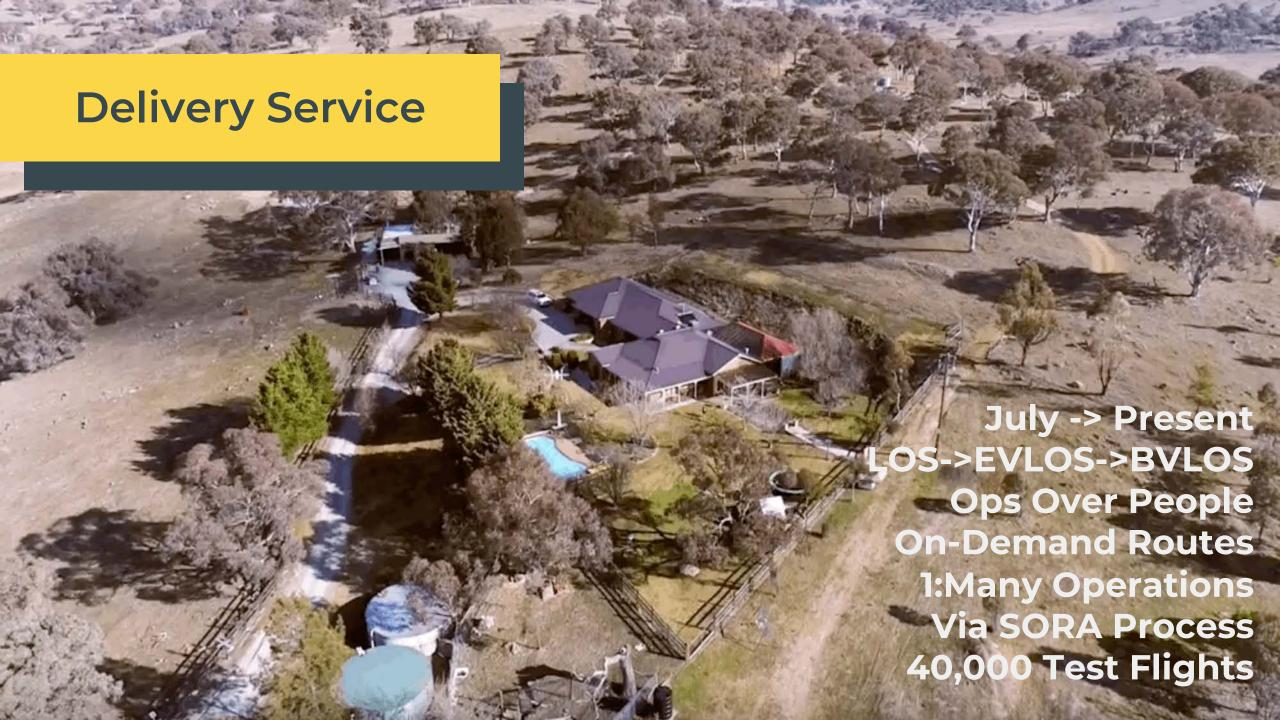
Safe, reliable self-flying vehicles integrated into modern

airspace.


Wing - On Demand Drone Delivery & UTM Platform



Unmanned Traffic Management (UTM) Platform for Complex Operations



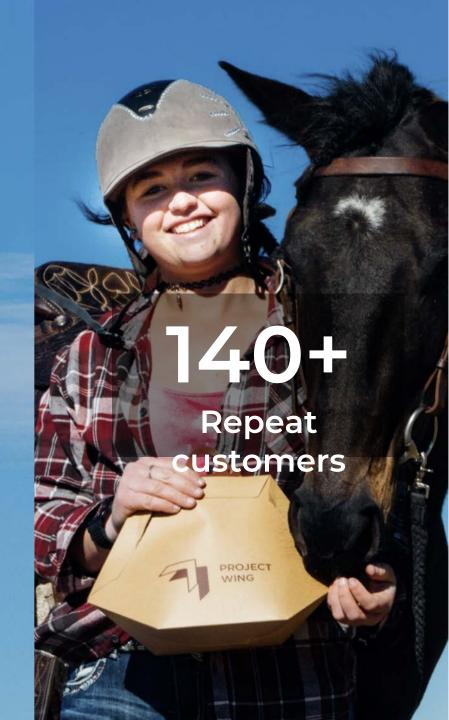
Wing Operations by the Numbers (as 10 Sept)






1500+ Customer Flights





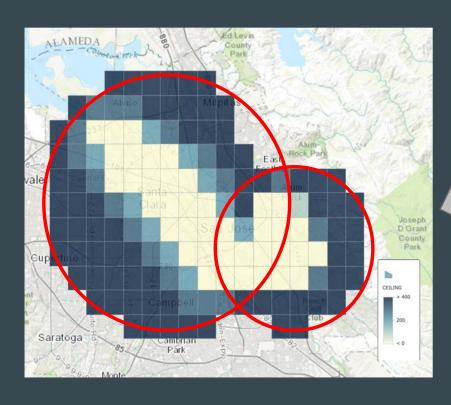




FAA Controlled Airspace Access (LAANC)

CAA/ANSP

- Rules & Data
- APIs

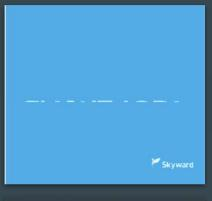


Industry

Partnership
~ 1 yr
Investment
No RFP

Improved
User Compliance
Airspace Access
Workload

- User Interface
- Range of operators







Basic UTM Functions - Free from Wing

Fly/No-Fly Zones



Validate safe areas to fly - pre-flight and in-flight

Rules & Compliance



Validate against flight rules & maintain logbook

Airspace Access & **Approvals**



Simple, automated ways to access controlled airspace

Identification



Remote Identification for Public & Public Safety with Privacy


Conflict **Detection &** Resolution



Identify route conflicts and recommend solutions

USS Collaboration

Open Source solution to facilitate communication amongst USSs





https://groups.google.com/forum/#!forum/interuss-platform https://github.com/wing-aviation/InterUSS-Platform

