

MIDANPIRG/18 and RASG-MID/8 Virtual Meetings

(15 - 22 February 2020)








MIDANPIRG/18, Agenda item 5.2.6: Specific Air Navigation issues

CNS: MID Region Surveillance Plan


Presented by the secretariat





MID Region Surveillance Plan

- The meeting may wish to recall that MIDANPIRG/17 meeting, through Conclusion 17/36, endorsed the MID Region Surveillance plan (ICAO MID DOC 013).
- The CNS SG/10 meeting (Online, 1-3 December 2020) reviewed the changes brought by the GANP 6th edition and agreed that the timeline and content of the MID Region Surveillance Plan should be aligned with the GANP blocks and threads readiness for implementation.
- The CNS SG/10 meeting reviewed and updated the MID Surveillance plan as at **Appendix A**





• The meeting is invited to review and endorse the second version of the MID Region Surveillance Plan, and agree to the following Draft Conclusion

MIDANPIRG Draft Conclusion 18/XX: MID Region Surveillance Plan

Why	Provide guidance on Surveillance planning and implementation at Regional and National level
What	Endorsement of the Second version of the MID Region Surveillance Plan
Who	MIDANPIRG/18
When	February 2021





DRAFT MIDANPIRG CONCLUSION 18/XX: UPDATED OF THE MID REGION SURVEILLANCE PLAN (ICAO MID DOC 013)

That, the ICAO MID Doc 013 - MID Region Surveillance Plan, Edition XX is endorsed and be posted by the ICAO MID Office on the website.





Surveillance Monitoring Matrix

- The meeting may wish to recall that MIDANPIRG/17 agreed to monitor the surveillance capabilities in the MID Region through MID ANP Vol III by adding Surveillance Monitoring Matrix.
- The Surveillance Monitoring Matrix has been included to the MIDANP, VOL III. The CNS SG/10 reviewed the Matrix and proposed to add a column regarding ADS-B Mandate (effective date and reference regulation) as at **Appendix B**.
- The CNS SG/10 also urged States to populate their data. Seven (7) States provided their data (Bahrain, Iraq, Jordan, Oman, Qatar, Saudi Arabia and UAE)






ACTION BY THE MEETING

The meeting is invited to:

- a) review, update, as deemed necessary, and endorse the 2nd version of the MID Region Surveillance Plan at Appendix A; and
- b) Urge States, that have not provided their data to the Surveillance Monitoring Matrix to do so.













MIDANPIRG/18 & RASG-MID/8-PPT/34 Appendix A

MID Doc 013



INTERNATIONAL CIVIL AVIATION ORGANIZATION

MIDDLE EAST AIR NAVIGATION PLANNING AND IMPLEMENTATION REGIONAL GROUP (MIDANPIRG)

MID REGION SURVEILLANCE PLAN

EDITION APRIL 2019 FEBRUARY 2021

Developed by:

MIDANPIRG COMMUNICATION, NAVIGATION AND SURVEILLANCE SUB-GROUP (CNS SG)

TABLE OF CONTENTS

1.	Background3
2.	Introduction
3.	Surveillance in GANP4
4.	Surveillance Technologies5
	4.1 Primary Radar5
	4.2 Secondary Radar (SSR/MSSR)5
	4.3 Mode S Radar6
	4.4 ADS-B
	4.5 ADS-C7
	4.6 MLAT7
	4.7 Surveillance Camera8
5.	Comparison between Surveillance Technologies8
6.	Operational Requirements9
7.	Baseline in the MID Region9
8.	MID Region Surveillance Plan10
Ref	erences12

1- BACKGROUND

Aeronautical surveillance systems are major elements of modern air navigation infrastructure required to safely manage increasing levels and complexity of air traffic. The sixteenth meeting of Air Navigation Planning and Implementation Regional Group in the Middle East (MIDANPIRG/16) tasked the CNS SG through Decision 16/24 to develop the MID Region Surveillance Plan based on the Regional operational requirements, Users' capabilities and specificities of the Region:

DECISION 16/23: MID REGION SURVEILLANCE PLAN

That, the MID Region Surveillance Plan be developed by the CNS SG, based on the operational needs identified by the ATM SG.

The Global Air Navigation Plan (GANP) through B0-ASUR, defined the possibility of using lower_cost ground surveillance supported by <u>new</u>-technologies such as ADS-B OUT and Wide Area Multilateration (MLAT) systems.

This document reviews the available surveillance technologies and highlight their strengths and weaknesses. The plan timelines are divided into three stages; short-term until 2020, mid-term from 2021 to 2025, and long-term beyond 2025.

2- INTRODUCTION

The surveillance service delivered to users may be based on a mix of three main types of surveillance:

- a) independent non-cooperative surveillance: the aircraft position is derived from measurement not using the cooperation of the remote aircraft; like Primary Surveillance Radar (PSR);
- b) independent cooperative surveillance: the position is derived from measurements performed by a local surveillance subsystem using aircraft transmissions. Aircraft derived information (e.g., pressure altitude, aircraft identity) can be provided from those transmissions, like Secondary Surveillance Radar (SSR) and Multilateration; and
- c) dependent cooperative surveillance: the position is derived on board the aircraft and is provided to the local surveillance subsystem along with possible additional data (e.g., aircraft identity, pressure altitude). Like Automatic Dependent Surveillance-Broadcast (ADS-B) and Automatic Dependent Surveillance-Contract (ADS-C).

The main applications of ATC Surveillance in civil aviation are:

- 1- Aerodrome Control Service;
- 2- Approach Control Service; and
- 3- Area Control Service; and-
- 4- Surface/ Ground Management


3- SURVEILLANCE IN GANP

The GANP addressed the operating and emerging Surveillance technologies through the thread Alternative Surveillance in block 0 (B0-ASUR), the technologies laid down in that module are $ADS-B_3$ -Out and MLAT, and Mode S.

The lower costs of dependent surveillance infrastructure (ADS-B and MLAT) in comparison to conventional radars support business decisions to expand radar-equivalent service volumes and the use of radar-like separation procedures into remote or non-radar areas.

The eleventh Air Navigation Conference recommended ADS-B on 1090MHz for international use and this is happening. Equipage rate is growing together with for Mode S, airborne collision avoidance system (ACAS) and ADS-B OUT-mandates. ADS-B OUT, Version 2 also provides ACAS RA DOWNLINK information.

The GANP Surveillance roadmap is depicted in **figure (1)**. <u>Alternative Surveillance elements</u> as mentioned in the GANP 6th edition, are listed in figure (2)



ASUR-B2/1	Evolution of ADS-B and Mode S
ASUR-B2/2	New community based surveillance system for airborne aircraft (low a
ASUR-B3/1	New non-cooperative surveillance system for airborne aircraft (mediur
ASUR-B4/1	Further evolution of ADS-B and MLAT

MID Surveillance Plan

m altitudes)

Figure (2)

4- SURVEILLANCE TECHNOLOGIES

4-1 Primary Radar

Primary Surveillance Radar (PSR) derives aircraft position based on radar echo returns, PSR transmits a high-power signal, some of which is reflected by the aircraft back to the radar. The radar determines the aircraft's position in range from the elapsed time between transmission and reception of the reflection.

Surface Movement Radar (SMR) is the most widely used non-cooperative surveillance system for aerodrome surveillance. SMR is amay use a primary radar that for providesing surveillance cover for the manoeuvring area, which is defined as that used for the take-off, landing and taxiing of aircraft. In A-SMGCS, the non-cooperative surveillance service is typically provided by one or several SMRs.

Millimetre radar is an emerging technology used for aerodrome surveillance which provides higher resolution than traditional SMR. Millimetre Radar and SMR can be used for FOD Detection.

The strengths and weaknesses below are related to the PSR.

4-1-1 Strengths

- independent Radar, does not require any specific equipment of the aircraft (Transponder).
- 4-1-2 Weaknesses
 - 4 does not provide the identity or the altitude of the Aircraft
 - cannot be easily sited in oceanic locations, or rough terrain such as in mountainous regions
 - PSR has a heavy reliance on mechanical components with large maintenance requirements
 - 🜲 high CAPEX
 - \downarrow can report false target
 - 4 depends on the cross section of the target
 - Silence Cone
 - **4** Requires high transmission power.

4-2 Secondeary Surveillance Radar (SSR/MSSR)

A surveillance radar system which uses transmitters/receivers (interrogators) and <u>Aircraft</u> transponders.

4-2-1 Strengths

- **u** receive aircraft data for barometric altitude <u>and</u>, identification code
- 4 depends on Reply pulses, which are stronger than echo signals used in Primary Radar.
- Separate frequency spectrum for transmission and reception, Clutter reduction

4-2-2 Weaknesses

- 🜲 high CAPEX
- cannot be easily sited in oceanic locations, or rough terrain such as in mountainous regions
- has a heavy reliance on mechanical components with large maintenance requirements
 Silence Cone
- Silence Cone

4-3 Mode S Radar

An enhanced mode of SSR that permits selective interrogation and reply capability.

4-3-1 Strengths

- improve shortage and constraints in Mode A codes (Aircraft ID)
- **4** backward compatible with transponder mode A/C
- **4** ability to download enhance surveillance information
- ↓ increase in data integrity by the use of a parity check mechanism.
- ↓ high parametric altitude accuracy (Coding of altitude data in 25-foot increments).

4-3-2 Weaknesses

- **4** has a heavy reliance on mechanical components with large maintenance requirements
- cannot be easily sited in oceanic locations, or rough terrain such as in mountainous regions
- high CAPEX
- Silence Cone

4-4 ADS-B

Dependent surveillance is an advanced surveillance technology that allows avionics to broadcast an aircraft's identification, position, altitude, velocity, and other information.

4-4-1 Strengths

- improve shortage and constraints in Mode A codes (Aircraft ID)
- Low ground infrastructure cost
- ♣ Easy to maintain
- The non-mechanical nature of the ADS-B ground infrastructure make it easy to relocate and maintain.
- it to be sited in locations that are difficult for radar installations, like hilly areas, filling the surveillance gap between radar coverage
- **u** provide radar-like separation procedures into remote or non-radar areas
- Use of dependent surveillance also improves the search and rescue support provided by the surveillance network, ADS-B's positional accuracy and update rate allows for improved flown trajectory tracking allowing for early determination of loss of contact and enhances the ability for search and rescue teams to pinpoint the related location
- 🜲 no Silence Cone

4-4-2 Weaknesses

- ♣ aircraft must be equipped with ADS-B OUT
- ✤ dependent on GNSS, outage of GNSS affect ADS-B

4-5 ADS-C

The aircraft uses on-board navigation systems to determine its position, velocity and other data. A ground ATM system establishes a "contract" with the aircraft to report this information at regular intervals or when defined events occur. This information is transmitted on point-to-point data links.

4-5-1 Strengths

- can be easily sited in oceanic locations, or rough terrain such as in mountainous regions
- **4** does not need ground infrastructure <u>when supported via satellite systems</u>
- ♣ minimal-low investment cost at ANSP
- use of dependent surveillance also improves the search and rescue support provided by the surveillance network

4-5-2 Weaknesses

- ↓ high cost per report, as the airline use third party network.
- ↓ long latency when satellite used.

The ADS-C used in Oceanic and remote areas (non-Radar area), therefore, it will be excluded in the next section as it's not applicable in the MID Region.

4-6 MLAT

MLAT is a system that uses currently existing aircraft transponder signals to calculate, usually as a minimum, a three-dimensional position. it requires a minimum of four receiving stations to calculate an aircraft's position. If the aircraft's pressure altitude is known, then the position may be resolved using three receiving stations.

MLAT can act in two modes; Passive mode where it uses the existing transmissions made by the aircraft, or active mode, one interrogator (at least) to trigger replies in the manner of Mode S SSR interrogations.

The technique <u>is-can be</u> used to provide surveillance over wide area (wide area MLAT system - WAM).

4-6-1 Strengths

- can make use of currently existing aircraft transmissions, does not requires specific avionic.
- improve shortage and constraints in Mode A codes (Aircraft ID)
- provides a transition to an environment where the majority of aircraft will be equipped with ADS-B.
- 🜲 no Silence Cone.

4-6-2 Weaknesses

- **u** requires multiple <u>receiving</u> sensors to calculate aircraft's positions
- ↓ high running cost; including maintenance; telecommunication; multiple secured sites
- needs a common time reference to determine the relative TOA of the signal at the receiving stations (time-stamped by a common clock or synchronism by a common reference such as GNSS)

4-7 Surveillance Cameras

Surveillance Camera can be used to send Hhigh-resolution images at the airport to a workstation in the control tower. Surveillance Camera is an enabler to run remotely aerodrome control as in ASBU module B1-RATS. The air traffic controller can monitor air traffic via screens which provide an image that corresponds to the view through the window in a traditional control tower.

	PSR	MSSR	Mode S	ADS-B	MLAT
1)Required Avionics	No avionics required	Transponder is required Mode A/C	Transponder is required Mode S transponder	Transponder is required ADS-B or 1090 ES (Mode S + ADS-B)	Transponder is required Can process data from all ADS-B/ES, Mode S, Mode A/C
2)Information Provided	Range and Azimuth	Mode A codes, Pressure altitude	Mode A codes; Pressure altitude; 24-bit address of the aircraft; aircraft "on- the-ground" status; aircraft ID; aircraft pressure- altitude with 25-ft resolution; and other information	Position, flight level (barometric), position integrity, geometric altitude (GPS altitude), 24 bit unique code, Flight ID, velocity vector, vertical rate, emergency flags, aircraft type category	Position, flight level (barometric), calculated altitude, 4 digit octal identity, calculated velocity vector +mode s data
3)Accuracy & update rate	Accuracy depends on target cross- section and range	Dependent on range	Dependent on range	High accuracy ,inherent accuracy of the GPS determined position, and very high update rate	High accuracy at Local Area (LAM), less accurate for Wide Area (WAM) Some MLAT has its own of source of synchronization GNSS is critical for <u>some</u> MLAT <u>based on GNSS</u> for time <u>provisionsynchronization</u> .

5- COMPARISON BETWEEN SURVEILLANCE TECHNOLOGIES

4)Coverage	Up	to 250	250 NM	250 NM	250 NM	**Depending on the
, 8	-	NM			Traffic	geometry, number of
	_				density can	sensors, hilly areas
					affect the	requires more sensors
					coverage	requires more sensors
5)Failure effect			Total loss of	Total loss of	Total loss of	Partial or negligible,
			coverage	coverage	coverage	(N-1) principle
	•	6) Cost	*			
		<1 G 1				
		6.1 CA	PEX			
Sensor Purchase	Ver	y high	High	high	very low	Depending on geometry,
Site requirement	One	site	One site	One site	One site	Multiple sites required
(Civil work,	requi	red	required	required	required	
renting/buying	High	cost of	High cost of	High cost of	Cost less	
land(s), fence,,			the tower	the tower		
etc.)						
		6.2 OPI	EX			
Maintenance cost	Heav	y vy	Heavy	Heavy	Low	High maintenance costs
(periodic,		tenance	maintenance	maintenance	maintenance	to multiple sites
preventive,	(mec	hanical	(mechanical	(mechanical	cost	*
emergency)	parts)	parts)	parts)		
	Dual		Dual	Dual	Dual	Multiple Dual Telecom.
Telecommunication	Teleo	com.	Telecom.	Telecom.	Telecom.	connections Required
media	conn	ections	connections	connections	connections	From the sensors sites to
	Requ	ired	Required	Required	Required	the ATM centre
	from	the	from the	from the	from the	
	sense	or site.	sensor site	sensor site	sensor site to	
	to the	e ATM	to the ATM	to the ATM	the ATM	
	centr	e	centre	centre	centre	
Site physical	One	secured	One secured	One secured	One secured	Multiple secured
Security	site		site	site	site	Sites

*The cost does not take into consideration fleet equipage cost

6. **OPERATIONAL REQUIREMENTS**

The need to increase the availability of Surveillance services and to cover the gap areas in the MID Region.

7. BASELINE IN THE MID REGION (20/3/20191/12/2020)

- All MID State uses SSR/MSSR, some States Uses PSR for Security and Safety purposes. Any user charges associated with existing PAR installations should be eliminated.
 - Bahrain, Egypt, Oman and UAE implemented MLAT at International Aerodromes and Lebanon plan to do same.
 - ADS-B has been implemented at some States as backup and complementary means to the MSSR in Egypt, Iraq, Jordan, Sudan and UAE.
 - > Bahrain has implemented ADS-B for Vehicle Tracking purpose.
 - Bahrain, Egypt, Iraq, Jordan, Oman, Qatar, <u>Saudi Arabia</u>, Sudan and UAE have installed SSR Mode S

Saudi Arabia is using Combined PSR/MSSR and standalone MSSR Mode S in major TMAs to ensure adequate level of surveillance redundancy and identification of all flights;

- UAE issued ADS-B/Out carriage Mandate as of 01 January 2020, ADS-B IN capability shall not be carried unless approved by the GCAA.
- Saudi Arabia issued ADS-B/Out carriage Mandate as of 01 January 20203 for all airspace users flying in Class A, B, C, D and E.
- Class A and B.
- Other ICAO Regions/States mandated carriage of ADS-B; Australia, Europe and United States (FAA) in 2020.
- Several ADS-B mandates worldwide will_may accelerate the ADS-B equipage. However, Regional Airline, General flights and Military aircraft impeding the ADS-B implementation in the MID Region.
- Saudi Arabia is implementing A-SMGCS systems at all Intl. airports listed in ICAO MID ANP. Each A-SMGCS system is composed of: 1) an SMR system, 2) a network of MLAT and ADS-B ground Stations with required central processing and monitoring systems.
- 8- Surveillance Plan
- 8.1 Short Term (201820 20204)
 - Make full use of SSR Mode 'S' capabilities, reduce reliance on 4-digit octal code.
 - States to consider emerging dependent Surveillance technologies (ADS-B and MLAT) in their National Surveillance Plans.
 - Non-cooperative Surveillance radars maybe retained for Airports and approach services based on States operational needs (detection drones with large Radar Cross Section (RCS), detection of non-equipped vehicle,...,etc).
 - ➢ ADS-B/Out Implementation:
 - 1- Prioritize ADS-B/Out implementation in areas where there is no radar coverage surveillance.
 - 2- State shall conduct safety assessment for ADS-B/ MLAT implementation as per *Reference [5]*. Where there is a lack of ADS-B avionics equipage, MLAT can be an alternative mean to meet specific surveillance requirements
 - 3- The proportions of equipped aircraft are critical for the ADS-B deployment., *t*Therefore, States should <u>early</u>-involve <u>early in their joint</u> <u>planning and decision-making process</u>. Subsequently, States should <u>effectively communicate the change, the rationale and the impact Users, communicate the change, the rationale and the impact.</u>
 - 4- States are encouraged to use INCENTIVE strategy with stakeholders to accelerate ADS-B equipage; incentive approach might be financial or operational incentive or combined (e.g. Most Capable Best Served principle, waive fees).
 - <u>MLAT/SMR/ADS-B</u> to be implemented at Aerodrome to enable A-SMGCS

- States to share RadarSSR/ADS-B data to improve boundary coverage and enhance the surveillance availability services. These type of surveillance data have very limited military.
- Space based ADS-B can be used where installation of ground based surveillance sensor is not possible due to geography and other security reasons.
- Video Surveillance Camera System can be used to operate Remote Control Tower (RATS B1/1).
- When operationally required, MLAT/SMR/Camera-Video Surveillance System to may be implemented at Aerodrome for Ground/ Surface Management service.

8.2 *Mid Term* (2021-2024 <u>2025 - 2030</u>)

- Space based ADS-B can be used where installation of Sur sensor is not possible due to geography and other security reasons.
- > ADS-B/Out Implementation (*High proportion of ADS-B equipage is anticipated*):
 - 1- ADS-B to be implemented for Area and approach Control Services, where implementation would bring capacity and operational efficiencies;
 - 2- Relocate, as appropriate, <u>any existing WAMLAT</u> Sensors to work as ADS-B receivers provide more explaination to make it more clear.
- States to share Radar/ADS-B data to improve boundary coverage and enhance the surveillance availability.
- <u>Retain some SSR Mode S Radar as backup-supplement/ backup to ADS-B. States</u> <u>should develop progressive rationalization plans base on consultations with</u> <u>aviation stakeholders.</u>
- The existenceIntroduction of Multi-constellation GNSS (GPS, Galileo, GLONASS, ..., etc.) may reduces the likelihood of ADS-B outage linked to GNSS interference events. However, necessary ICAO standards will need to be completed before any avionics deployment can be expected. Any use of multi-constellation capability should follow natural avionics life-cycle and should not be mandatory.
- Implementation of Airborne Collision Avoidance System (ACAS_X) adapted to trajectory-based operations with improved surveillance function supported by ADS-B aimed at reducing nuisance alerts and deviations (ACAS B2/1)-
- States to develop required certification requirements for RPAS equipped with ACAS X (detect and avoid system), the ACAS systems for RPAS use multiple surveillance sensor inputs to determine the position and velocity of nearby aircraft (ACAS B2/2)
- ICAO will be able to assign additional 24-bit addresses (adoption of Annex 10, VOL III amendment) to States who have a small number of addresses (such as 1024) and for allocating codes to surface vehicle.

8.3 Long Term (2025<u>031</u> Onward)

 \rightarrow

- ADS-B is foreseen to be main Surveillance technology. The existence of Multiconstellation GNSS (GPS, Galileo, GLONASS, ..., etc.) reduces the likelihood of ADS-B-outage.
- Globally harmonized Airlines to upgrade ADS-B/Out Avionic to ADS-B in/out. Provided a global agreement is reached on the avionics requirements and standards; there is a harmonized and clear definition of roles, responsibilities, and liabilities of pilots and air traffic controllers should be developed in support of ADS-B IN applications. Subsequently, airlines and ATS providers should conduct and a cost and benefit analysis is conducted that presents for ADS-B IN to determine if ______-a positive business case for airlines and ATS providers.

REFERENCES

- [1] ICAO Annex 10, Aeronautical Telecommunication.
- [2] ICAO Doc 9924, Aeronautical Surveillance Manual

[3] ICAO Doc 9869, Performance-Based Communication and Surveillance (PBCS) Manual

[4] ICAO Doc 9994, Manual on Airborne Surveillance Applications

- [35] The <u>Global Air Navigation Plan (9750), 6th edition Aviation System Block Upgrade</u> Doc, July, 2016. https://www4.icao.int/ganpportal/
- [64] ICAO Doc 9871, Technical Provisions for Mode S Services and Extended Squitter.
- [57] ICAO circular 326, Assessment of ADS-B and Multilateration Surveillance to Support Air Traffic Services and Guidelines for Implementation
- [86] EUROCONTROL Standard Document for RADAR Surveillance in EN-Route Airspace and Major Terminal Areas.
- [97] Guidance Material on Comparison of Surveillance Technologies (GMST), APAC Region.

[10] ICAO Global Navigation Satellite System (GNSS) Manual (Doc 9849)

APPENDIX B

Surveillance Implementation Monitoring Table

EXPLANATION OF THE TABLE

Column

- 1 Name of the State / ATS Units where Radar service provided
- 2 Surveillance Gap
 - Y Yes, non-radar covered area (GAP) exist
 - N No, GAP areas not existed
- 3 Multi- Surveillance Data processing capability
 - Y Yes, implemented
 - N No, not implemented
- 4 Surveillance Sensor used
 - Y Yes, implemented
 - N No, not implemented
- 5 Dual Surveillance sources
 - Y Yes, available
 - N No, not available
- 6 Issuance of ADS-B Carriage Mandate

N – No, not issued Date – effective date of ADS-B carriage mandate Reference - link to mandate regulation

	Surveillance	Multi- Surveillance			Surveillanc	e Sensor Us	ed		Dual Surveillance Sources	ADS-B ca	rriage mandate
ATS Units Served	S Units Served Caps Data Processing SSD SSD		ADS-B	Data Sharing		Date	Reference				
1	2	3			4				5		6
Bahrain											
Bahrain ACC	N	Y	Y	Y	Y	Y	N	Y	Y	-	
Bahrain APP	N	Y	Y	Y	Y	Y	N	Y	Y	-	
OBBI TWR/GND	N	Y	Y	Y	Y	Y	Y	Y	Y	-	
Egypt											
Cairo ACC	N	Y					Y		Y	_	
Cairo APP	N	Y								-	
HELX TWR/GND	N										
HECA TWR/GND	Ν					Y					
Aswan APP	Ν										
HESN TWR/GND	Ν										
Alex APP	Ν										
Luxor APP	Ν										
Hurghada APP	Ν										
Sharm APP	N										
HEBA TWR/GND	N										
HESH TWR/GND	N										
HEGN TWR/GND	N										
Iran		•									

B-2

Tehran ACC											1
Esfahan APP											I
Mashhad APP											I
Mehrabad APP											1
Shiraz APP										_	1
OIII TWR/GND										_	1
OIIE TWR/GND										_	1
Iraq						1					
					1	I					
Baghdad ACC	Y	Y	Y	Y	Y	Ν	N	Ν			1
Baghdad APP	Y	Y	Y	Y	Y	N	N	N			1
ORBS TWR/GND	N	Y	Y	Y	Y	N	N	N			1
Jordan					1		1				
Amman ACC	.						*7		• •		1
	Y	Y	N	Y	Y	N	Y	N	Y		1
Amman APP	N	Y	Ν	Y	Y	Ν	Y	N	Y		1
OJAI TWR/GND	Ν	Y	Ν	Y	Y	N	Y	N	Y		1
OJAQ TWR/GND	N	Y	N	Ν	N	N	Y	N	Ν		1
Kuwait			I I		1		1				
V									.	_	
Kuwait ACC	Ν	Y			Y	N			Y		1
Kuwait APP	Ν	Y			Y	Ν			Y		1
OKBK TWR/GND	Ν	Y				N					

MIDANPIRG/18- RASG-MID/8-PPT/34 Appendix B

Beirut ACC				Y	Y	N					
Beirut APP				Y	Y	N				-	
OLBA TWR/GND						N					
Libya		•	•		_		1				
										_	
										_	
Oman											
Muscat ACC	N	Y	Y	Y	Y	N	N	N	Y	_	
OOMS TWR/GND	Ν	Y	Y	Y	Y	N	N	Ν	Y		
Seeb APP	Ν	Y	Y	Y	Y	N	N	Ν	Y		
Salalah APP	Ν	Y	Y	Y	Y	N	Y	Ν	Y		
OOSA TWR/GND	Ν	Y	Y	Y	Y	N	Y	Ν	Y		
Qatar			·		·						
Doha ACC	Ν	Y	Y	Y	Y	Y	Y	Y	Y	_	
OTBD TWR/GND	Ν	Y	Y	Y	Y	Y	Y	Y	Y	-	
Saudi Arabia			I			1		L		1	GACAR
Jeddah ACC	NT	Y	Y	Y	Y	N	N	N	Y	January	Part 91
OEJN TWR/GND	N					N	N			2023	(OEJD
	Ν	Y	Y	Y	Y	Y	Y	N	Y	_	A1433/20)
Riyadh ACC	Ν	Y	Y	Y	Y	N	N	N	Y		
OERK TWR/GND	Ν	Y	Y	Y	Y	Y	Y	Ν	Y		
Jeddah APP	Ν	Y	Y	Y	Y	N	N	N	Y		

Riyadh APP	Ν	Y	Y	Y	Y	Ν	Ν	Ν	Y		
Madina APP	Y	Y	Y	Y	Y	N	N	N	Ν		
OEMD TWR/GND	N	Y	Y	Y	Y	Y	Y	N	Y		
OEDF TWR/GND	N	Y	Y	Y	Y	Y	Y	N	Y		
Damam APP	Ν	Y	Y	Y	Y	N	N	N	Y		
Sudan			1 1			1	L				
Khartoum ACC	Y	Y			Y			Y	Y		
Khartoum APP					Y			Y	Y		
HSSS TWR/GND								Y			
Syria							L				
Damascus ACC			<u> </u>		NT	NT	NT			-	
Damascus ACC					N	N	N				
											1
UAE										2 Dec 2021	https://www .gcaa.gov
SZC	Ν	Y	N	Y	Y	N	Y	Y	Y	2021	.ae/en/ ePublication/
Al Ain APP	N	Y	N	Y	Y	N	N	Y	Y		Pages/CARs.
Abu Dhabi Radar	Ν	Y	N	Y	Y	Y	Y	Y	Y		aspx?
Al Maktoum APP	Ν	Y	Y	Y	Y	Y	Y	Y	Y		CertID=CAR
Dubai Radar	Ν	Y	Y	Y	Y	Y	Y	Y	Y		
Fujairah APP	Ν	Y	N	Ν	N	Y	Y	Y	Y		
RAS AL KHAIMAH	Ν	Y	N	Y	Y	N	Y	Y	Y		
OMAE TWR/GND	N	Y	N	Y	Y	Y	Y	Y	Y		
OMDB TWR/GND	N	Y	Y	Y	Y	Y	Y	Y	Y		

Yemen										
Sanaa ACC	Y	N	N	Ν	N	N	N	N	Ν	

- END -