



Civil Aviation Regulatory Commission CARC

CIVIL/MILITARY COORDINATION






Jordan airspace descriptions

- The Total area of Jordan is 92.300 squared km.
- Three Civil Airports
- Six Military Airfields
- 12 Danger, Prohibited, and Restricted Areas
- Four Military Training Areas
- Two Civil Training Areas
- Eleven ATS Route





- Military Activities Within Amman FIR(Controlled Airspace)
- Parachute Dropping
- Shooting Artillery
- > Air Show
- Lunching Air Balloons
- Low Level Navigation
- Rocket Lunching
- Escort Procedures
- > Ambulance Aircraft Operation , ABL A/C.
- > UAS, Unmanned Aircraft System.





CARC Strategy :

Maintain **The Optimum** and flexible **Utilization** of Jordanian airspace to satisfy the needs of **Airspace Users** and air navigation services providers.





Historical Bbackground:

- Civil/Military Coordination has been established officially in Jordan in 2006.
 - in early stages Civil/Military coordination usually takes place on request due to urgent changes, such as the implementation of RVSM within Amman FIR in 2000.
 - The committee commenced its meetings on regular basis since 2006.



- Both sides military and civil authorities in Jordan have mutual understanding of the function of Civil/Military Coordination by supporting:
- I. Safety
- 2. Flexibility
- 3. Efficiency and environment
- 4. Capacity
- 5. Security





- Need for Civil/Military Coordination
 - The demand for civil/military coordination has increased due to:
- 1. Traffic growth which requires airspace structure enhancement.
- 2. Full filling the different requirements of both sides .





Airspace Management Cell

The day-to-day coordination:

- Verbal coordination for all activities take place. Approval request initiated.
- Prior notification when NOTAM is required





Achievements after 2006

> Dual use of military training areas .

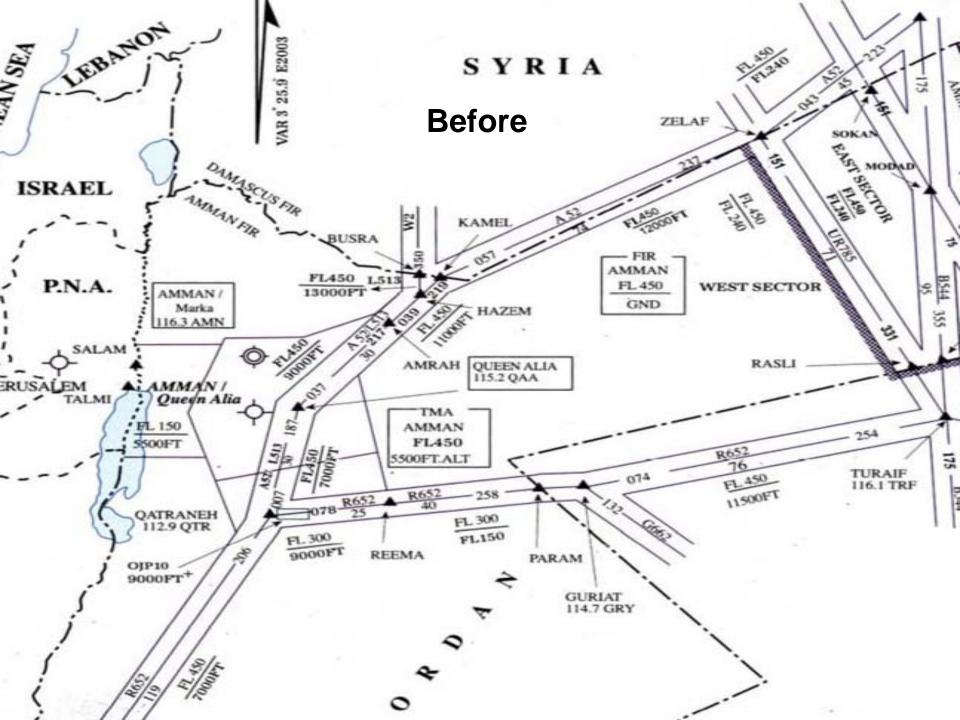
- Seven ATS routes have been established, and Two ATS routes have been re-aligned, caused Military to shutdown one of their training areas.
- TMA approach of QAIA airport has been additionally expanded up to30nm.
- Dual use of military bases
- Upgrading Military aircraft systems to cope with civil requirements.

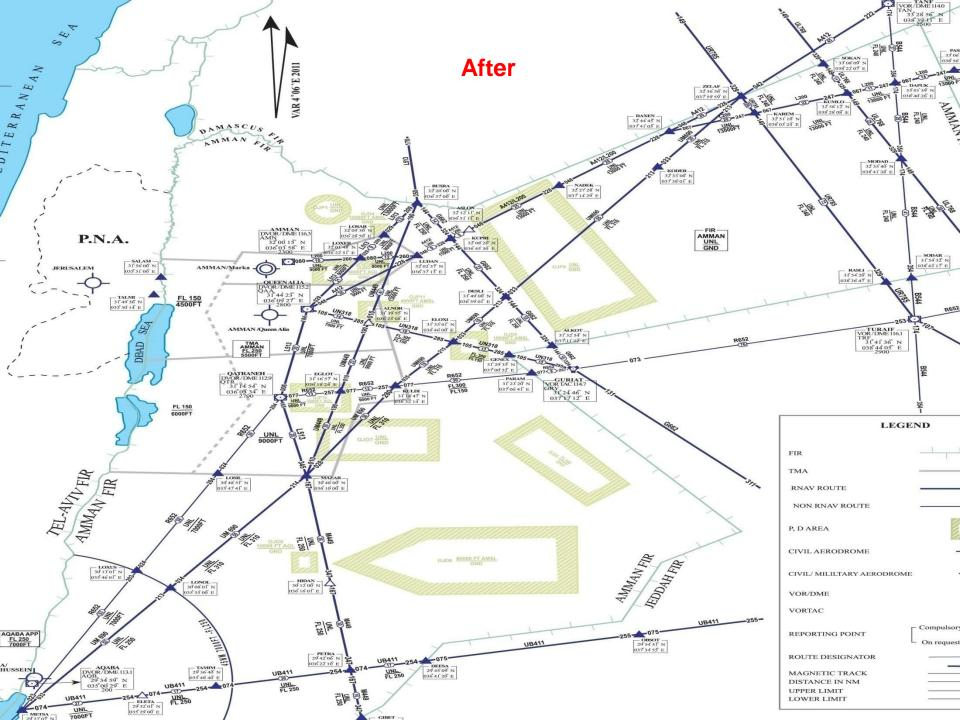


CIVIL/MILITARY COORDINATION Achievements CONTINUE



Military participation in most of civil aviation activities
Both military and civil share air picture









Culture change:

- Regular Meetings
- Military Participations of events related to ICAO MID office and CANSO.
- Awareness Campaign





humanitarian missions have been delegated to the military:

- A. Ambulance Flights (ABL)
- B. Search and Rescue





THANK YOU FOR YOUR KIND ATTENTION