





Region

Overview on the Availability of OPMET Data in the AFI Region

Presented by: ILBOUDO Goama, Regional Officer MET, WACAF Office

# **Agenda**

- 1. OPMET data vs Basic Meteorological Data
- 2. OPMET information and end Users
- 3. OPMET availability requirements for AFI Region
- 4. Aerodrome distribution by OPMET availability
- 5. Questions for the Meeting



## **OPMET Data VS Basic Meteorological Data**

Operational meteorological (OPMET) information comprises Observations of meteorological conditions and meteorological messages used primarily for Aircrafts Operations.

VS

"Basic meteorological data" which consist of Observations used primarily for forecasting purposes

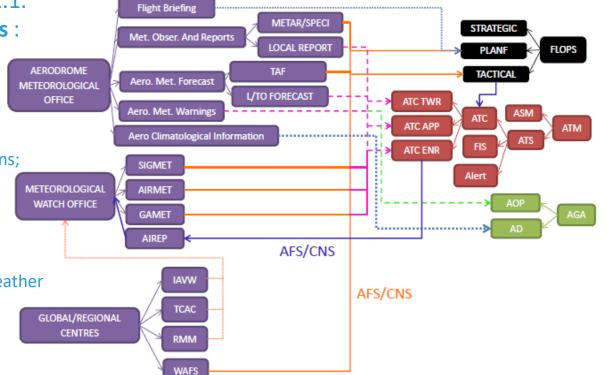


#### **OPMET information & end Users**

## **MET SUPPORT & END USERS**

# ICAO Doc 8896 Chap. 2: §2.1.1. OPMET information includes:

- Aerodrome reports;
- Landing forecasts;
- Aerodrome forecasts;
- Special aircraft observations;
- SIGMET and AIRMET information;
- Tropical cyclone;
- Volcanic ash and Space weather advisories; and
- WAFS forecasts.



## **OPMET Availability Thresholds**

## Regional requirements related to the OPMET data availability

• APIRG/20 Conclusion 20/43 – Action Plan to remove Air Navigation Deficiency in MET Field

OPMET			
Availability	Availability ≤ 50%	50% Availability ≤ 97%	Availability > 97%
thresholds			

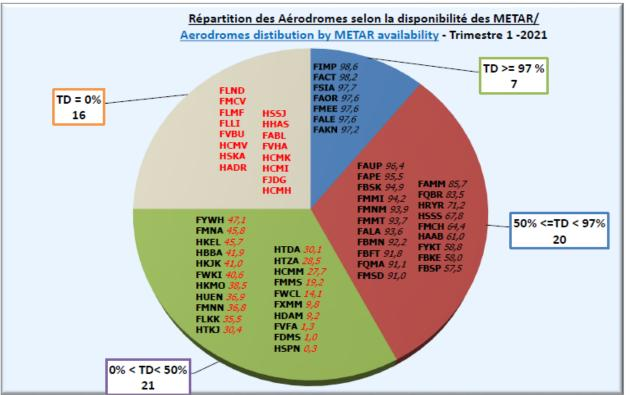
APIRG/21 Conclusion 21/24 – Availability of OPMET data at AFI Data Banks

That, in order to improve the availability of OPMET data at AFI OPMET Data Banks;

- States should endeavour to make available OPMET Data at the two AFI OPMET Data Banks of Pretoria and Dakar, in compliance with APIRG Conclusion 20/43, for regional and Global distribution; and
- b) Follow-up actions to be identified to address deficiencies in OPMET reporting as a matter of urgency.

Aerodrome
distribution by
METAR
availability at
AFI RODB Dakar,
1st Quarter, 2021

ICAO ESAF States ESAF AOP OPMET Availability at DAKAR R.O.D.B. / DISPONIBILITÉ À LA B.R.D.O. DE DAKAR DES OPMET DE LA RÉGION ESAF-AFI DE L'OACI

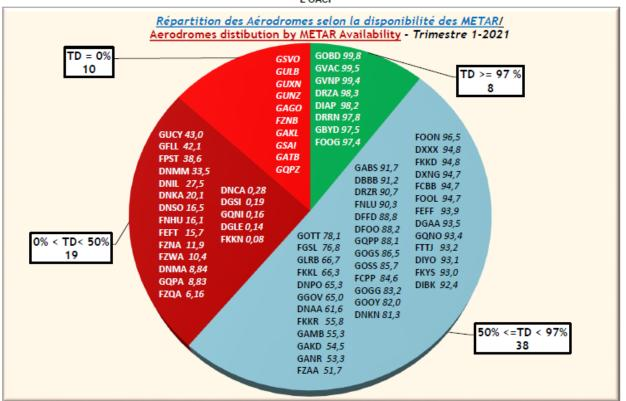


ESAF\_2021-TRIM-01-AOP\_GOOYRODB-REP

DISPONIBILITÉ À LA BANQUE RÉGIONALE DE DONNÉES OPMET DE DAKAR (TAF, METAR ET SIGMET) DE LA RÉGION WACAF-AFI DE L'OACI

Aerodrome
distribution by
METAR
availability at
AFI RODB Dakar,
1st Quarter, 2021

ICAO WACAF States

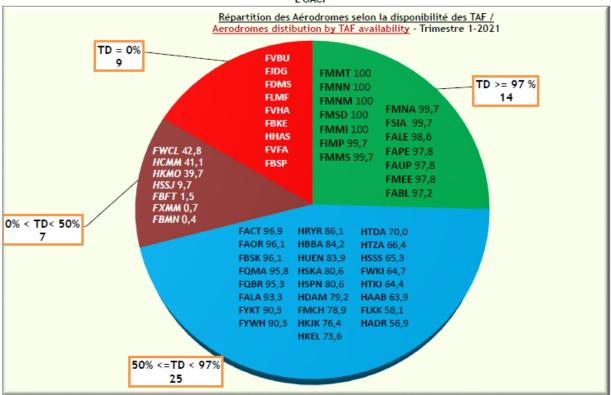


WACAF\_2021-TRIM-01-AOP\_GOOYRODB-REP

Aerodrome
distribution by
TAF availability
at AFI RODB
Dakar, 1st
Quarter, 2021

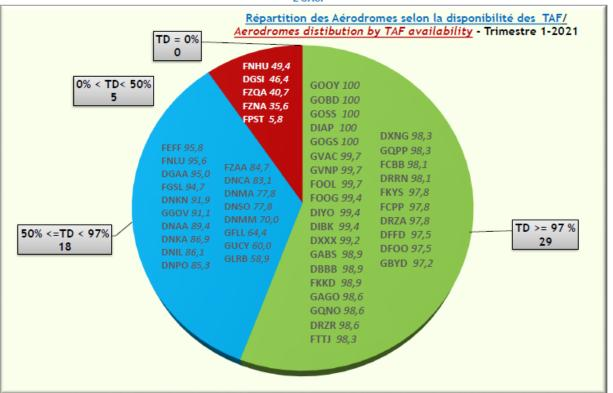
ICAO ESAF States

ESAF AOP OPMET Availability at DAKAR R.O.D.B. / DISPONIBILITÉ À LA B.R.D.O. DE DAKAR DES OPMET DE LA RÉGION ESAF-AFI DE L'OACI



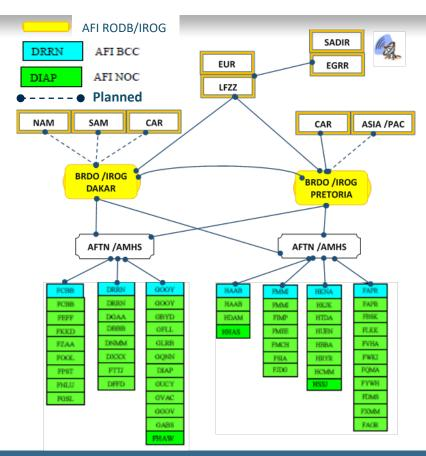
Aerodrome
distribution by
TAF availability
at AFI RODB
Dakar, 1st
Quarter, 2021

ICAO WACAF States WACAF AOP OPMET Availability at DAKAR R.O.D.B. / DISPONIBILITÉ À LA B.R.D.O. DE DAKAR DES OPMET DE LA RÉGION WACAF-AFI DE L'OACI





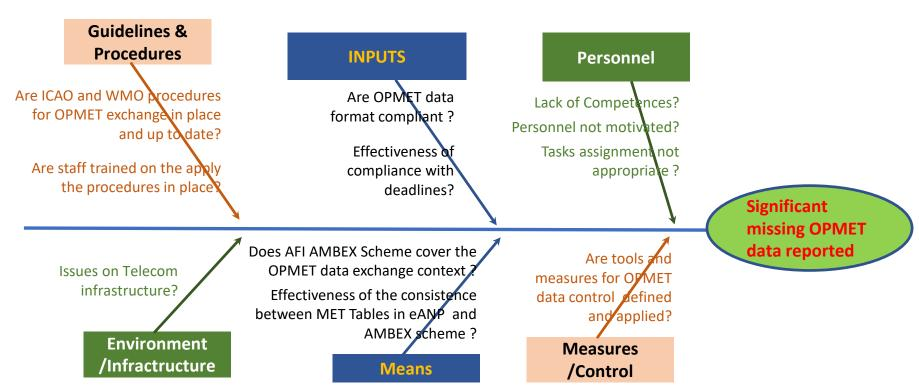
## **ICAO AMBEX Scheme**



- Preparation, issuance and dissemination of volcanic ash information (AFI eANP Vol I: §2.4, Table MET-1 refer); Doc 9766 Part 2 – ICAO VAACs and Area of Responsibility
- MWOs to maintain continuous watch on meteorological conditions affecting flight operations, prepare, issue and disseminate related messages (AFI eANP Vol II: §2.1, Table MET II-1 refer)
- Aerodrome meteorological offices to provide meteorological services to aviation as required in AFI eANP Vol II: §2, Table MET II-2.

#### Missing OPMET data in the AFI Region

#### What are the route causes of the "Missing of OPMET data in the AFI Region ???



# Actions to eliminate the causes of the missing of OPMET Data in the AFI Region

- 1) What are the <u>route causes</u> of the "Missing of OPMET data in the AFI Region?
- 2) Which <u>appropriate actions</u> to eliminate these causes



The Meeting to come up with an **appropriation** action plan

#### **NO COUNTRY LEFT BEHIND**





