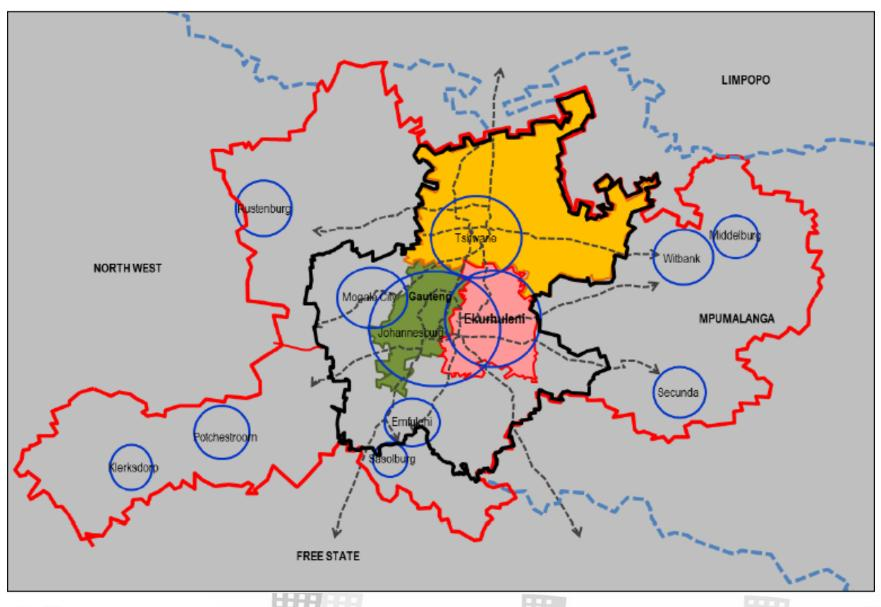
Common Aviation Infrastructure Development and Management

Synergy between airports and urban development for sustainable development

UNON, Nairobi, Kenya, 29–30 August 2016



Aadil Engar
City Planning
Specialist Projects.
aadil.engar@ekurhuleni.gov.za
+ 27825606280



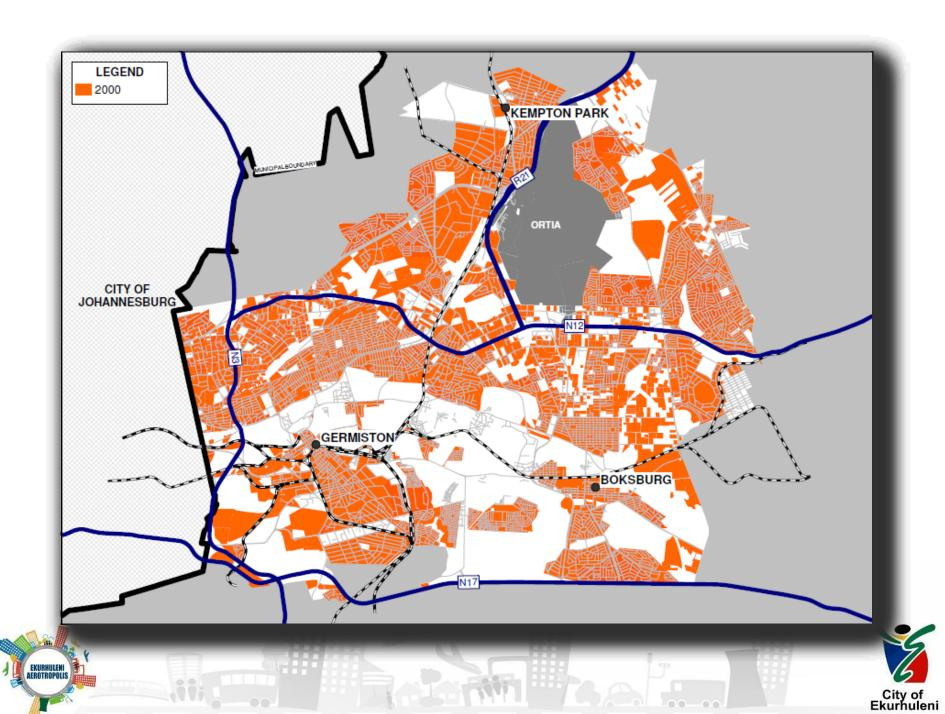


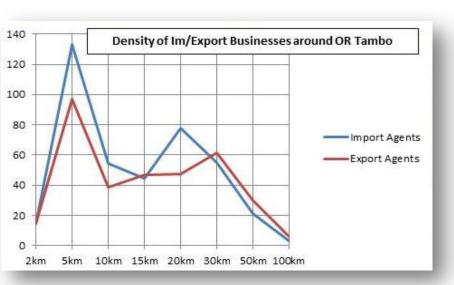


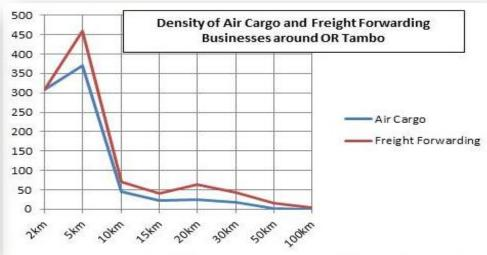








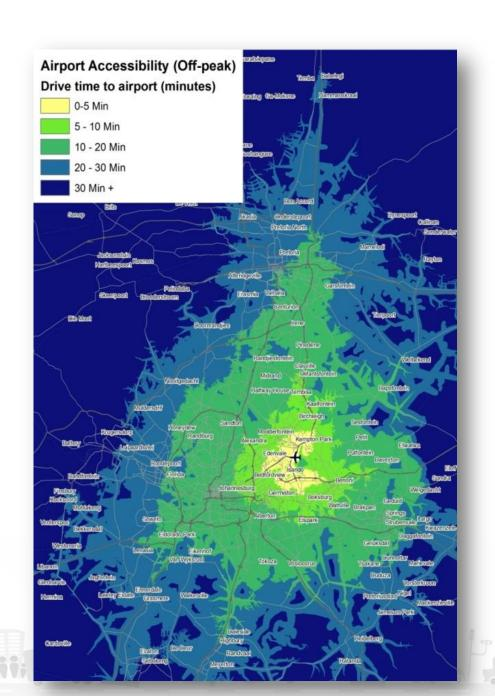








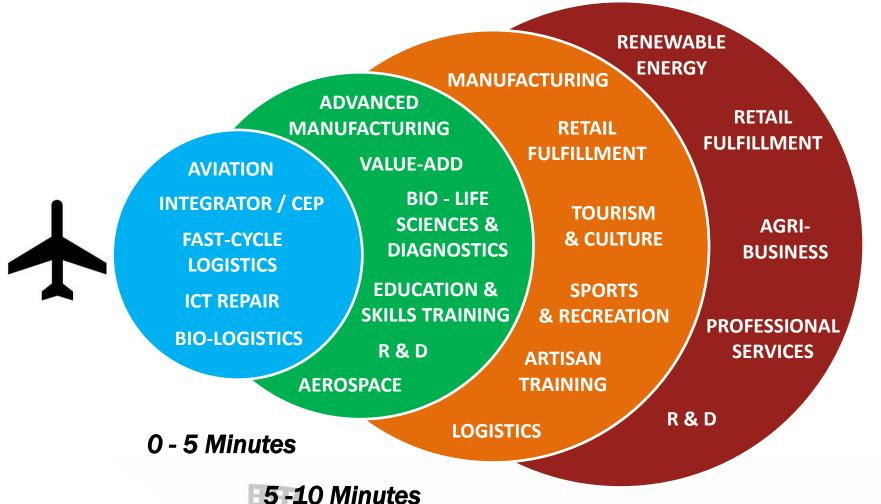








DRIVE-TIME DISTANCE BY ECONOMIC **ACTIVITY**



15+ Minutes





Aerotropolis Strategic Roadmap (2012/13)

- Ground transportation planning
- Land use planning
- Environmental impact assessments

- Master planning
- Traffic generation
- Facility and infrastructure planning

Urban Planning

Airport Planning

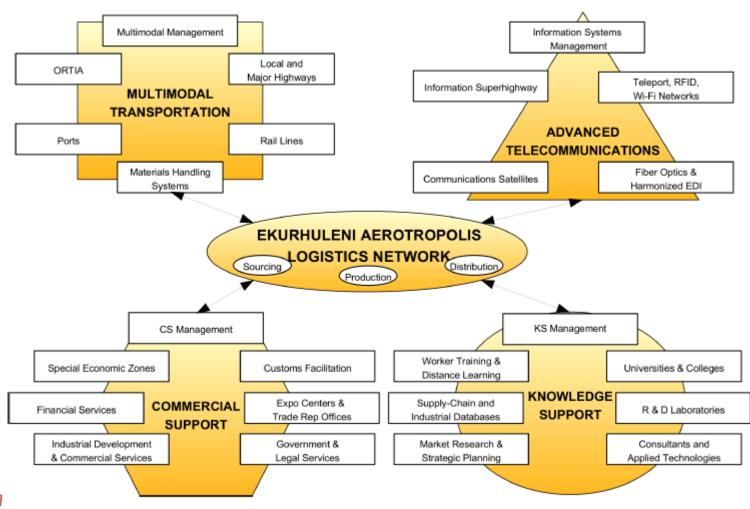
Business Site Planning

- Investment planning and risk analysis
- Regional positioning and marketing
- Cluster analysis





Hard & Soft Infrastructure proposed for EMM Aerotropolis





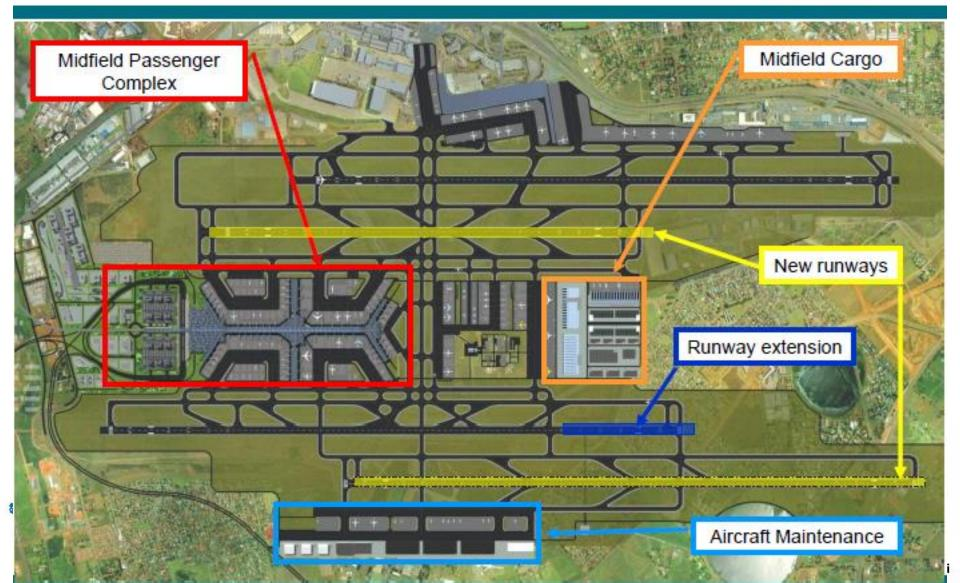






OR Tambo International Airport Airport Master Plan Update Current Master Plan





Aerotropolis Master Plan 2016

- Aviation Plan
- Economic Strategy
- Governance Structure
- ICT
- Transport Master Plan
- Land-use Plan
- Logistics Plan
- Marketing & Communications
- Implementation Plan



























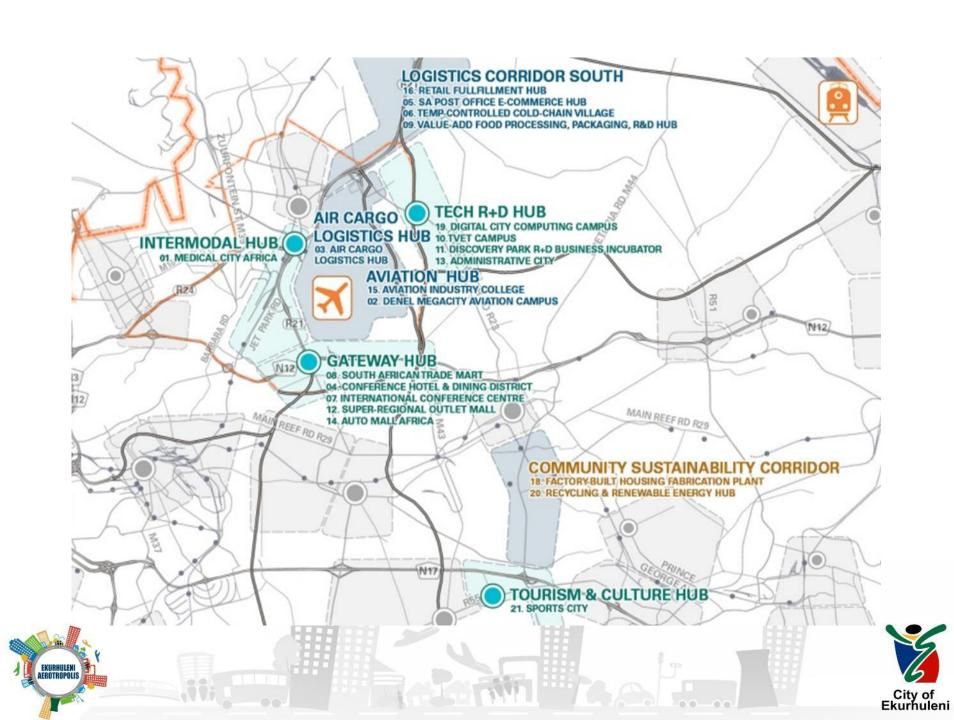













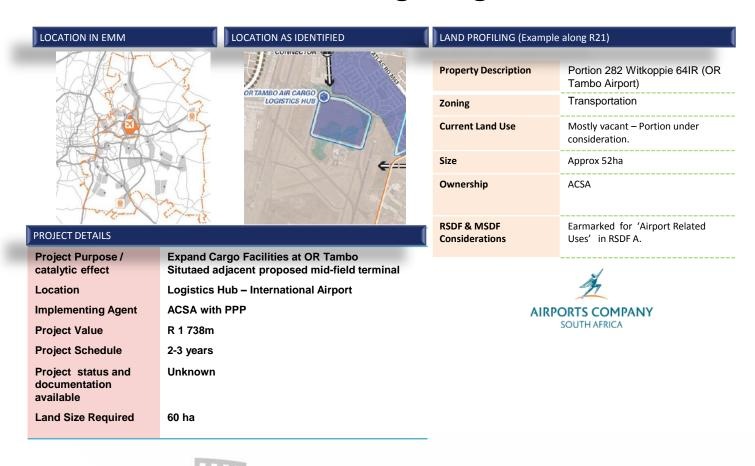
Gauteng IDZ: Jewellery Manufacturing Precinct







OR Tambo Air Cargo Logistics Hub







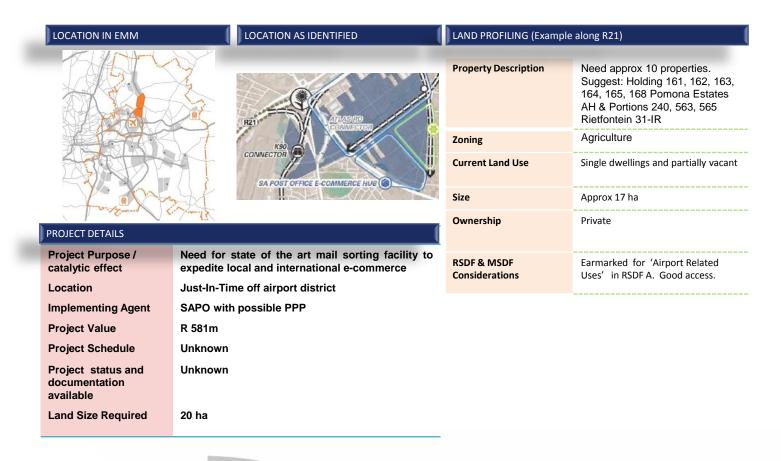
Temperature-Controlled Cold Chain Village

LOCATION IN EMM LOCATION AS IDENTIFIED LAND PROFILING (Example along R21) Property Description Portion 52 Rietfontein 31-IR (Has exposure to R21) TEMPERATURE-CONTROLLED COLD CHAIN VILLAGE Agriculture Zoning **Current Land Use** Vacant Size Approx 2 ha Ownership Private SA POST OFFICE E-COMMERCE HUB (RSDF & MSDF Earmarked for 'Airport Related **PROJECT DETAILS** Considerations Uses' in RSDF A. Project Purpose / Strengthen Agri-business by moving sector into catalytic effect higher value upstream activities. LAND PROFILING (Example along R21 expressway) Location Just-In-Time off airport district Implementing Agent **Industrial Property Developer** Re Portion 125 Pomona Estates **Property Description Project Value** R 444m (ICC) (Has access to R21 expressway) **Project Schedule** Unknown Agriculture Zoning Project status and Unknown documentation **Current Land Use** Vacant Land (mostly) available Land Size Required 25 ha (comprising many smaller developments) Size Approx 4.8ha Ownership Private **RSDF & MSDF** Earmarked for 'Airport Related Considerations Uses' in RSDF A.





SA Post Office E-Commerce Hub







Conclusion

- Aviation and urban development can co-exist in a complimentary fashion
- Picky and choosy in respect of what industries should be allowed to flourish around the airport.
- Strong institutions with good financial acumen would ensure the success of an aviation driven economy
- Cities and Airport
 Companies should drive
 investment facilitation
 together to ensure that
 each of their own projects
 complement and are
 catalytic within the built
 fabric





Thank You Questions/Comments

Aadil Engar
City Planning
Specialist Projects.
Aadil.engar@Ekurhuleni.go

Aadil.engar@Ekurhuleni.gov.za 0825606280



