

### ICAO Aviation System Block Upgrades (ASBU) Regional Performance Objectives & Technology Roadmaps

### Prosper Zo'o Minto'o

Acting Regional Director Eastern and Southern African Regional Office

ICAO ASBU REGIONAL WORKSHOP/SEMINAR

Addis Ababa, Ethiopia, 17-19 November 2014



## Outline

- Overview of Aviation System Block Upgrades (ASBU)
- Technology Roadmaps
- Economic Aspects
- Global & Regional Planning Process
- AFI Regional Requirements (Focus on Technology & Information Management)
  - Regional Performance Objectives (SP AFI RAN 2008)
  - Air Navigation System Implementation Plan Alignment with ASBU Methodology (APIRG/19 & APIRG/EO)



## Outline

- ✓ Overview of Aviation System Block Upgrades (ASBU)
- Technology Roadmaps
- Economic Aspects
- Global & Regional Planning Process
- AFI Regional Requirements (Focus on Technology & Information Management)
  - Regional Performance Objectives (SP AFI RAN 2008)
  - Air Navigation System Implementation Plan Alignment with ASBU Methodology (APIRG/19 & APIRG/EO)



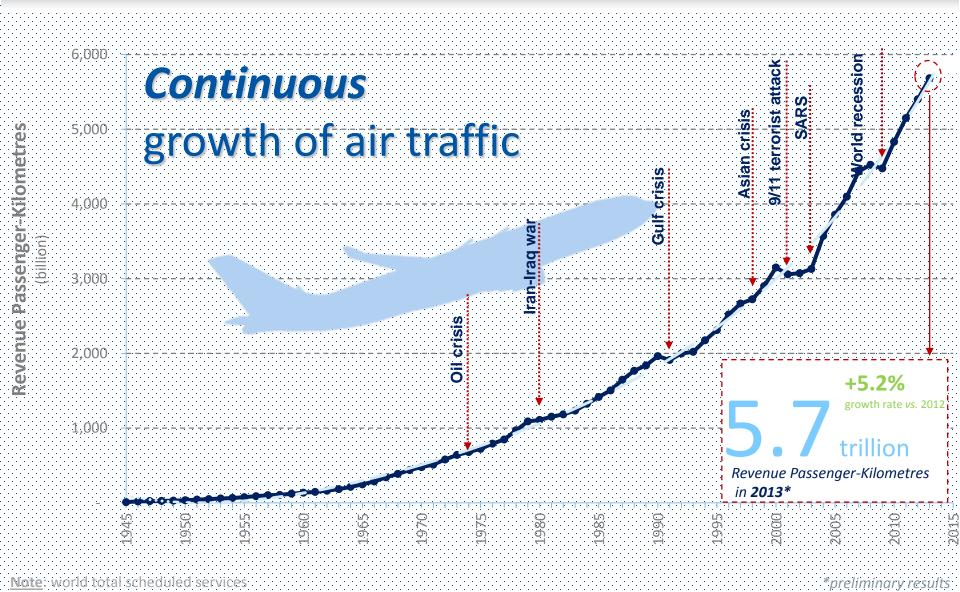


## **Today's Challenges**

- Current and projected traffic growth
- Air traffic growth expands two-fold every 15 years
  - Growth can be a double-edged sword: How to achieve both safety and operational
    - improvements?









### Air Transport in 2013<sup>\*</sup>



Passengers carried



**Revenue Passenger-Kilometres** 



Aircraft departures



Freight Tonne-kilometres

\*preliminary results

in 2012

+1%

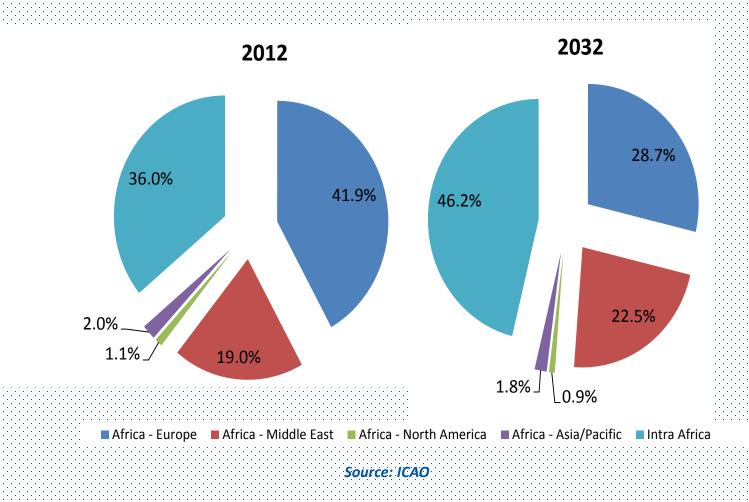
vs 2012

11/18/2014

Note: world scheduled services



### Aircraft Movement Shares by Route Group 2012 and 2032 Africa-Europe, Africa-Middle East, Africa-North America, Africa-Asia/Pacific, Intra-Africa



18/11/2014



## **Today's Challenges**

- Training and re-training of personnel
- Insufficient financial and human resources worldwide
- Existing **deficiencies**
- Political, institutional and legal challenges







# **Tomorrow's Needs**

Global framework is needed to ensure:

- Safety is maintained and enhanced
- ATM improvement programmes are harmonized
- Barriers to future efficiency and environmental gains
  - are removed, at reasonable cost







### Global Air Navigation Plan: Innovation and Best Practices



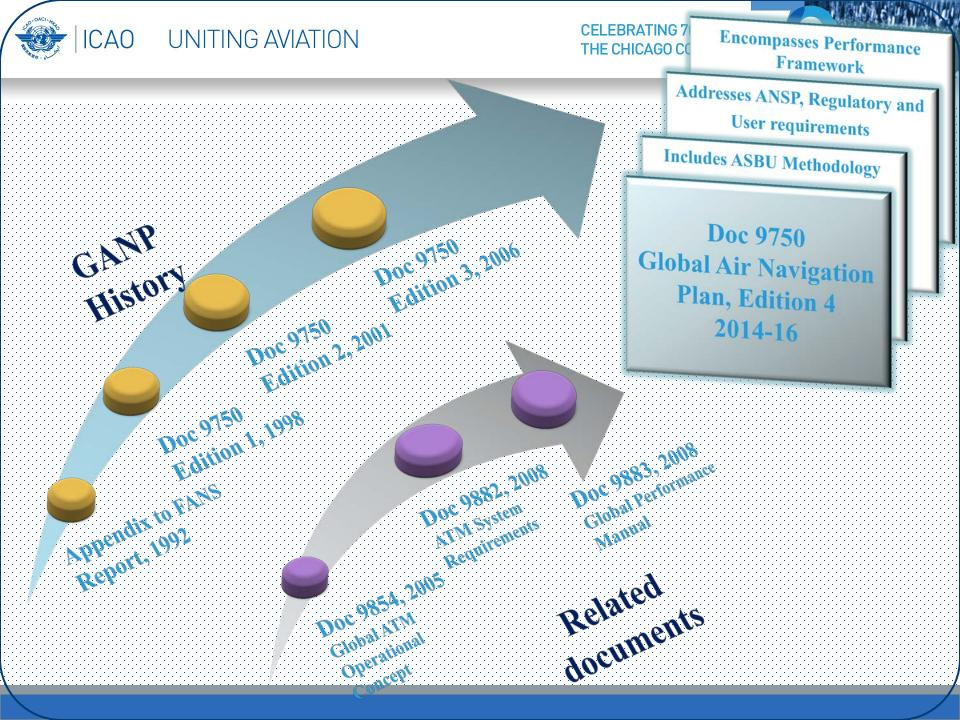


# GANP

### To support a globally harmonized air navigation system, ICAO has developed the fourth edition of the GANP to

- provide clear guidance on the guiding operational targets and supporting technologies, avionics, procedures, standards and regulatory approvals needed to realize them.
- establish a framework for incremental implementations based on the specific operational profiles and traffic densities of each State.

 This is accomplished through the Aviation System Block Upgrades (ASBUs), a consensus-driven framework which forms the basis of the revised GANP.





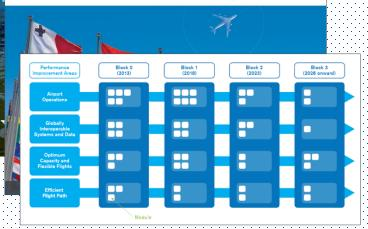
STRATEGIC OBJECTIVE (2)

**ICAO** 

CELEBRATING 70 YEARS OF THE CHICAGO CONVENTION

# **ICAO's Role in ATM Modernization**

2013–2028 Global Air Navigation Plan



*"Increase the capacity and improve the efficiency of the global civil aviation system"* 

 Through the GANP, offer a long-term vision to assist all aviation stakeholders, and ensure continuity and harmonization among modernization programmes

 Through the Aviation System Block Upgrades (ASBU), provide a consensus-driven modernization strategy for integrated planning



# GANP- Contents (DOC 9750)

### **Strategic Objective: Capacity and Efficiency**

**Executive summary** Introduction: Presentation of GANP **Chapter 1: ICAO's Ten Key Air Navigation Policy Principles Chapter 2: Implementation Chapter 3: Aviation System Performance Appendices: Appendix 1 Global Air Navigation Plan Evolution and** Governance Appendix 2 Aviation System Block Upgrades **Appendix 3 Hyperlinked Online Support Documentation Appendix 4 Frequency Spectrum Considerations** Appendix 5 Technology Roadmaps **Appendix 6 Module Dependencies Appendix 7 Acronym Glossary** 



GANP (Global Air Navigation Capacity and Efficiency Plan)





## **GANP Policy Principles**



- 1. Commitment to the Implementation of ICAO's Strategic Objectives and KPAs
- 2. Aviation Safety is the highest priority
- 3. Tiered Approach to Air Navigation Planning
- 4. Global Air Traffic Management Operational Concept (GATMOC)
- 5. Global Air Navigation Priorities
- 6. Regional and State Air Navigation Priorities
- 7. Aviation System Block Upgrades (ASBUs), Modules and Roadmaps
- 8. Use of ASBU Blocks and Modules
- 9. Cost Benefit and Financial issues

10. Review and Evaluation of Air Navigation Planning

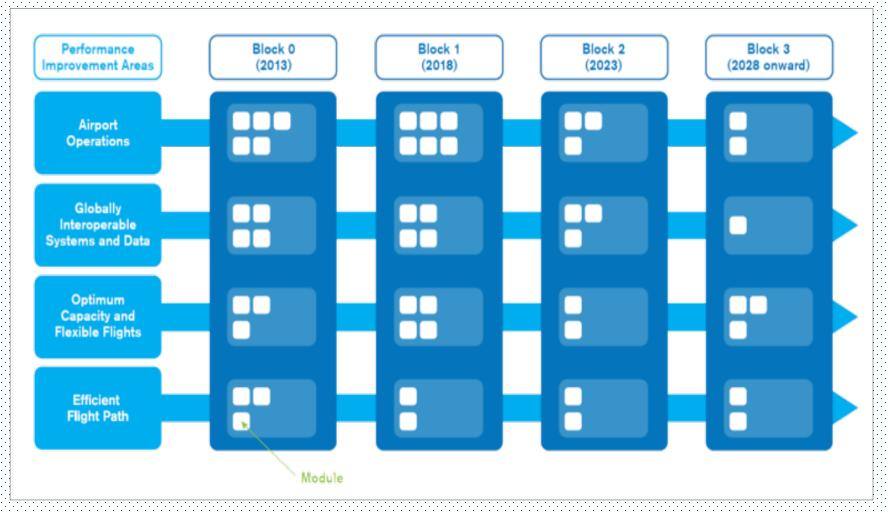


# Aviation System Block Upgrades

- What is an 'Aviation System Block Upgrade' (ASBU) Module?
- Each Module is defined as follows:
  - Intended Operational Improvement/Metric to determine success
  - Necessary Procedures/Air and Ground
  - Necessary Technology/Air and Ground
  - Positive Business Case per Upgrade
  - Regulatory Approval Plan/Air and Ground
  - Well understood by a Global Demonstration Trial
    - All synchronized to allow initial implementation
    - Won't matter when or where implemented



### **ASBU Performance Improvement Areas & Blocks**



11/18/2014





### Performance Improvement Area 3:

**Optimum Capacity and Flexible Flights - Through Global Collaborative ATM** 

Block 0	Block 1	Block 2	Block 3
BO-FRTO Improved Operations through Enhanced En-Route Trajectories To allow the use of airspace which would otherwise be segregated (i.e. military airspace) along with flexible routing adjusted for specific traffic patterns. This will allow greater routing possibilities, reducing potential congestion on trunk routes and busy crossing points, resulting in reduced flight length and fuel burn.	B1-FRTO Improved Operations through Optimized ATS Routing Introduction of free routing in defined airspace, where the flight plan is not defined as segments of a published route network or track system to facilitate adherence to the user-preferred profile.		

#### **BO-NOPS**

#### Improved Flow Performance through Planning based on a Network-Wide view

Collaborative ATFM measures to regulate peak flows involving departure slots, managed rate of entry into a given piece of airspace for traffic along a certain axis, requested time at a waypoint or an FIR/sector boundary along the flight, use of miles-in-trail to smooth flows along a certain traffic axis and re-routing of traffic to avoid saturated areas.

#### **BO-ASUR**

#### Initial Capability for Ground Surveillance

Ground surveillance supported by ADS-B OUT and/or wide area multilateration systems will improve safety, especially search and rescue and capacity through separation reductions. This capability will be expressed in various ATM services, e.g. traffic information, search and rescue and separation provision.

#### B1-NOPS

#### Enhanced Flow Performance through Network Operational Planning

ATFM techniques that integrate the management of airspace, traffic flows including initial user driven prioritization processes for collaboratively defining ATFM solutions based on commercial/ operational priorities.

#### B2-NOPS

#### Increased user involvement in the dynamic utilization of the network

Introduction of CDM applications supported by SWIM that permit airspace users to manage competition and prioritization of complex ATFM solutions when the network or its nodes (airports, sector) no longer provide capacity commensurate with user demands.

#### B3-NOPS

#### **Traffic Complexity Management**

Introduction of complexity management to address events and phenomena that affect traffic flows due to physical limitations, economic reasons or particular events and conditions by exploiting the more accurate and rich information environment of a SWIM-based ATM.





#### Performance Improvement Area 2:

Globally Interoperable Systems and Data - Through Globally Interoperable System Wide Information Management

translation, ATM impact conversion and ATM

decision-making support.

Block 0	Block 1	Block 2	Block 3
<b>BO-FICE</b> <b>Increased Interoperability, Efficiency and</b> <b>Capacity through Ground-Ground Integration</b> Supports the coordination of ground-ground data communication between ATSU based on ATS Inter-facility Data Communication (AIDC) defined in ICAO Doc 9694.	<b>B1-FICE</b> Increased Interoperability, Efficiency and Capacity though FF-ICE, Step 1 application before Departure Introduction of FF-ICE Step 1, to implement ground-ground exchanges using common flight information reference model, FIXM, XML and the flight object used before departure.	<b>B2-FICE</b> Improved Coordination through multi-centre Ground-Ground Integration: (FF-ICE/1 and Flight Object, SWIM) FF-ICE supporting trajectory-based operations through exchange and distribution of information for multicentre operations using flight object implementation and IOP standards.	<b>B3-FICE</b> Improved Operational Performance through the introduction of Full FF-ICE All data for all relevant flights systematically shared between air and ground systems using SWIM in support of collaborative ATM and trajectory-based operations.
<b>BO-DATM</b> Service Improvement through Digital Aeronautical Information Management Initial introduction of digital processing and management of information, by the implementation of AIS/AIM making use of AIXM, moving to electronic AIP and better quality and availability of data.	B1-DATM Service Improvement through Integration of all Digital ATM Information Implementation of the ATM information reference model integrating all ATM information using UML and enabling XML data representations and data exchange based on internet protocols with WXXM for meteorological information.		
	B1-SWIM Performance Improvement through the application of System-Wide Information Management (SWIM) Implementation of SWIM services (applications and infrastructure) creating the aviation intranet based on standard data models, and internet- based protocols to maximize interoperability.	<b>B2-SWIM</b> <b>Enabling Airborne Participation</b> <b>in collaborative ATM through SWIM</b> Connection of the aircraft an information node in SWIM enabling participation in collaborative ATM processes with access to rich voluminous dynamic data including meteorology.	
BO-AMET Meteorological information supporting enhanced operational efficiency and safety Global, regional and local meteorological information provided by world area forecast centres, volcanic ash advisory centres, tropical cyclone advisory centres, aerodrome meteorological offices and meteorological	B1-AMET Enhanced Operational Decisions through Integrated Meteorological Information (Planning and Near-term Service) Meteorological information supporting automated decision processes or aids involving: meteorological information, meteorological		<b>B3-AMET</b> Enhanced Operational Decisions through Integrated Meteorological Information (Near-term and Immediate Service) Metoeroligical information supporting both air and ground automated decision support aids for implementing weather mitigation strategies.

optimized flight trajectory planning.

watch offices in support of flexible airspace

management, improved situational awareness and

collaborative decision-making, and dynamically-





#### Performance Improvement Area 1: Airport Operations

Block 0	Block 1	Block 2	Block 3
Optimization of Approach Procedures including vertical guidance	B1-APTA Optimised Airport Accessibility This is the next step in the universal implementation of GNSS-based approaches.		
Increased Runway Throughput through Optimized Wake Turbulence Separation Improved throughput on departure and arrival runways through the revision of current ICAO wake vortex separation	B1-WAKE Increased Runway Throughput through Dynamic Wake Turbulence Separation Improved throughput on departure and arrival runways through the dynamic management of wake vortex separation minima based on the real-time identification of wake vortex hazards.	B2-WAKE (*) Advanced Wake Turbulence Separation (Time-based) The application of time-based aircraft-to- aircraft wake separation minima and changes to the procedures the ANSP uses to apply the wake separation minima.	
Improved Traffic Flow through Sequencing (AMAN/DMAN) Time-based metering to sequence departing and arriving flights.	B1-RSEQ Improved Airport Operations through Departure, Surface and Arrival Management Extended arrival metering, integration of surface management with departure sequencing bring robustness to runway management and increase airport performances and flight efficiency.	<b>B2-RSEQ</b> Linked AMAN/DMAN Synchronized AMAN/DMAN will promote more agile and efficient en-route and terminal operations.	<b>B3-RSEQ</b> Integrated AMAN/DMAN/SMAN Fully synchronized network management between departure airports and arrival airports for all aircraft in the air traffic system at any given point in time.
Safety and Efficiency of Surface Operations (A-SMGCS Level 1-2) Airport surface surveillance for ANSP.	B1-SURF Enhanced Safety and Efficiency of Surface Operations- SURF, SURF IA and Enhanced Vision Systems (EVS) Airport surface surveillance for ANSP and flight crews with safety logic, cockpit moving map displays and visual systems for taxi operations.	B2-SURF Optimized Surface Routing and Safety Benefits (A-SMGCS Level 3-4 and SVS) Taxi routing and guidance evolving to trajectory based on ground / cockpit monitoring and data link delivery of clearances and information. Cockpit synthetic visualization systems.	
Improved Airport Operations through Airport-CDM Airport operational improvements through the way	B1-ACDM Optimized Airport Operations through Airport-CDM Airport operational improvements through the way operational partners at airports work together.		
	B1-RATS Remotely Operated Aerodrome Control Remotely operated Aerodrome Control Tower		

contingency and remote provision of ATS to aerodromes through visualization systems

and tools.





### Performance Improvement Area 3:

**Optimum Capacity and Flexible Flights - Through Global Collaborative ATM** 

Block 0	Block 1	Block 2	Block 3
<ul> <li>BO-ASEP</li> <li>Air Traffic Situational Awareness (ATSA)</li> <li>Two ATSA applications which will enhance safety and efficiency by providing pilots with the means to achieve quicker visual acquisition of targets:</li> <li>AIRB (Enhanced Traffic Situational Awareness during Flight Operations).</li> <li>VSA (Enhanced Visual Separation on Approach).</li> </ul>	B1-ASEP Increased Capacity and Efficiency through Interval Management Interval Management (IM) improves the management of traffic flows and aircraft spacing. Precise management of intervals between aircraft with common or merging trajectories maximizes airspace throughput while reducing ATC workload along with more efficient aircraft fuel burn.	<b>B2-ASEP</b> <b>Airborne Separation (ASEP)</b> Creation of operational benefits through temporary delegation of responsibility to the flight deck for separation provision with suitably equipped designated aircraft, thus reducing the need for conflict resolution clearances while reducing ATC workload and enabling more efficient flight profiles.	

#### **BO-OPFL**

Improved access to Optimum Flight Levels through Climb/Descent Procedures using ADS-B This prevents an aircraft being trapped at an unsatisfactory altitude and thus incurring non-optimal fuel burn for prolonged periods. The main benefit of ITP is significant fuel savings and the uplift of greater payloads.

#### **BO-ACAS**

#### ACAS Improvements

To provide short-term improvements to existing airborne collision avoidance systems (ACAS) to reduce nuisance alerts while maintaining existing levels of safety. This will reduce trajectory perturbation and increase safety in cases where there is a breakdown of separation.

#### **BO-SNET**

#### Increased Effectiveness of Ground-based Safety Nets

This Module provides improvements to the effectiveness of the ground-based safety nets assisting the air traffic controller and generating, in a timely manner, alerts of an increased risk to flight safety (such as short-term conflict alert, area proximity warning and minimum safe altitude warning).

#### B1-SNET

Ground-based Safety Nets on Approach This Module enhances the safety provide by the previous Module by reducing the risk of controlled flight into terrain accidents on final approach through the use of Approach Path Monitor (APM).

#### B2-ACAS

#### New Collision Avoidance System

Implementation of Airborne Collision Avoidance System (ACAS) adapted to trajectory-based operations with improved surveillance function supported by ADS-B aimed at reducing nuisance alerts and deviations. The new system will enable more efficient operations and procedures while complying with safety regulations.





#### Performance Improvement Area 4: Efficient Flight Paths – Through Trajectory-based Operations

Block 0	Block 1	Block 2	Block 3
<b>B0-CD0</b> <b>Improved Flexibility and Efficiency</b> <b>in Descent Profiles (CD0)</b> Deployment of performance-based airspace and arrival procedures that allow the aircraft to fly their optimum aircraft profile taking account of airspace and traffic complexity with continuous descent operations (CD0s).	<b>B1-CDO</b> <b>Improved Flexibility and Efficiency in</b> <b>Descent Profiles (CDOs) using VNAV</b> Deployment of performance-based airspace and arrival procedures that allow the aircraft to fly their optimum aircraft profile taking account of airspace and traffic complexity with Optimized Profile Descents (OPDs).	<b>B2-CDO</b> Improved Flexibility and Efficiency in Descent Profiles - Continuous Descent Operations (CDOs) using VNAV, required speed and time of arrival Deployment of performance-based airspace and arrival procedures that optimize the aircraft profile taking account of airspace and traffic complexity including optimized profile descents (OPDs), supported by trajectory-based operations and self-separation.	
<b>B0-TB0</b> <b>Improved Safety and Efficiency through the</b> <b>initial application of Data Link En-Route</b> <b>Implementation of an initial set of data</b> <b>link applications for surveillance and</b> <b>communications in ATC.</b>	<b>B1-TB0</b> Improved Traffic Synchronization and Initial Trajectory-Based Operation Improve the synchronization of traffic flows at en-route merging points and to optimize the approach sequence through the use of 4DTRAD capability and airport applications, e.g. D-TAXI, via the air-ground exchange of aircraft derived		<b>B3-TB0</b> Full 4D Trajectory-based Operations Trajectory-based operations deploys an accurate four-dimensional trajectory that is shared among all of the aviation system users at the cores of the system. This provides consistent and up-to-date information system-wide which is integrated into decision support tools facilitating

#### BO-CCO

Improved Flexibility and Efficiency in Departure Profiles - Continuous Climb Operations (CCO) Deployment of departure procedures that allow the aircraft to fly their optimum aircraft profile taking account of airspace and traffic complexity with continuous climb operations (CCOs).

#### B1-RPAS

arrival (CTA).

Initial Integration of Remotely Piloted Aircraft (RPA) Systems into non-segregated airspace Implementation of basic procedures for operating RPA in non-segregated airspace including detect and avoid.

data related to a single controlled time of

#### **B2-RPAS**

#### RPA Integration in Traffic

Implements refined operational procedures that cover lost link (including a unique squawk code for lost link) as well as enhanced detect and avoid technology.

#### **B3-RPAS**

#### **RPA Transparent Management**

global ATM decision-making.

RPA operate on the aerodrome surface and in non-segregated airspace just like any other aircraft.



# **Block 0 in Perspective**

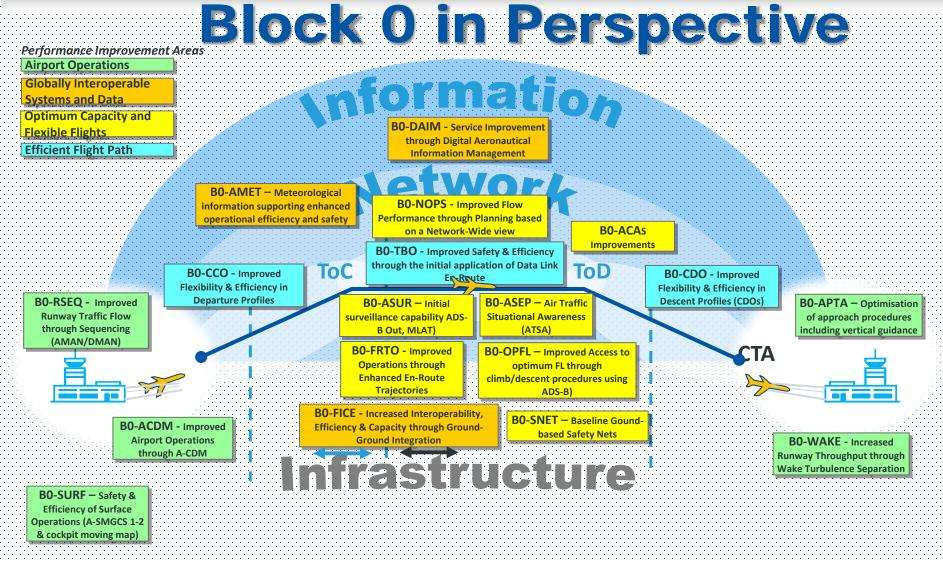
- 4 Performance Improvement Areas
  - Airport Operations (5 modules)
    - Globally interoperable systems & data (3 modules)
  - Optimum capacity & flexible flights (7 modules)

### – Efficient flight path (3 modules)

 Block 0 will serve as the enabler and foundation for the envisioned future aviation systems.











## **Block 0: Priority**

- Block 0 initiatives must leverage on existing
  - on-board avionics
- 3 Priorities have been agreed to by the Global community:
  - Performance Based Navigation (PBN)
  - Continuous Descent Operations (CDO)
  - Continuous Climb Operations (CCO)





## Outline

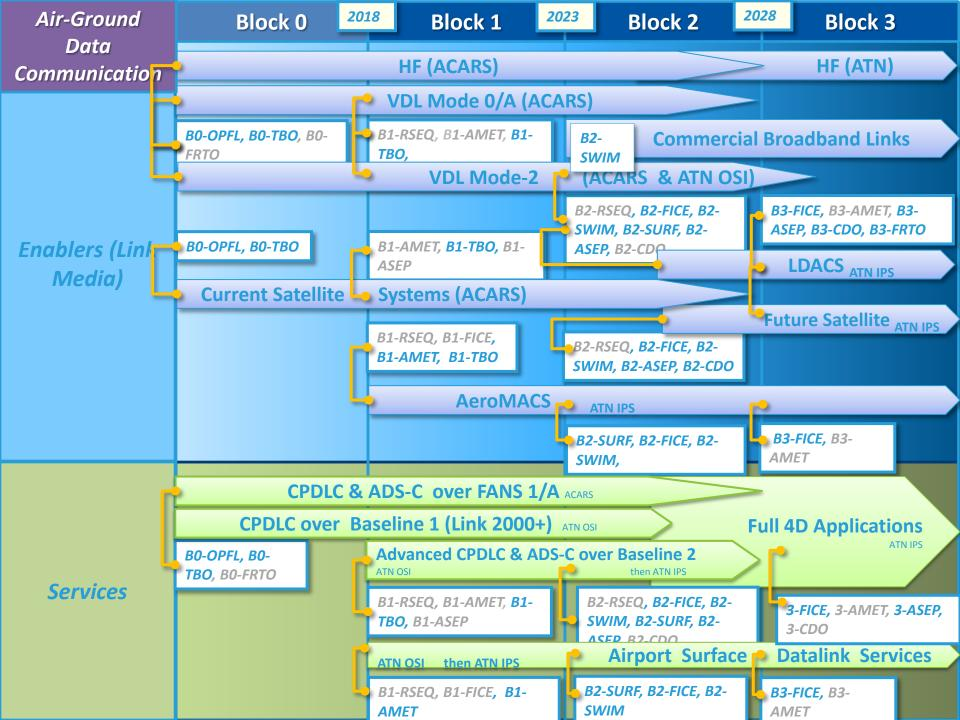
- Overview of Aviation System Block Upgrades (ASBU)
- ✓ Technology Roadmaps
- Economic Aspects
- Global & Regional Planning Process
- AFI Regional Requirements (Focus on Technology & Information Management)
  - Regional Performance Objectives (SP AFI RAN 2008)
  - Air Navigation System Implementation Plan Alignment with ASBU Methodology (APIRG/19 & APIRG/EO)

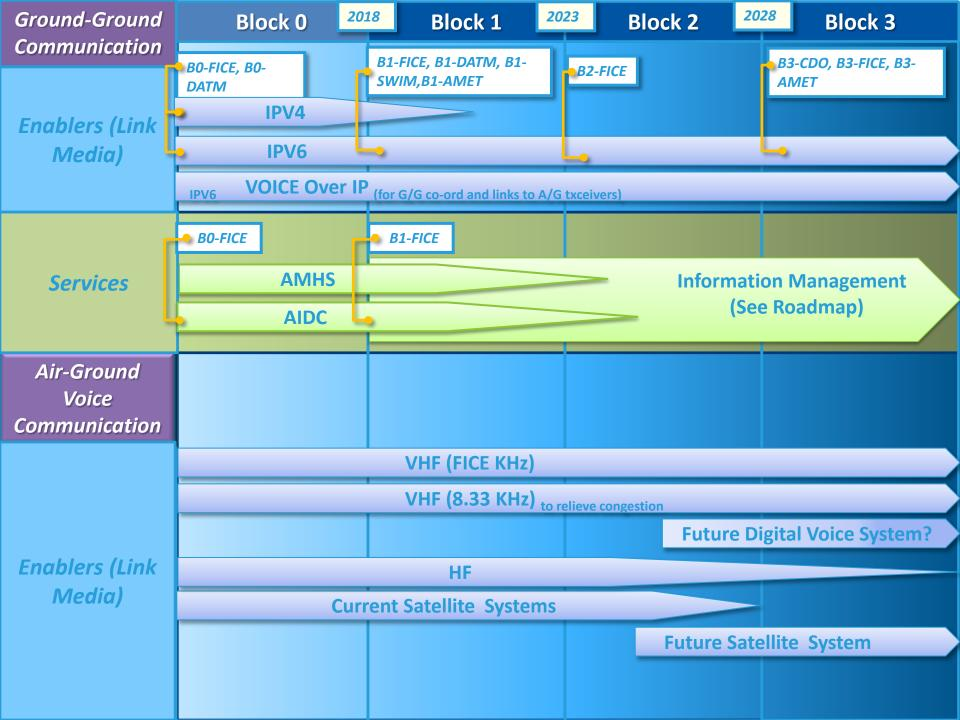




# **Technology Roadmaps**

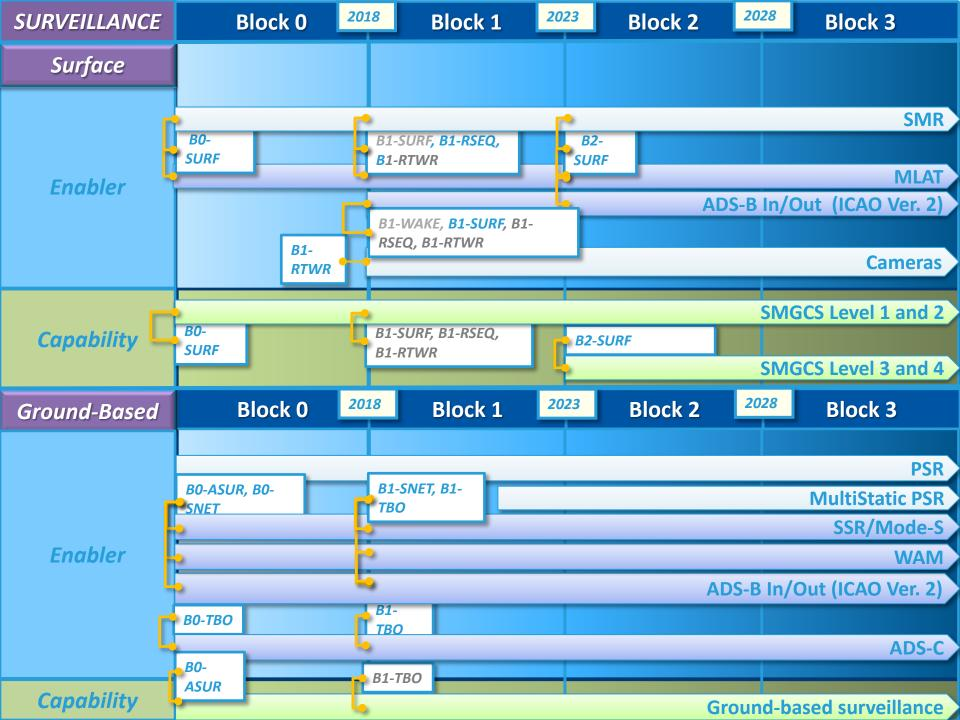
- The ASBUs are supplemented by Communications, Navigation, Surveillance, Avionics and Information Management Roadmaps.
- The ASBUs and associated technology roadmaps are an integral part of the GANP.
- The GANP represents a rolling, fifteen-year strategic methodology which leverages existing technologies and anticipates future developments based on State/Industry agreed operational objectives.
- This will enable sound investment strategies and help to generate the required commitment to the Plan from States, equipment manufacturers, operators and service providers.

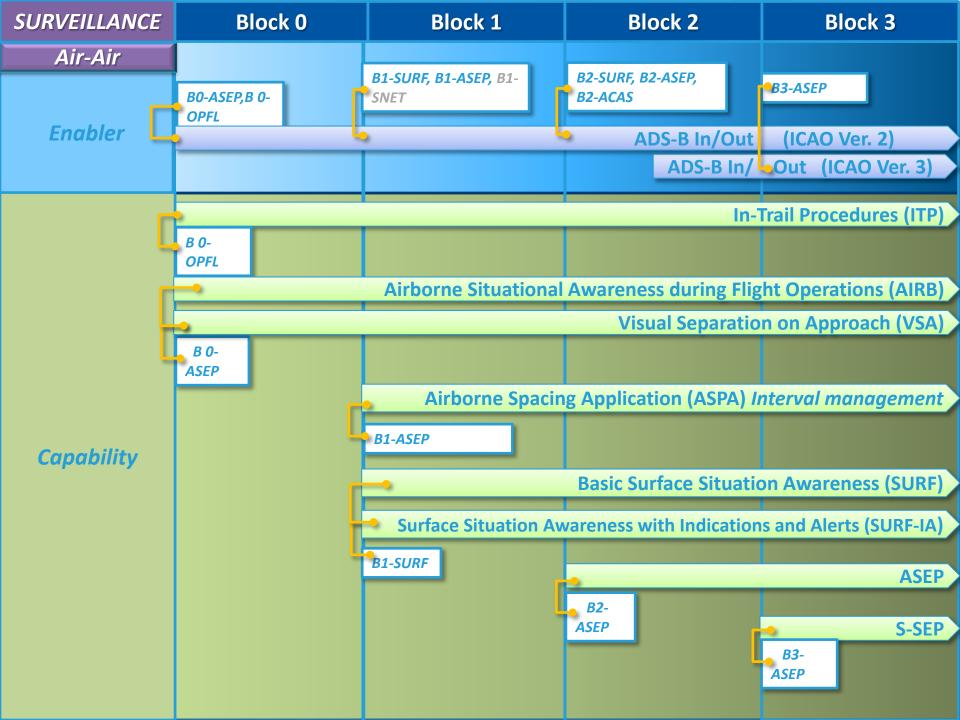


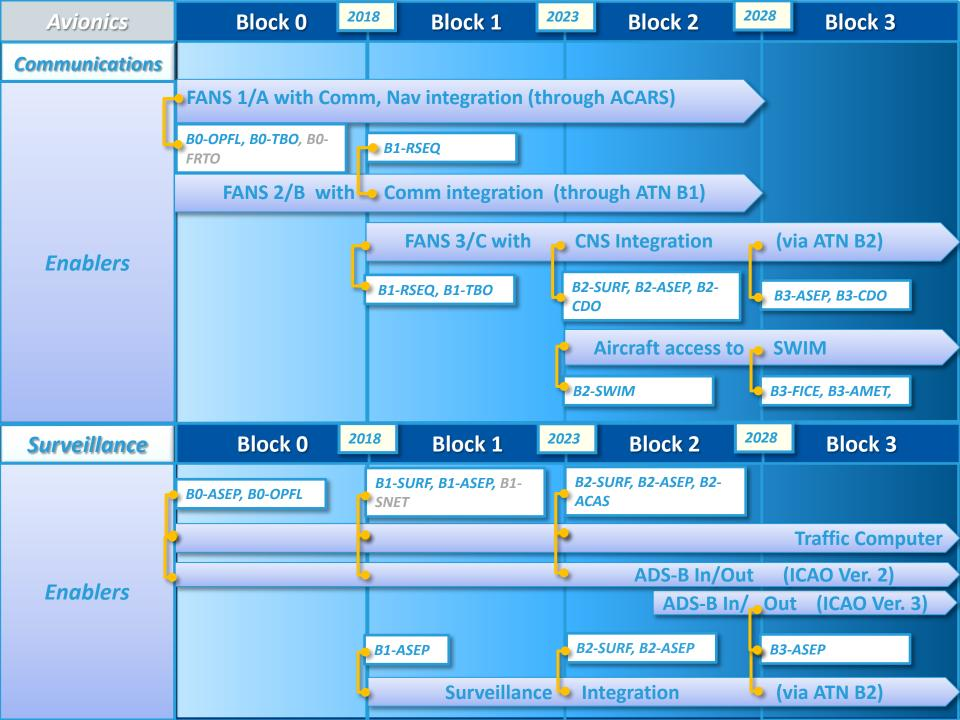


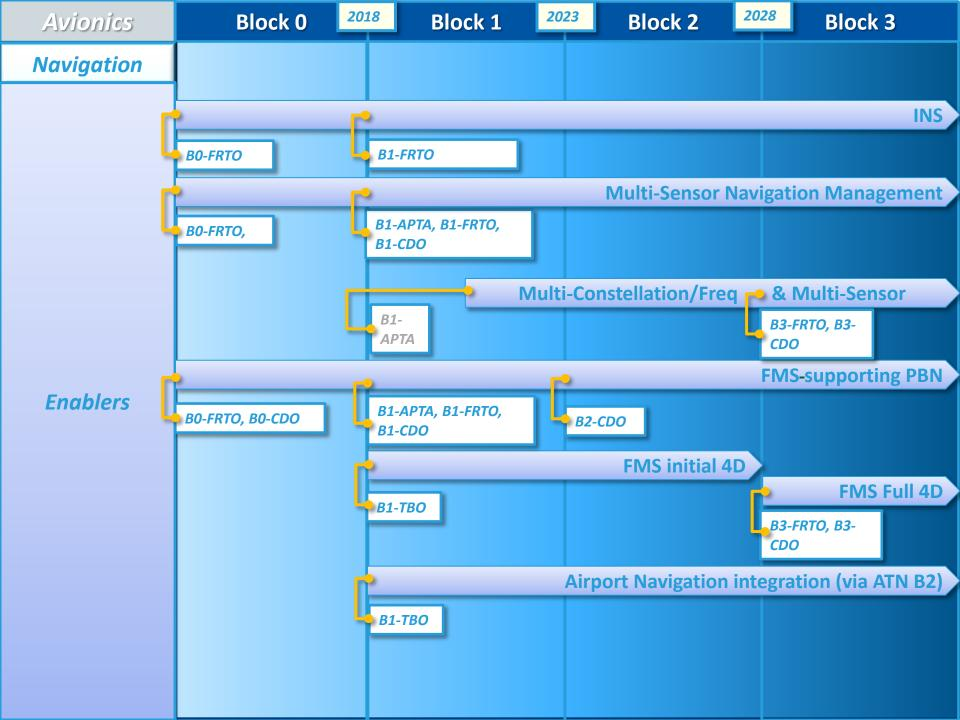
NAVIGATION	Block 0	2018	Block 1	2023	Block 2	2028	Block 3
Enablers							
	ILS/MLS Retain to support precis	sion appro	pach and to mitigo	ite GNSS o	utage		
Conventional	DME Optimize existing network to support PBN operations						
	VOR/NDB Rationalize based on no	eed and ed	quipage				
Satellite-based	Core GNSS Constellations         Single frequency (GPS/GLONASS)         Multi-Freq/Multi-Constellation (GPS/GLONASS/Beidou/Galileo)						
Sutemite Buseu	GNSS Augmentat SBAS GBAS Cat I	ions	GBAS Cat II/III		Multi-Freq GBAS/S	BAS	
Capability							
<b>PBN</b> (see PBN Roadmap)	PBN Operations BO-APTA, BO-CDO, BO-FRTO	B1-F	<b>RTO, B1-TBO</b>	B2-	-CDO	B3-C	CDO, B3-FRTO
Precision Approach	CAT I/II/III Landir ILS/MLS GBAS Cat I Cat I/II/III SBAS LPV 200 B0-APTA		GBAS Cat II/III				

PBN	Block 0	2018	Block 1	2023	Block 2	2028	Block 3
Remote	AV FRTO (RNP F RNP 4 RNP 3						
Continental							
En-Route Continental	RNAV 5 RNAV 2 RNAV 1	RI	NP 2 Advan RNP 0.3 (на	ced RN			
Arrival and	RNAV 1 Basic RNP (	1	Advan RNP 0.3 (H	ced RN			
Departure							
Approach	RNP APCH (SBA RNP AR APCH (v			LNAV/	VNAV, Basic	GNSS: L	.NAV)
	Migr	ration	path based o	n Regio	n/States req	uiremer	nts

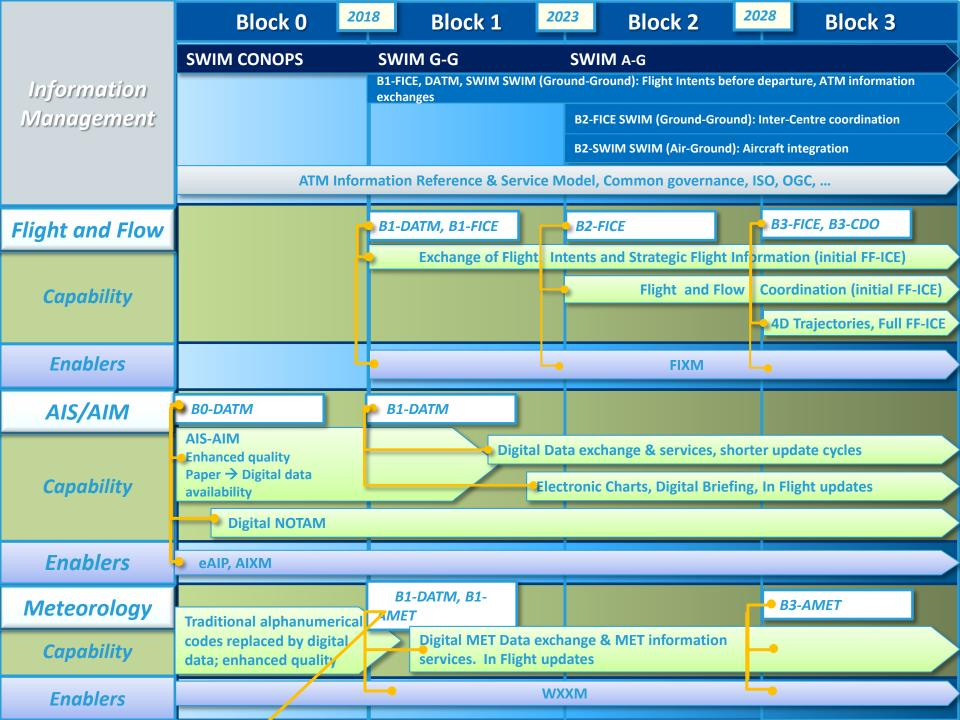
















- Overview of Aviation System Block Upgrades (ASBU)
- Technology Roadmaps
- Economic Aspects
- Global & Regional Planning Process
- AFI Regional Requirements (Focus on Technology & Information Management)
  - Regional Performance Objectives (SP AFI RAN 2008)
  - Air Navigation System Implementation Plan Alignment with ASBU Methodology (APIRG/19 & APIRG/EO)



### Multidisciplinary Working Group on the Aviation System Block Upgrades

### ICAO Strategic Objective: Economic Development of Air Transport



## **ICAO policies and guidance**

- Policies are not mandatory but States have a moral obligation to adhere to them: Conferences, Council, Assembly
- Chicago Convention Article 15: basis for key policies (nondiscrimination, cost-relatedness and transparency)
- Guidance materials

۲

Manual on Air Navigation Services Economics Doc 9082 – ICAO's Policies on Charges for Airports and Air Navigation Services Doc 9161 – Manual on Air Navigation Services Economics GNSS – ANSEP Report and Council Provisional Policy Guidance





## **ICAO's financing policies**

- The cost basis for air navigation services (ANS) charges
- The cost recovery for (ANS) charges
- Pre-funding of projects
- Financing ANS Infrastructure
- GNSS provision and operation





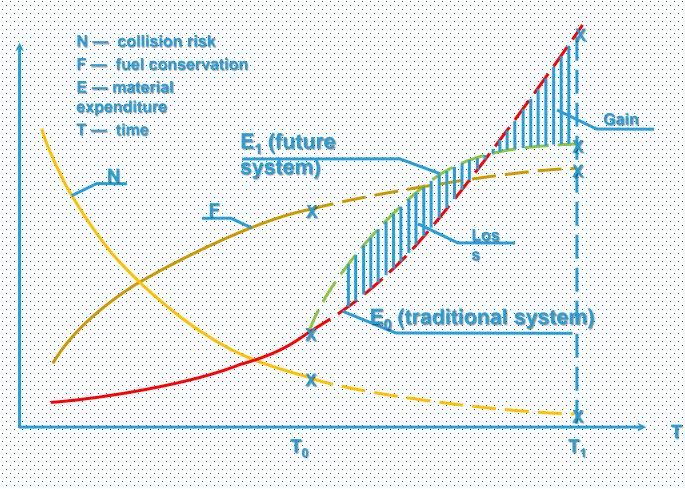
## Challenges

- Consensus on the ultimate benefits of the future air navigation systems.
- BUT airlines are not making the needed aircraft equipage investments an estimated USD 150,000 to USD 1 million per aircraft.
- Many airline balance sheets remain weakened since 2001, making the cost of discretionary, non-aircraft capital expensive, such as new avionics equipage not a top priority compared to protecting cash flow remains a top priority.
- There are uncertainties in the benefits from the new ATM operating and technology requirements, harmonization, and benefits.
- Investments in the necessary cockpit technology will need to be supported by a strong cost/benefit analysis.

Without aircraft equipage ASBUs cannot produce operational benefits



#### General trend in the variation of the main factors of the ATM system



11/18/2014



### **Incentives for economic pricing**

#### Incentive:

#### an instrument that incites a particular course of action

- financial reward (or penalty) or a change in operational efficiency.
- through charging scheme to encourage users to act in ways that will lead to the desired outcome.

Incentive would affect users' decisions on fleet renewal or on the selection of types of aircraft used

- Non-discrimination, cost-relatedness, transparency,
  - consultation with users





### **Cost-Benefit Analysis (CBA)**

- The benefits from ASBUs need to exceed the costs of implementing them
- Costs and Benefits to be shared between:
  - States
  - Airlines
  - Air Navigation Service Providers
  - Airports
  - Passengers

#### **Challenges**

- Difficulty of qualifying the impact of relevant factors which will affect the actual economic outcome
- Choice of implementation option





### **CBA – Sensitivity Analysis**

#### Assumptions are required, for example, for:

- Traffic forecasts
- Capital cost of equipment
- Avionics prices
- Proportion of the fleet equipped
- Efficiency improvements for aircraft
- Value per hour of passenger time saved



# **Financing Air Transport**

- Existing ICAO policies for Infrastructure (airports and Air Navigation Service Providers)
- No policies for airlines nor aircraft manufacturers
  - Implementation of the Aviation System Block Upgrades (ASBUs):
    - economic and operational challenges associated with the air navigation services upgrades in particular, and with financing the air transport system in general.







### Background

- November 2012: Twelfth Air Navigation Conference AN-Conf/12
   Recommendation 6/3 b)
- March 2013: Sixth Worldwide Air Transport Conference AT-Conf/6
  - Recommendation 2.7/1b for the multi-disciplinary working group on ASBUs
- June 2013: ICAO Council (199<sup>th</sup> session)
  - Approved Recommendation 2.7/1b) of AT-Conf/6
- September 2013: ICAO 38<sup>th</sup> Assembly
  - Resolution A38/14 Appendix E 7
- October 2013: State Letter





- Twelfth Air Navigation Conference (AN-Conf/12), in November 2012,
- Sixth Worldwide Air Transport Conference (ATConf/6), in March 2013.
- The Council, approved recommendations ATConf/6, at the 9th Meeting of its 199th Session,
- Establishment of a multi-disciplinary working group
  - linked to the implementation of the aviation system block upgrades (MDWG-ASBUs).
  - to consider the economic and operational challenges associated with
    - the air navigation services upgrades in particular, and with financing the air transport system in general.



# First meeting of MDWG-ASBUs in February 2014

#### • 2 Co-Secretaries:

- 1 from the Air Transport Bureau
- 1 from the Air Navigation Bureau

#### Members, advisors and observers of:

- 13 Member States
- 12 international and regional organizations
- 51 participants

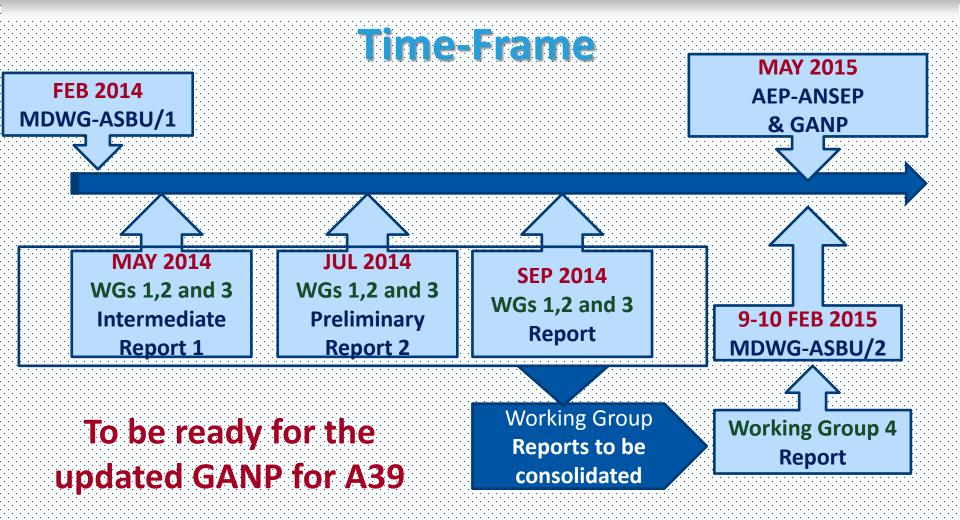




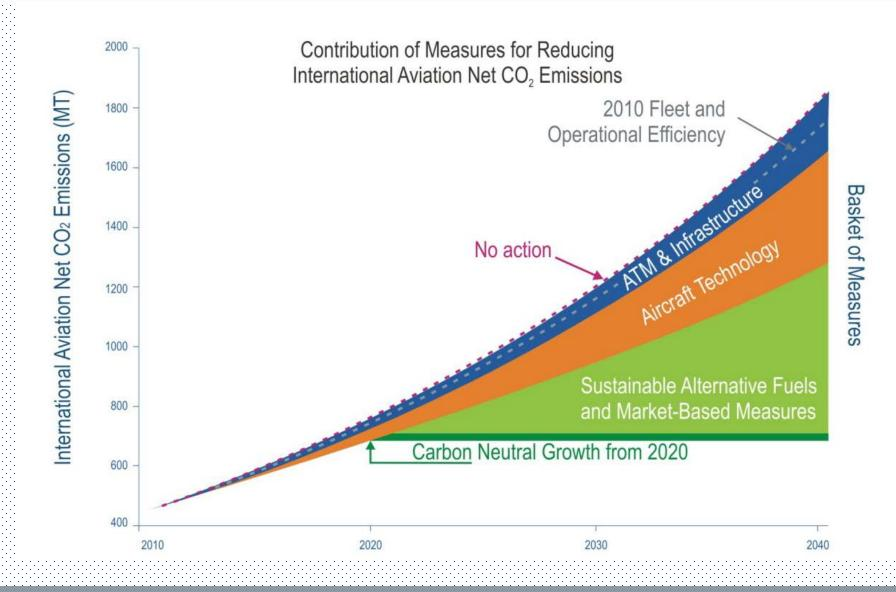
### 4 sub-working groups

- WG1: Identification of best practices for incentives (including operational and financial incentives) supporting the implementation of ASBUs
- WG2: Business cases and Cost-Benefit Analysis (CBA) for ASBUs implementation
- WG3: Schemes to finance the ASBUs implementation
- WG4: ICAO Policies: consider how the findings of MDWG-ASBUs are impacting ICAO policies









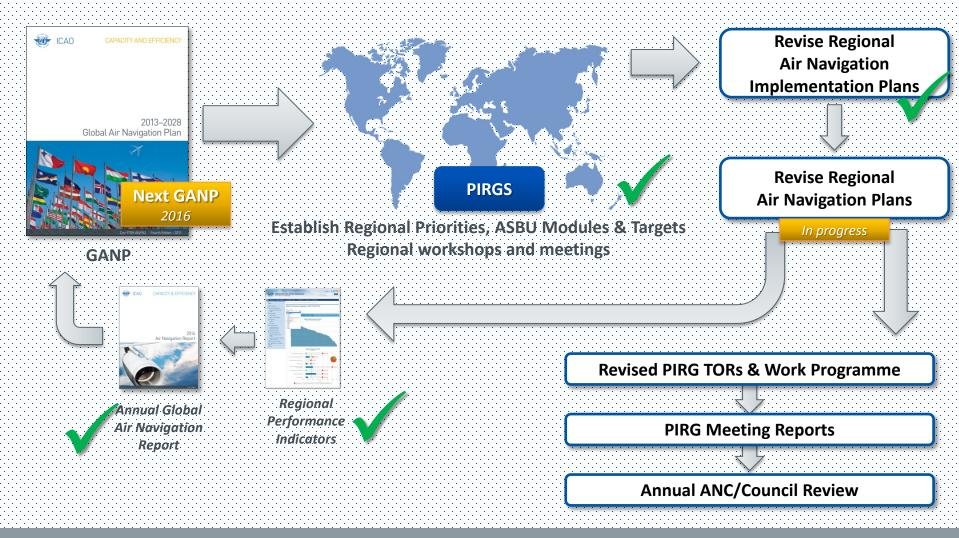




- Overview of Aviation System Block Upgrades (ASBU)
- Technology Roadmaps
- Economic Aspects
- Global & Regional Planning Process
- AFI Regional Requirements (Focus on Technology & Information Management)
  - Regional Performance Objectives (SP AFI RAN 2008)
  - Air Navigation System Implementation Plan
     Alignment
     with ASBU Methodology (APIRG/19 & APIRG/EO)



# **Regional Implementation – Air Navigation**





# **Regional Implementation Support Mechanisms**

APIRG

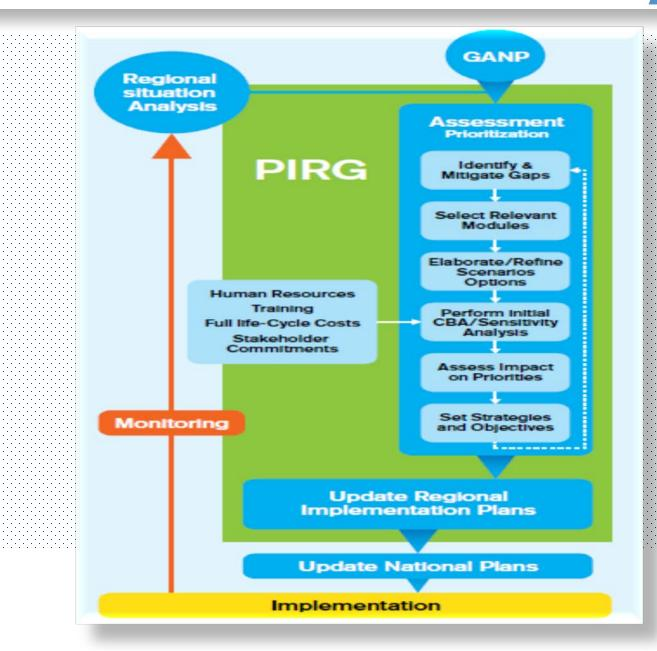
- Set regional air navigation priorities and targets
- Support regional implementation of the GANP
- Review air navigation plans and deficiencies
- Involve all aviation stakeholders in the region
  - States, ICAO, and international organizations
- **Regional Offices** 
  - Technical evaluation, follow-up and assistance missions to States
  - Training courses, seminars and workshops
  - Regional technical cooperation and assistance projects FPPs
  - Regional mechanisms RASGs and PIRGs



#### ICAO UNITING AVIATION

#### CELEBRATING 70 YEARS OF THE CHICAGO CONVENTION









- Overview of Aviation System Block Upgrades (ASBU)
- Technology Roadmaps
- Economic Aspects
- Global & Regional Planning Process
- ✓ AFI Regional Requirements (Focus on Technology & Information Management)
  - Regional Performance Objectives (SP AFI RAN 2008)
  - Air Navigation System Implementation Plan
     Alignment
     with ASBU Methodology (APIRG/19 & APIRG/EO)



# **AFI Regional Performance Objectives**

- ASBU Workshop.AFI ATM PFFs.docx
- ASBU Workshop.AFI AIM PFFs.docx
- ASBU Workshop.AFI SAR PFFs.docx
- ASBU Workshop.AFI MET PFFs.docx
- ASBU Workshop.AFI AOP PFFs.docx
- ASBU Workshop.AFI CNS PFFs.docx



Doc 9930, SP AFI/08

REPORT OF THE SPECIAL AFRICA-INDIAN OCEAN (SP AFI) REGIONAL AIR NAVIGATION MEETING

INTERNATIONAL CIVIL AVIATION ORGANIZATION

Durban, South Africa 24–29 November 2008

This Report contains the recommendations of a Regional Air Navigation Meeting. For details of the action taken on the Report by the Council of ICAO, refer to the Supplement.

> Approved by the Meeting d published by authority of the Secretary General



### Outcome of APIRG/19 – Implementation of AN-Conf/12 Rec 6/1

APIRG Conclusion 19/06: Adoption of AFI Regional Air Navigation System Implementation Plan aligned with the ICAO Aviation System Block Upgrades

That:

**a) AFI States adopt the Regional Air Navigation System Implementation Plan aligned with the 18 Block 0 Modules** of the ICAO Aviation System Block Upgrades (ASBU) Methodology, as provided at Appendix 3.0A to this report;

**b)** That AFI States implement the adopted modules based on their operational needs, the categorization and the prioritization defined in the Action Plan;

c) The Secretariat finalize the implementation targets set for the adopted ASBU Block 0 Modules, and ensure that these targets are aligned with existing regional programmes aimed at enhancing air navigation capacity and efficiency and aviation safety;





APIRG Conclusion 19/06: Adoption of AFI Regional Air Navigation System Implementation Plan aligned with the ICAO Aviation System Block Upgrades

d) The APIRG and the ICAO Regional Offices coordinate the implementation of the ASBU Block 0 Modules related to Safety Key Performance Area with regional aviation safety mechanisms (RASG-AFI, AFI Plan) and other relevant safety initiatives for the AFI Region;

*e)* ICAO continually provide capacity building through workshops and seminars to AFI States and regional stakeholders as the needs arise in the different levels of ASBUs; and

*f)* The African Civil Aviation Commission (AFCAC), Regional Economic Communities and Financial institutions to provide their support and assist States the implementation of the AFI Regional Air Navigation System Implementation Action Plan.



### **Regional Targets**

AIR NAV. REGION	REGIONAL OFFICE	SAFETY	AIR NAVIGATION
AFI	ESAF	ADOPTED 🗸	
	WACAF	(Abuja Ministerial – July 2012)	(APIRG/19 – October 2013)
MID	MID	ADOPTED (DGCA-MID/2 May 2013) (Review – 27-29 April 2014)	MSG Meeting (November 2014)
ASIA/PAC	APAC	RASG-APAC/4 (November 2014)	ADOPTED (APANPIRG/25 - September 2014)
ΝΑΜ	NACC	US CAST/Canada	ADOPTED
CAR		ADOPTED (NACC/DCA/5 – April 2014)	(NACC/DCA/5 – April 2014)
SAM	SAM	ADOPTED (RAAC/13 - December 2013)	ADOPTED (RAAC/13 - December 2013)
EUR	EUR/NAT	ADOPTED (RASG-EUR/03 - February 2014)	ADOPTED (EANPG/55 - November 2013)
NAT		ADOPTED (NAT SPG/49-June 2013)	TBA





## **Regional Targets - Communications**

ASBU B0-FICE: Planning Targets and Implementation	Progress
---	----------

Elements	Targets and Implementation Progress
	(Ground and Air)
1. Complete AMHS implementation at States still not counting with this system	December 2015 – Services provider
2. AMHS interconnection	December 2015 – Services provider
3. Implement AIDC/OLDI at some States automated centres	June 2014 – Services provider
4. Implement operational AIDC/OLDI between adjacent ACCs	June 2015 – Services provider
5. Implement the AFI Integrated Telecommunication Network	June2015– Services provider





### **Regional Targets – Communications**

ASBU BO-ASUR: Planning Targets and	Implementation Progress
------------------------------------	-------------------------

:	Elements	Targets and Implementation Progress
-		(Ground and Air)
ł	1. Implementation of ADS-B	June 2018 – Users and service provider
;	2. Implementation of Multilateration	June 2018 – Users and service provider
-	3. Automation system (Presentation)	June 2017 – Users and service provider

ASBU B0-TBO: Planning Targets and	Implementation Progress
-----------------------------------	-------------------------

Elements	<b>Targets and Implementation Progress</b>
	(Ground and Air)
1. ADS-C over oceanic and remote area	s June 2018 – Service provider
2. Continental CPDLC	June 2018 – Service provider





## **Regional Targets - Surveillance**

### **ASBU BO-SNET: Planning Targets and Implementation Progress**

Elements	<b>Targets and Implementation Progress</b>
	(Ground and Air)
1. Short Term Conflict Alert (STCA)	June 2014 / Service provider 2013-2018
2. Area Proximity Warning (APW)	June 2014 / Service provider 2013-2018
3. Minimum Safe Altitude Warning	June 2014
(MSAW)	
4. Dangerous Area Infringement Warning	2013-2018
(DAIW)	





## **Regional Targets - Navigation**

**ASBU BO-APTA: Planning Targets and Implementation Progress** 

Elements	Targets and Implementation Progress
1. APV with Baro-VNAV	(Ground and Air) December 2016 – Service Providers and users
2. APV with SBAS	December 2017 – As per AFI-GNSS Strategy.
3. APV with GBAS	December 2018 – Initial implementation at some States (service providers)





## **Regional Targets - Surveillance**

**ASBU BO-SURF: Planning Targets and Implementation Progress** 

Elements	<b>Targets and Implementation Progress</b>
	(Ground and Air)
1. Surveillance system for ground surface movement (PSR, SSR, ADS-B or Multilateration)	December 2017 Service provider
2. Surveillance system on board (SSR transponder, ADS-B capacity)	December 2017 Service provider
3. Surveillance system for vehicle	December 2017 Service provider
4. Visual aids for navigation	December 2015 Service provider
5. Wildlife strike hazard reduction	December 2015 Aerodrome operator / Wildlife Committee
6. Display and processing information	December 2017 Service Provider





## **Regional Targets - Surveillance**

### ASBU BO-SNET: Planning Targets and Implementation Progress

Elements	<b>Targets and Implementation Progress</b>
	(Ground and Air)
1. Short Term Conflict Alert (STCA)	June 2014 / Service provider 2013-2018
2. Area Proximity Warning (APW)	June 2014 / Service provider 2013-2018
3. Minimum Safe Altitude Warning (MSAW)	June 2014
4. Dangerous Area Infringement Warning (DAIW)	2013-2018



# **Regional Targets – Meteorological Information**

#### Management

**ASBU BO-AMET: Planning Targets and Implementation Progress** 

Elements	Targets and Implementation Progress
	(Ground and Air)
1. WAFS	In process of implementation
2. IAVW	In process of implementation
3. Tropical cyclone watch	In process of implementation
4. Aerodrome warnings	In process of implementation
5. Wind shear warnings and alerts	50% by December 2014
6. SIGMET	80% by December 2014
7. QMS/MET	75% by December 2014
8. Other OPMET Information (METAR, SPECI, TAF)	In process of improvement





## **Regional Targets – Aeronautical Information**

#### Management

**ASBU B0-DATM: Planning Targets and Implementation Progress** 

<b>Targets and Implementation Progress</b>
(Ground and Air)
December 2014
December 2016
Implemented
December 2016
December 2014
December 2017



### **Regional Targets – Avionics**

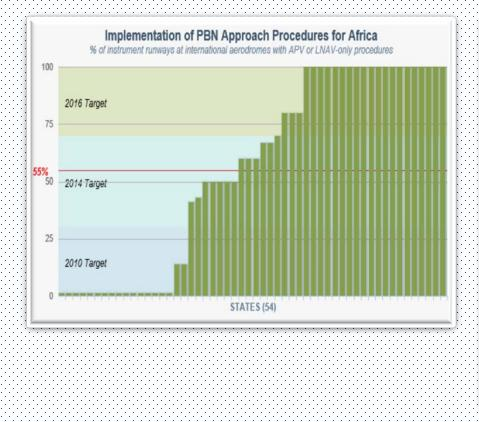
ASBU BO-ACAS: Planning Targets and Implementation Progress	
--	--

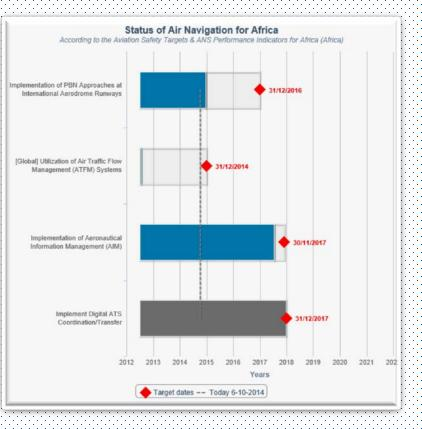
Elements	<b>Targets and Implementation Progress</b>
	(Ground and Air)
CAS II (TCAS Version 7.1)	2013-2018

ACAS II (TCAS Version 7.1)



#### Air Navigation Dashboard (Africa) (PBN, ATFM, AIM, Digital ATS Coordination/Transfer)









REGIONAL/NATIONAL PERFORMANCE OBJECTIVE – B0-CDO: Improved Flexibility and Efficiency in Descent Profiles (CDO) Performance Improvement Area 4: Efficient Flight Path – Through Trajectory-based Operations ASBU B0-CDO: Impact on Main Key Performance Areas (KPA)								
	Access & Equity	Capacity	Effi	ciency	Envir	onment		Safety
Applicable	Ν	Ν	Y			Y		Y
ASBUB0- CDO: Implementation Targets & Progress								
Elements				Implementation Status (Ground and Air)				
1. CDO								
2. PBN STARs								
ASBU B0-CDO: Implementation Challenges								
			Implementation Area					
		Grou		÷.	vir			Operational
Elements		Impleme	ntatio	Implen	nentatio	Availabil	ity	Approvals
		n			n			
1. CDO 2. DBN STADS								
2. PBN STARs								





#### ASBU B0-CDO: Performance Monitoring and Measurement (Benefits)

Key Performance Areas	Performance Metrics
Access & Equity	Not applicable
Capacity	Not applicable
Efficiency	Kilograms of fuel saved per flight
Environment	Kilograms of CO <sub>2</sub> emissions reduced per flight (= KGs fuel
	saved per flight x 3.157)
Safety	Number of controlled flight into terrain (CFIT)
	incidents/accidents

ASBU B0-CDO: Performance Monitoring and Measurement (Implementation)				
Elements	Implementation Indicators/Metrics			
1. CDO	Percentage of international aerodromes/TMAs with CDO implemented			
2. PBN STARs	Percentage of international aerodromes/TMAs with PBN STARs implemented			



### **APIRG Decision EO/01**

# That the new organizational structure of APIRG comprising:

- one Projects Coordination Committee (APCC)
- one Airspace and Aerodrome Operations Sub-Group (AAO/SG),
- one Infrastructure and Information Management Sub-Group (IIM/SG), and
- one Traffic Forecasting Group ...is adopted and will become effective following the next APIRG meeting;

the preliminary terms of reference of the APCC provided at Appendix D to this report are to be reviewed and finalized at the next APIRG meeting; and

projects be identified from ASBU modules and regional performance objectives adopted by APIRG, to be carried out by teams of experts provided by States and concerned international organizations.



#### AFI Planning and Implementation Regional Group (APIRG) New Organizational Structure

APIRG Chairman Secretary

APIRG Projects Coordination Committee (APCC)

AFI Traffic Forecasting Working Group

Infrastructure and Information Management Sub-Group (IIM/SG) Airspace and Aerodrome Operations Sub-Group

(AAO/SG)







