



Safety and Environment Management Tool

March, 2022





Start up by



&



Expertise I Consultancy I Operational training

Regulation I Operations optimization I Innovation

Agile team & 11500 experts

Since 2013





CONTEXT



THE NEW STAKES OF SAFETY



Maintaining the highest level of safety – ICAO

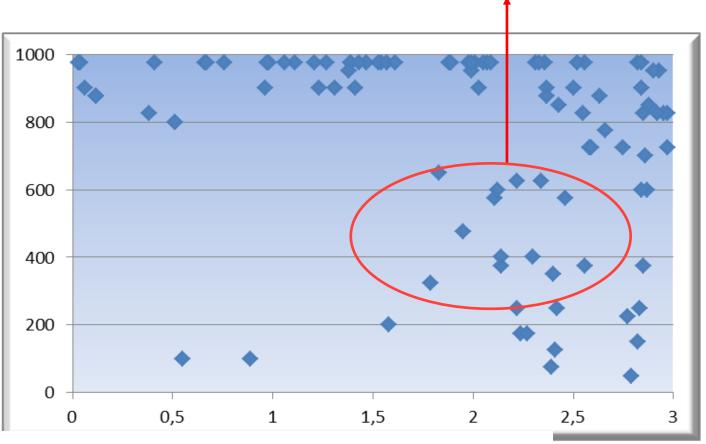
Using facilitating tools

To improve safety management



AN ACCURATE PICTURE OF THE SAFETY

Have you ever challenged the risk perception of your ATCO?



Automated tools with radar's use



INTRODUCING ELVIRA®



INTRODUCING ELVIRA®

To record, visualise and analyse radar tracks

Developed by





- To manage :
 - Safety
 - Environnement
 - Technical supervision








INTRODUCING ELVIRA®

• 280 users

• 70 licences

• 5 continents



CDG Airport: « The centerpiece of our safety management system »

Skeyes: « My team is enthusiastics to use ELVIRA's many functionalities »

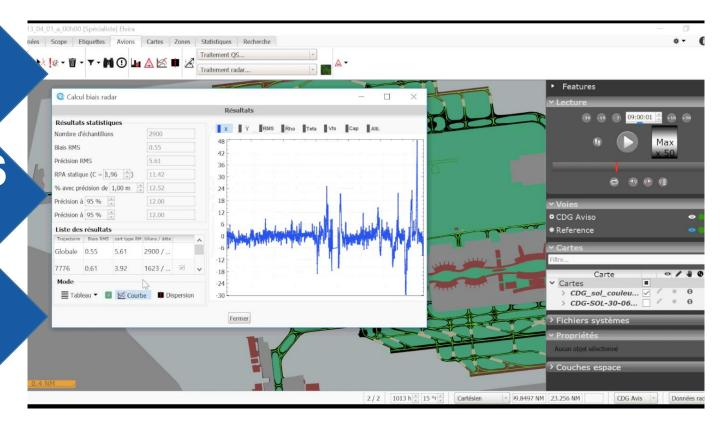


ELVIRA ASSETS

PLAYBACK

COMMUNICATIONS RECORD

STATISTICS

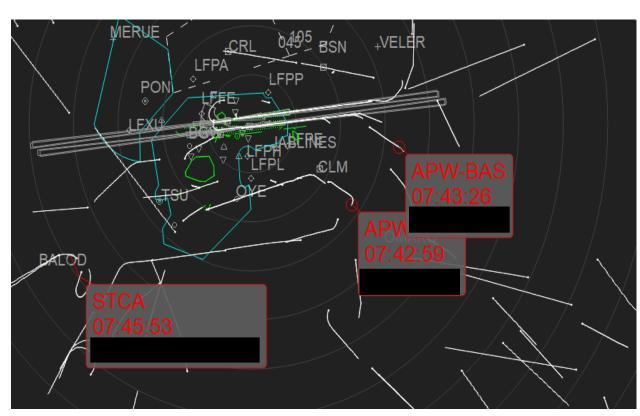




MANAGE SAFETY

Loss of separation / safety nets

- Aircraft counting`
- Runway incursion
- Non-compliant approach

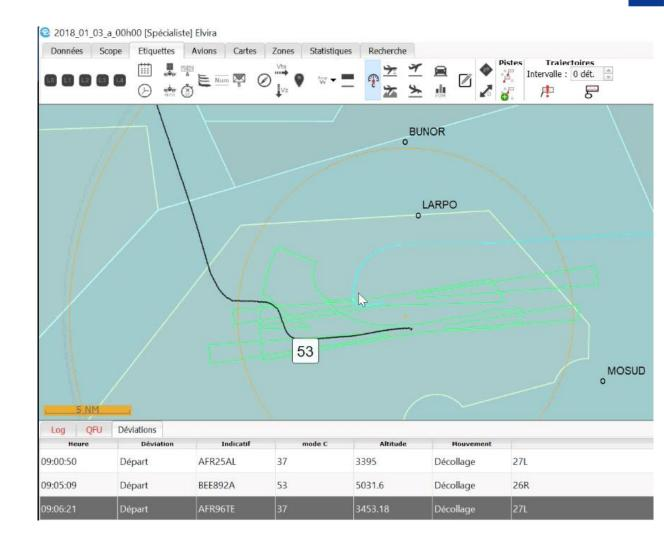




OPTIMIZE ENVIRONMENT

Detect and analyse:

- Continuous descent operations
- Penetration in environmental protected volumes



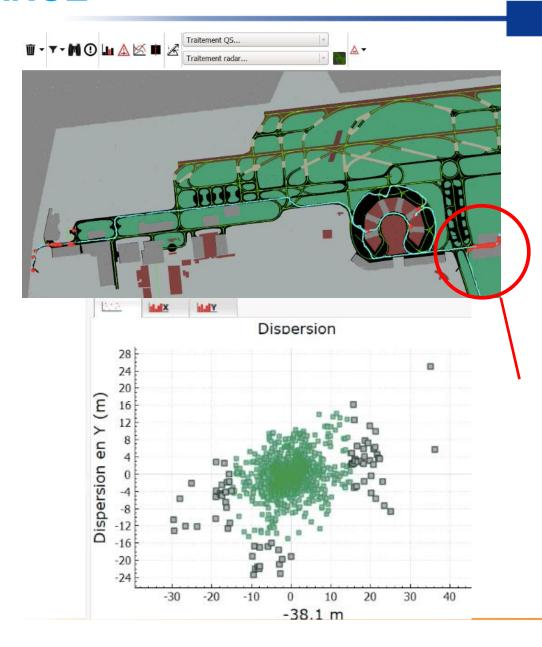


MONITOR SENSORS' PERFORMANCE

Check the reliability and precision of sensors:

- ADSB
- Ground radar





THANK YOU FOR YOUR ATTENTION

For demos with your data, please contact:

Elodie de CAZENOVE elodie.de-cazenove@fracs.aero

7 Avenue Édouard Belin 31055 Toulouse Cedex 4 +33 5 62 17 45 64 contact@fracs.aero