

# iSTARS Air Transport Accessibility App



## **Air Transport Accessibility**

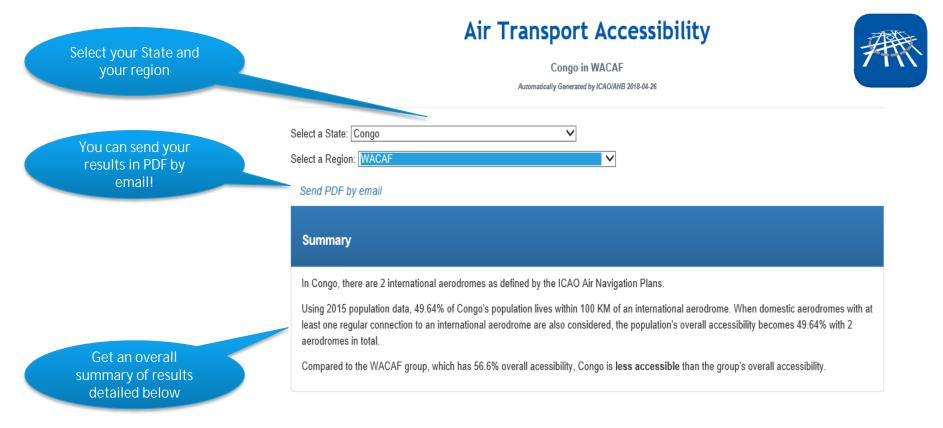


Air Transport Accessibility Measuring people's access to the international air transport system

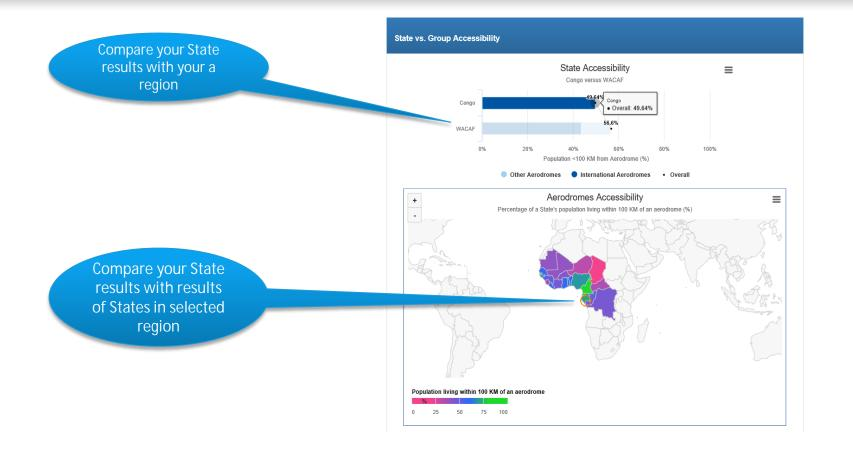
#### The app illustrates the fraction of a State's population living within 100 km of an aerodrome

- International aerodrome: regular flights to another State
- Other aerodrome: regular flights to an international aerodrome



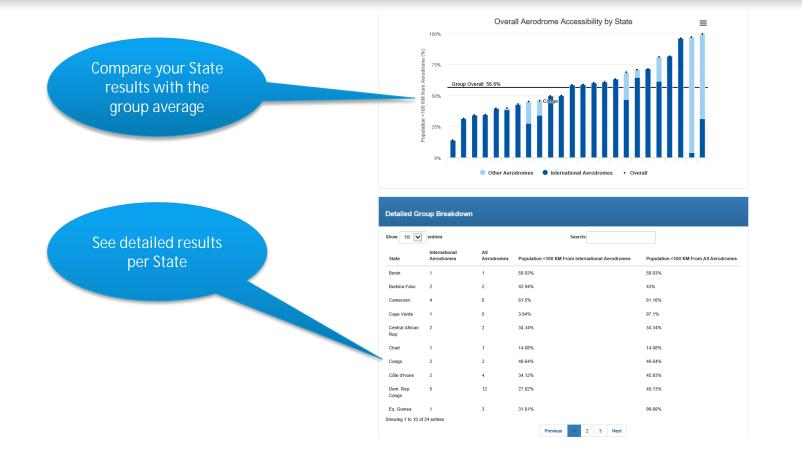






7##









### What information can you retain?



- What is the number of international aerodromes for your State
- What is the percentage of the pop living within 100 km of an international aerodrome in your State?
- What is the same percentage when including domestic airports with at least 1 regular connection to an international aerodrome
- Compare your State's results with group average









- What percentage of Peru's population lives within 100 KM of an international airport?
- What is Burkina Faso's overall accessibility when domestic aerodromes with at least one regular connection to an international aerodrome are also considered?
- What is Burkina Faso's overall accessibility compared to WACAF's overall accessibility level?







