


MIDANPIRG/21 & RASG-MID/11 Meetings

(Abu Dhabi, UAE, 4 – 8 March 2024)
INFORMATION PAPER



SAFETY MEASURES OVER THE RED SEA

Presented by Air Nav. Dept. CAMA Aden



MAIN OUTLINES

- -Introduction
- -Restricted Area
- -Affected the operation
- -Routing \level restrictions
- -Contingency Routes
- -Conclusion









INTRODUCTION:

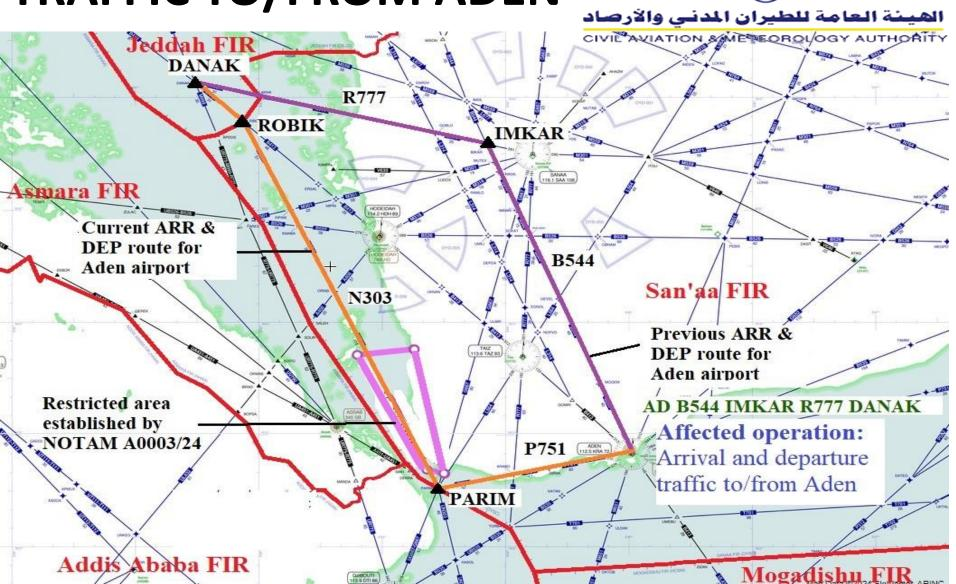
Safety measures are established over the Red Sea due to the current vague situation to ensure safe and secure operation.

RESTRICTED AREA:



Due to vague situation over the red sea, which affected the traffic particularly arrival and departure traffic to\from Aden intl. airport, a temporary restricted area designated as (OYR60) has been established (A0003/24) NOTAMN to ensure the safety of civil aircraft operating in that area.

AFFECTED OPERATION OF TRAFFIC TO/FROM ADEN



ROUTING AND LEVEL RETRACTIONS UNDER CIRCULAR NO. 1



- All north-west departing flight from Aden intl. airport shall route via p751 and shall cross position PARIM at or above FL300, then follow ATC instructions.
- All north-west arriving flight to Aden intl. airport shall route via N303 and shall not descend below FL310 till passing position PARIM, then follow ATC instructions.



PROACTIVE MEASURES:

Proactive measures are in place for safe continuation of air traffic when circumstances require, which include contingency routings that are considered secure and safe routes in the eastern part of Aden. Comparison between contingency routes and existing routes are shown hereunder.

ADEN JEDDAH RED SEA EXISTING ROUTE



ADEN JEDDAH EASTERN CONTINGENCY ROUTE(G652) 1072NM



ADEN CAIRO RED SEA EXISTING ROUTE (N303) 1365NM



ADEN CAIRO EASTERN CONTINGENCY ROUTE (G652) 1735NM



ATS RESPONSIBILITIES



Tactical action may be taken by ATS to re-clear aircraft on contingency routes, when necessary, along with all required procedures if coordination being affected with concerned authorities.


Chicago Convention touches on the issue of safety, annex 11, para (2.26.4) States;



"States shall identify actual and potential hazards and determine the need for remedial action, ensure that remedial action necessary to maintain acceptable level of safety is implemented".



International Standards and Recommended Practices



This edition supersedes, on 10 November 2016, all previous editions of Annex 11.

For information regarding the applicability of the Standards and Recommended Provinces are Compared.

INTERNATIONAL CIVIL AVIATION ORGANIZATION

Doc 10084 indicates: (1)"The need for the operator to ensure that the



intended route from aerodrome of

departure to aerodrome of arrival —

including the intended take-off,

destination and en-route alternate

aerodrome(s) — can be safely used

for the planned operation.

Coordination of activities potentially

hazardous to civil aircraft".



Doc 10084

Risk Assessment Manual for Civil Aircraft
Operations Over or Near Conflict Zones

Second Edition 2018



Approved by and published under the authority of the Secretary General

INTERNATIONAL CIVIL AVIATION ORGANIZATION

CONCLUSION:



- The state identified the restricted carrottem area.
- Circular No. 1 was issued for routing and level restriction over the red sea.
- All arriving and departing traffic from Aden intl. airport, resumed operation via (existing routing) UN303 over the red sea.

