



Aviation Emissions Databases

Ted Elliff

Aviation Environmental Research Manager EUROCONTROL Experimental Centre





Outline



- > The context
- Common Operations Database
- > Airports Database
- > Aircraft Performance Database
- > Fleet Database
- > Then what



The Context



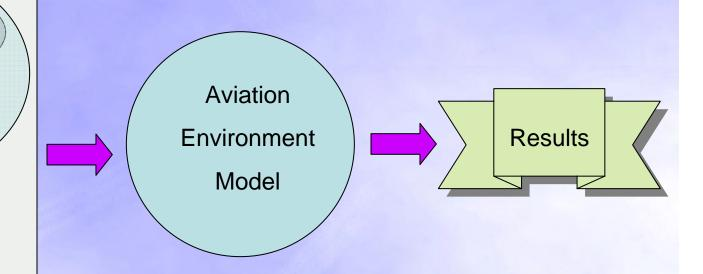
Input Data


Common Operations Database

Airports database

Aircraft
Performance
Database

Fleet Database





CAEP COD

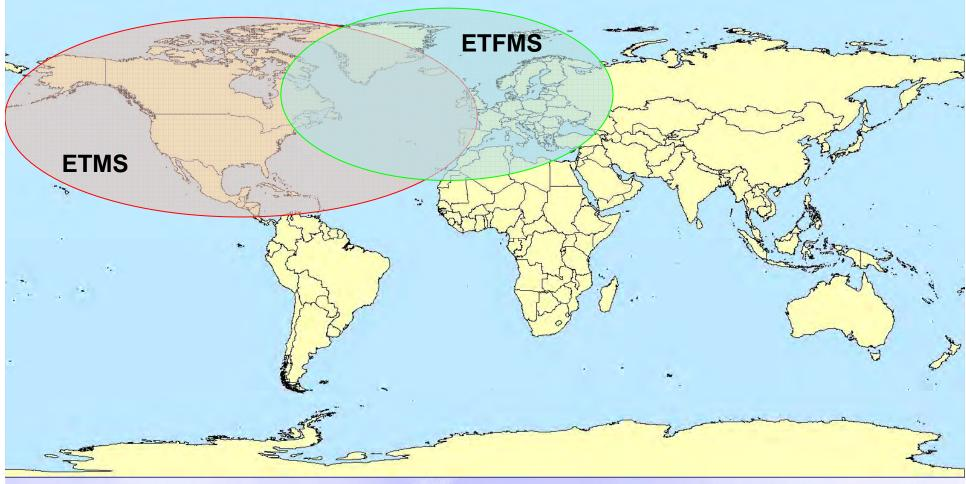






Data Collection

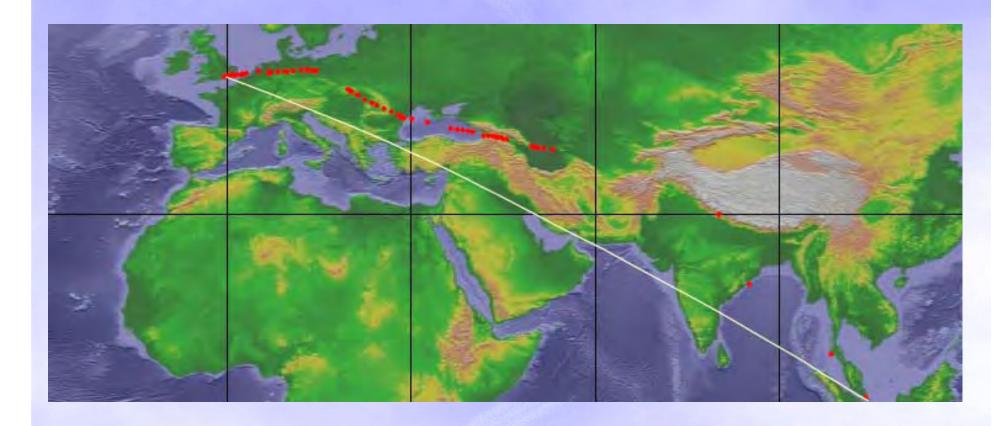






Flight Trajectory Representation



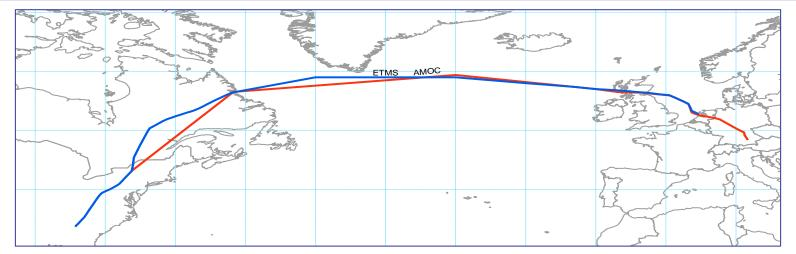


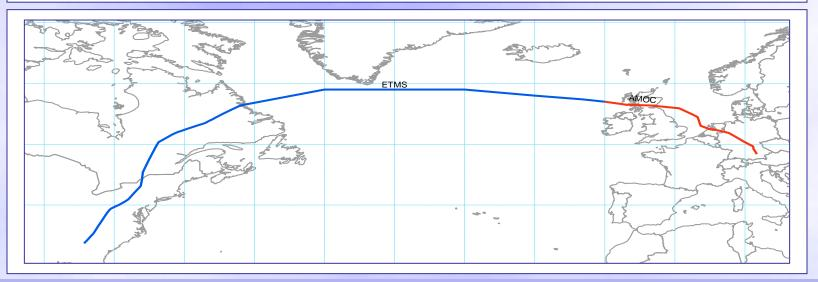
B744 : Singapore - London



Merging Flight Data









Improving Global Coverage (1)



In April 2006, State letter AN1/17-IND/06/4 was sent:

- Australia
- Brazil
- China
- Egypt
- India
- Japan
- New Zealand
- South Africa
- South Korea



Improving Global Coverage (2)







Sydney - Hong Kong

Radar – pink

COD - yellow

Hong Kong - Sydney

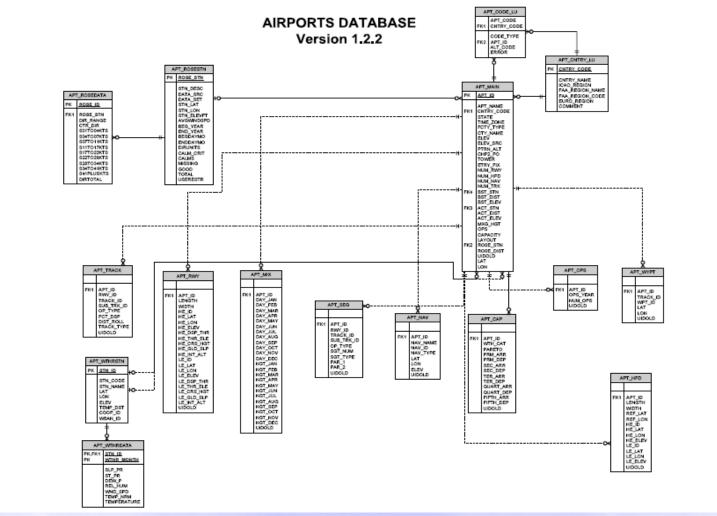
Radar - pink

COD - yellow



Airports Database



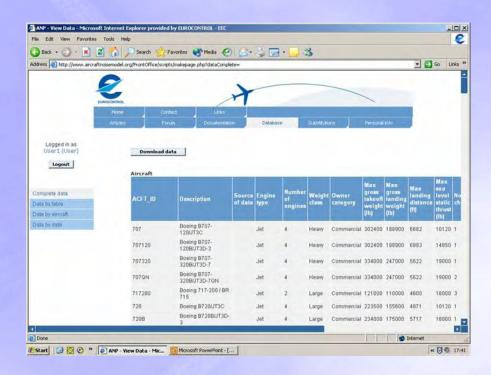




Aircraft Performance Data







Currently two "available" sources of aircraft performance data Possibility of future convergence



Fleet Database



- The global fleets (a.k.a. Campbell-Hill) database provides the necessary linkages between flight plan data and specific aircraft registration information.
- Originating from commercially available databases (JP etc), the Campbell-Hill database is enriched through IATA sponsored detailed surveys.
- By-airframe, engine distributions can be used to create a virtual engine for each carrier's airframe, or used to develop a by-airframe distribution for each carrier. For entries in the movements database that actually include registration number, the fleet database provides detailed information about the specific aircraft/engine combination.
- The fleet database also includes noise and emissions certification data. This information is critical to conduct the NOx stringency assessment that may be undertaken as part of the CAEP/8 Work Programme,



The Future



- General trend towards global harmonisation through CAEP
- Common input assumptions and data to drive all environmental models
- Further consolidation of radar based trajectory data for rest of world
- Harmonisation of aircraft performance data through Industry (ICCAIA) & Technical working groups (SAE).





- Data is the key
- > We need your help for this!
- > Please engage with the CAEP effort

Thankyou.