

19 May 2022



Volker Meyer, Manager International Relations
Boeing Global Services

Digital Datasets – a User Experience







ICAO Annex 15 – Aeronautical Information Services

5.3 Digital data sets

5.3.1 General

- 5.3.1.1 Digital data shall be in the form of the following data sets:
- a) AIP data set;
- b) terrain data sets;
- c) obstacle data sets;
- d) aerodrome mapping data sets; and
- e) instrument flight procedure data sets.







ICAO Annex 15 – Aeronautical Information Services

5.3 Digital data sets

5.3.1 General

5.3.1.1 Digital data shall be in the form of the following data sets:

a) AIP data set;

b) terrain data sets;

c) obstacle data sets;

- d) aerodrome mapping data sets; and
- e) instrument flight procedure data sets.







Obstacle Datasets received

- Around 50 countries worldwide.
- Data formats:
 - mostly AIXM or Excel;
 - but also CRC, CSV, KML, SHP.







Obstacle Datasets – Data Processing

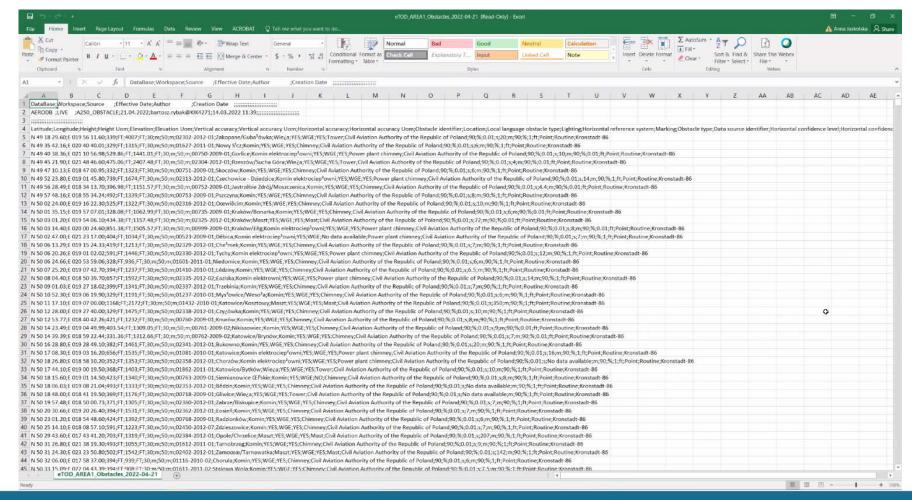
- We Get the Data.
- We Transform the Data.
- We Do Quality/Plausibility Checks.
- We Ingest/Load the Data in our Database.
- We Fuse eData with other Data.
- We Extract different formats depending on customer needs.







Obstacle Datasets – We Get the Data.









Obstacle Datasets – We Get the Data.

Calib	ori 11 A	Data Review View	Wrap Text Gene	ral Condition		Normal Check Cell	Bad Good Explanatory T Follow	Neutral Hyperlink	Insert Dele	te Format	Sort 8	& Find & Sha		A A	nna Jaskolsi	SK
oard 5		5 Alignment	6	Number 5			Styles		Cell	s	Editing		Webex			
A	у <i>J</i> х В	c	D	E	F	G	н	I J	К	L M	N	0	P Q	R	S	
SITE NAME	TYPE OF FEATURE	IDENTIFICATION		LONGITUDE	ORTHO METRES	METRIC FEET	RECORD ID	Contents Page						-		
EGUO	OBST	MAST	512550.45N	0022432.18W	272.03	892.49	1000									
EGUO	OBST OBST	MAST WOOD	512505.87N 512649.05N	0022417.40W 0022336.10W	286.57 227.98	940.19 747.97	1001	MHS Obstruc	tion Data - Record Informa EGUO - Coleme	tion						
EGUO EGUO	OBST	WOOD	512701.38N	0022323.94W	227.98	786.68	1002	All Heights	AMSL							
EGUO	OBST OBST	MAST	512424.51N	0022246.03W	239.78 265.69	871.69	1004	Survey Date	Oct 19							
EGUO	OBST	TOWER	512423.19N	0022244.22W	265.24	870.21	1005	Report Type								
EGUO EGUO	OBST OBST	MAST TREE	512740.13N 512809.18N	0022200.24W 0022155.52W	225.4 234.76	739.5 770.18	1006	Survey Company Latest MAIS	AIRAC							
EGUO		PYLON	512936.94N	0022154.00W	231.99	761.12	1007	Publication	Effective							
EGUO	OBST OBST	TREE	512749.94N	0022151.42W	231.99 218.08	715.49	1009									
EGUO	OBST	WOOD	512710.84N	0022136.76W	231.07	758.1	1010									
EGUO EGUO	OBST OBST	PYLON PYLON	512936.73N 512936.20N	0022137.81W 0022124.47W	234.7	770.01 754.33	1011 1012	1								
EGUO	OBST	TREE	512757.98N	0022124.41W	229.92 213.38	700.07	1012									
EGUO	OBST	PYLON	512936.41N	0022107.40W	223.61	733.63	1014									
EGUO	OBST	MAST	513001.34N	0022107.34W	228.83	750.75	1015									
EGUO EGUO	OBST OBST	PYLON PYLON	512935.71N 512935.07N	0022053.00W 0022038.22W	218.66 226.25	717.39 742.29	1016 1017									
EGUO	OBST	WOOD	512515.11N	0022032.84W	212.22	696.26	1018									
EGUO	OBST	PYLON	512937.33N	0022023.21W	226.02	741.54	1019									
EGUO	OBST	WOOD	512521.00N	0022017.61W	221.03	725.16	1020									
EGUO EGUO	OBST OBST	MAST MAST	512529.43N 512741.44N	0022012.99W 0022006.86W	245.54 214.32	805.58 703.15	1021 1022									
EGUO	OBST	TREE	512741.09N	0022006.03W	211.38	693.5	1023									
EGUO	OBST	PYLON	512940.19N	0022005.38W	219.01	718.64	1024									
EGUO	OBST	MAST	512316.18N	0021958.86W	216.55	710.47	1025									
EGUO EGUO	OBST OBST	MAST WOOD	512316.49N 512523.12N	0021957.48W 0021953.06W	209.64 207.46	687.8 680.61	1026 1027									
EGUO	OBST	PYLON	513130.80N	0021951.42W	207.2	679.79	1028									
EGUO	OBST	PYLON	512942.74N	0021950.22W	219.96	721.65	1029									
EGUO EGUO	OBST OBST	PYLON PYLON	513123.36N 512945.78N	0021942.02W 0021930.66W	197.93 219.16	649.38 719.03	1030 1031									
EGUO	OBST	PYLON	512945.78N 513113.91N	0021930.66W	219.16	663.39	1032									
EGUO	OBST	PYLON	513106.81N	0021920.93W	200.54	657.94	1033									
EGUO	OBST	PYLON	512948.92N	0021910.77W	212.79	698.13	1034									
EGUO EGUO	OBST	PYLON	513059.30N	0021909.96W	197.64	648.43	1035 1036									
EGUO EGUO	OBST OBST	PYLON PYLON	513048.80N 512950.74N	0021858.05W 0021851.58W	200.94 214.53	659.25 703.84	1036	-								
EGUO	OBST	PYLON	513039.40N	0021846.14W	198.75	652.07	1038									
EGUO	OBST OBST	PYLON	513029.71N	0021833.79W	197.57	648.2	1039									
EGUO EGUO	OBST OBST	PYLON PYLON	512952.40N 513021.11N	0021832.57W 0021822.92W	210.23 187.99	689.73 616.77	1040 1041									
EGUO EGUO	OBST	PYLON	512954.43N	0021822.92W 0021813.46W	187.99 206.06	676.02	1041									
EGUO	OBST	TREE	512638.60N	0021810.71W	211.33	693.34	1043									
EGUO	OBST	PYLON	513009.58N	0021808.26W	195.9	642.72	1044									
EGUO EGUO	OBST OBST	PYLON MAST	513001.69N 512517.44N	0021758.23W 0021752.77W	177.26 221.07	581.63 725.3	1045 1046									
EGUO	OBST	PYLON	512517.44N 512956.95N	0021752.77W 0021751.56W	221.07 182.54	725.3 598.88	1046									
EGUO	OBST	PYLON	512956.44N	0021751.50W	201.8	662.07	1048									
EGU0	OBST	TREE	512624.12N	0021749.02W	202.28	663.65	1049									
EGUO	OBST OBST	TREE TREE	512624.06N 512624.23N	0021748.43W 0021748.20W	201.96 201.72	662.6 661.81	1050 1051									
EGUO EGUO	OBST	TREE	512624.23N 512624.66N	0021748.20W	201.72	668.47	1051	1								
EGUO	OBST	TREE	512624.59N	0021746.88W	203.75 203.39	667.29	1053									
EGUO	OBST	TREE	512610.88N	0021746.38W	200.76	658.66	1054									
EGUO	OBST OBST	TREE TREE	512336.01N 512610.40N	0021745.36W 0021745.87W	223.82	734.32 649.64	1055									
EGUO EGUO		TREE	512610.40N 512613.73N	0021745.87W 0021745.26W	197.98 193.33	649.54 634.28	1056									
EGUO EGUO	OBST OBST	TREE	512615.62N	0021745.18W	193.54	634.97	1058									
EGUO	OBST	PYLON	512953.79N	0021746.54W	182.73	599.51	1059									





Obstacle Datasets - We Get the Data.

```
☐ ☐ ☐ ☐ ☐ C/Users/anna.jaskolska/Documentum/Viewed/EVRR OBS DS AREA1 20220324 191332 xml

This XML file does not appear to have any style information associated with it. The document tree is shown below.
▼<aixm-message-5.1:ALXWBasicMessage *mIns:aixm-message-5.1:a'http://www.aixm.aero/schema/5.1/message* *mins:aixm-message-5.1:a'http://www.aixm.aero/schema/5.1* *mins:aixm-message-5.1:a'http://www.aixm-aero/schema/5.1* *mins:aixm-message-5.1:a'http://www.aixm-message-5.1:a'http://www.aixm-message-5.1:a'ht
  xsi:schemalocation="http://www.aixm.aero/schema/5.1/message/AIXM_BasicMessage.xsd" gml:id="gmlAranID1738">
  Traism-massage-5 1:hacMembers
     w<aixm-5.1:ObstacleArea gml:id="urn.uuid.57cebdd3-d4c6-474a-a4b6-a95f2cfdce5c.gmlAranID1739")</pre>
            <gml:identifier codeSpace="urn:uuid:">57cebdd3-d4c6-474a-a4b6-a95f2cfdce5c</gml:identifier>
         ▼<aixm-5.1:timeSlice>
            *<aixm-5.1:ObstacleAreaTimeSlice eml:id="emlAranID1740">
              ♥(gml:validTime)
                  ♥(gml:TimePeriod gml:id="gmlAranID1741")
                        <gnl:beginPosition>2022-03-24T00:00:00Z/gml:beginPosition>
                       <gml:endPosition/>
                    :TimePeriod>
                 </gml:validTime>
                  <aixm-5.1:interpretation>BASELINE</aixm-5.1:interpretation>
                 <aixm-5.1:sequenceNumber>21</aixm-5.1:sequenceNumber>
                 <aixm-5.1:correctionNumber>8(/aixm-5.1:correctionNumber>
                ▼<aixm-5.1:timeSliceMetadata>
                  #KPD_Retadata xmlns:xsd="http://www.w3.org/2001/XML5chema" xmlns="http://www.isotc211.org/2005/gnd" uuid="">
                       (fileIdentifier/)
                       <language/>
                       ccharacterSet/>
                        cparentIdentifier/>
                        chierarchyLevel/>
                       chierarchyLevelName/>
                       ccontact/>
                        <dateStamp/>
                       <metadataStandardName/>
                       cmetadataStandardVersion/>
                        <dataSetURI/>
                        <spatialRepresentationInfo/>
                        croferenceSystemInfn/>
                        <metadataExtensionInfo/>
                     * <identificationInfo>
                        ▼<MD_DataIdentification uuid="">
                           Y<citation unidref=""
                              ♥ CCI Citation uuid-""
                                  <title/>
                                ▼ <date>
                                   W.CCT Date:

<CI DateTypeCode codeList*" codeListValue*">Creation</CI DateTypeCode>
                                         </dateType>
                                       </CI_Date>
                                   </date>
                                   <edition/>
                                   <editionDate/>
                                    <otherCitationDetails/>
                                   <collectiveTitle/>
                                  <ISBN/>
                                   <ISSN/>
                                </CI_Citation>
                             </citation>
                             <abstract/>
                           Y (purpose)
                                <CharacterString xmlns=*http://www.isotc211.org/2005/gco">84/2021</CharacterString>
                           WsnointOfContact unidrefa""
                              ▼ (CI_ResponsibleParty uuid-"")
                                       <CharacterString xmlns="http://www.isotc211.org/2005/gco">LGIA 01</CharacterString>
```







Obstacle Datasets - We Transform the Data.

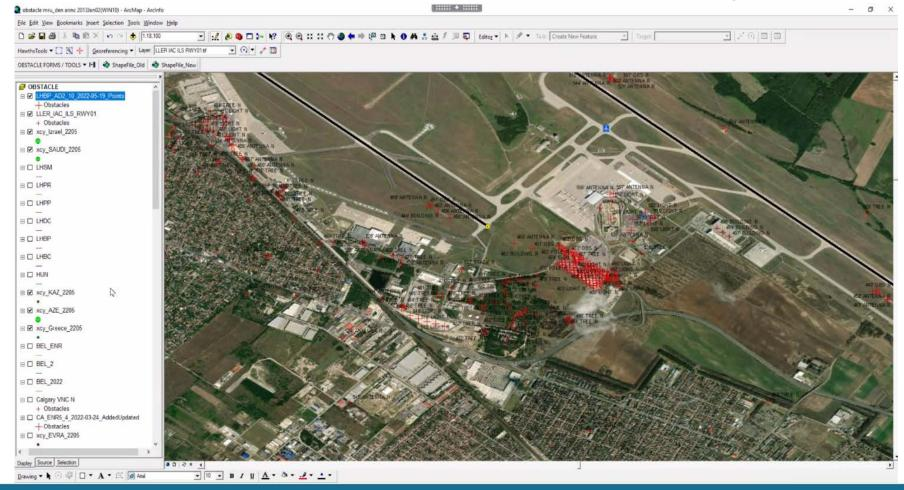
File Edit Format View Help source_format,scale,h_acc,v_acc,base_ft,base_m,capture_date,country_code,country_code_qai,datum_horiz_dai,datum_theriz_dai,da AD 2.10 eTOD,,1,A,,,2022-04-27,HUN,A,NORLD GEODETIC SYSTEM 1984,A,MSL,495,150.8,,52,15.9,N,,,TREE,LHBP_AREAZB_5_1117_001,N,47,25,20.1300,E,19,15,30.6900,,N,47,25,20.1300,E,19,15,30.6900,1,Budapest,LHBP AD 2.10 eTOD,LHBP,,,H,A,,H,A,47.422258,19.258525,20 AD 2.10 eTOD, 1, A, , , 2022-04-27, HUNI, A, WORLD GEODETIC SYSTEM 1984, A, MSL, 495, 150.8, , 52, 15.9, III, , TREE, LHBP AREAZE S 1117 002, II, 47, 25, 19.4300, E, 19, 15, 32.0200, N, 47, 25, 19.4300, E, 19, 15, 32.0200, 1, Budapest, LHBP AD 2.10 eTOD, LHBP, , , H, A, , H, A, 47.422064, 19.258894, 20 AD 2.10 eTOD, 1,A,,,2022-04-27, HUNI,A, WORLD GEODETIC SYSTEM 1984,A,MSL,495,150.8,,52,15.9,N,,,TREE,LHBP_AREAZB_5_1117_003,N,47,25,20.8600,E,19,15,33.8200,N,47,25,20.8600,E,19,15,33.8200,1,Budapest,LHBP AD 2.10 eTOD,LHBP,,,H,A,,H,A,47.422461,19.259394,20 AD 2.10 eTOD,,1,A,,,2022-04-27,HUNI,A,NORLD GEODETIC SYSTEM 1984,A,MSL,495,150.8,,52,15.9,N,,,TREE,LHBP_AREAZB_S_1117_004,N,47,25,20.2300,E,19,15,35.1900,,N,47,25,20.2300,E,19,15,35.1900,1,Budapest,LHBP AD 2.10 eTOD,LHBP,,,H,A,,H,A,47.422286,19.259775,20 AD 2.10 eTOD,,1,A,,,2022-04-27,HUMIA,WORLD GEODETIC SYSTEM 1984,A,MSL,495,150.8,,52,15.9,N,,,TREE,LHBP_AREA2B_5_1117_005,N,47,25,21.2100,E,19,15,36.5000,,N,47,25,21.2100,E,19,15,36.5000,1,Budapest,LHBP AD 2.10 eTOD,LHBP,,,H,A,,H,A,47.422558,19.260139,20 AD 2.10 eTOD,,1,A,,,2022-04-27,HUNI,A,WORLD GEODETIC SYSTEM 1984,A,MSL,495,150.8,,52,15.9,N,,,TREE,LHBP AREA28__1117_006,N,47,25,22.1700,E,19,15,37.3700,,N,47,25,22.1700,E,19,15,37.3700,1,Budapest,LHBP AD 2.10 eTOD,LHBP,,,H,A,,H,A,47.422825,19.260381,20 AD 2.10 eTOD,,1,A,,,2022-04-27,HUNI,A,WORLD GEODETIC SYSTEM 1984,A,MSL,495,150.8,,52,15.9,NI,,TREE,LHBP_AREA2B_5_1117_007,NI,47,25,22.6200,E,19,15,37.8800,NI,47,25,22.6200,E,19,15,37.8800,1,Budapest,LHBP AD 2.10 eTOD,LHBP,,,H,A,,H,A,47.422950,19.260522,20 AD 2.10 eTOD,,1,A,,,2022-04-27,HUNIA,NORLD GEODETIC SYSTEM 1984,A,NSL,495,150.8,,52,15.9,II),,TREE,LHBP AREAZE 5 1117 008,II,47,25,23.2700,E,19,15,37.6600,,II,47,25,23.2700,E,19,15,37.6600,1,Budapest,LHBP AD 2.10 eTOD,LHBP,,,H,A,,HA,47.423131,19.260461,20 AD 2.10 eTOD,,1,4,,,2022-04-27,HUNI,A,WORLD GEODETIC SYSTEM 1984,A,MSL,495,150.8,,52,15.9,N,,,TREE,LHBP_AREAZE_S_1117_009,N,47,25,23.3700,E,19,15,36.8600,N,47,25,23.3700,E,19,15,36.8600,1,Budapest,LHBP AD 2.10 eTOD,LHBP,,,H,A,,H,A,47.423158,19.260239,20 AD 2.10 eTOD,,1,4,,,2022-04-27,HUN,A,WORLD GEODETIC SYSTEM 1984,A,MSL,495,150.8,,52,15.9,N,,,TREE,LHBP_AREA2B_S_1117_010,N,47,25,24.3300,E,19,15,34.9000,1,Budapest,LHBP_AD 2.10 eTOD,LHBP,,,H,A,,H,A,47.423425,19.259694,20 AD 2.10 eTCD,,1,A,,,2022-04-27,HUN,A,WORLD GEODETIC SYSTEM 1984,A,NSL,495,150.8,,52,15.9,N,,,TREE,LHBP_AREA2B_S_1117_011,N,47,25,22.7300,E,19,15,32.6700,,N,47,25,22.7300,E,19,15,32.6700,1,Budapest,LHBP AD 2.10 eTCD,LHBP,,,,H,A,,H,A,47.422981,19.259075,20 AD 2.10 eTOD,,1,A,,,2022-04-27,HUNIA,NORLD GEODETIC SYSTEM 1984,A,MSL,495,150.8,,52,15.9,N,,,TREE,LHBP_AREAZE S 1117_013,N,47,25,21.3500,E,19,15,31.7100,,N,47,25,21.3500,E,19,15,31.7100,1,Budapest,LHBP AD 2.10 eTOD,LHBP,,,H,A,,H,A,47.422597,19.258808,20 AD 2.10 eTCD,,1,A,,,2022-04-27,HUN,A,WORLD GEODETIC SYSTEM 1984,A,NSL,495,150.8,,52,15.9,N,,,TREE,LHBP AREAZB S 1117 014,N,47,25,20.4500,E,19,15,30.6200,N,47,25,20.4500,E,19,15,30.6200,1,Budapest,LHBP AD 2.10 eTCD,LHBP,,,H,A,,H,A,47.422347,19.258506,20 AD 2.10 eTOD,,1,A,,,2022-04-27,HUNI,A,WORLD GEODETIC SYSTEM 1984,A,MSL,498,151.9,,92,28.0,N,,,TREE,LHBP_AREAZB 5 1124 001,N,47,24,59.7200,E,19,16,59.3100,N,47,24,59.7200,E,19,16,59.3100,1,Budapest,LHBP AD 2.10 eTOD,LHBP,,,H.A.,NA.47.416589.19.283142.20 AD 2.10 eTCD,,1,4,,,2022-04-27,HUNI,A,NORLD GEODETIC SYSTEM 1984,A,MSL,498,151.9,,92,28.0,N,,,TREE,LHBP_AREA2B__112A_002,N,47,25,1.3700,E,19,17.1.1700,,N,47,25,1.3700,E,19,17,1.1700,1,Budapest,LHBP AD 2.10 eTCD,LHBP,,,H,A,,H,A,47.417047,19.283658,2022-0 AD 2.10 eTOD,,1,A,,,2022-04-27,HUNI,A,NORLD GEODETIC SYSTEM 1984,A,MSL,498,151.9,,92,28.0,NI,,,TREE,LHBP_AREAZB_S_1124_003,NI,47,25,2.7700,E,19,17,2.2400,N,47,25,2.7700,E,19,17,2.2400,1,Budapest,LHBP AD 2.10 eTOD,LHBP,,,H,A,,HA,47.417436,19.283956,2022-0 AD 2.10 eTOD,,1,A,,,2022-04-27,HUNI,A,WORLD GEODETIC SYSTEM 1984,A,MSL,498,151.9,,92,28.0,NI,,,TREE,LHBP_AREAZB_S_1124_004,NI,47,25,3.0900,E,19,17,1.2800,N,47,25,3.0900,E,19,17,1.2800,1,Budapest,LHBP AD 2.10 eTOD,LHBP,,,H,A,,H,A,47.417525,19.283689,2022-0 AD 2.10 eTOD,,1,4,,,2022-04-27,HUNI,A,WORLD GEODETIC SYSTEM 1984,4,MSL,498,151.9,,92,28.0,N,,,7REE,LHBP_AREA2B_S_1124_005,N,47,25,1.6500,E,19,17,0.2200,,N,47,25,1.6500,E,19,17,0.2200,1,Budapest,LHBP AD 2.10 eTOD,LHBP,,,H,A,,H,A,47.417125,19.283394,2022-0 AD 2.10 eTOD, 1,A,,,2022-04-27, HUNI,A, WORLD GEODETIC SYSTEM 1984,A,MSL,498,151.9,,92,28.0,N,,,TREE,LHBP AREAZE S 1124 006,N,47,25,0.0800,E,19,16,58.3900,1,147,25,0.0800,E,19,16,58.3900,1,Budapest,LHBP AD 2.10 eTOD,LHBP,,,H,A,,H,A,47.416689,19.282886,2022 AD 2.10 eTCD,,1,A,,,2022-04-27,HUNI,A,WORLD GEODETIC SYSTEM 1984,A,MSL,461,140.4,,54,16.5,N,,,TREE,LHBP_AREAZB_S_1125_001,N,47,25,2.0600,E,19,16,57.7700,,N,47,25,2.0600,E,19,16,57.7700,1,Budapest,LHBP AD 2.10 eTCD,LHBP,,,H,A,,H,A,47.417239,19.282714,2022 AD 2.10 eTCD,,1,4,,,2022-04-27,HUN,A,WORLD GEODETIC SYSTEM 1984,A,MSL,461,140.4,,54,16.5,N,,,TREE,LHBP_AREA2B_S_1125_002,N,47,25,1.7800,E,19,16,58.4300,,N,47,25,1.7800,E,19,16,58.4300,1,Budapest,LHBP AD 2.10 eTCD,LHBP,,,H,A,,H,A,47.417161,19.282897,2022 AD 2.10 eTCD, 1, A, , , , 2022-04-27, HUN, A, WORLD GEODETIC SYSTEM 1984, A, MSL, 461, 140-4, , 54, 16-5, N, , , , TREE, LHBP_AREA2B_5_1125_003, N, 47, 25, 1.0600, E, 19, 16, 57.7100, N, 47, 25, 1.0600, E, 19, 16, 57.7100, I, Budapest, LHBP AD 2.10 eTCD, LHBP, , , H, A, , H, A, 47.416961, 19.282697, 2022 AD 2.10 @TOD,,1,A,,,2022-04-27,HUNIA,WORLD GEODETIC SYSTEM 1984,A,MSL,461,140.4,,54,16.5,N,,,TREE,LHBP_AREA2B_S_1125_094,N,47,25,0.6600,E,19,16,58.5600,N,47,25,0.6600,E,19,16,58.5600,1,Budapest,LHBP AD 2.10 @TOD,LHBP,,,H,A,,H,A,47.416850,19.282933,2022 AD 2.10 eTOD, 1,A,,,2022-04-27, HUNLA, WORLD GEODETIC SYSTEM 1984,A, MSL,461,140.4,,54,16.5,N,,, TREE, LHBP AREA28 5 1125 005, N,47,25,2.1100,E,19,16,59.7500,N,47,25,2.1100,E,19,16,59.7500,1,Budapest, LHBP AD 2.10 eTOD, LHBP,, H,A,,H,A,47.417253,19.283264,2022 AD 2.10 eTOD,,1,A,,,2022-04-27,HUNIA,NORLD GEODETIC SYSTEM 1984,A,MSL,461,140.4,,54,16.5,N,,,TREE,LHBP_AREA28 5 1125_006,N,47,25,2.4000,E,19,16,58.9300,1,840,202.10 eTOD,LHBP,,,H,A,,H,A,47.417333,19.283036,2022 AD 2.10 @TOD,,1,A,,,2022-04-27,HUNI,A,WORLD GEODETIC SYSTEM 1984,A,MSL,461,140.4,,54,16.5,NI,,TREE,LHBP_AREA2B_S_1125_007,NI,47,25,2.3700,E,19,16,58.0800,N,47,25,2.3700,E,19,16,58.0800,1,Budapest,LHBP AD 2.10 @TOD,LHBP,,,H,A,,H,A,47.417325,19.282800,2022 AD 2.10 eTCD,,1,A,,,2022-04-27,HUN,A,NORLD GEODETIC SYSTEM 1984,A,NSL,507,154.6,,100,30.6,N,,,TREE,LHBP_AREAZB_5_1126_001,N,47,25,1.8100,E,19,16,54.3800,,N,47,25,1.8100,E,19,16,54.3800,1,Budapest,LHBP AD 2.10 eTCD,LHBP,,,H,A,,H,A,47.417169,19.281772,202 AD 2.10 eTOD, 1, A, ,, , 2022-04-27, HUNI, A, NORLD GEODETIC SYSTEM 1984, A, MSL, 507, 154.6, , 100, 30.6, NI, ,, TREE, LHBP_AREA2B_S_1126_002, NI, 47, 25, 0.7200, E, 19, 16, 56.2400, 1, Budapest, LHBP AD 2.10 eTOD, LHBP, ,, H, A, 47.416867, 19.282289, 202 AD 2.10 eTOD,,1,A,,,2022-04-27,HUNI,A,WORLD GEODETIC SYSTEM 1984,A,MSL,507,154.6,,100,30.6,N,,,,TREE,LHBP_AREAZB_5_1126_003,N,47,24,59.9600,E,19,16,57.8300,N,47,24,59.9600,E,19,16,57.8300,1,Budapest,LHBP AD 2.10 eTOD,LHBP,,,H,A,,H,A,47.416656,19.282731,2 AD 2.10 eTOD,,1,A,,,2022-04-27,HUNI,A,WORLD GEODETIC SYSTEM 1984,A,MSL,507,154.6,,100,30.6,N,,,TREE,LHBP_AREAZB_5_1126_004,N,47,25,0.6600,E,19,16,58.5600,N,47,25,0.6600,E,19,16,58.5600,1,Budapest,LHBP AD 2.10 eTOD,LHBP,,,H,A,,H,A,47.416850,19.282933,202 AD 2.10 eTOD,,1,A,,,2022-04-27,HUNLA,NORLD GEODETIC SYSTEM 1984,A,MSL,507,154.6,,100,30.6,N,,,TREE,LHBP_AREAZB_5_1126_005,N,A7,25,1.0600,E,19,16,57.7100,N,47,25,1.0600,E,19,16,57.7100,1,Budapest,LHBP AD 2.10 eTOD,LHBP,,,H,A,,H,A,47.416961,19.282697,202 AD 2.10 eTOD, 1,6,, 2022-04-27, HUM, A, WORLD GEODETIC SYSTEM 1984,A,MSL,507,154.6,,100,30.6,N,, TREE,LHBP_AREA2B_S_1126_006,N,47,25,1.7800,E,19,16,58.4300,N,47,25,1.7800,E,19,16,58.4300,1, Budapest,LHBP AD 2.10 eTOD,LHBP,,,H,A,47.417161,19.282897,202 AD 2.10 eTOD,,1,4,,,2022-04-27,HUN,A,WORLD GEODETIC SYSTEM 1984,A,MSL,507,154.6,,100,30.6,N,,,TREE,LHBP_AREAZB_S_1126_007,N,47,25,3.2700,E,19,16,54.9800,,N,47,25,3.2700,E,19,16,54.9800,,N,47,25,3.2700,E,19,16,54.9800,N,47,25,3.2700,E,19,16,24.9800,N,47,25,3.2700,E,19,16,24.9800,N,47,25,3.2700,E,19,16,24.9800,N,47,25,3.2700,E,19,16,24.9800,N,47,25,3.2700,E,19,16,24.9800,N,47,25,3.2700,E,19,16,24.9800,N,47,25,3.2700,E,19,16,24.9800,N,47,25,3.2700,E,19,16,24.9800,N,47,25,3.2700,E,19,16,24.9800,N,47,25,3.2700,E,19,16,24.9800,N,47,25,3.2700,E,19,16,24.9800,N,47,25,3.2700,E,19,16,24.9800,N,47,25,3.2700,E,19,16,24.9800,N,47,25,3.2700,E,19,16,24.9800,N,47,25,3.2700,E,19,16,24.9800,N,47,25,3.2700,E,19,16,24.9800,N,47,25,3.2700,E,19,16,24.9800,N,47,25,3.2700,E,19,16,24.9800,N,47,25,3.2700,E,19,16,24.9800,N,47,25,24.9800,N,47,25,24.9800,N,47,25,24.9800,N,47,25,24.9800,N,47,25,24.9800,N,47,25,24.98 AD 2.10 eTOD,,1,A,,,2022-04-27,HUNLA,NORLD GEODETIC SYSTEM 1984,A,MSL,507,154.6,,100,30.6,N,,,TREE,LHBP_AREAZB_5_1126_008,N,47,25,2.6100,E,19,16,54.2600,,N,47,25,2.6100,E,19,16,54.2600,1,Budapest,LHBP AD 2.10 eTOD,LHBP,,,H,A,,H,A,47.417392,19.281739,202 AD 2.10 eTCD, 1, A, , , , 2022-04-27, HUN, A, WORLD GEODETIC SYSTEM 1984, A, MSL, 507, 154.6, , 100, 30.6, N, , , , TREE, LHBP_AREAZB_S_1126_009, N, 47, 25, 2.3900, E, 19, 16, 54.6800, N, 47, 25, 2.3900, E, 19, 16, 54.6800, 1, Budapest, LHBP AD 2.10 eTCD, LHBP, , , H, A, , 47.417331, 19.281856, 202 AD 2.10 eTOD,,1,A,,,2022-04-27,HUNI,A,WORLD GEODETIC SYSTEM 1984,A,MSL,467,142.2,,57,17.3,N,,,TREE,LHBP_AREA2B_5_1127_01,N,47,25,3.0400,E,19,16,52.1800,N,47,25,3.0400,E,19,16,52.1800,1,Budapest,LHBP AD 2.10 eTOD,LHBP,,,H,A,,H,A,47.417511,19.281161,2022 AD 2.10 eTOD,,1,4,,,2022-04-27,HUNI,A,WORLD GEODETIC SYSTEM 1984,A,MSL,467,142.2,,57,17.3,N,,,TREE,LHBP_AREA2B_5_1127_002,N,47,25,3.4900,E,19,16,51.3100,N,47,25,3.4900,E,19,16,51.3100,1,Budapest,LHBP AD 2.10 eTOD,LHBP,,,H,A,,H,A,47.417636,19.280919,2022 AD 2.10 eTOD,,1,A,,,2022-04-27,HUNI,A,WORLD GEODETIC SYSTEM 1984,A,MSL,467,142.2,,57,17.3,N),,TREE,LHBP_AREA2B_S_1127_003,N,47,25,3.1100,E,19,16,50.8800,N,47,25,3.1100,E,19,16,50.8800,1,Budapest,LHBP AD 2.10 eTOD,LHBP,,,H,A,,H,A,47.417531,19.280800,2022 AD 2.10 eTOD,,1,A,,,2022-04-27,HUNI,A,WORLD GEODETIC SYSTEM 1984,A,MSL,467,142.2,,57,17.3,N,,,TREE,LHBP_AREA2B_S_1127_004,N,47,25,2.6600,E,19,16,51.7500,,N,47,25,2.6600,E,19,16,51.7500,1,Budapest,LHBP AD 2.10 eTOD,LHBP,,,H,A,,H,A,47.417406,19.281042,2022 AD 2.10 eTCD,,1,A,,,2022-04-27,HUNI,A,NORLD GEODETIC SYSTEM 1984,A,NSL,469,142.8,,59,18.0,N,,,TREE,LHBP_AREA2B_5_1128_001,N,47,24,59.0700,E,19,16,56.3600,,N,47,24,59.0700,E,19,16,56.3600,1,Budapest,LHBP AD 2.10 eTCD,LHBP,,,H,A,,H,A,47.416408,19.282322,20 AD 2.10 eTOD,,1,A,,,2022-04-27,HUNI,A,WORLD GEODETIC SYSTEM 1984,A,MSL,469,142.8,,59,18.0,NI,,TREE,LHBP_AREA2B_S_1128_002,NI,47,24,59.4000,E,19,16,55.7900,,NL47,24,59.4000,E,19,16,55.7900,1,Budapest,LHBP AD 2.10 eTOD,LHBP,,,H,A,,H,A,47.416500,19.282164,20 AD 2.10 eTCD, 1, A, , , 2022-04-27, HUN, A, WORLD GEODETIC SYSTEM 1984, A, MSL, 469, 142.8, , 59, 18.0, N, , , , TREE, LHBP AREA28 S 1128 003, N, 47, 24, 59.0400, E, 19, 16, 55.3300, N, 47, 24, 59.0400, E, 19, 16, 55.3300, 1, Budapest, LHBP AD 2.10 eTCD, LHBP, , , H, A, , H, A, 47.416400, 19.282036, 20 AD 2.10 eTCD,,1,A,,,2022-04-27,HUNI,A,NORLD GEODETIC SYSTEM 1984,A,NSL,469,142.8,,59,18.0,N,,,TREE,LHBP_AREA2B_5_1128_004,N,47,24,58.7100,E,19,16,55.9000,,N,47,24,58.7100,E,19,16,55.9000,,N,47,24,58.7100,E,19,16,55.9000 AD 2.10 eTOD,,1,A,,,2022-04-27,HUNI,A,WORLD GEODETIC SYSTEM 1984,A,MSL,501,152.6,,93,28.4,NI,,,TREE,LHBP AREAZE S 1129 001,NI,47,24,51.2100,E,19,16,49.8500,,N.47,24,51.2100,E,19,16,49.8500,1,Budapest,LHBP AD 2.10 eTOD,LHBP,,,H,A,,H,A,47.414225,19.280514,20 AD 2.10 eTOD,,1,A,,,2022-04-27,HUNI,A,WORLD GEODETIC SYSTEM 1984,A,MSL,501,152.6,,93,28.4,N,,,TREE,LHBP_AREA2B_S_1129_002,N,47,24,54.3900,E,19,16,41.2200,,N,47,24,54.3900,E,19,16,41.2200,1,Budapest,LHBP AD 2.10 eTOD,LHBP,,,H,A,,H,A,47.415108,19.278117,20 AD 2.10 eTOD,,1,A,,,2022-04-27,HUNI,A,WORLD GEODETIC SYSTEM 1984,A,MSL,501,152.6,,93,28.4,N,,,TREE,LHBP AREA28 5 1129 003,N,47,24,55.6800,E,19,16,37.5100,,N,47,24,55.6800,E,19,16,37.5100,,N,47,24,55.6800,E,19,16,37.5100, AD 2.10 eTOD,,1,A,,,2022-04-27,HUNI,A,NORLD GEODETIC SYSTEM 1984,A,MSL,501,152.6,,93,28.4,N,,,TREE,LHBP_AREA2E_S_1129_004,N,47,24,58.6100,E,19,16,29.1100,,N,47,24,58.6100,E,19,16,29.1100,1,Budapest,LHBP AD 2.10 eTOD,LHBP,,,H,A,H,A,47.416281,19.274753,20 AD 2.10 eTCD,,1,A,,2022-04-27,HUNI,A,WORLD GEODETIC SYSTEM 1984,A,MSL,501,152.6,,93,28.4,NI,,TREE,LHBP_AREA28 5 1129 005,N,47,24,58.2100,E,19,16,28.8000,1,Budapest,LHBP AD 2.10 eTCD,LHBP,,..,H,A,,H,A,A7.416169,19.274667,20 AD 2.10 eTCD,,1,A,,,2022-04-27,HUN,A,NORLD GEODETIC SYSTEM 1984,A,MSL,501,152.6,,93,28.4,N,,,TREE,LHBP_AREA2B_5_1129_006,N,47,24,55.2100,E,19,16,36.3600,,N,47,24,55.2100,E,19,16,36.3600,N,847,24,55.2100,E,19,16,210,E,19,16,210,E,19,16,210,E,19,16,210,E,19,16,210,E,19,16,210,E,19,16,210,E,19,16,210,E,19,16,210,E,19,16,210,E,19,16,210,E,19,16,210,E,19,16,210,E,19,16,210,E,19,16,210,E,19,16,210,E,19,16,210,E,19,16,210,E,19,16,21 AD 2.10 eTCD,,1,A,,,2022-04-27,HUNI,A,NORLD GEODETIC SYSTEM 1984,A,MSL,501,152.6,,93,28.4,NI,,,TREE,LHBP AREAZE 5_1129_007,N,47,24,50.3200,E,19,16,49.1300,,N,47,24,50.3200,E,19,16,49.1300,1,Budapest,LHBP AD 2.10 eTCD,LHBP,,,H,A,,H,A,47.413978,19.280314,20 AD 2.10 eTCD,,1,A,,,2022-04-27,HUN,A,WORLD GEODETIC SYSTEM 1984,A,MSL,511,155.8,,93,28.4,N,,,TREE,LHBP_AREA2B_S_1130_001,N,47,24,59.3900,E,19,16,27.5900,N,47,24,59.3900,E,19,16,27.5900,1,Budapest,LHBP AD 2.10 eTCD,LHBP,,,H,A,,H,A,47.416497,19.274331,20 AD 2.10 eTOD,,1,A,,,2022-04-27,HUNI,A,NORLD GEODETIC SYSTEM 1984,A,MSL,511,155.8,,93,28.4,N,,,TREE,LHBP_AREA2B_S_1130_002,N,47,25,0.5600,E,19,16,24.2700,,N,47,25,0.5600,E,19,16,24.2700,1,Budapest,LHBP AD 2.10 eTOD,LHBP,,,H,A,,H,A,47.416822,19.273408,2022 AD 2.10 eTCD,,1,A,,,2022-04-27,HUN,A,WORLD GEODETIC SYSTEM 1984,A,MSL,511,155.8,,93,28.4,N,,,TREE,LHBP AREA2B S 1130 003,N,47,24,59.8400,E,19,16,23.7200,,N,47,24,59.8400,E,19,16,23.7200,1,Budapest,LHBP AD 2.10 eTCD,LHBP,,,H,A,,H,A,47.416622,19.273256,20 AD 2.10 eTCD,,1,A,,,2022-04-27,HUN,A,WORLD GEODETIC SYSTEM 1984,A,MSL,511,155.8,,93,28.4,N,,,TREE,LHBP_AREA2B_S_1130_004,N,47,24,58.6800,E,19,16,27.0400,,N,47,24,58.6800,E,19,16,27.0400,1,Budapest,LHBP AD 2.10 eTCD,LHBP,,,H,A,,H,A,47.416300,19.274178,20 AD 2.10 eTOD,,1,8,,,2022-04-27,HUNI,A,WORLD GEODETIC SYSTEM 1984,A,MSL,492,150.1,,82,25.0,NI,,TREE,LHBP_AREAZB_S_1131_001,N,47,24,50.9800,E,19,16,42.4800,,N,47,24,50.9800,E,19,16,42.4800,,N,47,24,50.9800,E,19,16,42.4800,N,47,24,42.4800,N,47,24,42.4800,N,47,24,42.4800,N,47,24,42.4800,N,47,24,42.4800,N,47,24,42.4800,N,47,24,42.4800,N,47,24,42.4800,N,47,24,42.4800,N,47,24,42.4800,N,47,24,42.4800,N,47,24,42.4800,N,47,24,42.4800,N,47,24,42.4800,N,47,24,42.4800,N,47,24,42.4800,N,47,24,42.4800,N,47,24,42.4800,N,47,24,44.4800,N,47,44,44.4800,N,47,44,44.4800,N,47,44,44.4800,N,47,44,44.4800,N,47,44,44.4800,N,47,44,44.4800,N,47,44,44.4800,N,47,44,44.4800,N,47,44,44.4800,N,47,44,44.4800,N,47,44,44.4800,N,

LHBP_AD2_10_2022-05-19_Polys_Part1 - Notepad





Obstacle Datasets – We Do Quality/Plausibility Checks.

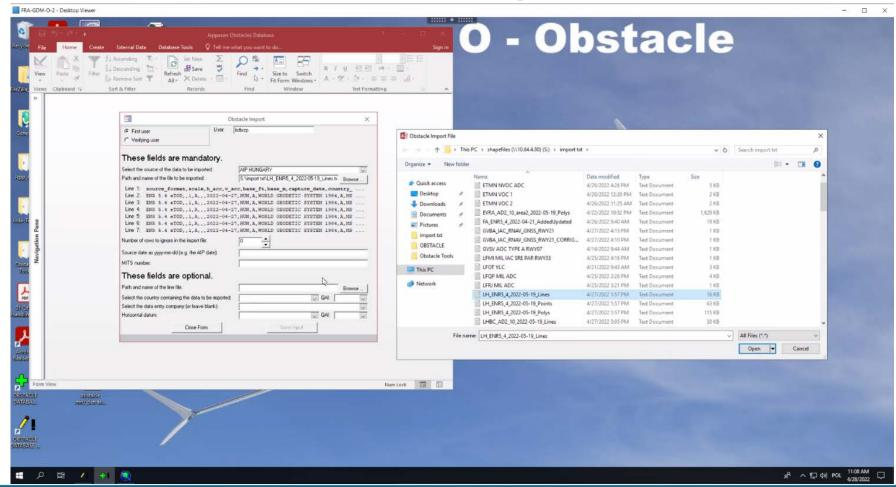








Obstacle Datasets – We Ingest/Load the Data in our Database.

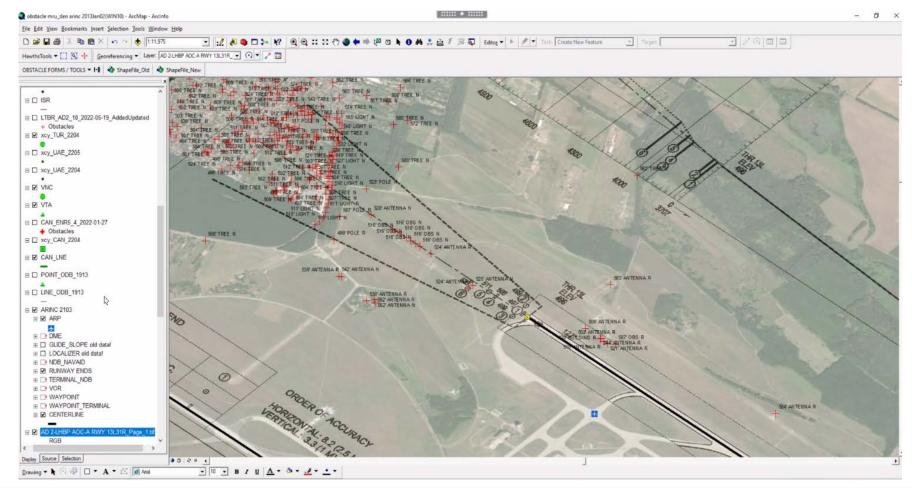








Obstacle Datasets – We Fuse eData with other Data.









Obstacle Datasets – We Extract different formats.

- Used for:
 - Performance calculation;
 - Calculation of engine-out procedures;
 - TAWS (Terrain Avoidance and Warning Systems);
 - Procedure design;
 - Charting;
 - others







AIP Datasets received

- From one country in Europe.
- One country in Asia has announced its readiness.
- A few European countries will be ready soon and offer test data.








Processing of Latvia-AIP Data Set

Name Lateral limits Vertical limits	Unit provid- ing service	Call sign Languages Area and con-	Frequency/ Purpose	Remarks	
Class of airspace		ditions of use			
		Hours of service			
1	2	3	4	5	
RIGA FIR	Riga ACC	RIGA CONTROL			
582448N 0203834E - 580700N 0212900E - 575342N 0213648E - 575124N 0213848E -		English			
574712N 0214300E - 574547N 0215034E -		H24			
574458N 0215458E - 574645N 0220836E -					
574930N 0221644E - 575539N 0223501E -					
575627N 0224227E - 574650N 0225428E- 574208N 0225957E - 573511N 0231051E -					
573538N 0232422E - 574011N 0233456E -					
574658N 0233855E - 575357N 0233604E -					
575357N 0241234E - 575502N 0241540E -					
575228N 0242123E -					
Along the common Latvian/Estonian State					
boundary to 575112N 0255552E - Along the					
common Latvian/Estonian State boundary to					
573103N 0272105E -					
Along the common Latvian/Russian exist-					
ing administrative boundary to 564506N					
0275406E - Along the common Latvian/Rus-					
sian existing administrative boundary to					
562843N 0280833E - Along the common					
Latvian/Russian existing administrative boundary to 561024N 0280848E -					
50011dary 15 30102414 0250546E -					
Along the common Latvian/Belarus exist-					
ing administrative boundary to 554050N					
0263750E -					
Along the common Latvian/Lithuanian State					
boundary to 555908N 0255651E - Along the					
common Latvian/Lithuanian State bound-					
ary to 562208N 0243749E - Along the com-					
mon Latvian/Lithuanian State boundary to 562217N 0234520E - Along the com-					
mon Latvian/Lithuanian State boundary					
o 562216N 0231222E - Along the com-					
mon Latvian/Lithuanian State boundary to					
560426N 0210537E - 560409N 0210352E -					
560402N 0204452E - 560400N 0204000E - 560846N 0200456E - 561752N 0185354E -					
562043N 0183023E - 565217N 0193400E -					
570000N 0195000E - 571800N 0200000E -					
581816N 0203443E - 582448N 0203834E					
UNL/GND					
Class of airspace:					
C - FL 660 / FL 095					
G - FL 095 / GND and UNL / FL 660		1			

VS

Name Lateral limits Vertical limits Class of airspace	Unit provid- ing service	Call sign Languages Area and conditions of use Hours of service	Frequency/ Purpose	Remarks
1	2	3	4	5
FLIGHT INFORMATION REGION				
RIGA FIR	RIGA ACC	RIGA CONTROL		
Lateral limits are available in the		English		
AIP Data set, feature ID: e58add- lfb-f5d4-40a6-9e45-00dd15148bc1		H24		
UNL/GND				
Class of airspace:				
C - FL 660 / FL 095				
G - FL 095 / GND and UNL / FL 660				






AIXM file



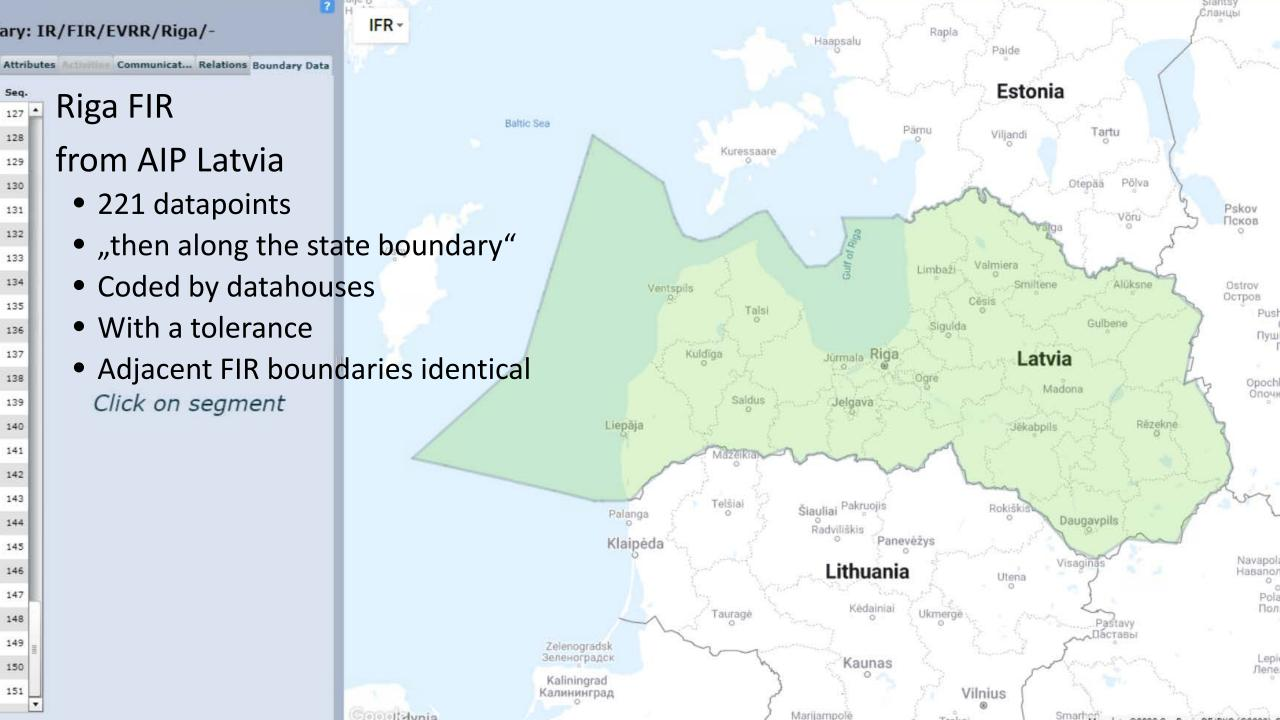


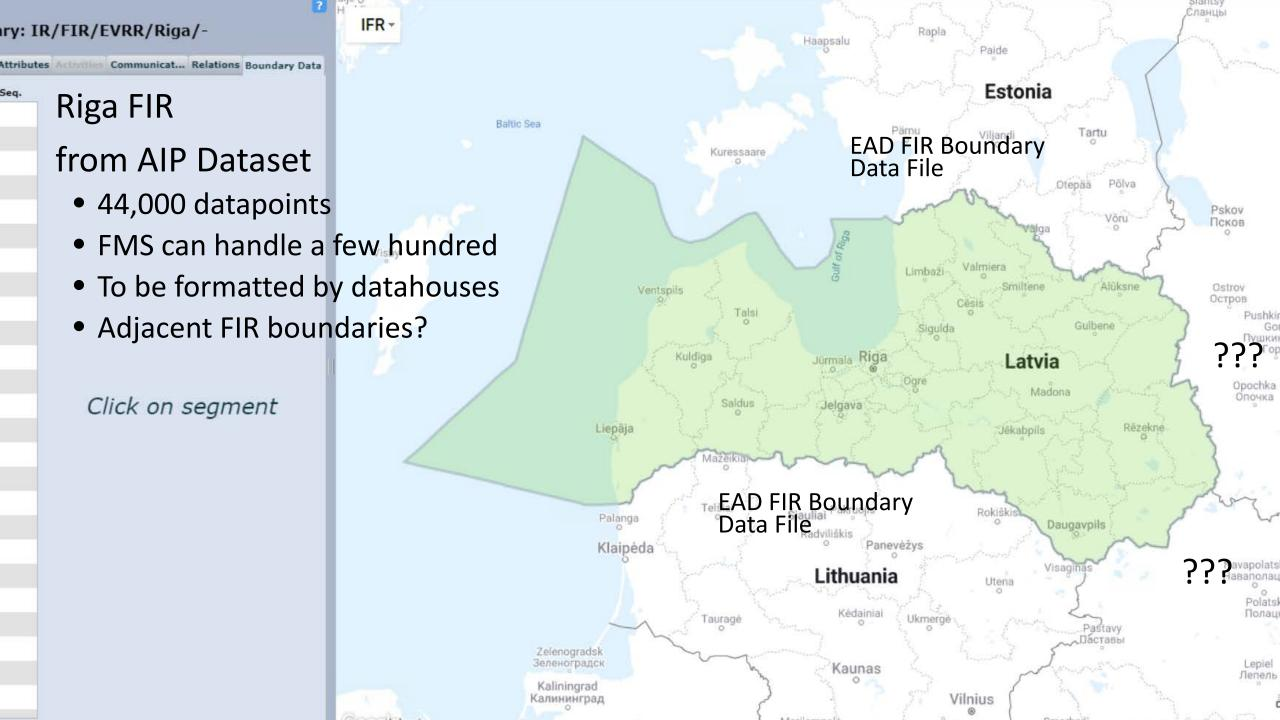


Processing of Latvia-AIP Data Set













Challenges Seen with Obstacle Datasets

- Loss of Data (needs to be avoided in the Aeronautical Data Chain)
 - Availibility of datasets was announced but they were not available.
 - AIRAC timelines were not followed. No time to incorporate changes.
- Data Quality and Verification
 - Quality of the content remains of utmost importance.
 - Discrepancies need to get clarified.
 - Users' trust needs to be built.
- Change Management and Certification
 - Changes to systems and processes have a certification impact.







Challenges Seen with Obstacle Datasets

- Interoperability
 - Digital data not always interoperable.
 - Transition phase. Data houses need to process it all, from paper to digital.
- Ownership and Liabilty
 - Ownership/data liability needs to be clear.
 - Digital data sets are to be considered "for operational use".
 - Disclaimers like "for information purposes only" shall be avoided.
 - Restrictive copyright notes shall be avoided.
 - Data inconsistency between paper/PDF and dataset publication shall be avoided.







Challenges Seen with Obstacle Datasets

- No Filtering Data Overflow/Confusion.
 - No filtering. (Obstacles on the Clearway (CWY)).
 - Data overflow. (10 million rooftops in a big city).
- Different file formats.







Challenges Seen with AIP Datasets

- Complexity, different dialects.
- Discrepancies between paper AIP and AIP dataset.
- A lot of testing is required.
- Intense communication between AIS and Data Houses is required.







ICAO Doc 10066 – PANS-AIM

5.2 AERONAUTICAL INFORMATION IN A STANDARDIZED PRESENTATION

- 5.2.1.1.3 As of 4 November 2021, when the AIP Data Set (as specified in 5.3.3.1) is provided, the following sections of the AIP may be omitted and a reference to the data set availability shall be provided:
- a) GEN 2.5 List of radio navigation aids;
- b) ENR 2.1 FIR, UIR, TMA and CTA;
- c) ENR 3.1 Conventional navigation routes;
- d) ENR 3.2 Area navigation routes;

..

- 5.2.1.1.4 When the Obstacle Data Set (as specified in 5.3.3.2.2) is provided, the following sections of the AIP may be omitted and a reference to the data set availability shall be provided:
- a) ENR 5.4 Air navigation obstacles;
- b) ****AD 2.10 Aerodrome obstacles; and
- c) ****AD 3.10 Heliport obstacles.







EUROCONTROL Data set provision checklist

- Requested by the European data houses.
- Will be published as part of the "EUROCONTROL Guidelines for harmonised AIP publication and data set provision".
- Consists of two steps:
 - Step 1 checkpoints to be considered before releasing a new digital AIS data set as AIS Product.
 - Step 2 checkpoints before removing the AIP tables.
- Suggests:
 - Timely communication.
 - Awareness.
 - Testing.
 - Communication.
 - Working together.







Questions to the Meeting

- What are the plans for the publication of AIP datasets in the region?
- Digital data exchange between AIS, ATC and other stakeholders?
- Digital data exchange between adjacent countries?









THANK YOU



