

International Civil Aviation Organization

MIDANPIRG Air Traffic Management Sub-Group

Seventh Meeting (ATM SG/7) (Virtual, 15 – 18 November 2021)

Agenda Item 3: Planning and Implementation issues related to ATM/SAR

MID DOC 003 - MID REGION ATM CONTINGENCY PLAN

(Presented by the Secretariat)

SUMMARY

This working paper addresses the current version of the MID Doc 003: MID Region ATM Contingency Plan (Apr 2016).

Action by the meeting is at paragraph 3.

REFERENCE(S)

- Annex 11, Fifteenth edition, 2018
- ICAO Doc. 4444, PANS-ATM, Sixteenth Edition, 2016
- MID Doc 003: MID Region ATM Contingency Plan (Apr 2016)

1. Introduction

- 1.1 Guidelines for contingency measures for application in the event of disruptions of air traffic services and related supporting services were first approved by the Council on 27 June 1984 in response to Assembly Resolution A23-12, following a study by the Air Navigation Commission and consultation with States and international organizations concerned, as required by the Resolution. The guidelines were subsequently amended and amplified in light of experience gained with the application of contingency measures in various parts of the world and in differing circumstances.
- 1.2 The purpose of the guidelines is to assist in providing for the safe and orderly flow of international air traffic in the event of disruptions of air traffic services and related supporting services and in preserving the availability of major world air routes within the air transportation system in such circumstances.
- 1.3 The MID Regional Air Traffic Management Contingency Plan is primarily for the information to operators for planning and conducting operations in MID Region. The intent is to provide a description of the arrangements in place to deal with a range of contingency situations. This Contingency Plan has been developed with the approval of the Middle East Air Navigation Planning and Implementation Regional Group (MIDANPIRG).
- 1.4 The current document was initiated by ATM SG/1 meeting, including a list of Focal Points and status of Contingency agreements. Further amendments to the document was developed to include the process of CCT and notification procedure.

- 1.5 The plan was developed to ensure, to the extent possible, the continued safety of air navigation in the event of disruption or possible disruption of air traffic series and related supporting services in the MID Region, in accordance with the provisions of ICAO Annex 11. The plan might also be activated in cases when airspace users decided to circumnavigate certain airspace(s), due conflict zones, weather, etc., which might increase significantly the traffic volume in other airspaces.
- 1.6 Currently, the MID ATM Contingency plan consists of the following chapters:

Chapter 1: MID States' Contingency Plan

Chapter 2: Common Procedures
Chapter 3: Air Traffic Management

Chapter 4: Airspace and alternative routings

Chapter 5: MID Region ATM volcanic ash contingency plan

- 1.7 The document, which is available in the ICAO MID website, also contains the MID Region ATM Contingency Focal points list as at **Appendix A** and the Status of Contingency Agreements in the MID Region as at **Appendix B**.
- 1.8 The meeting may wish to recall the MIDANPIRG/17 Conclusion 17/20:

MIDANPIRG CONCLUSION 17/20: ENHANCED FRAMEWORK FOR THE MID CCT

That.

- a) States intending to restrict traffic or close all or part of their airspace be urged to consider adequate time before affecting the required change to minimize traffic disruption;
- b) States, under the framework of the CCT, in coordination with airspace users, agree on interim guidance with a progressive set of flow measures to address the current Air Traffic Flow disruption caused by the closure of Pakistan airspace; and
- c) the ATM SG/5:
 - i. develop guidelines on how extended disruptions in the network are to be managed in a balanced manner; and
 - ii. enhance the notification and coordination process of contingency operations in the frame of the MID CCT, particularly for:
 - consistency of interrelated contingency information promulgated by more than one State; and
 - agreement on recovery plan for each contingency situation.
- 1.9 The regional contingency plan should not be considered as substitutional framework for National ATM Contingency plan, and it does not supersede States publications (AIP, NOTAMs, Safety Advisory bulletins...).

2. DISCUSSION

- 2.1 The contingency arrangement in the MID Region is an essential procedure that have been frequently used and implemented during the last period. Due natural or manmade events of disruption, or potential disruption, of air traffic services and related supporting services in airspace(s) within the MID Region States, for which they are responsible for the provision of such services, or within adjacent regions that likely to significantly affect the services within MID Region.
- 2.2 In coordination part, States which anticipate or experience disruption of air traffic services and/or related supporting services should advise, as early as practicable, the ICAO Regional Office accredited to them, and other States whose services might be affected. Such advice should include information on associated contingency measures or a request for assistance in formulating contingency plans.
- 2.3 Furthermore, with States whose services will be significantly affected, for example by re-routing of traffic, and with international organizations concerned who provide invaluable operational insight and experience.
- 2.4 The current contingency plan was found still valid and serves the current needs. However, assignment of responsibilities, and sharing/exchanging of information in timely manner requires further improvements.
- 2.5 In reference to MIDANPIRG/17 Conclusion 17/20, the meeting may wish to note that due to COVID-19 the work in this regard was not progressing effectively.
- 2.6 The meeting may also wish to agree that the MID Region ATM Contingency Plan should include provisions related to the management of public health pandemics; and encouraged States to adopt a unified contingency response and joint policy to strengthen future collaboration considering the lessons learnt from COVID-19.
- 2.7 Based on all the above, the meeting is invited to review and agree to the following Draft Decision:

DRAFT DECISION 7/X: MID ATM CONTINGENCY PLANNING AD-HOC ACTION GROUP

That,

- a) the MID ATM Contingency Planning Ad-hoc Action Group be established to carry out a comprehensive review of the MID Region ATM Contingency Plan (MID Doc 003), taking into considerations the lessons learnt from recent events; and
- b) the MID ATM Contingency Planning Ad-hoc Action Group:
 - i. be composed of:
 - the Chairpersons of the ATM SG;
 - representatives from States and IATA (TBD); and
 - ICAO MID Office (Secretariat)
 - ii. present the revised version of the MID Region ATM Contingency Plan (MID Doc 003) to the ATM SG/8 for review and fine-tuning, before presentation to the MIDANPIRG/20 meeting for endorsement.

3. ACTION BY THE MEETING

- 3.1 The meeting is invited to:
 - a) urge MID States to review, and if necessary, update:
 - i. the list of Focal Points in the MID Region Contingency Plan Table 1, at **Appendix A**;
 - ii. the Status of Contingency Agreements in the MID Region, at **Appendix B**;
 - b) agree on the Draft Decision in para 2.8.; and
 - c) urge States to review and update their National Contingency Plans, and submit the updated plans to the ICAO MID Office, for posting under the ICAO MID Secure portal.

.....



MID Doc 003

INTERNATIONAL CIVIL AVIATION ORGANIZATION

MIDDLE EAST AIR NAVIGATION PLANNING AND IMPLEMENTATION REGIONAL GROUP (MIDANPIRG)

MID REGION ATM CONTINGENCY PLAN

EDITION APRIL, 2016

The designations employed and the presentation of material in this publication do not imply the expression of any opinion whatsoever on the part of ICAO concerning the legal status of any country, territory, city or area or of its authorities, or concerning the delimitation of its frontier or boundaries.

${\bf MID\ REGION\ AIR\ TRAFFIC\ MANAGEMENT\ CONTINGENCY\ PLAN}$

TABLE OF CONTENTS

EXCLUSION OF LIA	BILITY
FOREWORD	
RECORD OF AMENI	DMENTS
INTRODUCTIOM	:
CHAPTER 1:	MID STATES' CONTINGENCY PLAN
CHAPTER 2	COMMON PROCEDURES
CHAPTER 3	AIR TRAFFIC MANAGEMENT
CHAPTER 4:	AIRSPACE AND ALTERNATIVE ROUTINGS
CHAPTER 5:	MID REGION ATM VOLCANIC ASH CONTINGENCY PLAN

FOREWORD

This Document is for guidance only. Regulatory material relating to the MID Regional aircraft operations is contained in relevant ICAO Annexes, PANS/ATM (Doc.4444), Regional Supplementary Procedures (Doc.7030), States AIPs and current NOTAMs, which should be read in conjunction with the material contained in this Document.

Guidelines for contingency measures for application in the event of disruptions of air traffic services and related supporting services were first approved by the Council on 27 June 1984 in response to Assembly Resolution A23-12, following a study by the Air Navigation Commission and consultation with States and international organizations concerned, as required by the Resolution. The guidelines were subsequently amended and amplified in the light of experience gained with the application of contingency measures in various parts of the world and in differing circumstances.

The purpose of the guidelines is to assist in providing for the safe and orderly flow of international air traffic in the event of disruptions of air traffic services and related supporting services and in preserving the availability of major world air routes within the air transportation system in such circumstances.

The MID Regional Air Traffic Management Contingency Plan is primarily for the information to operators and pilots planning and conducting operations in MID Region. The intent is to provide a description of the arrangements in place to deal with a range of contingency situations.

This Contingency Plan has been developed with the approval of the Middle East Air Navigation Planning and Implementation Regional Group (MIDANPIRG); a MID Regional planning body established under the auspices of the International Civil Aviation Organization (ICAO). This Group is responsible for developing the required operational procedures; specifying the necessary services and facilities and; defining the aircraft and operator approval standards employed in the MID Region.

RECORD OF AMENDMENTS

Effective Date	Initiated by	Paragraph/ Reference	Remarks
15 July 2014	ATM SG/1	Focal Points Status of Contingency Agreements	
26 November 2014	MSG/4	Focal PointsIntroduction	
11 June 2015	MIDANPIRG/15	• Chapter 2 (CCT)	
20 April 2016	MSG/5	Chapter 2 Notification Procedure Focal Points Editorials	
	Date 15 July 2014 26 November 2014 11 June 2015	Date 15 July 2014 ATM SG/1 26 November 2014 MSG/4 11 June 2015 MIDANPIRG/15	DateReference15 July 2014ATM SG/1• Focal Points26 November 2014MSG/4• Focal Points2014• Focal Points11 June 2015MIDANPIRG/15• Chapter 2 (CCT)11 June 2016MSG/5• Chapter 2 Notification Procedure

INTRODUCTION

The MID Region Air Traffic Management (ATM) Contingency Plan has been developed to ensure, to the extent possible, the continued safety of air navigation in the event of disruption or potential disruption of Air Traffic Services and related supporting services in the MID Region, in accordance with the provisions of ICAO Annex 11 – Air Traffic Services, Chapter 2, paragraph 2.30 and its Attachment C. The Plan might be also activated in cases when airspace users decided to circumnavigate airspace(s) due to conflict zones, weather, etc. which might increase significantly the air traffic in other airspace(s).

The total aircraft movements to, from and within the Middle East Region are estimated to increase from some 976400 in 2010 to slightly above 5204000 in 2030 at an average annual growth rate of 8.7 per cent over the same period.

The table shows t	the aircraft	movements	forecast to	the year 2030:

	Actual	Forecast	Average Annual Growth
			2010-2030
	2010	2030	(per cent)
AFR-MEA	68588	446722	9.8
ASIA-MEA	261359	1384191	8.7
EUR-MEA	276285	977855	6.5
INTRA MEA	349324	2287506	9.9
NAM-MEA	20843	107917	8.6
TOTAL	976399	5204191	8.7

Contingency Routing (CR) has been developed and contained in the Plan based on the major traffic flows through the MID Region, taking into consideration the movements' number between City Pairs.

This Plan is designed to provide alternative routes for the traffic flows between the MID Region and Asia, Africa, and Europe, which will allow aircraft operators to circumnavigate airspace(s) in the MID Region, as deemed necessary, or due to a perceived risk to the safety of flight.with a minimum of disruption to flight operations.

These alternative routes (Contingency Routing - CR) are based mainly on the existing route network. Concerned States, in consultation with airspace users, might establish temporary routes to be able to accommodate extra traffic in a safe manner.

It is recognized that operators may incur economic penalties during application of the contingency scenarios. Therefore, air traffic flow measures would be implemented as deemed necessary.

The ICAO MID Regional Office will coordinate with ICAO HQ and the concerned Regional Offices any amendment to the Regional Contingency Plan.

The appropriate ICAO Regional Office will distribute this contingency plan to all relevant States and international organizations within their regions.

This Document is available to users through the ICAO MID website https://portal.icao.int/RO MID/Pages/eDocs.aspx

In order to maintain the effectiveness of the Plan, Stakeholders are encouraged to provide the ICAO MID Regional Office ($\underline{icaomid@icao.int}$) with their comments/suggestions and updates.

MID Region ATM Contingency Focal Points

The List of the MID Region ATM Contingency Focal Points is at **Table 1.** This list should be reviewed and updated, as appropriate.

Table 1.MID Region ATM Contingency Focal Points

A-8

NAMES	PHONE (WORK)	PHONE (HOME)	MOBILE PHONE	FAX	E-MAIL	OTHER CONTACT DETAILS
BAHRAIN					·	
Mr. Saleem Mohammed Hasan	9731732 1117		973 39608860	973 17321 9966	saleemmh@caa.gov.bh	Bahrain ACC Duty Supervisor Tel: 973 1732 1081/1080 Fax: 973 1732 1029 Email: bahatc@caa.gov.bh
EGYPT						
Mr. Moatassem Baligh	202 265 7849	202 639 1792	01001695252	202 268 0627	moatassem_5@hotmail.com	
IRAN						
Mr. Masoud Nikbakht DG of ATM Department	98 21 445 44101		98-912326 3905	9821 44544102	masoudnikbakht@gmail.com	Note During New Year Holidays in Iran (20 March – 5 April) or for any urgent message Contact Tehran ACC on +9821-44544116
Mr. Ahmad Kavehfirouz Deputy Director of Tehran ACC	9821 44544119		989123230447	9821 44544102	ahmadkavehfirouz@gmail.com	

NAMES	PHONE (WORK)	PHONE (HOME)	MOBILE PHONE	FAX	E-MAIL	OTHER CONTACT DETAILS
IRAQ		•		•		•
Mr. Fadhil Getea	96418133370		964 7828844998		atc@iraqcaa.com	
Director ATS						
JORDAN			1		_	
Mr. Nayef Al Marshoud	9626 489 7729	962 5 3862584	962 797498992	9626 4891 266	nayefmarshoud@hotmail.com	
Director, ATM			962 777789470		datm@carc.gov.jo	
KUWAIT						•
Mr. Adel S. Boresli	965 24710268		96599036556	965 24346221	as.buresli@dgca.gov.kw	
Director Air Navigation						
LEBANON						
Mr. Kamal Nasserddine	+ 961 1 628178		+961 71309409	+961 1 629023	ATM@beirutairport.gov.lb	AFTN OLBAZPZX
Chief Air Navigation Dept.						
LIBYA						
Mr. Mohamed E. Bakar	218-61 360 5535		218-91 219 4477	218-21 360 5535	mohamed.bakar@caa.gov.ly	
Director of ATM						
OMAN						
Mr. Mubarak Gheilani	+968-24 354 867		+968 9507 6157		m.alghelani@paca.gov.om	
Director ATS						
SAUDI ARABIA						<u> </u>
Mr. Waleed M. Madanii	(966-12) 671 7717		966-50 567 4867	9662 6401005	waleedmadani@gaca.gov.com	
	Ext 1818					
SUDAN		ı	T		T	
Mr. Abubakr Elsiddig	249183784964		249912146745	249183784964	abubakratco@live.com	ATM Director ANS P.O.
Elamin						Box 137 code 11112,
						Khartoum, Sudan
SYRIA						
Mr.Hassan Hamoud	009631154010180	00963116460395	00963	963 11 540101801	ans@scaa.sy	P.O.BOX:6257 Damascus,
ATM Director			988235106		hamoud hasan@yahoo.com	Syria

NAMES	PHONE (WORK)	PHONE (HOME)	MOBILE PHONE	FAX	E-MAIL	OTHER CONTACT DETAILS
UNITED ARAB EMIRATE	S (UAE)					
Mr. Ahmed Al Jallaf	9712 599 6888		97150 614 9065	9712 599 6883	aljallaf@szc.gcaa.ae	9712 599 6999
Assistant Director General,						0.07
ANS, GCAA						SCZ
Mr. Hamad Al Belushi Director ATM	971-2 5996830		+971 50 616 4350	971-2 5996836	hbelushi@szc.gcaa.ae	
YEMEN		L		l		
Mr. Abdullah Abdulwareth Aleryani	967-1-345403	967-1-344254	967777190602	967-1-345403	ernlabd@gmail.com	D.G ACC/FIC
Mr. Ahmed Mohammed Al-	967-1-344675	967-1-214375	967777241375	967-1-344047	CAMA70@yahoo.com	D.Air Navigation
Koobati						Operation
IATA	-		-			•
Mr. George Rhodes	96 26 580 4200 Ext 1215			962 (6) 593 9912	rhodesg@iata.org SFOMENA@iata.org	
ICAO MID						
Mr. Elie El Khoury	202 2267 4840/5		+201025133360	202 2267 4843	ekhoury@icao.int	
(RO ATM/SAR)	ext 4120				icaomid@icao.int	
ICAO APAC				T	T	
Mr. Leonard Wicks	662 537 8189 ext				lwicks@icao.int	
(RO ATM) ICAO ESAF	152					
Mr. Seboseso Machobane					SMachobane@icao.int	
(RO ATM)					Swachobane & leab.int	
ICAO EUR/NAT			- I	1		1
Mr. Sven Halle (RO/ATM)					shalle@icao.int	
ICAO WACAF						
Mr. Albert Taylor RO/ATM)					Ataylor@icao.int	
ICAO Headquarters						
Mr. Chris Dalton (C/AMO)	1514 954-6711				cdalton@icao.int	

CHAPTER 1

MID STATES' CONTINGENCY PLANS

- 1.1. Air traffic services authorities shall develop and promulgate contingency plans for implementation in the event of disruption, or potential disruption, of air traffic services and related supporting services in the airspace for which they are responsible for the provision of such services. Such contingency plans shall be developed with the assistance of ICAO as necessary, in close coordination with the air traffic services authorities responsible for the provision of services in adjacent portions of airspace and with airspace users concerned. The contingency plans should include contingency arrangements to be implemented in the event of natural disasters, military conflicts or public health emergencies.
- 1.2. States should include in their contingency plans provisions related to the spread of communicable diseases, based on the ICAO guidance related to the Collaborative Arrangement for the Prevention and Management of Public Health Events in Civil Aviation (CAPSCA).
- 1.3. The State(s) responsible for providing air traffic services and related supporting services in particular portions of airspace is (are) also responsible, in the event of disruption or potential disruption of these services, for instituting measures to ensure the safety of international civil aviation operations and, where possible, for making provisions for alternative facilities and services. To that end the State(s) should develop, promulgate and implement appropriate contingency plans. Such plans should be developed in consultation with other States and airspace users concerned and with ICAO, as appropriate, whenever the effects of the service disruption(s) are likely to affect the services in adjacent airspace.
- 1.4. The responsibility for appropriate contingency action in respect of airspace over the high seas continues to rest with the State(s) normally responsible for providing the services until, and unless, that responsibility is temporarily reassigned by ICAO to (an) other State(s).
- 1.5. States should periodically review their national contingency plan and coordinate any amendments with neighbouring States and ICAO.
- 1.6. MID States' Contingency Plans are available at the ICAO MID Regional Office and the status of contingency agreements in the MID Region is at **Table 2**.

Table 2. Status of Contingency Agreements in the MID Region

STATE	CO	RRESPONDING STATES	S	REMARKS
BAHRAIN	⊠ IRAN ⊠ KUWAIT	⊠ QATAR ⊠ SAUDI ARABIA	⊠ UAE	Completed
EGYPT	⊠ GREECE ⊠ JORDAN	⊠ LYBIA ⊠ CYPRUS	⊠ SAUDI ARABIA ⊠ SUDAN	Completed
IRAN	☑ ARMENIA☐ AZERBAIJAN☐ TURKMENISTAN☐ AFGHANISTAN	⊠ BAHRAIN ⊠ IRAQ □ KUWAIT ⊠ OMAN	⊠ PAKISTAN ⊠ TURKEY ⊠ UAE	7/11
IRAQ	⊠ IRAN □ JORDAN	□ KUWAIT □ SAUDI ARABIA	□ SYRIA □ TURKEY	1/6
JORDAN	⊠ EGYPT □ IRAQ	□ ISRAEL ⊠ SAUDI ARABIA	□ SYRIA	2/5
KUWAIT	⊠ BAHRAIN □ IRAN	□ IRAQ	⊠ SAUDI ARABIA	2/4
LEBANON	□ CYPRUS	\square SYRIA		0/2
LIBYA	□ ALGERIA □ CHAD ⊠ EGYPT	□ MALTA □ NIGER	□ SUDAN □ TUNIS	1/7
OMAN	□ INDIA ⊠ IRAN	□ PAKISTAN □ SAUDI ARABIA	⊠ UAE ⊠ YEMEN	3/6
QATAR	⊠ BAHRAIN	□ SAUDI ARABIA	⊠ UAE	2/3
SAUDI ARABIA	☑ BAHRAIN☑ EGYPT☐ ERITREA☐ IRAQ	⊠ JORDAN ⊠ KUWAIT □ OMAN □ QATAR	□ SUDAN ⊠ UAE □ YEMEN	5/11
SUDAN	☐ CENTRAL AFRICAN ☐ CHAD ☑ EGYPT	□ ERITREA □ ETHIOPIA □ LIBYA	□ SAUDI ARABIA □ SOUTH SUDAN	1/8
SYRIA	□ IRAQ □ JORDAN	□ LEBANON □ CYPRUS	□TURKEY	0/5
UAE	⊠ BAHRAIN ⊠IRAN	⊠ OMAN □ QATAR	⊠ SAUDI ARABIA	4/5
YEMEN	□ DJIBOUTI □ ERITREA □ ETHIOPIA	□ INDIA ⊠ OMAN □ SAUDI ARABIA	□ SOMALIA	1/7

☑ Agreement Signed ☐ Agreement NOT Signed ☐ Signed Agreements / Total No. of required Agreements

A-13

CHAPTER 2

COMMON PROCEDURES

Implementation of the plan

- 2.1. A Contingency Coordination Team (CCT) to be established from the following members:
 - ICAO (HQ and Regional Offices Focal points) and IATA as permanent members;
 - States concerned as essential members; and
 - Other Organizations, Agencies etc., when deemed necessary, as temporary members.

The main tasks of the CCT are as follows:

- monitor continuously information from all relevant sources;
- initiate action for the activation/deactivation of the Contingency Plan;
- arrange for the constant supply of relevant aeronautical information to the ICAO Regional Offices and Headquarters;
- liaise with international/regional organizations as appropriate;
- exchange up-to-date information with States directly concerned and States which are potential participants in contingency arrangements.
- 2.2. The notification/coordination process at **Table 3** would be used to facilitate the challenges related to the implementation of contingency arrangements.
- 2.3. In the event of adoption of contingency procedures States/ANSPs will notify all affected agencies and operators appropriately.
- 2.4. In Limited Service situations: the individual States/ANSP will decide upon the level of notification necessary and take action as required to cascade the information.
- 2.5. In **No Service situations**: it is likely that the ATC facility involved will be subject to evacuation. In this instance the States/ANSP will issue NOTAMs and broadcast on appropriate frequencies that contingency procedures have been initiated. The notification process employed by individual States/ANSPs is detailed in their national plan. However the general format will be as the following example of the type of information which may be promulgated:

NOTAM

"Due to emergency evacuation of (States ACC) all ATC services are terminated. Flights within (States ACC) FIR should continue as cleared and contact the next ATC agency as soon as possible. Flights not in receipt of an ATC clearance should land at an appropriate airfield or request clearance to avoid (State) FIR. Flights should monitor (defined frequencies)."

Broadcast an evacuation message on appropriate frequencies:

"Emergency evacuation of (Sates ACC) is in progress. No air traffic control service will be provided by (States ACC). Use extreme caution and monitor (control frequencies), emergency frequencies and air to air frequencies. Contact the next air traffic control unit as soon as possible".

Traffic Information Broadcast by Aircraft (TIBA) procedures

- 2.6. The following communications procedures have been developed in accordance with the Traffic Information Broadcast by Aircraft (TIBA) procedures recommended by ICAO (Annex 11 Air Traffic Services, Attachment C). These procedures should be applied when completing an altitude change to comply with the ATC clearance.
- 2.7. At least 5 minutes prior to the commencement of a climb or descent the flight should broadcast on the last assigned frequency, 121.5, 243.0 and 123.45 the following:
- "ALL STATION (callsign) (direction) DIRECT FROM (landfall fix) TO (oceanic entry point) LEAVING FLIGHT LEVEL (number) FOR FLIGHT LEVEL (number) AT (distance)(direction) FROM (oceanic entry point) AT (time)"

When the level change begins, the flight should make the following broadcast:

"ALL STATIONS (callsign) (direction) DIRECTION FROM (landfall fix) TO (oceanic entry point) LEAVING FLIGHT LEVEL (number) NOW FOR FLIGHT LEVEL (number)."

When level, the flight should make the following broadcast:

"ALL STATIONS (callsign) MAINTAINING FLIGHT LEVEL (number)."

Table 3. Notification/coordination process

	Airsp	oace Avoidance		
Airlines	Airline Actions	IATA Actions	ICAO MID Office	States/ ANSP
Monitor global activities that have an effect on flight operations. (currently in place)	NONE	NONE	NONE	NONE
Review state activity that requires airline safety and security review (currently in place)	Notify IATA as to effected FIR' and factors under review. (security and or safety)	When more than (30%) of airlines reporting, notify ICAO MID	Call for the Contingency Coordination Team (CCT)	NONE
Identify specific Factors and pending trigger events (currently in place)	inform IATA on review findings and possible trigger events	Inform CCT on findings and number of airlines reporting	Notify effected states/ANSP on number of airlines reviewing current activity	NONE
Event triggered: reviewing avoidance options and select avoidance scenario	Inform IATA of selected scenario and volume/initial timelines.	Inform CCT	Notify effected States/ANSP scenario and volume/timelines	Review scenario and give feedback on feasibility
48 Hours prior to activation of planned avoidance re-routes	Notify IATA	Notify CCT	Notify effected states/ANSP	Prepare NOTAMS and avoidance scenario
24 Hours prior to activation of planned avoidance re-routes	Notify IATA	Notify CCT	Notify effected states/ANSP	Publish NOTAMs

CHAPTER 3

AIR TRAFFIC MANAGEMENT

ATS Responsibilities

- 3.1. Tactical ATC considerations during periods of overloading may require re-assignment of routes or portions thereof.
- 3.2. Alternative routes should be designed to maximize the use of existing ATS route structures and communication, navigation and surveillance services.
- 3.3. In the event that ATS cannot be provided within the (*XXX*) CTA/UTA/FIR, the Civil Aviation Authority shall publish the corresponding NOTAM indicating the following:
 - a) Time and date of the beginning of the contingency measures;
 - b) Airspace available for landing and overflying traffic and airspace to be avoided;
 - c) Details of the facilities and services available or not available and any limits on ATS provision (e.g., ACC, APP, TWR and FIS), including an expected date of restoration of services if available;
 - d) Information on the provisions made for alternative services;
 - e) ATS contingency routes;
 - f) Procedures to be followed by neighbouring ATS units;
 - g) Procedures to be followed by pilots; and
 - h) Any other details with respect to the disruption and actions being taken that aircraft operators may find useful.
- 3.4. In the event that the CAA is unable to issue the NOTAM, the (alternate) CTA/UTA/FIR will take action to issue the NOTAM of closure airspace upon notification by corresponding CAA or the ICAO MID Regional Office.

Separation

3.5. Separation criteria will be applied in accordance with the *Procedures for Air Navigation Services-Air Traffic Management* (PANS-ATM, Doc 4444) and the *Regional Supplementary Procedures* (Doc 7030).

Level Restrictions

3.6. Where possible, aircraft on long-haul international flights shall be given priority with respect to cruising levels.

Other measures

- 3.7. Other measures related to the closure of airspace and the implementation of the contingency scheme with the (*XXX*) CTA/UTA/FIR may be taken as follows:
 - a) Suspension of all VFR operations;
 - b) Delay or suspension of general aviation IFR operations; and
 - c) Delay or suspension of commercial IFR operations.

Transition to Contingency Plan

- 3.8. During times of uncertainty when airspace closures seem possible, aircraft operators should be prepared for a possible change in routing while en-route, familiarization of the alternative routes outlined in the contingency plan as well as what may be promulgated by a State via NOTAM or AIP.
- 3.9. In the event of airspace closure that has not been promulgated, ATC should, if possible, broadcast to all aircraft in their airspace, what airspace is being closed and to stand by for further instructions.
- 3.10. ATS providers should recognize that when closures of airspace or airports are promulgated, individual airlines might have different company requirements as to their alternative routings. ATC should be alert to respond to any request by aircraft and react commensurate with safety.
- 3.11. During the contingency operations, States concerned should take necessary measures to grant special over flight permissions to those flights avoiding the affected Airspace(s).

Transfer of Control and Coordination

3.12. The transfer of control and communication should be at the common FIR boundary between ATS units unless there is mutual agreement between adjacent ATS units. ATS providers should also review current coordination requirements in light of contingency operations or short notice of airspace closure.

CHAPTER 4

AIRSPACE AND ALTERNATIVE ROUTINGS

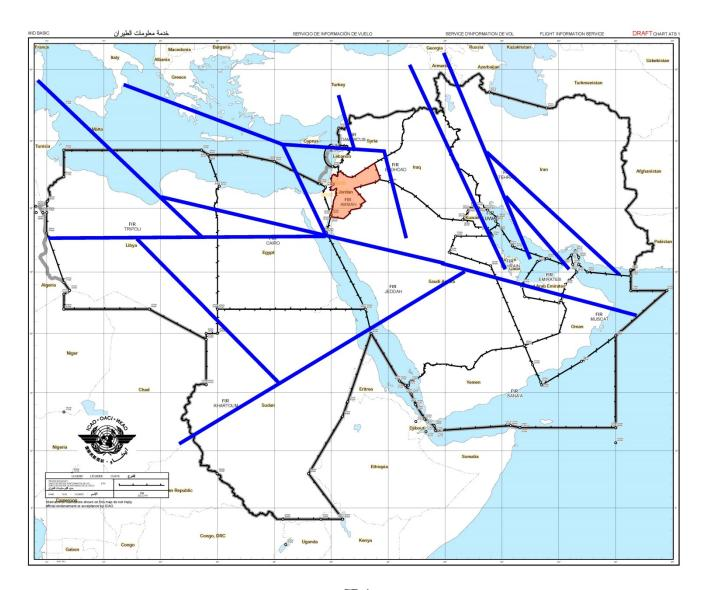
- 4.1. This Contingency Plan has been developed based on existing ATS routes and making use of appropriate contingency routes in the MID Region. Priority has been given to safety considerations and to ensuring that to the extent possible, ATC operations are not complicated. Temporary routes may be established where necessary.
- 4.2. The contingency routings are designed to take into consideration that disruptions to normal traffic flows have the potential to create an additional burden and complexity to ATC. Therefore, temporary contingency routes would be designed to be safe and instantly manageable by ATC. This may require additional track miles to be flown by the aircraft operator.
- 4.3. The alternative routings were given "CR" designators based on various scenarios that may be implemented. It is to be highlighted that the scenarios drawn on the charts were developed based on the existing route network, and do not reflect new routes. Furthermore, one scenario could be used to avoid different FIRs, subject to users' requirements. The scenarios are detailed in the **Table 3** below:

	FIR(s) to be	Traffic Flows through the MID Region	T
CR	Avoided	Alternative routings/FIRs	Remarks
CR 1	Amman	Eastern Europe from/to Asia ■ Ankara, Baghdad, Jeddah ■ Ankara, Tehran ■ Ankara, Damascus, Baghdad, Jeddah Western Europe from/to Asia ■ Nicosia, Cairo, Jeddah ■ Nicosia, Beirut, Damascus, Baghdad, Jeddah	
		Northern Africa from/to Asia Cairo, Jeddah Southern Africa from/to Asia Not Applicable	
CR 2	Baghdad	 Eastern Europe from/to Asia ■ Ankara, Tehran, (Kuwait) or (Bahrain) or (UAE) ■ Ankara, Damascus, Amman, Jeddah Western Europe from/to Asia ■ Nicosia, Beirut, Damascus, Amman, Jeddah ■ Nicosia, Damascus, Amman, Jeddah ■ Nicosia, Cairo, Jeddah Northern Africa from/to Asia ■ Cairo, Jeddah Southern Africa from/to Asia ■ Addis Ababa, (Asmara, Jeddah) or (Mogadishu, Sana'a) 	
CR 3	Bahrain	 Eastern Europe from/to Asia ■ Ankara, (Baghdad), Tehran, UAE, Muscat ■ Ankara, Baghdad, Jeddah, Sana'a, Muscat Western Europe from/to Asia ■ Nicosia, Beirut, Damascus, Amman, Jeddah, Sana'a; Muscat ■ Nicosia, Damascus, Amman, Jeddah ■ Nicosia, Cairo, Jeddah, Sana'a, Muscat Northern Africa from/to Asia ■ Cairo, Jeddah, Sana'a, Muscat Southern Africa from/to Asia ■ Khartoum, Jeddah, Sana'a, Muscat 	

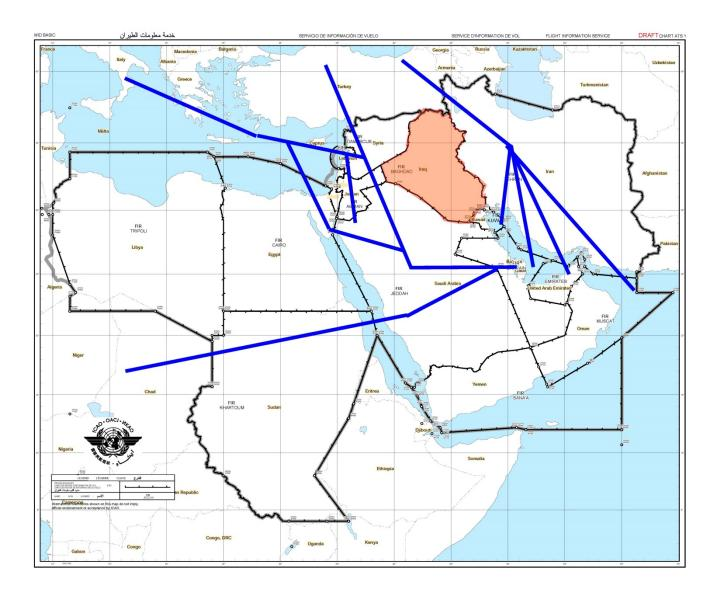
		Addis Ababa, Mogadishu, Sana'a, Muscat	
		Eastern Europe from/to Asia	
		Ankara, Baghdad Jeddah or Kuwait;	
		Ankara, Tehran	
		Western Europe from/to Asia	
	Beirut,	Nicosia, Cairo, Jeddah	
CR 4	Damascus	Northern Africa from/to Asia	
	Damascus	Cairo, Jeddah	
		Southern Africa from/to Asia	
		Khartoum Addis Ababa, Mogadishu, Sana'a	
		Khartoum Addis Ababa, Mogadishu, Saha a Khartoum, Jeddah	
		·	
		Eastern Europe from/to Asia	
		Not Applicable	
		Western Europe from/to Asia	
		Nicosia, Beirut, Damascus, Amman, Jeddah	
		Nicosia, Damascus, Baghdad; Kuwait, Bahrain, UAE	
		Malta, Tripoli, Khartoum, Jeddah	
CR 5	Cairo	Malta, Tripoli, Khartoum, Asmara, Jeddah or Sana'a	
		Northern Africa from/to Asia	
		Tripoli, Khartoum, Jeddah	
		Tripoli, Khartoum, Asmara, Jeddah or Sana'a	
		Algiers, Niamey, N'djamena, Khartoum, Asmara, Jeddah or Sana'a	
		Southern Africa from/to Asia	
		Khartoum, Jeddah, Sana'a, Muscat	
		 Addis Ababa, (Asmara, Jeddah) or (Mogadishu, Sana'a) 	
		•	
		Eastern Europe from/to Asia	
		Baku, Turkmenbashi, Ashgabat, Turkmenabad, Kabul, Karachi,	
		Muscat or Delhi	
		Baghdad, Kuwait, Bahrain, UAE, Muscat	
		Nicosia Damascus Amman, Jeddah	
CR 6	Iran	Western Europe from/to Asia	
	11411	Nicosia, Beirut, Damascus, Amman, Jeddah	
		Nicosia, Cairo, Jeddah	
		Northern Africa from/to Asia	
		Not Applicable	
		Southern Africa from/to Asia	
		Not Applicable	
		Eastern Europe from/to Asia	
		 Ankara, Baghdad, Kuwait, Bahrain, UAE, Muscat 	
		 Ankara, Damascus, Amman, Baghdad, Kuwait, Bahrain, UAE 	
		Western Europe from/to Asia	
		Nicosia, Beirut, Damascus, Amman, Baghdad, Kuwait, Bahrain,	
CR 7	Jeddah	Athens or Nicosia, Cairo, Amman, Baghdad, Kuwait, Bahrain	
		Northern Africa from/to Asia	
		 Cairo, Khartoum, Asmara, Sana'a 	
		Southern Africa from/to Asia	
		Khartoum, Asmara, Sana'a	
		 Addis Ababa, Mogadishu, Sana'a, Muscat 	
CD o	Vhortour	Eastern Europe from/to Asia	
CR 8	Khartoum	Not Applicable	

		Western Europe from/to Africa
		Not Applicable
		Northern Africa from/to Asia
		■ Cairo, Jeddah
		 Tripoli, N'djamena, Brazzaville, Kinshasa, Entebbe, Nairobi Addis
		Ababa, Mogadishu, Sana'a, Jeddah or Muscat.
		Southern Africa from/to Asia
		 Kinshasa, Entebbe, Nairobi Addis Ababa, Mogadishu, Sana'a,
		Jeddah or Muscat
		Eastern Europe from/to Asia
		Ankara, Baghdad, Jeddah, Sana'a
		Western Europe from/to Asia
		Nicosia, Beirut, Damascus, Amman, Jeddah, Sana'a
		Nicosia, Damascus, Amman, Jeddah Nicosia, Damascus, Amman, Jeddah
CR 9	Muscat, UAE	Nicosia, Cairo, Jeddah, Sana'a
CR	Winsent, OTEL	Northern Africa from/to Asia
		Cairo, Jeddah, Sana'a
		Southern Africa from/to Asia
		■ Khartoum, Jeddah, Sana'a
		Addis Ababa, (Asmara Jeddah) or (Mogadishu, or Sana'a)
		Eastern Europe from/to Asia
		■ Ankara, Baghdad, Tehran, UAE, Muscat
		Ankara, Baghdad, Jeddah, Bahrain, Muscat
		Western Europe from/to Asia
		Nicosia, Beirut, Damascus, Amman, Jeddah, Bahrain; Muscat
		Nicosia, Damascus, Amman, Jeddah, Bahrain; Muscat Nicosia, Damascus, Amman, Jeddah, Bahrain; Muscat
CR 10	Sana'a	Nicosia, Cairo, Jeddah, Bahrain; Muscat
		Northern Africa from/to Asia
		Cairo, Jeddah, Bahrain; Muscat
		Southern Africa from/to Asia
		■ Khartoum, Jeddah, Bahrain; Muscat
		Addis Ababa, (Asmara Jeddah) or (Mogadishu, Mumbai, Muscat
		Eastern Europe from/to Asia
		Not Applicable
		Western Europe from/to Africa
		Malta, Cairo, Khartoum
CR 11	Tripoli	Northern Africa from/to South Africa or Middle East
	1111111	Malta, Athens, or Nicosia to Cairo, Khartoum or Jeddah
		Tunis, Algiers, Niamey, N'djamena
		Southern Africa from/to Asia
		Not Applicable
		110t Application

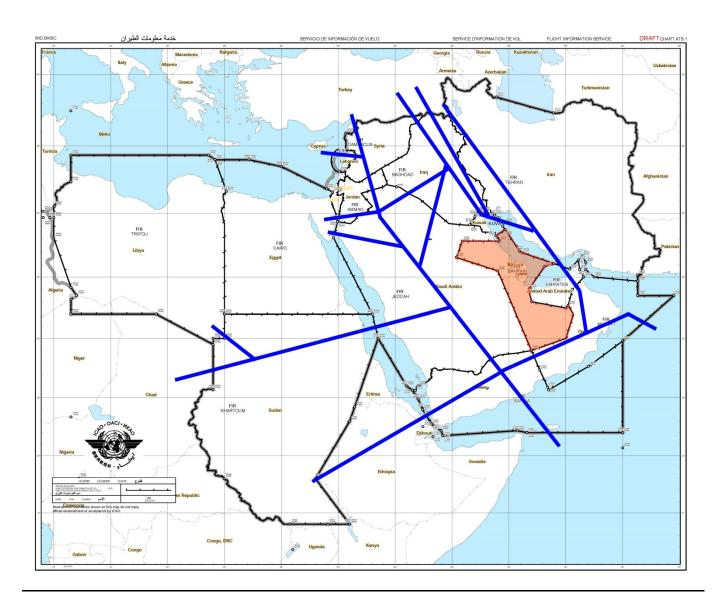
Table 3



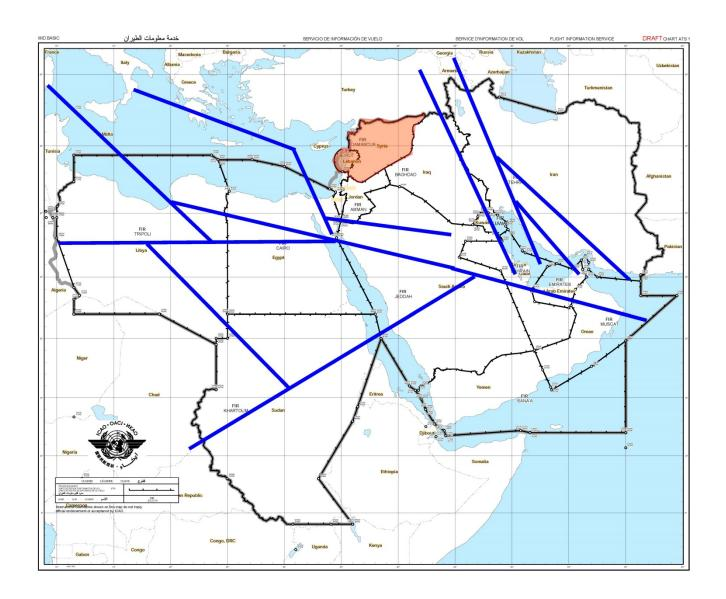
<u>CR 1</u>



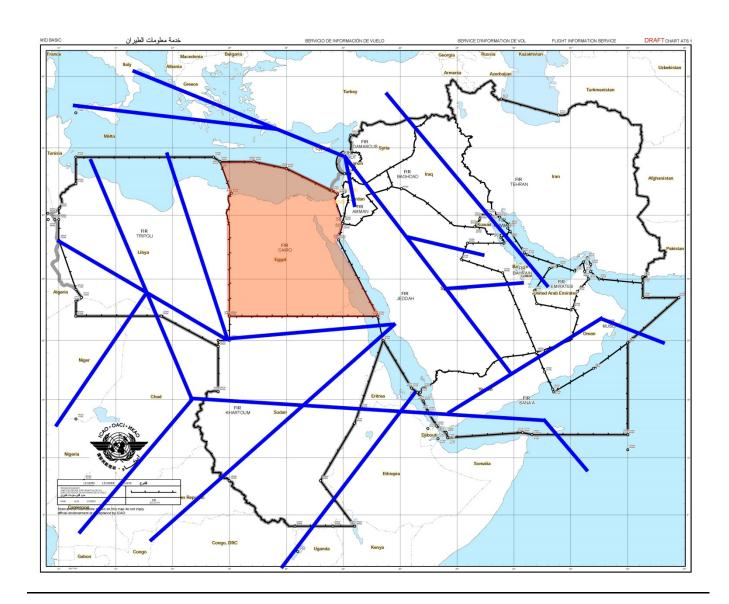
<u>CR 2</u>



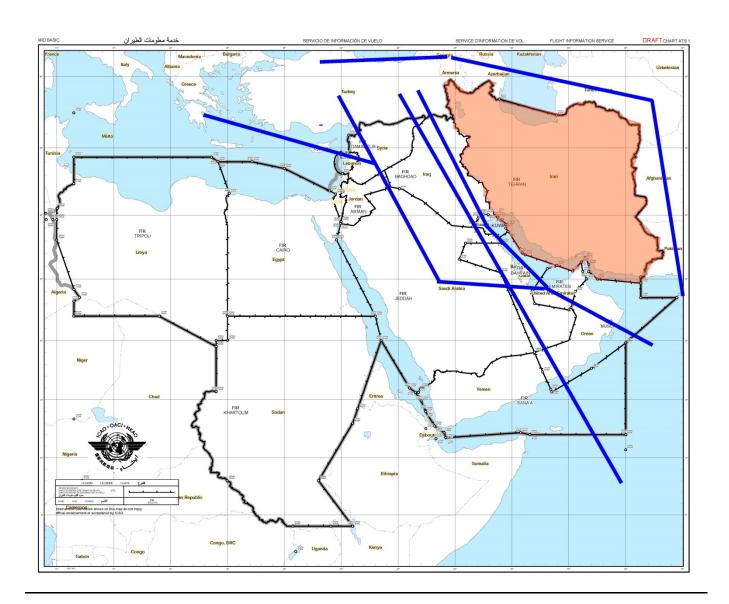
<u>CR 3</u>



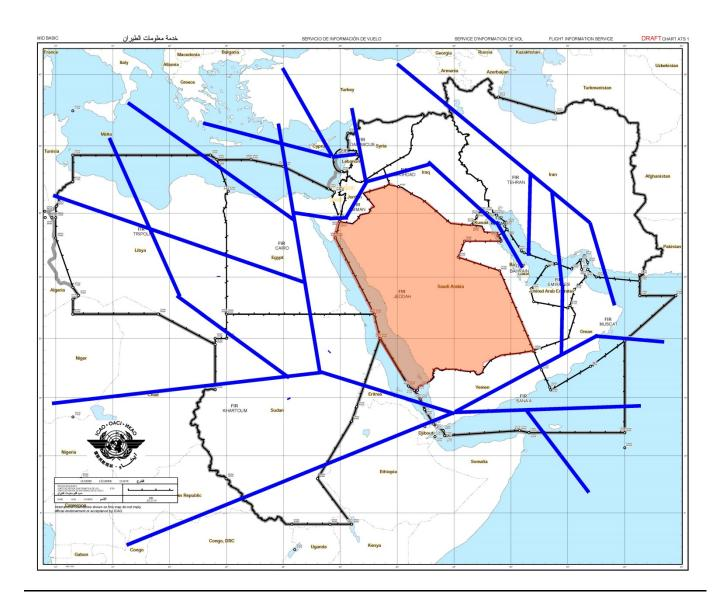
<u>CR 4</u>



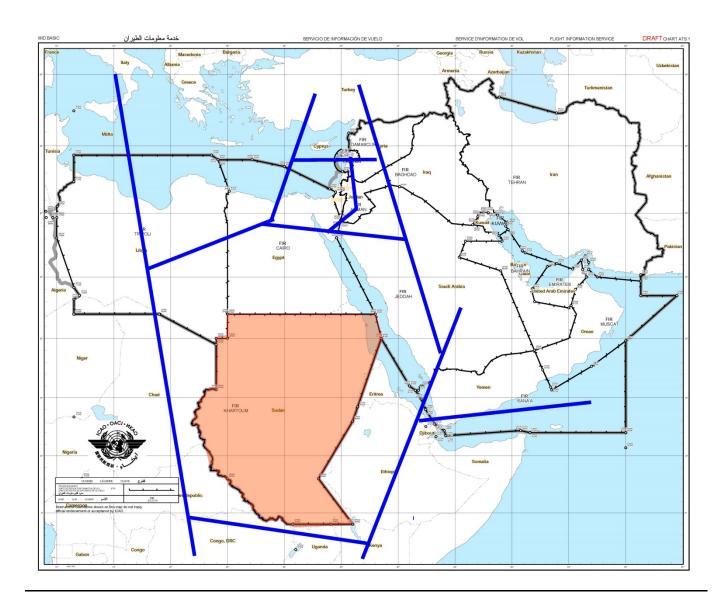
<u>CR 5</u>



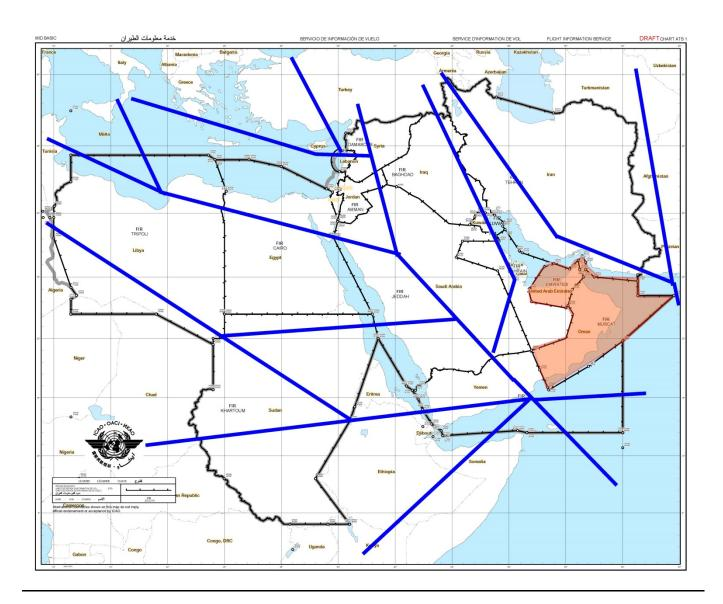
<u>CR 6</u>



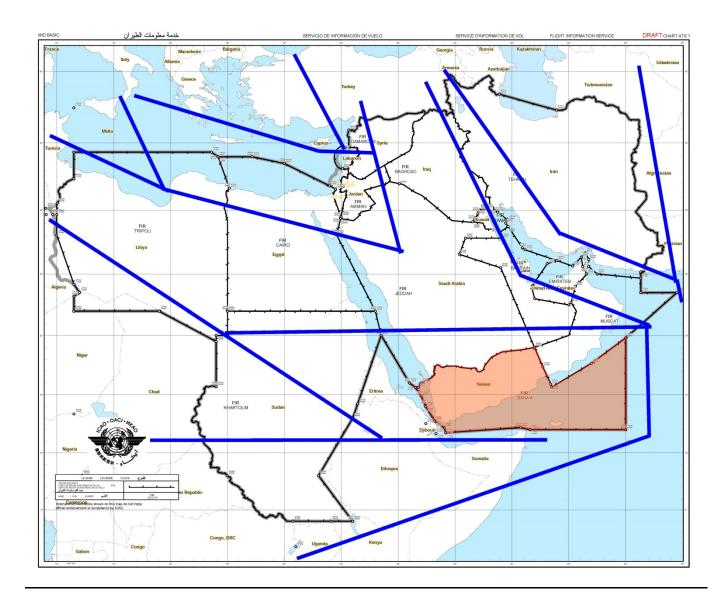
<u>CR 7</u>



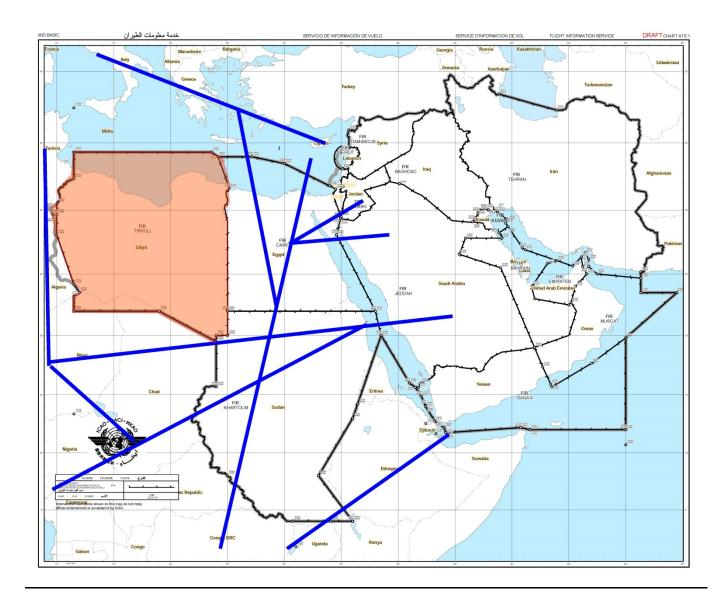
<u>CR 8</u>



<u>CR 9</u>



CR 10



<u>CR 11</u>

CHAPTER 5

MID REGION ATM VOLACANIC ASH CONTINGENCY PLAN

- 5.1. The MID Region ATM Volcanic Ash Contingency Plan (MID ATM VACP) was developed based on the VACP prepared by the International Volcanic Ash Task Force (IVATF) in August 2012. The MID ATM VACP sets out standardised guidelines and procedures for the provision of information to airlines and en-route aircraft before and during a volcanic eruption. The plan and its appendices are at **Attachment A** to this Document.
- 5.2. The MID ATM VACP includes the **pre-eruption**, **start of eruption**, **ongoing**; and **recovery** phases.It is to be highlighted that most MID States would practice the **ongoing** and **recovery** phases only as the **pre-eruption** and **start of eruption** phases would only apply to the States where volcanoes erupt. Furthermore, the MID Region would receive volcanic ash advisories and volcanic ash advisories in graphic form from the Volcanic Ash Advisory Center (VAAC) Toulouse.
- 5.3. Volcanic contamination, of which volcanic ash is the most serious, is a hazard for safe flight operations. Mitigating the hazards posed by volcanic ash in the atmosphere and/or at the aerodrome cannot be resolved in isolation but through collaborative decision making (CDM) involving all stakeholders concerned. During an eruption, volcanic contamination can reach and exceed the cruising altitudes of turbine-powered aircraft within minutes and spread over vast geographical areas within a few days. Encounters with volcanic ash may result in a variety of hazards including one or more of the following:
 - a) the malfunction, or failure, of one or more engines leading not only to reduction, or complete loss of thrust but also to failures of electrical, pneumatic and hydraulic systems;
 - b) the blockage of pitot and static sensors resulting in unreliable airspeed indications and erroneous warnings;
 - c) windscreens rendered partially or completely opaque;
 - d) smoke, dust and/or toxic chemical contamination of cabin air requiring crew to don oxygen masks, thus impacting verbal communication; electronic systems may also be affected;
 - e) the erosion of external and internal aircraft components;
 - f) reduced electronic cooling efficiency leading to a wide range of aircraft system failures;
 - g) the aircraft may have to be manoeuvred in a manner that conflicts with other aircraft; and
 - h) volcanic ash deposition on a runway may degrade aircraft braking performance, most significantly if the volcanic ash is wet; and in extreme cases, this can lead to runway closure.
- 5.4. Operators are required by ICAO Annex 6 Operation of Aircraft to implement appropriate mitigation measures for volcanic ash in accordance with their safety management system (SMS), as approved by the State of the Operator/Registry. The guidelines provided in the MID ATM VACP document assume that the ICAO requirements regarding safety management systems have been implemented by the operators. Detailed guidance on Safety Risk Assessments (SRAs) for flight operations with regard to volcanic ash contamination can be found in the manual on Flight Safety and Volcanic Ash Risk Management of Flight Operations with Known or Forecast Volcanic Ash Contamination (ICAO Doc 9974).
- 5.5. Distribution of applicable Aeronautical Information Services (AIS) and Meteorological (MET) messages related to volcanic ash are set out in relevant ICAO Annexes, specifically Annex 15–Aeronautical Information Services and Annex 3 Meteorological Service for International Air Navigation.
- 5.6. Volcanic ash can also affect the operation of aircraft at aerodromes. Volcanic ash deposition at an aerodrome, even in very small amounts, can result in the closure of the aerodrome until all the deposited ash has been removed. In extreme cases, the aerodrome may no longer be available for operation at all, resulting in repercussions on the ATM system, e.g. diversions, revised traffic flows, etc.
- 5.7. Some aircraft types or engine technologies are more vulnerable to volcanic ash contaminants than others; therefore, any specific mitigation measures to be applied would have to take into account any such variance. Considering that a commercial aircraft travels about 150 km (80 NM) in 10 minutes and that volcanic ash can rise to flight levels commonly used by turbine-engine aircraft in half that time, a timely response to volcanic eruptions and volcanic ash in the atmosphere is essential.

- 5.8. It is imperative that information on the volcanic activity is disseminated as soon as possible. In order to assist staff in expediting the process of originating and issuing relevant AIS and MET messages, a series of templates should be available for different stages of the volcanic activity. For the list of ICAO registered volcanoes see the *Manual on Volcanic Ash, Radioactive Material and Toxic Chemical Clouds (ICAO Doc 9691)*. Volcanoes name, number and nominal position should be available at the State's International NOTAM office. Volcanic ash exercises (VOLCEX) should be conducted at a frequency determined by the ICAO Region concerned, in order to ensure the smooth implementation and effectiveness of the contingency plan in case of an actual volcanic eruption.
- 5.9. This document has been prepared, and is in line with a proposal for amendment to the *Procedures for Air Navigation Services Air Traffic Management (PANS-ATM, Doc 4444)* paragraph 15.8 *Procedures for an ATC unit when a volcanic ash cloud is reported or forecast* which is expected to become applicable in November 2014.

5.10. General considerations during the development of an ATM contingency plan for volcanic ash and anticipated flight crew issues when encountering volcanic ash are provided in Appendices A and B respectively.

ATTACHMENT A

INTERNATIONAL CIVIL AVIATION ORGANIZATION



MID REGION ATM VOLCANIC ASH CONTINGENCY PLAN

MID REGION AIR TRAFFIC MANAGEMENT VOLCANIC ASH CONTINGENCY PLAN

TABLE OF CONTENTS

1.	Termino	logv

- 1.1 Areas of Contamination
- 1.2 Danger Areas
- 1.3 Phases of an Event

2. Pre-eruption phase

- 2.1 General
- 2.2 Originating ACC Actions
- 2.3 Adjacent ACC Actions
- 2.4 ATFM Unit Actions

3. Start of eruption phase

- 3.1 General
- 3.2 Originating ACC Actions
- 3.3 Adjacent ACC Actions
- 3.4 ATFM Unit Actions

4. On-going eruption phase

- 5. Recovery phase
- 6. Air traffic services procedures
- 7. Air traffic flow management procedures

n
n

APPENDIX B Anticipated flight crew issues when encountering volcanic ash

APPENDIX C Communication and dissemination of pilots' reports of volcanic activity

APPENDIX D SIGMET and NOTAM examples during volcanic ash

1. TERMINOLOGY

1.1. Areas of Contamination

1.1.1. Information on areas of observed and/or forecast volcanic ash in the atmosphere is provided by means of appropriate MET messages in accordance with Annex 3 – *Meteorological Service for International Air Navigation*. ¹

1.2. Danger Areas

- 1.2.1. If it is considered that the volcanic event could pose a hazard to aviation, a danger area may be declared by NOTAM. However, this option should only be applied over and in the proximity of the volcanic source. Normally, clearances will not be issued through the danger area unless explicitly requested by the flight crew. In this context it should be noted that the final responsibility for aircraft safety rests with the flight crew. Therefore, the final decision regarding route, whether it will be to avoid or proceed through an area of volcanic activity, is the flight crew's responsibility. Wherever this document discusses the possible establishment of danger areas, States are not prevented from establishing restricted or prohibited areas over the sovereign territory of the State if considered necessary by the State concerned.
- 1.2.2. Although it is the prerogative of the Provider State to promulgate a danger area in airspace over the high seas, it should be recognized that restrictions to the freedom of flight over the high seas cannot be imposed in accordance with the United Nations Convention on the Law of the Sea (Montego Bay 1982).

1.3. Phases of An Event

1.3.1. The response to a volcanic event that affects air traffic has been divided into four distinct phases in this document: Pre-Eruption, Start of Eruption, On-going Eruption and Recovery Phases as follows:

Pre-Eruption Phase (when applicable): The initial response, "raising the alert", commences when a volcanic eruption is expected.

Appropriate AIS and MET messages may be issued in accordance with Annex 15 and Annex 3 respectively, and disseminated to affected aircraft in flight by the most expeditious means. It should be noted that, sometimes volcanoes erupt unexpectedly without any alert being raised; hence the pre-eruption phase may be omitted.

Start of Eruption Phase (when applicable): The start of eruption phase commences at the outbreak of the volcanic eruption and entrance of volcanic ash into the atmosphere and mainly pertains to aircraft in flight. Appropriate AIS and MET messages may be issued as appropriate in accordance with Annex 15 and Annex 3 respectively, and a danger area may be declared by NOTAM. Normally, clearances will not be issued through the danger area unless explicitly requested by the flight crew.

On-Going Eruption Phase: The on-going eruption phase commences with the issuance of the first Volcanic Ash Advisory (VAA) containing information on the extent and movement of the volcanic ash

¹ Principally this will include volcanic ash advisory messages (issued by volcanic ash advisory centres) and SIGMET information on volcanic ash (issued by meteorological watch offices).

² Depending on the State's regulation, the area may be established as a "danger area", "restricted area "or "prohibited area". Over the high seas only "danger area" may be established.

cloud following completion of the previous reactive responses. Appropriate AIS and MET messages may be issued as appropriate in accordance with Annex 15 and Annex 3, respectively.

Recovery Phase: The recovery phase commences with the issuance of the first VAA containing a statement that "NO VA EXP" (i.e. "no volcanic ash expected") which normally occurs when it is determined that no volcanic ash is expected in the atmosphere and the volcanic activity has reverted to its pre-eruption state.

Note: These descriptions are amplified in Chapter 3 of this document.

- 1.3.2. Although the four distinct phases herein describe actions to be undertaken during an actual volcanic event, they are based on a theoretical scenario. Actual eruptions may not always be distinct with respect to ATM actions to be undertaken. Similarly, an eruption may occur without any pre-eruptive activity, or may cease and restart more than once. Hence, the first observation may be the presence of an ash cloud which is already some distance away from the volcano. It is essential that the contingency planning prepares the ATM system for an appropriate response depending on the actual conditions. Therefore, the "Pre-Eruption Phase" and "Start of Eruption Phase" described in this document are annotated "when applicable" in order to provide for flexibility in the application of the contingency plan in those parts of the world with insufficient volcano monitoring and alerting.
- 1.3.3. Flight crews are required to report observations of volcanic activity by means of a special air-report (Special AIREP). Arrangements should be put in place to ensure that such information is transferred without delay to the appropriate aeronautical institutions responsible for subsequent action. The communication and dissemination of pilot reports on volcanic activity is described in Appendix C.

2. PRE-ERUPTION PHASE

2.1. General

- 2.1.1. Where flight operations are planned in areas that are susceptible to volcanic eruptions, ATS units may expect to receive from flight crews the ICAO Volcanic Activity Report (VAR) form (published in the *Procedures for Air Navigation Services Air Traffic Management* (PANS-ATM, Doc 4444, Appendix 1).
- 2.1.2. The focus of this phase is to gain early recognition of volcanic events. This phase is frequently characterised by a very limited availability of information on the potential extent and severity of the impending eruption. The priority is to ensure the continued safety of aircraft in flight; this requires promulgating information as a matter of urgency. Notwithstanding the potentially limited extent of information available, the pre-eruption phase actions described below should be carried out for every expected eruption.
- 2.1.3. The initial response, "raising the alert", commences when a volcanic eruption is expected. Initial awareness of the event may be by means of a Special AIREP/VAR and/or from information provided by meteorological or volcano-logical agencies. Arrangements in each State between designated volcano observatories, meteorological and air traffic management agencies should ensure that alerting information is provided expeditiously by the most appropriate means to provide continued safety of flight.
- 2.1.4. Emphasis is placed on raising awareness of the hazard and to protect aircraft in flight. The actions are based on well-prepared, well-exercised contingency plans and standard operating procedures. Aircraft are expected to clear or avoid the volcanic ash affected area based on standard operating procedures.

2.2. Originating ACC Actions (eruption expected in its own flight information region)

- 2.2.1. In the event of significant pre-eruption volcanic activity, which could pose a hazard to aviation, an area control centre (ACC)³, on receiving information of such an occurrence, should carry out the following:
 - a) ensure that appropriate AIS messages are originated in accordance with Annex 15.
 These must provide as precise information as is available regarding the activity of the volcano. It is imperative that this information is issued by the international NOTAM office and disseminated as soon as possible in accordance with the provisions of Annex 15;
 - b) when so required by the State, define an initial, precautionary danger area in accordance with established procedures. The size of the danger area should encompass a volume of airspace in accordance with the information available, aiming to avoid undue disruption of flight operations;
 - i. if no such procedures have been established, the danger area should be defined as a circle with a radius of xxx km (xx NM)⁴. The circle should be centred on the estimated or known location of the volcanic activity;
 - ii. although ATC would not normally initiate a clearance through a danger area, it will inform aircraft about the potential hazard and continue to provide normal services. It is the responsibility of the pilot-in-command to determine the safest course of action.
 - c) advise the associated MET service provider(s) in accordance with national/regional arrangements unless the initial notification originated from such provider(s), who will then inform the appropriate air traffic flow management (ATFM) units;
 - d) alert flights already within the area concerned and offer assistance to enable aircraft to exit the area in the most expeditious and appropriate manner. Flight crews should be provided with all necessary information required to make safe and efficient decisions in dealing with the hazards in the defined area. Aircraft that are close to the area should be offered assistance to remain clear of the area. Flights which would be expected to penetrate the area should be re-cleared onto routes that will keep them clear;
 - e) immediately notify other affected ACCs of the event and the location and dimensions of the area concerned. The ACC should also negotiate any re-routings necessary for flights already coordinated but still within adjacent Flight Information Regions (FIRs) and provide any information on potential implications on traffic flow and its capability to handle the expected traffic. It is also expected that adjacent ACCs will be asked to reroute flights not yet coordinated to keep them clear of the area. It should be noted that flight crews may make the decision not to completely avoid the area based on, for example, visual observations; and
 - f) implement flow management measures if necessary to maintain the required level of safety.

³ Where the term "ACC" is used throughout this document, it is intended to also include all ATS facilities.

⁴ The size of the area is to be agreed in the region concerned and should be based on local knowledge as regards the volcano concerned.

- Note 1. In order to assist staff in expediting the process of composing the AIS messages, a series of templates should be available for this stage of the volcanic activity.
- 2.2.2. In addition to sending the relevant AIS messages to the normal distribution list, it will be sent to the relevant meteorological facilities.

2.3. Adjacent ACC Actions

- 2.3.1. During the pre-eruption phase, ATC will not normally initiate clearances through a danger area; however, it will inform aircraft about the potential hazard and continue to provide normal services. Adjacent ACCs should take the following action to assist:
 - a) when advised, re-clear flights to which services are being provided and which will be affected by the area; and
 - b) unless otherwise instructed, continue normal operations and:
 - i. if one or more routes are affected by the area, suggest re-routings to the affected aircraft onto routes clear of the area; and
 - ii. maintain awareness of the affected area.

2.4. ATFM Unit Actions

2.4.1. The ATFM unit and the associated Volcanic Ash Advisory Centre (VAAC) will determine how their initial communications will take place on the basis of bilateral agreements. Upon reception of preliminary information on volcanic activity from the lead VAAC, the ATFM unit should initiate actions in accordance with its procedures to ensure exchange of information in order to support CDM between air navigation service providers (ANSPs), Meteorological Watch Offices (MWOs), VAACs and aircraft operators concerned.

3. START OF ERUPTION PHASE

3.1. General

- 3.1.1. This phase commences at the outbreak of a volcanic eruption, with volcanic ash being ejected into the atmosphere. The focus of the processes in this phase is to protect aircraft in flight and at aerodromes from the hazards of the eruption through the collection and use of relevant information.
- 3.1.2. In addition to relevant actions described under the pre-eruption phase, major activities of the start of eruption phase such as the issuance of relevant AIS and MET messages in accordance with Annex 15 and Annex 3, respectively and provision of information and assistance to airborne traffic. Danger areas will be declared via NOTAM, as appropriate. This phase will last until such time as the on-going eruption phase can be activated.

3.2. Originating ACC Actions (eruption in its own FIR)

- 3.2.1. The ACC providing services in the FIR within which the volcanic eruption takes place should inform flights about the existence, extent and forecast movement of volcanic ash and provide information useful for the safe and efficient conduct of flights.
- 3.2.2. If necessary, rerouting of traffic should commence immediately or may be in progress if the alerting time has been sufficient to facilitate activation of the pre-eruption phase. The ACC should

assist in rerouting aircraft around the danger area as expeditiously as possible. Adjacent ACCs should also take the danger area into account and give similar assistance to aircraft as early as possible.

- 3.2.3. During the start of eruption phase, although ATC will not normally initiate a clearance through a danger area, it will inform aircraft about the hazard and will continue to provide normal services. It is expected that aircraft will attempt to remain clear of the danger area. However, it is the responsibility of the pilot-in-command to determine the safest course of action.
- 3.2.4. During the start of eruption phase the ACC should:
 - a) ensure that a NOTAM is originated to define a danger area delineated cautiously so as to encompass a volume of airspace in accordance with the limited information available. In determining the area, information on upper winds should be taken into account, if available. The purpose is to ensure safety of flight in the absence of any prediction from a competent authority of the extent of contamination;
 - maintain close liaison with MET facilities, who should issue appropriate MET messages in accordance with Annex 3;
 - devise and update ATFM measures when necessary to ensure safety of flight operations, based on these forecasts and in cooperation with aircraft operators and the adjacent ACCs using the CDM process;
 - d) ensure that reported differences between published information and observations (pilot reports, airborne measurements, etc.) are forwarded as soon as possible to the appropriate authorities to ensure its dissemination to all concerned;
 - e) begin planning for the on-going eruption phase in conjunction with the aircraft operators, the appropriate ATFM unit and ACCs concerned; and
 - f) issue appropriate AIS messages in accordance with Annex 15. Significant reductions in intensity of volcanic activity should take place during this phase and the airspace no longer is contaminated by volcanic ash. Otherwise, begin CDM planning for the on-going eruption phase in conjunction with aircraft operators, the appropriate ATFM unit and the affected ACCs.

3.3. Adjacent ACC Actions

- 3.3.1. During the start of eruption phase, adjacent ACCs should take the following actions:
 - a) maintain a close liaison with the appropriate ATFM unit and the originating ACC to design, implement and keep up to date ATFM measures which will enable aircraft to ensure safety of flight operations;
 - the adjacent ACC, in cooperation with the originating ACC and aircraft operators, should impose as required additional tactical measures to those issued by the appropriate ATFM unit;
 - c) maintain awareness of the affected area; and
 - e) begin planning for the on-going eruption phase in conjunction with the aircraft operators, the appropriate ATFM unit and ACCs concerned.

3.4. ATFM Unit Actions

3.4.1. During the start of eruption phase, depending on the impact and/or extent of the volcanic ash, the appropriate ATFM unit should organise the exchange of latest information on the developments with the associated VAACs, ANSPs, MWOs and operators concerned in order to support CDM.

4. ON-GOING ERUPTION PHASE

- **4.1.** The on-going eruption phase commences with the issuance of the first volcanic ash advisory (VAA) by the lead VAAC which contains information on the extent and movement of the volcanic ash cloud in accordance with Annex 3 provisions.
- Note 2 Volcanic ash advisory information in graphical format (VAG) may also be issued by the VAAC, containing the same information as its text-based VAA equivalent.
- **4.2.** The VAA/VAG should be used to:
 - a) prepare appropriate AIS and MET messages in accordance with Annex 15 and Annex 3 provisions, respectively; and
 - b) plan and apply appropriate ATFM measures.
- **4.3.** The volcanic contamination may affect any combination of airspace; therefore, it is not possible to prescribe measures to be taken for all situations. Furthermore, it is not possible to detail the actions to be taken by any particular ACC. The following guidance therefore may prove useful during the on-going eruption phase but should not be considered mandatory or exhaustive:
 - a) ACCs affected by the movement of the volcanic ash should ensure that appropriate AIS messages are originated in accordance with Annex 15. ACCs concerned and the appropriate ATFM unit should continue to publish details on measures taken to ensure dissemination to all concerned;
 - depending on the impact and/or extent of the volcanic ash, the appropriate ATFM unit may take the initiative to organize teleconferences to exchange the latest information on the developments, in order to support CDM, with the VAACs, ANSPs and MWOs and operators concerned;
 - c) ACCs and ATFM units should be aware that for the purposes of flight planning, operators could treat the horizontal and vertical extent of the volcanic ash contaminated area to be over-flown as if it were mountainous terrain; and
 - d) any reported differences between published information and observations (pilot reports, airborne measurements, etc.) should be forwarded as soon as possible to the appropriate authorities (see Appendix C).

5. RECOVERY PHASE

- **5.1.** The recovery phase commences with the issuance of the first VAA/VAG containing a statement that "NO VA EXP" (i.e. "no volcanic ash expected") which normally occurs when it is determined that the volcanic activity has reverted to its pre-eruption state and the airspace is no longer affected by volcanic ash contamination. Consequently, appropriate AIS messages should be issued in accordance with Annex 15.
- **5.2.** ACCs and ATFM units should revert to normal operations as soon as practical.

6. AIR TRAFFIC CONTROL PROCEDURES

- **6.1.** If a volcanic ash cloud is reported or forecasted in the FIR for which the ATS unit is responsible, the following actions should be taken:
 - a) relay all pertinent information immediately to flight crews whose aircraft could be affected to ensure that they are aware of the ash cloud's position and levels affected;
 - b) request the intention of the flight crew and endeavour to accommodate requests for re-routing or level changes;
 - suggest appropriate re-routing to the flight crew to avoid an area of reported or forecast ash clouds; and
 - d) request a special air-report when the route of flight takes the aircraft into or near the forecast ash cloud and provide such special air-report to the appropriate agencies.
- Note 3.— The recommended escape manoeuvre for an aircraft which has encountered an ash cloud is to reverse its course and begin a descent if terrain permits.
- Note 4. The final authority as to the disposition of the aircraft, whether to avoid or proceed through a reported or forecast volcanic ash cloud, rests with the flight crew.
- **6.2.** When advised by the flight crew that the aircraft has inadvertently entered a volcanic ash cloud, the ATS unit should:
 - a) take such action applicable to an aircraft in an emergency situation; and
 - b) do not initiate modifications of route or level assigned unless requested by the flight crew or necessitated by airspace requirements or traffic conditions.
- Note 5.— General procedures to be applied when a pilot reports an emergency situation are contained in Procedures for Air Navigation Services Air Traffic Management (PANS-ATM, Doc 4444, Chapter 15, 15.1.1 and 15.1.2).
- Note 6.— Guidance material concerning the effect of volcanic ash and the impact of volcanic ash on aviation operational and support services is provided in Chapters 4 and 5 of the Manual on Volcanic Ash, Radioactive Material and Toxic Chemical Clouds (Doc 9691).

7. ATFM PROCEDURES

- **7.1.** Depending on the impact and/or extent of the volcanic ash and in order to support CDM, the appropriate ATFM unit should organize the exchange of the latest information on the developments with the associated VAACs, ANSPs, MWOs and operators concerned.
- **7.2.** The ATFM unit will apply ATFM measures on request of the ANSPs concerned. The measures should be reviewed and updated in accordance with updated information. Operators should also be advised to maintain watch for relevant AIS and MET messages for the area.

APPENDIX A

GENERAL CONSIDERATIONS DURING THE DEVELOPMENT OF AN ATM CONTINGENCY PLAN FOR VOLCANIC ASH

- 1. In a contingency plan relating to volcanic ash contamination, certain steps need to be taken to provide a coordinated and controlled response for dealing with an event of this nature. Responsibilities should be clearly defined to ATS personnel. The plan should also identify the officials who need to be contacted, the type of messages that are to be created, the proper distribution of the messages and how to conduct business.
- 2. ATS personnel need to be trained and be made aware of the potentially hazardous effects if an aircraft encounters a volcanic ash cloud. Some particular aspects include:
 - a) volcanic ash contamination may extend for hundreds, or even thousands of miles horizontally and reach the stratosphere vertically;
 - b) volcanic ash may block the pitot-static system of an aircraft, resulting in unreliable airspeed indications;
 - c) braking conditions at aerodromes where volcanic ash has recently been deposited on the runway will affect the braking ability of the aircraft. This is more pronounced on runways contaminated with wet ash. Flight crews and ATS personnel should be aware of the consequences of volcanic ash being ingested into the engines during landing and taxiing. For departure, it is recommended that pilots avoid operating in visible airborne ash; instead they should allow sufficient time for the particles to settle before initiating a take-off roll, in order to avoid ingestion of ash particles into the engine. In addition, the movement area to be used should be carefully swept before any engine is started;
 - volcanic ash may result in the failure or power loss of one or all engines of an aircraft; and
 - e) aerodromes with volcanic ash deposition may be declared unsafe for flight operations. This may have consequences for the ATM system.
- 4. The area control centre (ACC) in conjunction with ATFM units serves as the critical communication link between affected aircraft in flight and the providers of information during a volcanic eruption. During episodes of volcanic ash contamination within the FIR, the ACC has two major communication roles. First and most important is its ability to communicate directly with aircraft enroute which may encounter the volcanic ash. Based on the information provided in SIGMET information for volcanic ash and volcanic ash advisories (VAAs), and working with MWOs, ATS personnel should be able to advise the flight crew of which flight levels are affected by the volcanic ash and the forecast movement of the contamination. Through various communication means, ATS units have the capability to coordinate with the flight crew alternative routes which would keep the aircraft away from the volcanic ash cloud.
- 5. Similarly, through the origination of a NOTAM/ASHTAM for volcanic activity the ACC can disseminate information on the status and activity of a volcano even for pre-eruption increases in volcanic activity. NOTAM/ASHTAM and SIGMET, together with AIREPs, are critical to dispatchers for flight planning purposes. Operators need as much advance notification as possible on the status of a volcano for strategic planning of flights and the safety of the flying public. Dispatchers need to be in communication with flight crew enroute so that a coordinated decision can be made between the flight crew, the dispatcher and ATS regarding alternative routes that are available. The ACC should advise the ATFM unit concerning the availability of alternative routes. However, it cannot be presumed that an aircraft which is projected to encounter ash will be provided with the most desirable route to avoid the contamination. Other considerations have to be taken into account such as existing traffic levels on other

routes and the amount of fuel reserve available for flights which may have to be diverted to other routes to allow for the affected aircraft to divert.

- The NOTAM/ASHTAM for volcanic activity provides information on the status of 6. activity of a volcano when a change in its activity is, or is expected to be, of operational significance. They are originated by the ACC and issued through the respective international NOTAM office based on the information received from any one of the observing sources and/or advisory information provided by the associated VAAC. In addition to providing the status of activity of a volcano, the NOTAM/ASHTAM also provides information on the location, extent and movement of the ash contamination and the air routes and flight levels affected. NOTAM can also be used to limit access to the airspace affected by the volcanic ash. Complete guidance on the issuance of NOTAM and ASHTAM is provided in Annex 15 — Aeronautical Information Services. Included in Annex 15 is a volcano level of activity colour code chart. The colour code chart alert may be used to provide information on the status of the volcano, with "red" being the most severe, i.e. volcanic eruption in progress with an ash column/cloud reported above flight level 250, and "green" at the other extreme being volcanic activity considered to have ceased and volcano reverted to its normal pre-eruption state. It is very important that NOTAM for volcanic ash be cancelled and ASHTAM be updated as soon as the volcano has reverted to its normal pre-eruption status, no further eruptions are expected by volcanologists and no volcanic ash is detectable or reported within the FIR concerned.
- 7. It is essential that the procedures to be followed by ATS personnel during a volcanic eruption, as well as supporting services such as MET, AIS and ATFM, should be translated into local staff instructions (adjusted as necessary to take account of local circumstances). It is also essential that such local staff instructions form part of the basic training for all ATS, AIS, ATFM and MET personnel whose jobs would require them to take action in accordance with the procedures. Background information to assist the ACC or Flight Information Centre (FIC) in maintaining an awareness of the status of activity of volcanoes in their FIR(s) is provided in the monthly Scientific Event Alert Network Bulletin published by the United States Smithsonian Institution and sent free of charge to ACCs/FICs requesting it.

APPENDIX B

ANTICIPATED FLIGHT CREW ISSUES WHEN ENCOUNTERING VOLCANIC ASH

- 1. ATS personnel should be aware that flight crews will be immediately dealing with some or all of the following issues when they encounter volcanic ash:
 - a) smoke or dust appearing in the cockpit which may prompt the flight crew to don oxygen masks (could interfere with the clarity of voice communications);
 - b) acrid odour similar to electrical smoke;
 - c) multiple engine malfunctions, such as stalls, increasing exhaust gas temperature (EGT), torching, flameout, and thrust loss causing an immediate departure from assigned altitude;
 - d) on engine restart attempts, engines may accelerate to idle very slowly, especially at high altitudes (could result in inability to maintain altitude or Mach number);
 - e) at night, St. Elmo's fire/static discharges may be observed around the windshield, accompanied by a bright orange glow in the engine inlet(s);
 - f) possible loss of visibility due to cockpit windows becoming cracked or discoloured, due to the sandblast effect of the ash;
 - g) because of the abrasive effects of volcanic ash on windshields and landing lights, visibility for approach and landing may be markedly reduced. Forward visibility may be limited to that which is available through the side windows; and/or
 - h) sharp distinct shadows cast by landing lights as compared to the diffused shadows observed in clouds (this affects visual perception of objects outside the aircraft).
- 2. Simultaneously, ATS personnel can expect flight crews to be executing contingency procedures such as the following:
 - a) if possible, the flight crew may immediately reduce thrust to idle;
 - b) exit volcanic ash cloud as quickly as possible. The shortest distance/time out of the ash may require an immediate, descend and/or 180 degrees turn (if terrains permit);
 - c) don flight crew oxygen masks at 100 per cent (if required);
 - d) monitor airspeed and pitch attitude. If unreliable airspeed is suspected, or a complete loss of airspeed indication occurs (volcanic ash may block the pitot system), the flight crew will establish the appropriate pitch attitude;
 - e) land at the nearest suitable aerodrome; and
 - f) upon landing, thrust reversers may be used as lightly as feasible.

APPENDIX C

COMMUNICATION AND DISSEMINATION OF PILOT REPORTS OF VOLCANIC ACTIVITY

1. INTRODUCTION

- 1.1. ICAO Annex 3-Meteorological Service for International Air Navigation (paragraph 5.5, g and h) prescribes that volcanic ash clouds, volcanic eruptions and pre-eruption volcanic activity, when observed, shall be reported by all aircraft. The ICAO Procedures for Air Navigation Services Air Traffic Management (PANS-ATM, Doc 4444) contain detailed provisions on this special air report requirement in paragraphs 4.12.3 and 4.12.5, and the Volcanic Activity Report form in Appendix 1.
- 1.2. Experience has shown that reporting and sharing of information on volcanic ash encounters in accordance with the above mentioned provisions (in-flight and post-flight) varies across the world. The efficiency and quality of reporting currently depends heavily on regional characteristics and the level of regional integration. A high level of global harmonization is essential to achieve the desired level of implementation and consistency of the information.

2. PURPOSES OF VOLCANIC ASH REPORTING AND DATA COLLECTION

- 2.1. The main purposes for volcanic ash reporting and data collection are to:
 - a) locate the volcanic hazards;
 - b) notify immediately other aircraft (in-flight) about the hazard;
 - c) notify other interested parties: ANSPs (ATC, AIS, ATFM), VAACs, MWO, etc. to ensure the consistent production of appropriate information and warning products in accordance with existing provisions; and
 - d) analyse collected reports from the post-flight phase in order to:
 - identify areas of concern;
 - validate and improve volcanic ash forecasts;
 - improve existing procedures;
 - assist in defining better airworthiness requirements; and
 - share lessons learned, etc.

3. PHASE OF OPERATIONS

- 3.1. The roles and responsibilities of the participants in the collection, exchange and dissemination of the volcanic information are distinctly different in two distinct phases:
 - a) in-flight; and
 - b) post-flight.
- 3.2. The following section analyses these separately.

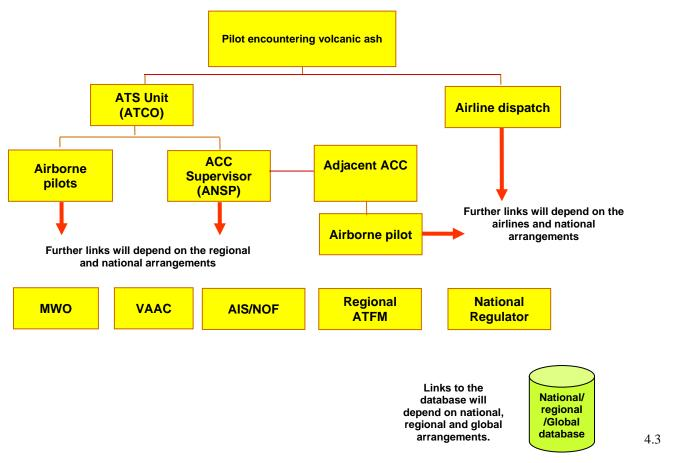
4. PARTICIPANTS IN THE REPORTING PROCESS, THEIR ROLES AND RESPONSIBILITIES

- 4.1. Identification of the participants as well as their roles and responsibilities in general, but specifically during the two different phases of operations, is an important element in improving collection, exchange and dissemination of volcanic information. The number of participants and their roles and responsibilities depends on the phase of operations (inflight, post-flight), their position in the information chain within one of these two phases and national/regional arrangements. One of the main issues regarding participants' roles and responsibilities is that each of them is, at one time or another, both a data/information provider and user of the information.
- 4.2. *In-Flight Phase*
- 4.2.1 Participants, Roles & Responsibilities:

Participants	Roles & Responsibilities		
Pilots, civil and/or military, observing and/or encountering volcanic activity	To provide as much detailed information as possible about the type, position, colour, smell, dimensions of the volcanic contamination, level and time of the observation and forward VAR Part I immediately to the ATS unit with which the pilot is in radiotelephony (R/T) communication. Record the information required for VAR Part II on the appropriate form as soon as possible after the observation or encounter and file the report via data link, if available.		
ATS unit receiving the information from the pilot encountering volcanic event	To ensure that information received by an air traffic controller from the pilot has been copied, clarified (if necessary), and disseminated to other pilots as well as to the ACC Supervisor. In addition, air traffic controllers could ask other pilots flying within the same area if they have observed any volcanic activity.		
ATS unit/ACC Supervisor (if applicable) or other Air Navigation Service Provider responsible person	To use all means of communication and available forms to ensure that the information received from the air traffic controller has been: - passed on to the associated Meteorological organizations in accordance with national/regional arrangements; - fully and immediately disseminated across the organization, in particular to adjacent sectors and the associated NOTAM Office (NOF); - passed on to the neighbouring sectors and ACCs (if necessary); - passed on to the regional ATFM centre if existing (e.g. CFMU in Europe); - passed on to the national/regional authority responsible for the handling of contingency situations.		
Neighbouring ANSPs (ACCs)	To ensure that information is provided to flight crews flying towards the area affected by the volcanic contamination; disseminated across the organization and the system prepared to cope with the possible changes of the traffic flows; and that the information is provided to the national authority responsible for the handling of contingency situations and passed on to the NOF and MWO as required.		
MET Watch Office	To use the information originated by flight crews and forwarded by the ATS unit, in accordance with Annex 3.		
VAAC	To use the information originated by flight crews, MWOs and other competent sources in accordance with Annex 3		
AIS / NOF	To publish appropriate AIS messages in accordance with Annex 15		
ATFM unit or centre (if existing)	To ensure that information received is stored and made available for information to all partners in its area of responsibility (ANSPs, airlines, VAAC, MET etc.). As part of the daily activity, coordinate ATFM measures with ACCs concerned.		

4.2.2 In-flight reporting – Sample Flow Chart of the volcanic ash information

4.2.2.1 The chart below is a graphical representation of a possible path of the in-flight volcanic ash information and may differ between regions depending on regional arrangements. It also gives the position of the volcanic ash participants in the reporting chain. The flow chart is not exhaustive and the path of the information can be extended and new participants could be added depending of the national and regional requirements:



Post-Flight Operations Roles & Responsibilities and order of reporting

Participants	Roles & Responsibilities		
Civil and/or military pilots/airlines having observed or encountered an eruption or volcanic contamination	To file the volcanic ash report with as much detailed information as possible about the volcanic activity and/or encounter (position, colour, smell, dimensions, FL, time of observation, impact on the flight, etc.). Ensure that the VAR is filed and transmitted to the relevant recipients as soon as possible after landing (if not filed via data link already during the flight). Make an entry into the Aircraft Maintenance Log (AML) in case of an actual or suspected encounter with volcanic contamination.		
ANSP	To provide a summary report of effects of the volcanic activity that affected its operations at least once per day to the national authority with as much detailed information as possible about the number of encounters, impact on air traffic management, etc.).		
AOC Maintenance - Post flight Inspection	To report about the observation of the aircraft surfaces, engine, etc., and to provide the information to the national, regional or global central data repository, where applicable.		

Investigation authority	All aeronautical service providers (including operators, ANSPs, airports, etc.) shall investigate the effects of a volcanic activity, analyse the information, search for conclusions, and report the investigation results and relevant information to the national supervisory authority and any central data repository.
National Authority	To handle the national central data repository and report to the regional/global central data repository if any. To analyse reports from its aeronautical service providers and take action as appropriate.
Regional Central Data Repository	To collect the national data and make them available to interested stakeholders under agreed conditions.
MWO	To use the national and regional information coming from national and regional central data repositories.
VAAC	To use the information originated by flight crews, and other competent sources to: a) validate its products accordingly and; b) improve the forecast.
Global Data Repository (and research institutes - where appropriate)	To analyse the information stored in the regional central data repository and provide the research outcomes for lessons learnt process.
Knowledge management (e.g. SKYbrary)	To use the post-flight lessons learnt and disseminate them to interested stakeholders.
ICAO	To review/revise ATM volcanic ash contingency plans.

4.4 Tools for presenting and sharing the volcanic ash information

- 4.4.1 To report, transmit and disseminate the volcanic ash encounter information, different types of tools can be used. The list below is provided to give ideas as to what tools can be used. It could also be split into regulatory and general information tools. At any case, it is not an exhaustive list and can be updated with new elements depending on regional experiences.
 - a) Radiotelephony and Data link Communications;
 - b) VAR;
 - c) NOTAM/ASHTAM;
 - d) SIGMET;
 - e) VAA/VAG;
 - f) Central data repository e.g. CFMU Network Operations Portal (NOP);
 - g) Centralized web based sites with the regularly updated information and maps e.g. http://www.eurocontrol.int/
 - h) Teleconferences;
 - i) Periodic Bulletins with the set of information defined by the data providers and data users; e.g. Smithsonian Institution Weekly Bulletin; and/or
 - j) Centralized internet-based sites for the sharing of lessons learnt (Knowledge management e.g. SKYbrary http://www.skybrary.aero/index.php/Main_Page).

APPENDIX D

SIGMET and NOTAM EXAMPLES DURING VOLCANIC ASH

Volcanic Ash (VA) Cloud (CLD) in Kuwait FIR

WVKW31 OKBK 030900

OKBK SIGMET 1 VALID 030900/031500 OKBK-

OKAC KUWAIT FIR VA CLD OBS AT 0840Z W OF E48 FL180/320 MOV E 45KT NC FCST1500Z VA CLD APRX E OF E4730=

Cancellation SIGMET as volcanic ash cloud exits Kuwait FIR into Tehran FIR (sooner than expected)

WVKW31 OKBK 031400

OKBK SIGMET 2 VALID 031400/031500 OKBK-

OKAC KUWAIT FIR CNL SIGMET 1 030900/031500 VA MOV TO OIIX FIR=

VA CLD in Cairo FIR

WVEG31 HECA 030900

HECA SIGMET 1 VALID 030900/031500 HECA-

HECC CAIRO FIR VA CLD OBS AT 0840Z N OF LINE N3140 E2510 - N29 E30 W OF LINE N3150 E3359 - N29 E30 FL100/290 MOV SE 35KT NC FCST1500Z VA CLD APRX N OF LINE N3140 E2510 - N2806 E3435=

Cancellation SIGMET as volcanic ash cloud exits Cairo FIR into Jeddah FIR (sooner than expected)

WVEG31 HECA 031330

HECA SIGMET 2 VALID 031330/031500 HECA-

HECC CAIRO FIR CNL SIGMET 1 030900/031500 VA MOV TO OEJD FIR=

Example NOTAM based on SIGMET issued for Cairo FIR

- Q) HECC/QWWXX/IV/NBO/W/100/290/999
- A) HECC B) 1311030900 C) 1311031500
- E) ATM AND ACFT TAKE NECESSARY ACTION DUE TO VOLCANIC ASH AREA OF HIGH/MEDIUM CONTAMINATION (FROM VOLCANO ETNA 211060, 37.734N 015.004E) AS FOLLOWS:

 $3400N\ 2410E - 3140N\ 2510E - 2900N\ 3000E - 3150N\ 3359E - 3330N\ 3000E - 3400N\ 2710E - 3400N\ 2410E$ F) FL100 G) FL290

Special Air-Reports on Volcanic Ash

Special air-reports on volcanic ash sent to ACCs should then be sent via AFTN to the relevant Meteorological Watch Office (MWO) which is forwarded to the relevant Volcanic Ash Advisory Centre (VAAC) – for MID Region that is VAAC Toulouse.

SPECIAL AIREP \square ACC \square MWO \square VAAC

Pilots should use the special air-reports format on volcanic ash as at Table A4-1 in Appendix 4 of ICAO Annex 3.

Status of Contingency Agreements in the MID Region

STATE	СО	RRESPONDING STATES	S	REMARKS*
BAHRAIN	⊠ IRAN ⊠ KUWAIT	⊠ QATAR ⊠ SAUDI ARABIA	⊠ UAE	Completed
EGYPT	⊠ GREECE ⊠ JORDAN	⊠ LYBIA ⊠ CYPRUS	⊠ SAUDI ARABIA ⊠ SUDAN	Completed
IRAN	☑ ARMENIA☐ AZERBAIJAN☐ TURKMENISTAN☐ AFGHANISTAN	⊠ BAHRAIN ⊠ IRAQ □ KUWAIT ⊠ OMAN	⊠ PAKISTAN ⊠ TURKEY ⊠ UAE	7/11
IRAQ	⊠ IRAN □ JORDAN	□ KUWAIT □ SAUDI ARABIA	□ SYRIA □ TURKEY	1/6
JORDAN	⊠ EGYPT □ IRAQ	□ ISRAEL ⊠ SAUDI ARABIA	□ SYRIA	2/5
KUWAIT	⊠ BAHRAIN □ IRAN	□ IRAQ	⊠ SAUDI ARABIA	2/4
LEBANON	□ CYPRUS	\square SYRIA		0/2
LIBYA	□ ALGERIA □ CHAD ⊠ EGYPT	□ MALTA □ NIGER	□ SUDAN □ TUNIS	1/7
OMAN	□ INDIA ⊠ IRAN	□ PAKISTAN □ SAUDI ARABIA	⊠ UAE ⊠ YEMEN	3/6
QATAR	⊠ BAHRAIN	□ SAUDI ARABIA	⊠ UAE	2/3
SAUDI ARABIA	☑ BAHRAIN☑ EGYPT☐ ERITREA☐ IRAQ	⊠ JORDAN ⊠ KUWAIT □ OMAN □ QATAR	□ SUDAN ⊠ UAE □ YEMEN	5/11
SUDAN	☐ CENTRAL AFRICAN☐ CHAD☐ EGYPT	□ ERITREA □ ETHIOPIA □ LIBYA	□ SAUDI ARABIA □ SOUTH SUDAN	1/8
SYRIA	□ IRAQ □ JORDAN	□ LEBANON □ CYPRUS	□ TURKEY	0/5
UAE	⊠ BAHRAIN ⊠IRAN	⊠ OMAN □ QATAR	⊠ SAUDI ARABIA	4/5
YEMEN	□ DJIBOUTI □ ERITREA □ ETHIOPIA	□ INDIA ⊠ OMAN □ SAUDI ARABIA	□ SOMALIA	1/7

[☑] Agreement Signed ☐ Agreement NOT Signed *Signed Agreements / Total No. of required Agreements