

#### ICAO Middle East Region

RVSM Height Keeping Performance (Monitoring Methods) (WEBINAR)

04 November 2020



### **RVSM Height Keeping Performance**

- Introduction
- Monitoring Objectives
- Monitoring Methods
  - GPS-based Monitoring Units (GMUs),
  - Height Measuring Units (HMUs),
  - Aircraft Geometric Height Measurement Element (AGHME),
  - Automatic Dependent Surveillance Broadcast (ADS-B)
- Ground-Based Height Monitoring Systems Locations

MIDRMA MIDLE EAST REGIONAL MONITORING AGENCY الوكالة الإقليمية لرصد الدركة الجوية للبنب من الأورب حط

#### Introduction & Monitoring Objectives

MIDRMA MIDDLE EAST REGIONAL MONITORING AGENCY ILESLIE ILELASE LOCE ILECT

Monitoring aircraft height-keeping performance consists of collection of necessary data using specialized systems. The Altimetry System Error (ASE) process, is determined by comparing the identified true height of the aircraft and the true height of the barometric pressure surface associated with the altimetry measurement.

#### The objectives of monitoring are two;

- To ensure the continued safe use of the RVSM.
- To ensure that individual operators and aircraft comply with applicable RVSM requirements, as per ICAO Annex 6 Part 1.

### Monitoring Methods GMUs

#### MIDRMA MIDLE EAST REGIONAL MONITORING AGENCY ILLIAL LOCK

#### 1. GPS-based Monitoring Units (GMUs),

• The GMU is a special-purpose data collection system carried aboard an aircraft for one flight, during which the unit collects Global Positioning System pseudo-ranges. Post-flight processing of these data ensures estimates of aircraft geometric height which are of sufficient accuracy to permit estimation of relevant height-keeping performance parameters. In parallel, the current-generation GMU also collects secondary surveillance radar Mode C data, which also contributes to parameter estimation.

## Monitoring Methods Generations of GMUs

MIDRMA MIDDLE EAST REGIONAL MONITORING AGENCY ILESILIS ILESIL

4

E2GMU 2013





#### GMU 1995/1996

### GMU has been in use since 1996

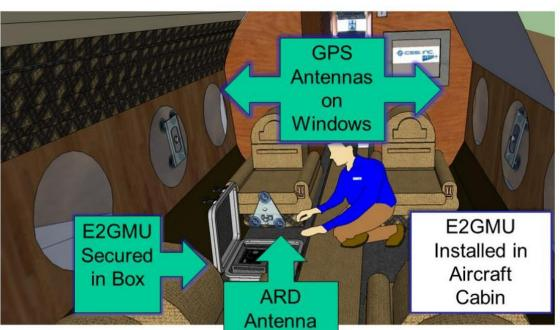
E2GMU

EGMU 2003

### Monitoring Methods GMUs

MIDR MA MIDDLE EAST REGIONAL MONITORING AGENCY ILESILE ILE ILESI





## Monitoring Methods HMUs & AGHME

#### MIDRMA MIDDLE EAST REGIONAL MONITORING AGENCY ILEQUES ILEQUES LOCE

#### 2.1 Height Measuring Units (HMUs)

Ground-based monitoring units are stationary stations installed at fixed locations. These systems can compute Altimetry System Error (ASE) for all aircraft flying over their operational coverage's. Ground-based systems can give repetitive measurements over a period of time, which allow RMAs to discover undesirable patterns or trends.

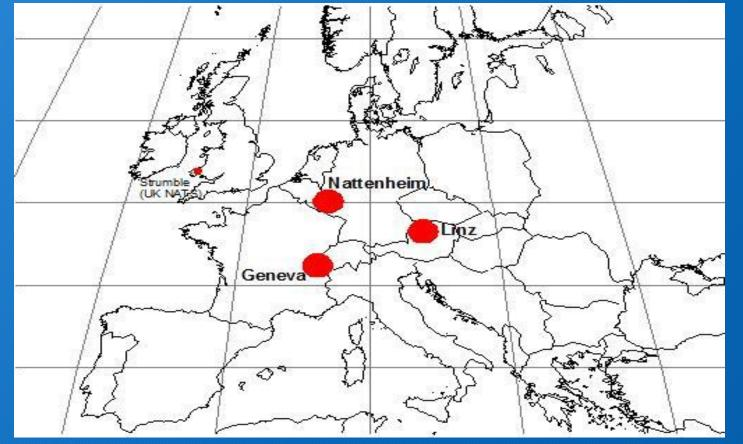
#### **2.2 Aircraft Geometric Height Measurement Element (AGHME)**

• The FAA has developed its own ground based monitoring system called (AGHME) that works on similar principles to the HMU but in different design. Data sharing between Euro-Control and FAA indicates that similar results are obtained for aircraft that have been monitored by both the HMU and AGHME systems.

### **EUR Region HMUs Locations**

MIDRMA MIDLE EAST REGIONAL MONITORING AGENCY ILEBLE ILEBLAGE LOCE ILEBLE ILEBLAGE LOCE ILEGALE ILEGALE

#### 1. EUR RMA HMUs; Three HMUs are stationed in the Euro RMA Region



- Linz in Austria 48°12'08"N,
  014°17'35"E (near LNZ VOR)
- Nattenheim in Germany -49°56'45"N, 006°33'25"E (near NTM VOR)
- Geneva in Switzerland -46°21'49"N, 005°55'34"E (near GVA VOR)

#### HMU radius of operation

- Linz 30 nm
- Nattenheim 45 nm
- Geneva 45 nm

#### NATCMA HMU Locations

MIDRMA MIDDLE EAST REGIONAL MONITORING AGENCY ILEQUE ILEGUES LOCE LOCE





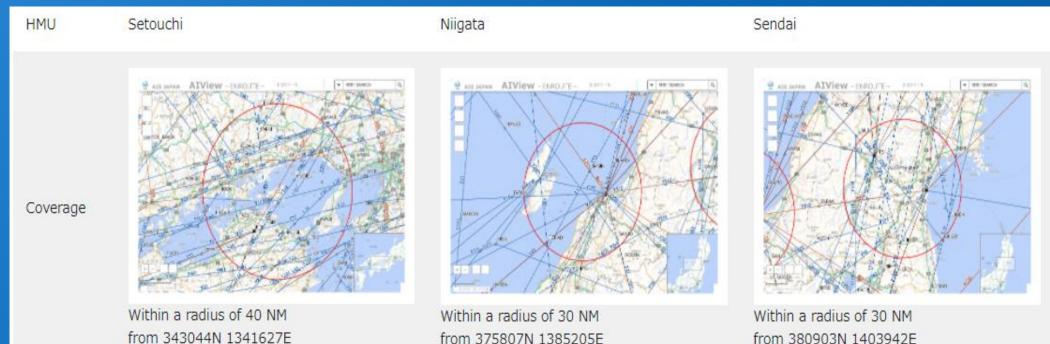
2. The North Atlantic Central Monitoring Agency (NATCMA) is responsible for 1 HMU which is located at Strumble (Wales) U.K.

### JASMA HMUs Locations

MIDRMA MIDLE EAST REGIONAL MONITORING AGENCY ILESLIE ILEGUASE LOCE ILESLIE ILESLIE ILEGUASE LOCE ILESLIE ILESLIE

# 9

## **3.** JASMA - Setouchi (343044N 1341627E), Niigata (375807N 1385205E), and Sendai (380903N 1403942E)



### NAARMO AGHME Location

# 10

AGHME Network for Aircraft RVSM Monitoring (Aircraft Geometric Height Measurement Element) \*MODE S required\* https://www.faa.gov/air\_traffic/separation\_standards/aghme/locations/



 Aircraft Geometric Height Measurement Element (AGHME) - NAARMO -Atlantic City, Wichita, Cleveland, and Phoenix (United States); Ottawa and Lethbridge (Canada)



### Monitoring Methods AHMS

MIDRMA MIDLE EAST REGIONAL MONITORING AGENCY ILEZLE ILELASE LOCE ILECT

Automatic Dependent Surveillance Broadcast (ADS-B) Height Monitoring Systems (AHMS) use ADS-B receivers to obtain geometric height data from ADS-B equipped aircraft. To use this method requires the aircraft to be ADS-B equipped and for the aircraft to fly in a region where ADS-B monitoring is performed.

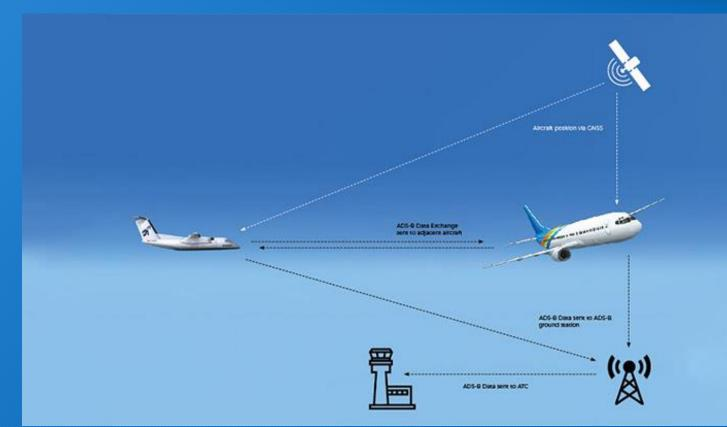
### Monitoring Methods **AHMS**

AHMS - A means by aircraft,

DRMA

MIDDLE EAST REGIONAL MONITORING AGENCY الوحالة الإقليمية لرصد الحرحة الجوية \_رق الأوبيت

which aerodrome vehicles and other objects can automatically transmit and/or receive data such as identification, position, altitude and additional data, as appropriate, in a broadcast mode via a data link.



12

#### Thank You

MIDRMA MIDLE EAST REGIONAL MONITORING AGENCY الوكالة الإقليمية لرصد الحركة الجوية لليف رو الأوري



## End