



LATVIAN AIS FUNCTIONAL SYSTEM CHANGES TO MEET AIM/SWIM NEEDS

Interregional EUR/MID PANS AIM Workshop

(Paris, France, 10-12 July 2018)

Dr. Vadim Tumarkin Head of AIS Latvijas Gaisa Satiksme vadims.tumarkins@lgs.lv

MAIN TECHNICAL CHANGES

The latest amendments to Annex 15 and the new PANS-AIM document propose the following main technical changes:

Digital data sets. The full move into **an automated data-centric environment** requires the introduction of digital data sets. Providing the data in digital form represents a paradigm shift in the way information is handled along its life cycle.

This is an important step forward in the implementation of AIM under the all-embracing SWIM principles.

Aeronautical information product. The term aeronautical information product has been introduced to compile all the AIS deliverables to be provided in either digital data sets or as a standardized presentation in either paper or electronic form.

Data quality requirements. Whilst the industry standards (EUROCAE ED76A / RTCA DO200B) require seven characteristics of data quality (accuracy, resolution, integrity, timeliness, completeness, traceability and format), Annex 15 currently only includes three characteristics (accuracy, resolution and integrity).

The proposed amendment aims to solve this inconsistency by updating the data quality definition, adding four additional definitions of the data quality characteristics and updating the provisions to include the new quality characteristics.

AUTOMATED DATA-CENTRIC ENVIRONMENT

- The technical component of the amendment 40 to Annex 15 incorporates the AIM focus into Annex 15 which includes the scope, role and functions of AIM, the products and services within an AIM environment and the associated update mechanisms.
- The amendment generally encourages the transition from a product-centric AIS to the broader concept of a data-centric and service-oriented management of the aeronautical information.

November 2017 EUR ANP, Volume III PART I - General Planning Aspects (GEN)......I-1 Table GEN III-1 - Implementation Indicator(s) for each ASBU Block 0 Module......I-3 Appendix A – Sample Template for Air Navigation Report Form (ANRF) Appendix B - Main Planning Table Template PART II – Air Navigation System/ASBU ImplementationII-1 Figure ANS-ASBU III-EUR-1 - 2016 ASBU Monitoring Reporting of ICAO EUR States......II-3 Table ASBU- EUR-B0-AMET......II-13 - II-16 Table ASBU-III-EUR-2 - EUR Region Implementation Status of Block 1 Module Elements.......II-31 Table ASBU-III-EUR-3 - EUR Region Implementation Status of Block 2 Module Elements.......II-35 Table ASBU-III-EUR-4 - EUR Region Implementation Status of Block 3 Module Elements......II-36 PART III - Air Navigation System/Regional Aviation System Improvement (RASI) Implementation III-1

TABLE ASBU-EUR-B0-DATM 3-1 Provision of AIS/AIM products and services based on the Integrated Aeronautical Information Database (IAID)

Requirement for the implementation and designation of the authoritative IAID

Notes: The IAID of a State is a single access point for one or more databases (AIS, Terrain, Obstacles, AMDB, etc.). The information related to the designation of the authoritative IAID should be published in the AIP (GEN 3.1)

Requirement for an IAID driven eAIP production

Note — AIP production includes, production of AIP, AIP Amendments and AIP Supplements

- Requirement for an IAID driven NOTAM production
- Requirement for an IAID driven SNOWTAM production
- Requirement for an IAID driven PIB production
- Requirement for Charting systems to be interoperable with the IAID
- Requirement for Procedure design systems to be interoperable with the IAID

Note — full implementation includes the use of the IAID for the design of the procedures and for the storage of the encoded procedures in the IAID

Requirement for ATS systems to be interoperable with the IAID

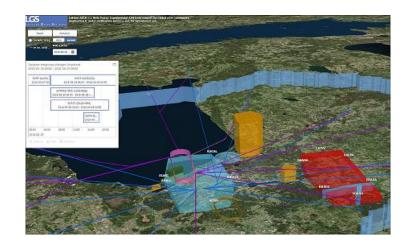
-arium

A place associated with a specified thing. A device associated with a specified function.

AIM - arium



AUTOMATED DATA-CENTRIC ENVIRONMENT



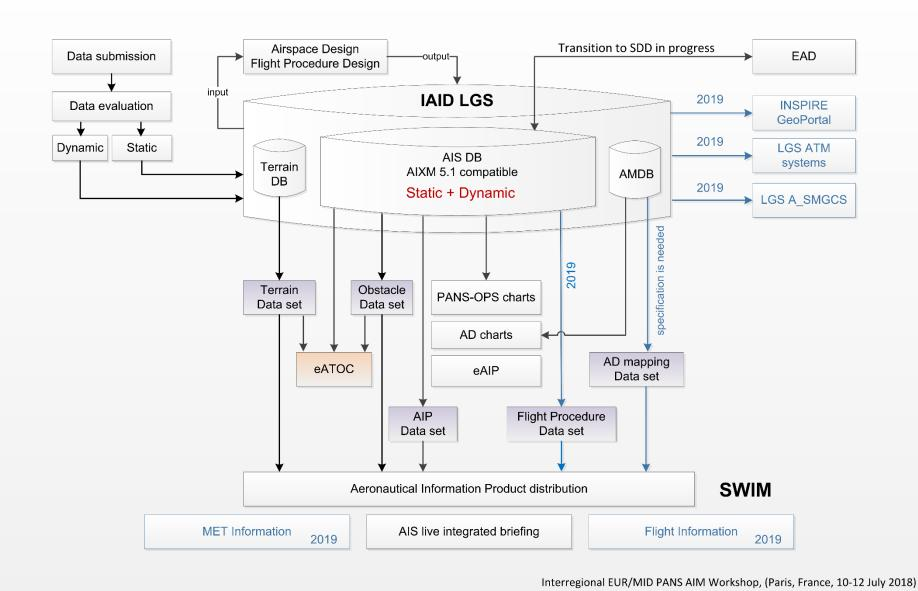
AIM-arium in a glance

AIM-arium has been developed to support the transition from AIS to AIM environments and to enable the digital exchange of aeronautical data and information on a worldwide basis;

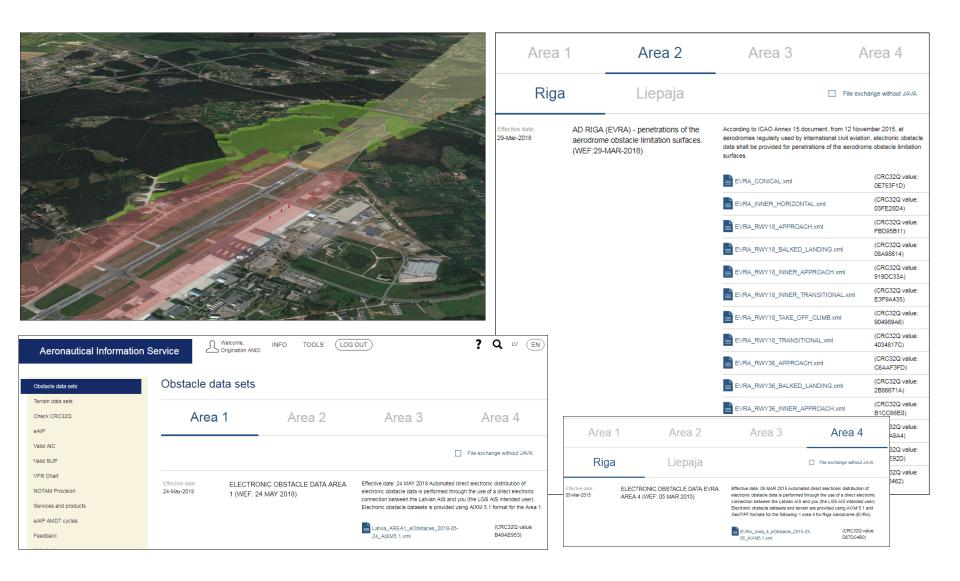
- AIM-arium is the automated data-centric environment oriented for the introduction of digital data sets;
- AIM-arium represents the data in digital form and handles it along its life cycle;
- AIM-arium realize the dynamic and integrated management of aeronautical information through the provision and exchange of quality-assured digital aeronautical data in collaboration with all parties;
- AIM-arium makes available more performance oriented digital aeronautical data provision for all interested parties;
- AIM-arium uses data presented in globally approved AIXM 5.1 format and GIS technologies to facilitate digital data portrayal.

AIM-arium is a logical and important step forward in the implementation of AIM under the all-embracing SWIM principles.

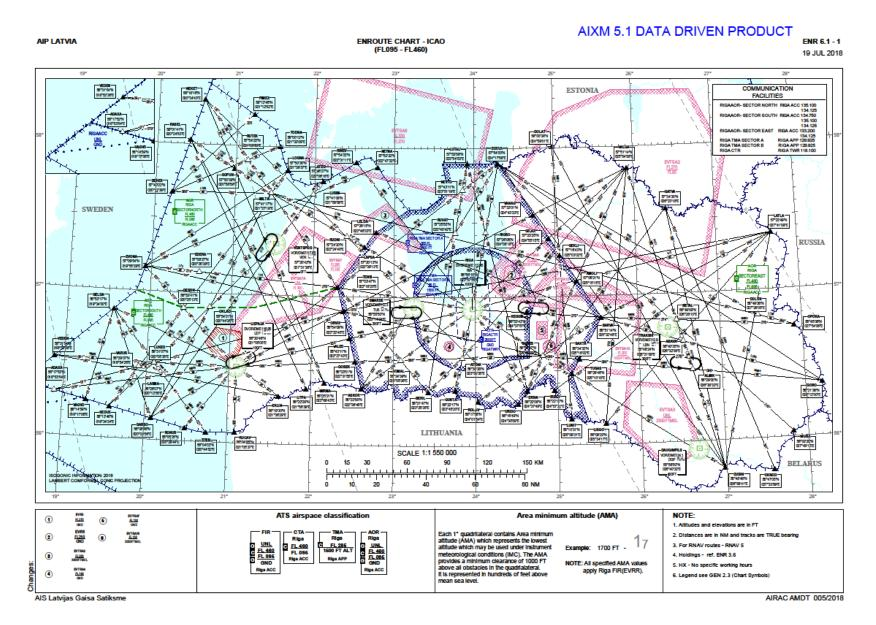
LATVIAN AIS/AIM FUNCTIONAL SYSTEM



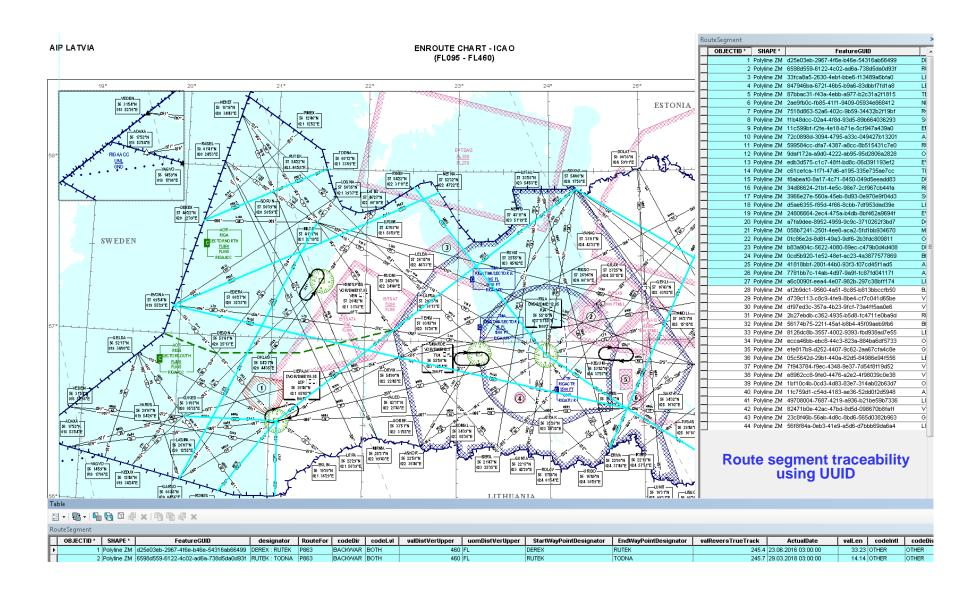
DATA-CENTRIC ENVIRONMENT FOR eTOD PROVISION




DATA-CENTRIC ENVIRONMENT FOR CHARTING




DATA-CENTRIC ENVIRONMENT FOR QUALITY ASSURANCE





STATE DATA-CENTRIC ENVIRONMENT FOR AISP - INDUSTRY COLLABORATION



SID CHART' PROCEDURES

AIP LATVIA EVRA AD 2.24.7-7 19 JUL 2018 SID – ICAO CHART

LGS IAIM DB designators and UUID: AMOLI 2G b518aa5e-ecaf-40c2-a372-25c63e484221

ERIVA 5G ab84fb21-536b-44e7-9f80-6e96d998f62d

SAKTA 5G 6df31c3a-6553-4708-bae8-1e230aed3518

SOKVA 6G f2b5ce1c-1ca3-4e37-a74e-cfc1e5043d5f

TUSAS 6G 93733476-7639-431b-92fc-7460ed2fb119

VANAG 6G 81ebbd85-e2cb-48ef-8bde-8b9c8237e4bc

Procedure developer: LGS FPD unit. Chart produser: LGS AIS.

Contacts SJSC "Latvijas gaisa satiksme" Aeronautical Information Service Airport "Riga"

Airport "Riga" Muzeju street 3, "Riga" Airport, Marupe region, LV-1053, Latvia. AIS Phone: +371 67 300664

Fax: +371 67 300660 E-mail: <u>ais@lgs.lv</u>

POSSIBLE TRACEABILITY BRIDGE



STAR CHART' PROCEDURES

AIP LATVIA EVRA AD 2.24.9-7 19 JUL 2018 STAR – ICAO CHART

LGS IAIM DB designators and UUID: AMOLI 2C 4e1f6709-d11a-40ed-8584-4770d16ef3f0

BARVA 6C 7d6cd0e4-bc4b-44be-b21c-1ee6cba60a79

ERIVA 3C dcbbd3d7-46e1-436c-9e35-65450899538a

LUTAL 5C f2b5ce1c-1ca3-4e37-a74e-cfc1e5043d5f

SOKVA 7C

527d7e04-e074-418e-975b-c127db80288f

bcdbbd2e-abe6-493d-b084-742b16c7967d

ba43c87d-1d31-4a9d-a229-dfbdcba0f686

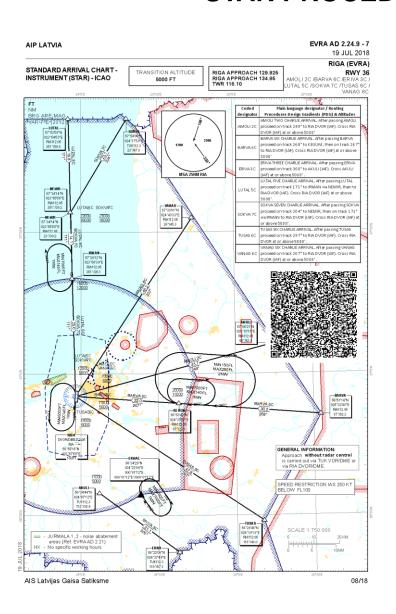
Procedure developer: LGS FPD unit. Chart produser: LGS AIS.

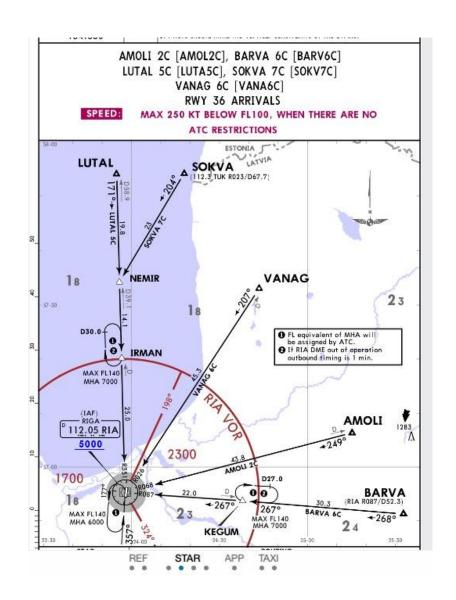
Contacts SJSC "Latvijas gaisa satiksme" Aeronautical Information Service Airport "Riga"

Muzeju Street 3, "Riga" Airport, Marupe region, LV-1053, Latvia. AIS Phone: +371 67 300664

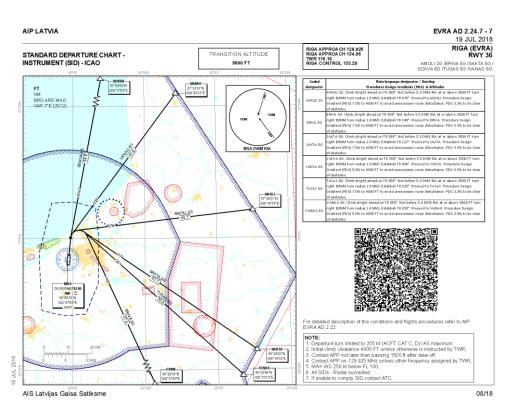
Fax: +371 67 300660 E-mail: <u>ais@lgs.lv</u>

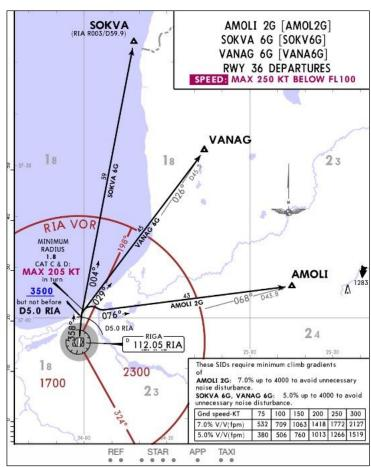
STAR PROCEDURES UUID TRACEABILITY





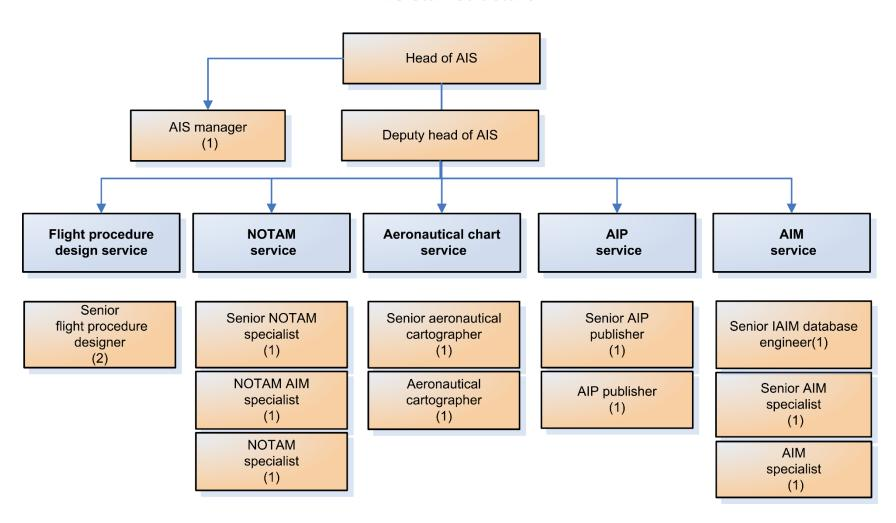
SID PROCEDURES UUID TRACEABILITY







HUMAN RESOURCES INVOLVED

AIS staff structure



ADVANCED COMPETENCE ASSURANCE





No	Name, Surname	Position	AIXM 5.1 Basic	AIXM 5.1 Advanced
1	Teodors Polurezovs	Senior IAIM Database Engineer	(31.0304.04).14	(20-24).04.15
2	Sergejs Sņegovs	Senior AIM Specialist	(31.0304.04).14	(20-24).04.15
3	Mārtiņš Plūme	Senior Flight Procedure Designer	(29.0903.10).14	(20-24).04.15
4	Gvido Pētersons	Senior Aeronautical Cartographer	(29.0903.10).14	(18-22).04.16
5	Irina Kuzmina	Senior AIP Specialist	(21-25).09.15	2019
6	Pēteris Vasiljevs	Senior Flight Procedure Designer	(05-09).12.16	2019
7	Svetlana Vorožcova	Senior NOTAM Specialist	(05-09).12.16	2019
8	Vadims Tumarkins	Head of AIS	(05-09).12.16	2019
9	Jana Jaskeviča	AIP Specialist	(05-09).12.16	2019
10	Didzis Dobelis	AIM Specialist		
11	Kaspars Šmaukstelis	Aeronautical Cartographer	(10-14).09.18	
12	Dmitrijs Gļinkins	NOTAM AIM Specialist		

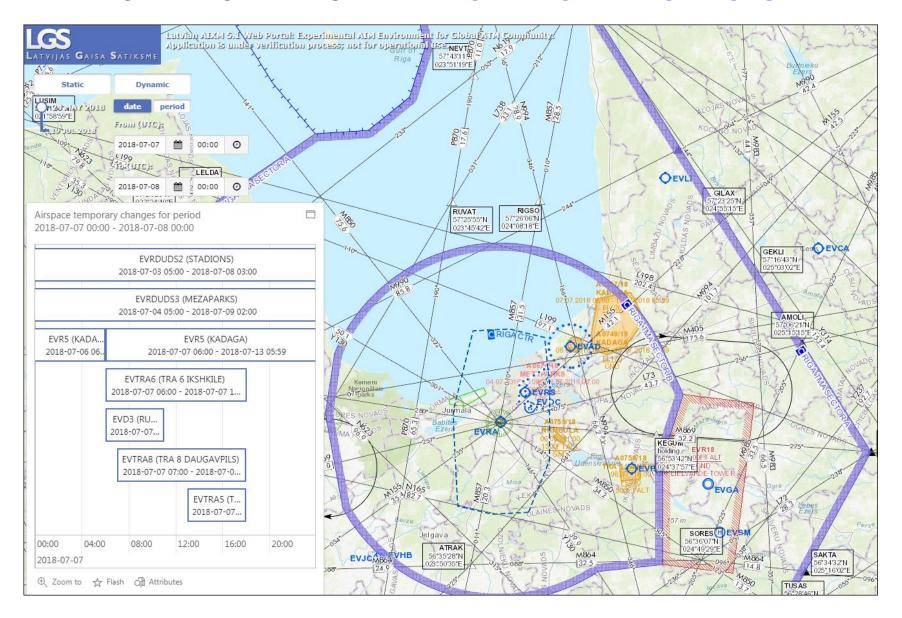


AIM SOLUTIONS FOR ATM NEEDS

Prior to taking over an operating position, a controller should:

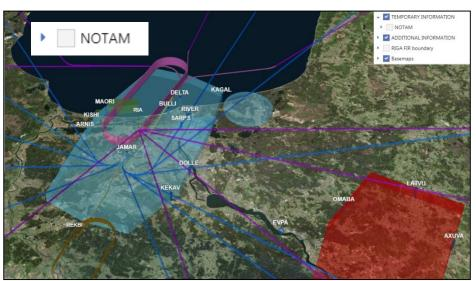
- a) ensure that he has a full understanding of the air traffic situation including an awareness of clearances issued but not yet acted upon and any developing situation requiring early attention;
- b) familiarize himself with the serviceability of all equipment under his charge and liable to be used during his tour of duty (e.g. radar, radio, approach aids, telephone lines and aerodrome lighting);
- obtain all relevant information and familiarize himself with the meteorological situation and trends for his tour of duty and where practicable get a personal briefing from a meteorological office;
- d) ensure he is fully conversant with the latest promulgated orders, instructions, notices and information, particularly with reference to the serviceability of aerodromes and other air navigation facilities.

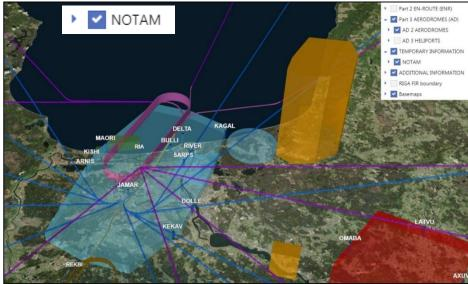
DATA-CENTRIC ENVIRONMENT FOR INFORMATION ACTUALITY



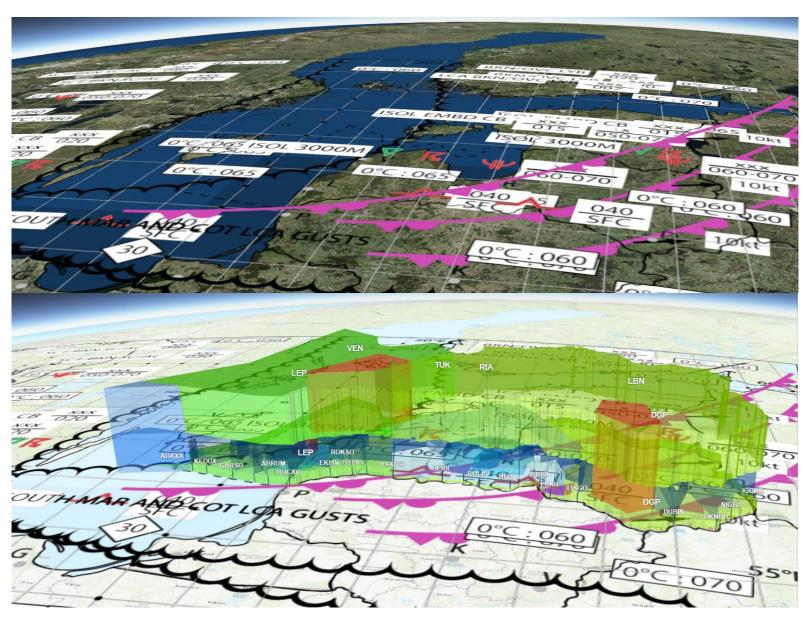
DATA-CENTRIC ENVIRONMENT FOR INFORMATION UNDERSTANDING







DATA-CENTRIC ENVIRONMENT FOR INFORMATION MERGING







MANY THANKS FOR YOUR ATTENTION Questions, please

Vadims Tumarkins Head of AIS Latvijas Gaisa Satiksme vadims.tumarkins@lgs.lv