International Civil Aviation Organization

MIDANPIRG Air Traffic Management Sub-Group

Fourth Meeting (ATM SG/4) (Amman, Jordan, 29 April – 3 May 2018)

Agenda Item 4: MID Region ATS Route Network

MID ROUTE DEVELOPMENT WORKING GROUP ACTIVITIES

(Presented by AACO and IATA)

SUMMARY

This paper presents summary of MID Route Development Working Group (MID RDWG) since the ATM SG/3 meeting and proposes a revised version of MID route Catalogue for the meeting review.

Action by the meeting is at paragraph 3.

REFERENCES

- MIDANPIRG/16 Report
- MIDANPIRG ATM SG/3 Report
- RDWG/1 Report

1. Introduction

- 1.1 The MID Route Development Working Group (MID RDWG) was established by MIDANPIRG/16 Decision 16/17 to support the route development within the MID Region and at the interfaces with ICAO AFI, APAC and EUR Regions.
- 1.2 The Terms of Reference (ToRs) of the RDWG at **Appendix A** were developed by the ATM SG/3 meeting (Cairo, Egypt, 22-25 May 2018) through Draft Decision 3/3.

2. DISCUSSION

- 2.1 In order to support regional growth in civil aviation, there is a need to continue the development of the regional ATS Route Network. This development is needed in order to sustain this growth whilst at the same time enhance efficiency including the environmental footprint of civil aviation. It is in agreement among all stakeholders the need to enhance the region's ATS Route Network that will meet the continuing regional growth as well as contingency operations.
- 2.1 The RDWG/1 meeting was held at Etihad Airways Headquarters, Abu Dhabi, UAE, 11-12 July 2017, which was attended by ICAO MID, IATA, Etihad Airways, British Airways, and Emirates Airlines. The meeting reviewed the MID Route Catalogue and agreed on a revised version to ensure effective follow-up and monitoring of the proposed routes. The outcome of the meeting was communicated with the airlines in order to include their proposal and complete the required forms. The revised version of the MID Route Catalogue is at **Appendix B**.

2.2 The meeting may wish to note that, under the framework of the RDWG, ATS route improvements have been addressed with several MID States through teleconference/emails and face-to-face meetings which aimed to provide a platform for dialog between ANSPs and airspace users on the latter's ATS routes and other operational requirements and proposals.

3. ACTION BY THE MEETING

- 3.1 The meeting is invited to:
 - a) review and amend as deemed necessary the ToRs of MID RDWG at **Appendix A**; and
 - b) review the New MID Route Catalogue, at **Appendix B**.

APPENDIX A

MID RDWG Scope, Terms of Reference, Composition, and Working Procedures

SCOPE:

The MID Route Development Working Group (RDWG) works on matters related to ATS route planning and implementation in the Middle East Region.

In order to achieve its mandate, The RDWG builds on previous work aiming at enhancing the regional ATS route network, including but not limited to: MIDRAR, CNS/ATM study, work of the Advanced Interregional ATS Routes Development Task Force (AIRARD TF), work of the Middle East ATM Enhancement Programme (MAEP), work of ICAO ARN Task Force, etc.

TERMS OF REFERENCE:

- 1. Based on airspace users' needs and in coordination with stakeholders (States, Regional and International Organizations, and other ICAO Regions), identify requirements and improvements for achieving and maintaining an efficient ATS route network in the MID Region.
- 2. Recommend measures and support the ATM SG in the development and maintenance of working procedures to plan and implement requirements/improvements to the MID ATS route network.
- 3. Facilitate the implementation of agreed ATS routes by engaging concerned parties including the Military Authorities.
- 4. In coordination with the MIDRMA, carry out safety assessment of the proposed changes to the ATS route network.
- 5. Support the implementation of the approved amendments to the ATS route network and MID ANP;
- 6. Coordinate and support implementation of the ATS routes over the high seas;
- 7. Address inter-regional ATS routes improvements with adjacent ICAO Regions, through the AIRARD Task Force, RDGE, AAMA SCM etc.
- 8. Report, regularly, to the ATM Sub Group and to MAEP Board the work progress of the RDWG.

COMPOSITION:

The RDWG will be composed of:

- a) experts nominated by Middle East States from both Civil Aviation and Military Authorities;
- b) Concerned Regional and International Organizations; and
- c) Other representatives from adjacent States and Organizations as required.

In addition, the RDWG will have a core team composed of AACO, IATA and ICAO. The core team will be responsible for developing the activities of the RDWG through effective coordination between airspace users and RDWG members.

WORKING PROCEDURES:

The RDWG will meet as required and under the format of Task Forces gathering concerned States and stakeholders to carry its work, with the following work procedures:

- The Core Team will coordinate users' requirements based on trunk routes and city-pair priorities.
- For each set of requirements, concerned airspace users will submit proposals which will be communicated to the concerned States for review.
- Coordination will be carried out with concerned State(s) through correspondence and teleconferences and, if required, face-to-face meetings with stakeholders on case-by-case basis.
- The Core Team will continue to follow up with concerned States to ensure implementation of the agreed proposals and their migration to the MID ANP.
- The Core Team will follow-up with the concerned State(s) and air operators the conduct of post implementation review of the implemented ATS route improvements, to assess the impact and estimate the benefit accrued from the implementation.

._____



International Civil Aviation Organization Middle East Region

Route Catalogue

Edition May 2018

I. <u>Introduction</u>

- The Middle East Route Catalogue was approved by MIDANPIRG/11 meeting (Cairo, Egypt 9-13
 February 2009) developed within the context of the ARN TF, as an ATS route development/planning
 tool. It was agreed that the Catalogue should contain a list of ATS route proposals that have been agreed
 within the framework of the ATM SG that did not reach a level of maturity to be moved to the MID Air
 Navigation Plan.
- 2. The sixteenth meeting of the MID Air Navigation Planning and Implementation Regional Group (MIDANPIRG/16, Kuwait, 13-16 February 2016), under decision 16/17, established the ICAO MID ATS Route Development Working Group (RDWG) under the ICAO ATM Sub-Group. The RDWG mandate is to be a platform for all stakeholders to discuss and implement enhancements to the MID ATS Route Network.
- 3. Recognizing the value of a consolidated reference document for the regional ATS routes, the RDWG decided to maintain the Middle East Route Catalogue as the primary repository for proposals emanating from States and/or airspace users. The Route Catalogue will be maintained by IATA MENA in close collaboration with the RDWG Core Team.
- 4. Any State or airspace user which identifies a need for a new route requirement to be included in the catalogue or to change an existing route contained in the catalogue, may submit respectively an amendment proposal to the ICAO MID Office or IATA MENA. The RDWG will periodically survey concerned stakeholders for new/amended requirements to be added/amended in the Route Catalogue.
- IATA MENA, will keep the Route Catalogue up-to date as proposals are added or amended. The Route
 Catalogue will be posted on IATA MENA and ICAO MID websites and presented to the ATM SG
 meeting or other relevant meetings.

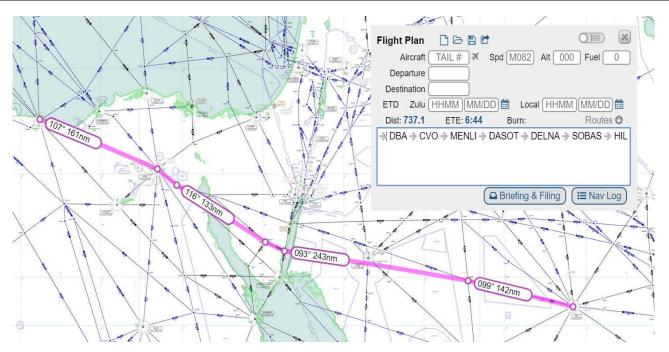
II. Structure

- 6. The Catalogue is divided into 2 elements:
 - 1. Current proposals for implementation
 - 2. Proposals on hold due to regional limitations on implementation

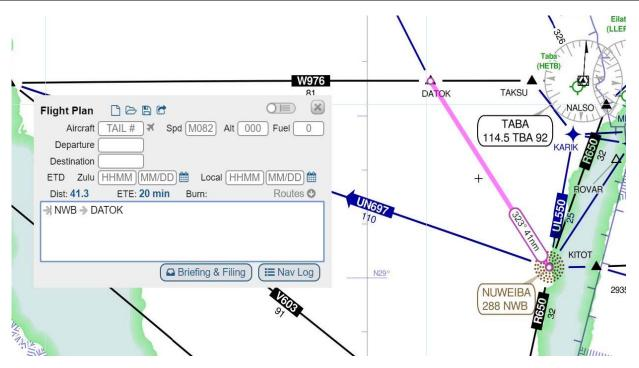
III. Processes

- 7. ICAO MID Office will send proposals included in the Catalogue to concerned States for their input:
 - If a proposal is accepted by all concerned States, it shall be moved to the MID ANP for implementation through the processing of Proposal for Amendment.
 - If any State has any comment on the proposal, a conference call or meeting (depending on the comments received) will be held with the concerned States and airspace users to reach a consensus on the proposal:
 - If a compromise is reached, the amended proposal will be moved to the ANP for implementation.
 - If a compromise was not possible, the proposal is returned to its originator for further study and removed from the Route Catalogue. The originator would then be able to review the proposal and submit a new one taking into consideration the limitations restricting the proposal from being implemented.

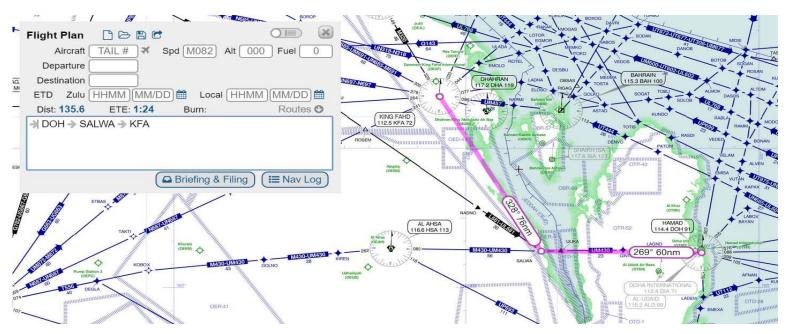
MID/RC-1	ATS Route Name: New Route	Inter-Regional Cross Reference if any	N/A	Users Priority	High	Originator/Date	RDWG/1	Last updated	New Proposal
]	Route Description	States Concerned	Implementation Status		MID ANP Status		Action Taken / Required		Expected time frame for each Action
DBA-CVO-ME	NLI-DASOT-DELNA-SOBAS	Egypt	Not Implemented					with Egypt and Saudi	- Quarter 4-2017
Flight Level Ba	light Level Band: Eastbound Saudi Arabia		•				Arabia	Arabia	
Potential traffic beyond	Potential traffic flow: North Africa and South Europe to MID Region and				No				
Justification									
Benefits	Senefits Control of the Control of t								
Remarks									



MID/RC-2	ATS Route Name: New Route	Inter-Regional Cross Reference if any	N/A	Users Priority	High Originator/Date		RDWG/1	Last updated	New Proposal
	Route Description	States Concerned	Implementation Status		MID ANP Status		Action Taken / Required		Expected time frame for each Action
NWB-DATOK Flight Level Ba	Flight Level Band: Westbound Egypt				No	ot in the Plan	To be addressed	with Egypt	- Quarter 4-2017
Potential traffi	c flow: Asia and Middle East traffic	to Europe	Not in the Train						
Justification									
Benefits									
Remarks									



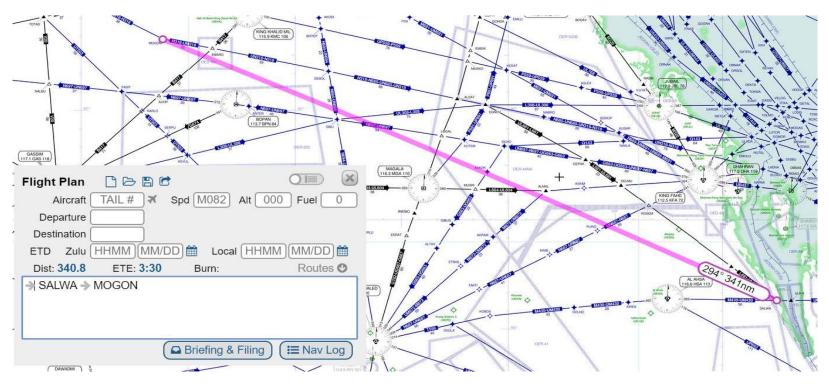
MID/RC-3	ATS Route Name: New Route	Inter-Regional Cross Reference if any	N/A	Users Priority	High	Originator/Date	RDWG/1	Last updated	New Proposal
R	Route Description		Implementation Status		MID ANP Status		Action Taken / Required		Expected time frame for each Action
Flight Level Ban	DOH-SALWA (M430)-KFA Bahrain Qatar Saudi Arabia				No	ot in the Plan	To be addressed and Saudi Arabi	with Bahrain, Qatar a	- Quarter 4-2017
Potential traffic	flow: Doha Departures to North Af	Prica and West Europe					-		
Justification									
Benefits									
Remarks	ON HOLD	ON HOLD							



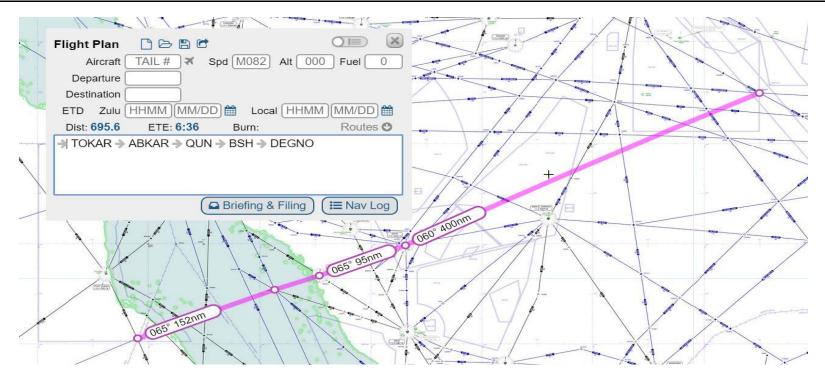
MID/RC-4	ATS Route Name: New Route	Inter-Regional Cross Reference if any	N/A	Users Priority	High	Originator/Date	RDWG/1	Last updated	New Proposal
]	Route Description	States Concerned	Implementation Status		MID ANP Status		Action Taken / Required		Expected time frame for each Action
DAVAS-RIBAK R652	X-ZANJAN (ZAJ) extension to	Iran	Not Implemented				To be addressed	with Iran and Iraq	- Quarter 4-2017
Flight Level Ba	Flight Level Band: Westbound				No	ot in the Plan			
Potential traffi Baghdad FIRs	Potential traffic flow: traffic to/from Tehran FIR through Amman an				2.0				
Justification									
Benefits	s								
Remarks									



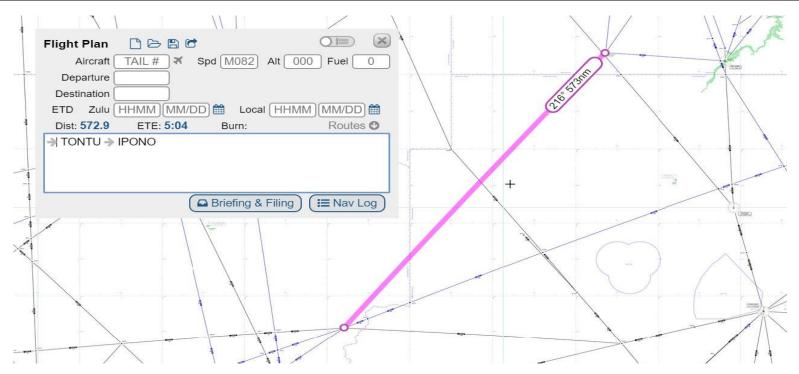
MID/RC-5	ATS Route Name: New Route	Inter-Regional Cross Reference if any	N/A	Users Priority	High	Originator/Date	RDWG/1	Last updated	New Proposal
	Route Description	States Concerned	Implementation Status		MID ANP Status		Action Taken / Required		Expected time frame for each Action
SALWA-MOGON Bahrain Qatar Saudi Arabia		Not Implemented		No	ot in the Plan	To be addressed and Saudi Arabi	with Bahrain, Qatar a	- Quarter 4-2017	
Potential traffic	c flow:								
Justification									
Benefits									
Remarks	ON HOLD								



MID/RC-6	ATS Route Name: New Route	Inter-Regional Cross Reference if any	N/A	Users Priority	High	Originator/Date	RDWG/1	Last updated	New Proposal
]	Route Description	States Concerned	Implementation Status		MID ANP Status		Action Taken / Required		Expected time frame for each Action
TOKAR-ABKA	R-QUN-BSH-DEGNO	Eretria	Not Implemented				ed with Eretria and	- Quarter 4-2017	
Flight Level Ba	Flight Level Band: Bidirectional Saudi Arabia				Not in the Plan		Saudi Arabia		
Potential traffic	c flow:								
Justification									
Benefits	s .								
Remarks									



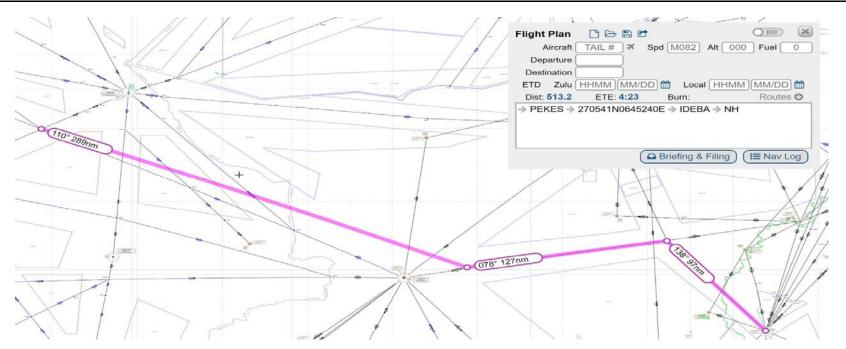
MID/RC-7	ATS Route Name: New Route	Inter-Regional Cross Reference if any	N/A	Users Priority	High	Originator/Date	RDWG/1	Last updated	New Proposal
	Route Description	States Concerned	Implementation Status		MID ANP Status		Action Taken / Required		Expected time frame for each Action
	TONTU-IPONO Egypt Flight Level Band: Bidirectional Sudan		Not Implemented		No	ot in the Plan	To be addresse Sudan	ed with Egypt and	- Quarter 4-2017
Potential traffi west/south Afric	c flow: from Egypt, Jordan and Leb	anon, etc. to Chad and							
Justification									
Benefits	its								
Remarks									



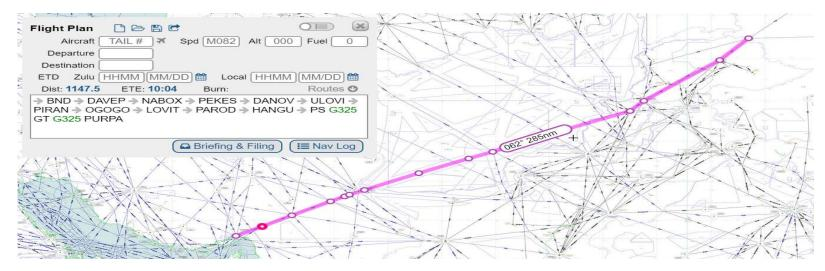
ATM SG/4-WP/6 Appendix B

B-10

MID/RC-8	ATS Route Name: New Route	Inter-Regional Cross Reference if any	APAC	APAC Users Priority High Originator/Date		RDWG/1	Last updated	New Proposal	
	Route Description PEKES-NH		Implementation Status		MID ANP Status		Action Taken / Required		Expected time frame for each Action
PEKES-NH	ıran		Not Implemented				To be address	sed with Iran and	- Quarter 4-2017
Flight Level Ba	Flight Level Band: Bidirectional Pakis		1		Not in the Plan		Pakistan To be addressed	ta the AIRARD TF/2	
Potential traffic	otential traffic flow: Europe to East through Tehran FIR.						meeting		
Justification	Agreed upo	during the Afghanistan Contin	ngency Coordination	meeting					
Benefits									
Remarks									



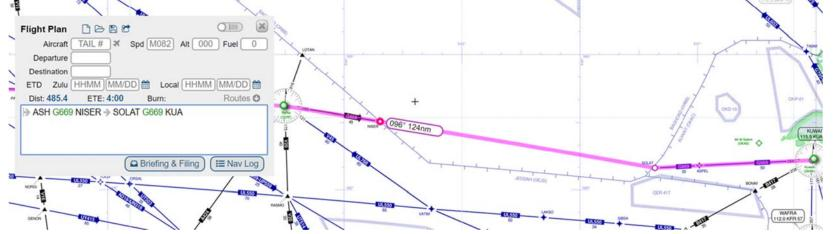
MID/RC-9a	ATS Route Name: New Route	Inter-Regional Cross Reference if any	APAC	Users High Originator/Date		RDWG/1	Last updated	New Proposal	
F	Route Description	States Concerned	Implementatio	on Status	MII	D ANP Status	Action Tal	ken / Required	Expected time frame for each Action
A453-PAROD-H Flight Level Bar	HANGU-G325-PURPA nd: FLAS TBD	Afghanistan	Not Implemented	Not in the Plan				with Afghanistan. d to AIRARD TF/2	- Quarter 4-2017
Potential traffic	flow: Gulf Traffic from/to l	Fareast					_		
Justification									
Benefits									
Remarks	emarks 9a and 9b are high priority. However, in case only one option could be implemented 9a has preference								



B-12

				B-12					
MID/RC-9b	ATS Route Name: New Route	Inter-Regional Cross Reference if any	APAC	Users Priority	High	Originator/Date	RDWG/1	Last updated	New Proposal
	Route Description	States Concerned	Implementatio	on Status	MII	D ANP Status	Action Tal	en / Required	Expected time frame for each Action
A453-PAROD- SABAR then G	DUDEG-PATOX-OKB-IMGES- 206 to PURPA	Afghanistan	Not Implemented				To be addressed	with Afghanistan. to the AIRARD TF/2	- Quarter 4-2017
Flight Level Ba	and: FLAS TBD	_]		No	ot in the Plan	meeting		
Potential traffi	ic flow: Gulf Traffic from/to Fareast	t							
Justification									
Benefits									
Remarks							1		
Remarks			L=3' \		11 1 7	/ * · · · · · · · · · · · · · · · · · ·	ECEN DO LONG	1 1 12	
1		NACON			1/1	A STACE	DA AAR	No	
Flia	ht Plan 📋 🗁 🖺 😅		OI	\otimes	1	The second second			3
*		Spd M082 Alt	000 Fuel 0	$\neg \setminus $	THE	THE STATE OF		Jan Jan	0
· .	Departure Departure	opa (Mooz) 7 m		- / (115	X	7 38//	Cma	
5	estination				-3			063° 205nm	- L
ET		D# Local HHI	MM (MM/DD) #	a		4 634	1	7/19	A. C.
	st: 1146.6 ETE: 10:11	Burn:	Routes				0		
→ E PIR	BND -> DAVEP -> NABOX RAN -> OGOGO -> LOVIT	→ PEKES → DAN → PAROD → DUD	NOV → ULOVI				+		
* -		Briefing & Filing	I≣ Nav Log	0 >	(-4				ET.
	BND DAVEP NABOX PEKES DAN PIRAN OGOGO LOVIT PAROD DUD OKB IMGES SABAR PURPA								

MID/RC-11	ATS Route No New Route	ame: G669	Inter-Regional Cross Reference if any		Users Priority	MID	Originator/Date		Last updated	New Proposal
	Route Descripti	on	States Concerned	Implementati	on Status	MI	ID ANP Status	Action Tal	ken / Required	Expected time frame for each Action
	NISER and SOLA and: FLAS TBD		Saudi Arabia Iraq and Kuwait	Not Implemented				To be addressed Kuwait	l with Saudi, Iraq and	- Quarter 2-2018
Levant to/from	ential traffic flow: ant to/from North Gulf ant to/from Iran/Far East					N	lot in the Plan			
Justification		Re-instate G669 as	it used to be active for o	ertain flows in certa	in periods of the	e year				
Benefits		Reduce track miles Enable optimum d	and air miles due to avo	idance of seasonal jo	et-stream					
Remarks										
	Plan		000 Fuel 0	LOTAN	. 1	ter				2.3 GAV 70)

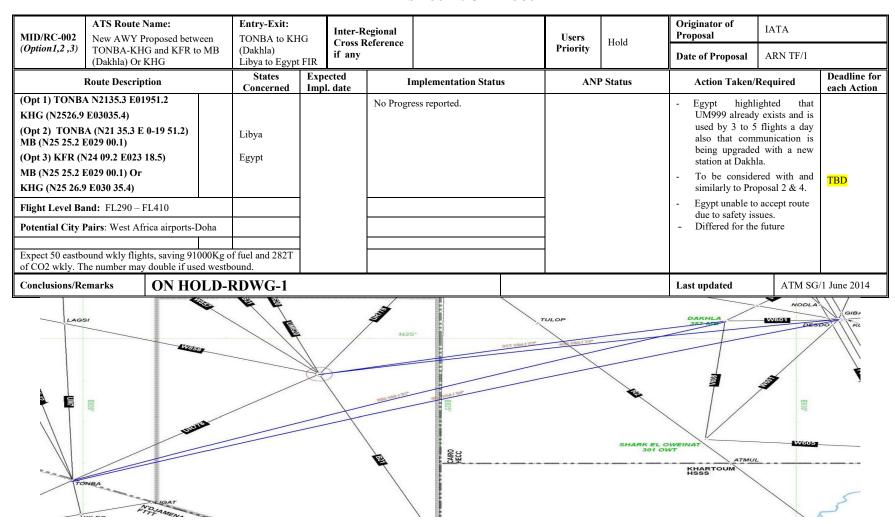


ATM SG/4-WP/6 Appendix B

MID/RC-xx	ATS Route Nam New Route	e:	Inter-Regional Cross Reference if any	APAC	Users Priority	High	Originator/Date	RDWG/1	Last updated	New Proposal
]	Route Description		States Concerned	Implementation Status		MID ANP Status		Action Taken / Required		Expected time frame for each Action
Flight Level Ba	Flight Level Band: FLAS TBD			Not Implemented	Not in the Plan			To be addressed	with	- Quarter 4-2017
Potential traffic	e flow: Gulf Traffic	from/to Fareast								
Justification	Justification									
Benefits	its									
Remarks	Remarks									

ATS Route proposals on hold

MID ATS ROUTES CATALOGUE



MID/RC-081	ATS Route Name:		Entry-Exit: DAYFA – DAN – IMRAD then	Cross	-Regional s Reference		Users Priority	High	Originator of Proposal	IATA iFLEX	Proposal
	New Route UQ596		A145 Eastboun Only	d if an	у		Thomy		Date of Proposal	17 May 2011	
	Route Description		States Concerned	Expected Impl. date	I	mplementation Status	ANI	P Status	Action Taken/	Required	Deadline for each Action
SEB				-	No progre	ess reported			Needs to be discuss	•	
HORUJ			Libya						Needs to be discussed		
DAYFA			Emmt						Needs to be discussed Jeddah FIR if A145		TBD
DANAD			Egypt						bidirectional East of		
IMRAD			Saudi Arabia						Implement if possib	le	
ALMAL							Not in	the ANP	Priority Routes		
Flight Level Ba	ind:										
	Pairs: Dakar FIR, A ro FIR, Jeddah FIR	Algiers FIR,									
Conclusions/Re			o by some State of RDWG-1	during the iF	LEX worksho	op Dubai	\ \ \ \ \ \ \ \ \ \ \ \ \ \ \ \ \ \ \	(4)	Last updated	ATM SG	/1 June 2014
G8	DAYFA GOOD TO THE STATE OF THE	RIE BOSZ	M : 223.1 NM	UKAM	083M : 11	S8.8 NM DANAD	E LEE	P. C.	Property of the second	1114.2 \$	12:0 LOT 27:17 5.7 TBK HM

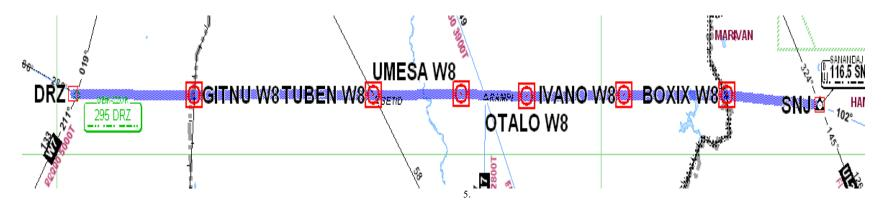
ID/RC-083	ATS Route Name		Entry-Exit:	Cwoss I	egional Reference	TOP TEN	Users	High	Originator of Proposal	IATA iFLEX	K Proposal
1D/RC-063	New Route UQ598	3 Westbound	DITAR – AST	if any	cerer ence	TOTTEN	Priority	Iligii	Date of Proposal	17 May 201	I
	Route Description		States Concerned	Expected Impl. date	I	mplementation Status	ANP	Status	Action Tak	en/Required	Deadline for each Action
AST DITAR 26 59 0	03N 025 00 00E	Libya Egypt							Important Segmen		TBD
	Clight Level Band: Potential City Pairs:								Egypt advised that possible currently		
Potential City	Pairs:						<u> </u> -				
Conclusions/R	temarks O	N HOLD-	RDWG-1				1		Last updated	ATM SG/1 June 2	014
	TRIPOLI HULL		tirlis E026°	E027*	8)	E029*	953	E030"	AST	10008	N.
I	DITAR		M999-U	M959		Weis	ALTAT -	1 /4/	NEGNAM ES	A STATE OF THE PARTY OF THE PAR	

_					D-10					
MID/RC-027	ATS Route Name: M320	Entry-Exit:		Regional Reference		Users	URGENT	Originator of Proposal	Iraq	
MID/RC-027	A15 Route Name. M320	KUA-RAPLU	if any			Priority	OKGLIVI	Date of Proposal	RDGE/11 (Od	et 2009)
	Route Description	States Concerned	Expected Impl. date	I	mplementation Status	ANI	Status	Action Taken /	Required	Deadline for each Action
KUA MOBIS 295109 RUGIR 303219 NADOX 31050 ELODI 320256 LOPAM 32375 SUTRI 330701 RAPLU 332300	N 0460618E 5N 0451851E N 0435126E 7N 0425806E N 0421128E	Kuwait		2. Poin new.	dination with Kuwait required ontinuation of route within their		ATS.1 Table wait FIR	Not supported by present. Needs further studio differed for the futu KUA – RAPLU nee implemented	es. ire	March 2010
Potential City l										
Conclusions/Re		RDWG-1				l		Last updated	ATM SG/	/1 June 2014
		-	АМ МЗ2	\$ T	Esse Maria	~	Paring Sales	<u> </u>		2
	113.3 AAR			0	To NADO	ох мз20 © RI	JGIR M32 112.:		20002F	

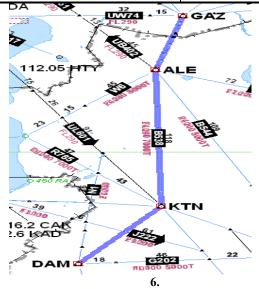
MID/RC-028	ATS Route Name: J222	Entry-Exit:	Cuosa	Regional Reference		Users	URGENT	Originator of Proposal	Iraq	
WHD/RC-020	ATS Route Ivanic. 9222	BASEM-KMS	if any			Priority	CROLIVI	Date of Proposal	RDGE/11 (O	et 2009)
]	Route Description	States Concerned	Expected Impl, date	Implementa	ation Status	ANP	Status	Action Taken /	Required	Deadline for each Action
BASEM 333313 ALSOX 333700 GEPAP 334906 SOKAD 34105 KMS KERMA: Flight Level Ba Potential City I	N 0392000N 6N 0422851E 1N 0453226E NSHAH nd: FL200-FL410	Iraq Iran		new. 2. Coordination required for route within th	ne Baghdad (FIR)	Table. Im S Change	ble in ATS.1 plemented in yria e of Route or Required	Points highlighted in new. - Not supp Syria - ATS route in close points with AT UR785 would traffic co - Iraq was reconsided the ATS with G2 change to designate and will information.	orted by e J222 is proximity S route that cause inflict asked to er to join S route 102 and the route or. withe proposal	TBD
Conclusions/Re	emarks ON HOLD	-RDWG-1		•				Last updated	ATM SG	/1 June 2014



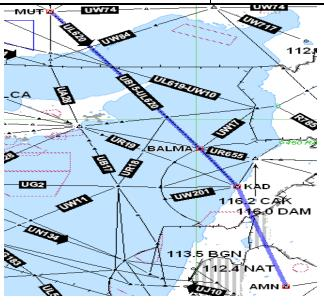
MID/RC-029	ATS Route Name: W8	Entry- GITNU	y-Exit: IU-HAB	Inter-R Cross R if any	egional eference		Users Priority	URGENT	Originator of Proposal Date of Proposal	Iraq RDGE/11 (O	ct 2009)
]	Route Description State Concer			Expected Impl. date	I	mplementation Status	ANI	P Status	Action Taken /	Required	Deadline for each Action
TUBEN 3517 UMESA 3517 OTALO 3517 DAVAS 3517	Route Description Co ORZ GITNU 351724N 0411553E GUBEN 351724N 0425434E JMESA 351741N 0434307E OTALO 351700N 0441900E JAVAS 351724N 0451235E GOXIX 351724N 0460921E NJ Iran				RNA P rec 2. Point 3. Coor requi withi	ge route designator to region V route designator (L, M, N o (puested). s highlighted in yellow are new dination with Syria and Ira red for the continuation of rountheir airspace. route in the Baghdad (FIR)	v.		Points highlighted in new. - Syria request time to e proposal establishment route.	ed additional examine the for the	TBD
Flight Level Ba	nd: FL200-FL410				No progr	ess reported					
Potential City I	ight Level Band: FL200-FL410 itential City Pairs:										
Conclusions/Re	marks ON HO	LD-RDW	'G-1						Last updated	ATM SG	/1 June 2014



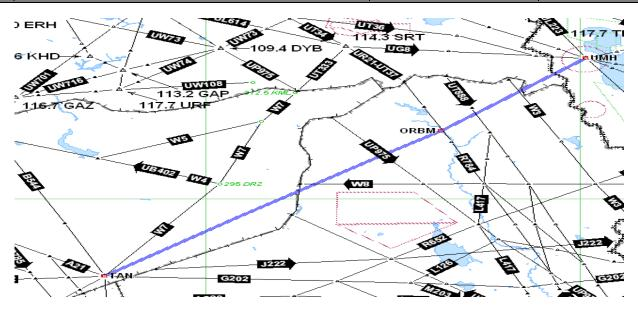
MID/RC-062	ATS Route Name:		Entry-Exit: GAZIANTEP		er-Regional			Users	High	Originator of Proposal	IATA	
(ex B538)	New Route		DAMASCUS	if a				Priority	mgn	Date of Proposal	MIDANPIRO	G/10
	Route Description			Expected Implement tation dat	n- I	mplementation Statu	S	ANF	Status	Action Taken/l	Required	Deadline for each Action
(GAZIANTEP) ALEPPO KARIATAIN DAMASCUS	GAZIANTEP) ALEPPO KARIATAIN DAMASCUS				(B544)		olished as			No updates		
Flight Level Ba	nd:				No progr	ess reported						
Potential City 1	Pairs:	,				·						
Conclusions/Re			TEP-ALEPPO im RDWG-1	plemented ((B544)		_			Last updated	ATM SG	/1 June 2014



MID/RC-063	ATS Route Nam	e:	Entry-Exit:		Inter-Regional Cross Referenc			Users	High	Originator of Proposal	IATA	
(ex B545)	New Route		BALMA-AMN	A A A T	if any			Priority	Ingii	Date of Proposal	MIDANPIRO	G/10
	Route Description			Expecto Impl. d		Implementation Statu	s	ANI	P Status	Action Taken/l	Required	Deadline for each Action
(MUT) BALMA 3428.9 KHALDEH AMMAN	MUT) SALMA 3428.9N 035 3.0E KHALDEH MMMAN					BALMA – Interest of the second of th	,			Not feasible current	у	
Flight Level Ba	nd:				No pro	gress reported						
Potential City I	Pairs:	·										
Conclusions/Re	Conclusions/Remarks ON HOLD-RDWG-1							•		Last updated	ATM SG	/1 June 2014

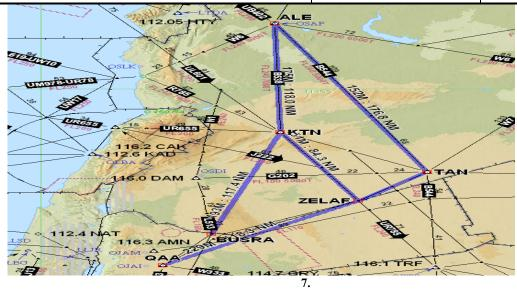


MID/RC-067	ATS Route Name:		Entry-Exit:		Inter-Re	egional eference			Users	High	Originator of Proposal	IATA	
(ex G671)			TANF-UMH		if any	ererence			Priority	Iligii	Date of Proposal	MIDANPIRO	G/10
	Route Description		States Concerned		ected l. date	I	mplementation Statu	18	ANI	Status	Action Taken/l	Required	Deadline for each Action
TANF MOSUL UMH	MOSUL		Syria Iraq Iran			No progr	ess reported				No update		
Flight Level Ba	nd:												
Potential City I	Pairs:												
					-								
Conclusions/Re	onclusions/Remarks ON HOLD-RDWG-1										Last updated	ATM SG	/1 June 2014



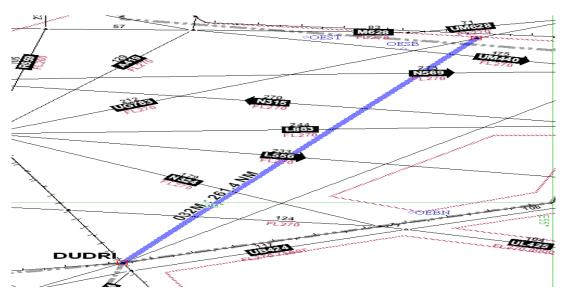
			Entry-Exit:		Inter-Re	ogional				Originator of Proposal	IATA	
MID/RC-077	ATS Route Name: New route		BINKO - RAS LOSUL	NO -		eference		Users Priority	High	Date of Proposal	ARN TF/2	
	Route Description		States Concerned	Expe Impl	cted . date	I	mplementation Status	AN	P Status	Action Taken/	Required	Deadline for each Action
BINKO	•		Egypt							Egypt has no object		
RASNO			Lybia							establish the route a	s Uni-	
LOSUL			Malta									
Flight Level Ba	nd: Upper Airspace					No progr	ess reported					
Potential City I	Pairs:											
Conclusions/Re	onclusions/Remarks ON HOLD-RDWG-1									Last updated	ATM SG	/1 June 2014

MID/RC-080	ATS Route Name:		Entry-Exit:	0	nter-Regional Cross Reference			Users	High	Originator of Proposal	ICAO EUR/	NAT
WIID/RC-000	New Route		BUSRA - KTN	_	f any			Priority	Ingn	Date of Proposal	17 May 2011	
1	Route Description		States Concerned	Expecte Implem tation d	nen-	Implementation Stat	ıs	ANI	? Status	Action Taken/l	Required	Deadline for each Action
	BUSRA 322000N 0363700E KARIATAIN (KTN)		Syria		No pro	gress reported				State letter to be sen input.	•	
Flight Level Ba	nd:							Not	in ANP	Awaiting final appro implementation	val for	
Potential City P	airs: HEGN - UUDD)		-								
	La		1 053314				ī	-				
Conclusions/Re	nclusions/Remarks Shortens the distance ON HOLD-RD									Last updated	ATM SG	/1 June 2014

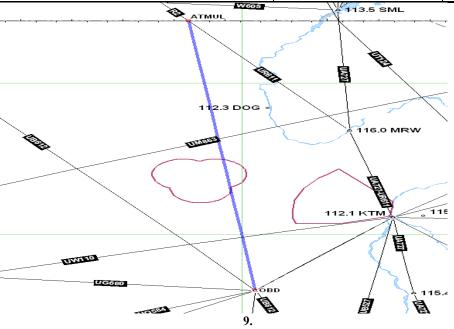


ATM SG/4-WP/6 Appendix B

MID/RC-096	ATS Route Name: New Route UQ578		Entry-Exit:		Inter-Re	egional eference			Users	High	Originator of Proposal	IATA iFLEX	Proposal
MID/RC-070	Bidirectional	,	DUDRI - TAN	SU	if any	cicicnec			Priority	riigii	Date of Proposal	17 May 2011	
]	Route Description		States Concerned	Expe Impl	ected l. date	I	mplementation Statu	s	ANP	? Status	Action Taken/l	Required	Deadline for each Action
DUDRI 190000						No progre	ess reported				Level Restriction FI	.300/320	
TANSU 224136	DUDRI 190000N 0520000E FANSU 224136N 0542828E UAE												TBD
Flight Level Ba	nd:				}								
Potential City I	Pairs:												
Conclusions/Re	onclusions/Remarks ON HOLD-RDWG-1										Last updated	ATM SG	/1 June 2014



MID/RC-099	ATS Route Name:	New Route	Entry-Exit:	Cro	er-Regional oss Reference		Users	High	Originator of Proposal	IATA	
MID/RC 033	ATMUL-OE		ATMUL-OBD	if a			Priority	111.511	Date of Proposal		
	Route Description			Expected Implementation dat	ı- I	mplementation Status	ANI	P Status	Action Taken/I	Required	Deadline for each Action
ATMUL OBD	rmul.				No progr	ess reported			ATS Route Segment ATMUL to OBD in Khartoum FIR		TBD
Flight Level Ba	and:								Sudan has no objecti	<mark>on</mark>	
Potential City I	Pairs:										
Conclusions/Re	Conclusions/Remarks ON HOLD-RDWG-1						-	-	Last updated	ATM SG	/1 June 2014



- END -