

**CIVIL AVIATION BUREAU of JAPAN** 

# **How ATFM Assists with Disaster Recovery**

ICAO Air Traffic Flow Management Seminar
13-15 December 2016

Civil Aviation Bureau Japan



# **Contents**

- 1. Outline of The Great East Japan Earthquake
- 2. Impact on Airports and Air Traffic
- 3. ATFM's response to the Disaster
- 4. Volcanic ash exercise
- 5. Conclusion



# 1. Outline of The Great East Japan Earthquake



## What's The Great East Japan

**Earthquake** 

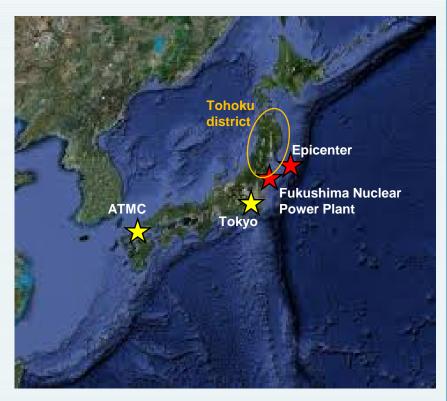
Date & Time : 14:46 (0546UTC) on 11<sup>th</sup> Mar. 2011

➤ Epicenter Location: 380612N1425136E

➤ Depth : 24km

Magnitude: 9.0

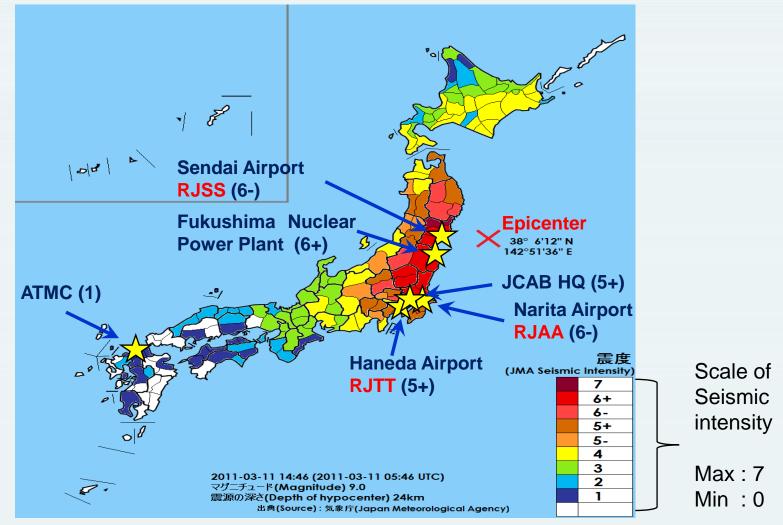
 (biggest earthquake in recorded history in Japan)



> Tsunami, created by earthquake, mostly affected Tohoku district.

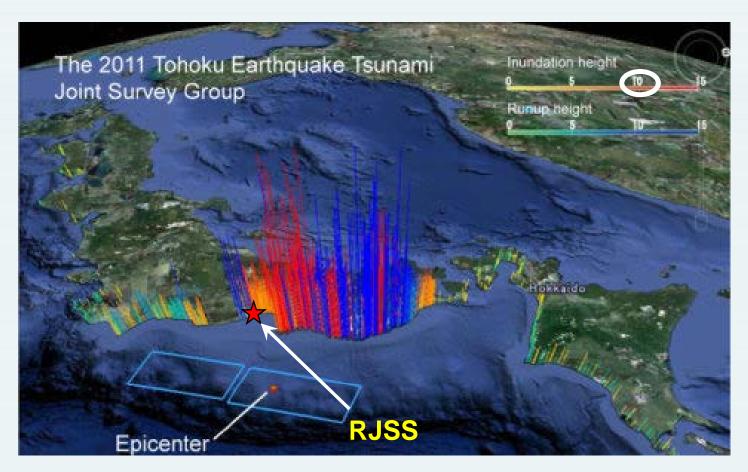


## Map of Seismic Intensity (Japanese scale)





### Map of the Height of Tsunami



The source: Tohoku earthquake tsunami joint survey group



# 2. Impact on Airports and Air Traffic



### The Impact of the Earthquake on airports

RJSS ••• Complete loss of function of airport

RJAA - - RWY closed +

Immediate evacuation needed from the tower after the earthquake except aeronautical information officers who are in charge of the oceanic area.

RJTT · · · RWY closed +

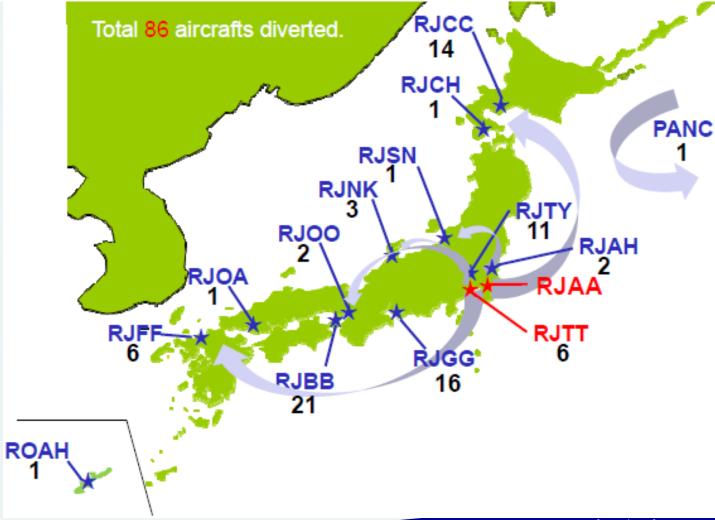
Almost all transportation stopped. The terminal buildings were heavily congested, no aircraft was accepted during this period.



86 aircraft bound for RJAA or RJTT were required to divert to other airports.



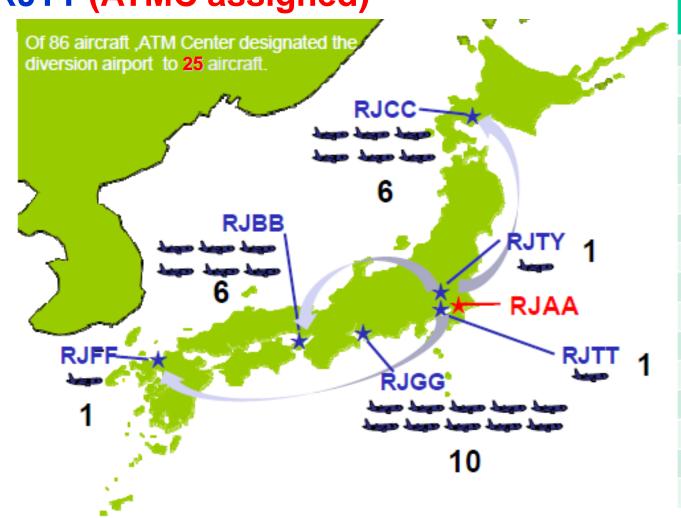
# The Number of Aircraft Diverted from RJAA and RJTT (TOTAL)



Airline	Number of Aircraft
AAL	5
ACA	2
ADO	1
AFR	1
AJX	1
ANA	21
ANZ	1
CES	1
COA	2
CPA	3
CSN	1
DAL	9
GEC	1
IBX	1
JAL	23
KLM	1
NCA	2
SIA	2
THA	1
UAE	1
UAL	6
TOTAL	86



The Number of Aircraft Diverted from RJAA and RJTT (ATMC assigned)



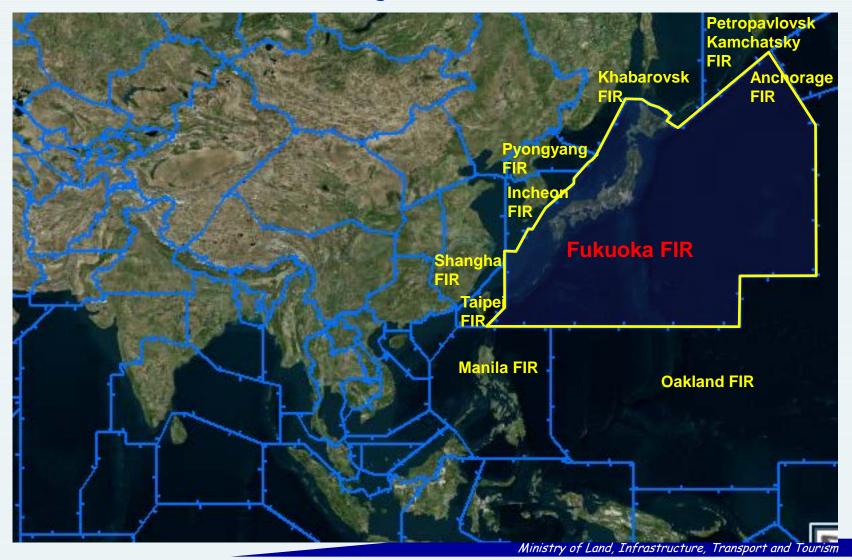
Airline	Number of Aircraft
AAL	4
ACA	1
AEU	1
AFR	1
ANZ	1
CES	1
COA	1
CPA	3
CSN	1
DAL	4
GEC	1
SIA	2
THA	1
UAE	1
UAL	2
TOTAL	25



# 3. ATFM's Response to the Disaster



## Fukuoka FIR and Adjacent FIRs

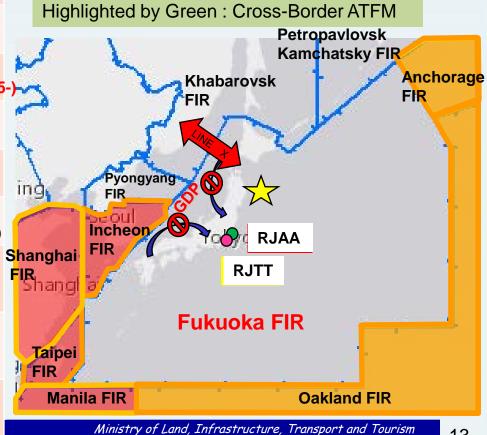




#### 3.11 Time Sequence (1)

Time(z)	ATFM	Other Events
0546	The earthquake occurred.	
0551	Ground Stop( <b>GS</b> ) for RJAA/RJTT from dom. AP.	RJAA/RJTT (All RWY) CLOSED.
0600	For RJAA/RJTT from Incheon/Taipei suspended.	RJTT B/D RWY opened.
0605	For RJAA/RJTT from Shanghai suspended.	
0617		RJTT (All RWY) CLOSED. (aftershock:5-
0627	For RJAA/RJTT from Manila suspended.	
0634	For RJAA/RJTT from Oakland suspended.	
0637		Sharing information with ATCSCC (Hot Line)
0638	For RJAA/RJTT from Anchorage suspended.	29 ACFT for RJAA 16 ACFT for RJTT In Fukuoka FIR
0649		Most staff in <b>RJAA</b> office <b>evacuated</b> .
0656		Comm. Lines between Russia and Japan out intermittently

Time(z)	ATFM	Other Events
0720	GS for RJTT cancelled. GDP (CTOT) implemented.	RJTT (ALL RWY) OPENED.
0720	Suspension for RJTT from Anchorage/Oakland cancelled.	



13



#### 3.11 Time Sequence (2)

Time(z)	ATFM	Other Events
0730	Suspension for RJTT from Manila cancelled.	The number of flight in Fukuoka FIR: 231
0730	Suspension for RJTT from Shanghai Taipei Inched cancelled. → 30MIN in Trail RALT.	n
0749		AIDC and L/L between Anchorage/Oakland and Japan were out.
0952	GDP for RJTT terminated.	
1053		GS for RJTT by HQ (Due to congestion of Terminal Building)
1100	For RJTT from Taipei suspended again.	
1105	For RJTT from Shangha suspended again.	ai
1204	Suspension for RJTT from Taipei and Shanghai cancelled.	@1155 Suspension for RJTT cancelled. (for only intl. ferry, cargo, goverment)
1455	GS for RJAA cancelled.	RJAA OPENED.

Ī	Time(z)	ATFM	Other Events
	1500 /12 <sup>th</sup>	Suspension for RJAA from Anchorage, Oakland, Manila, Taipei, Shanghai and cancelled.	
	1523 /12 <sup>th</sup>	Suspension for RJAA from Incheon cancelled	
	1837 /12 <sup>th</sup>		GS for RJTT by HQ cancelled.
	hanghai IR		
	Ministry of Land, Infrastructure, Transport and Tourism		



#### The communication tools for CDM in the disaster

- For Airlines and ATC facilities
  CDM conference system (IP VPN)
- For FAA (ATCSCC)
  Hot Line
  Tele-Conference
- For JCAB Headquarters
  Commercial Line
  \* remain connected

#### >In ATMC

Large-Screen Projectors providing information on:

- Flow control and capacity
- Runway of major airports (wind factor)
- Live cameras in major airport ,etc.

And the white boards



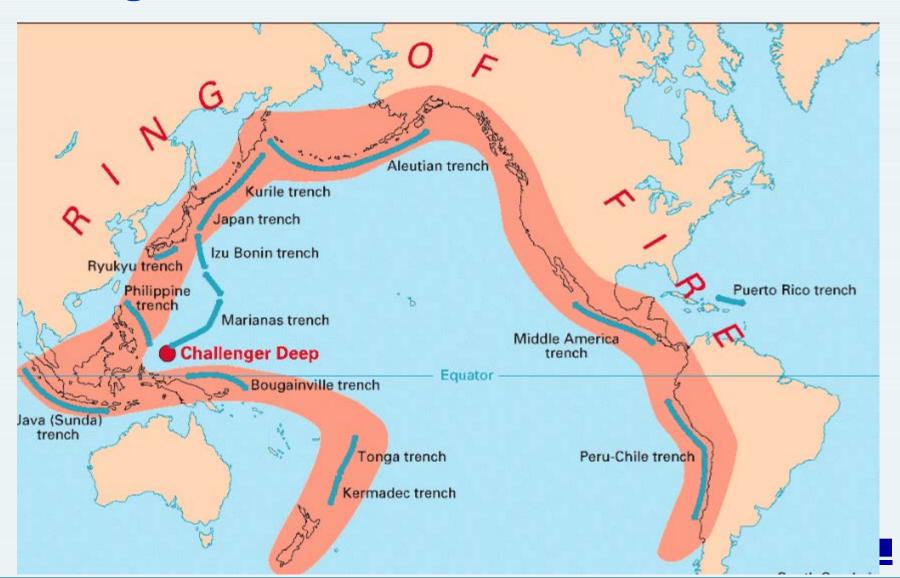


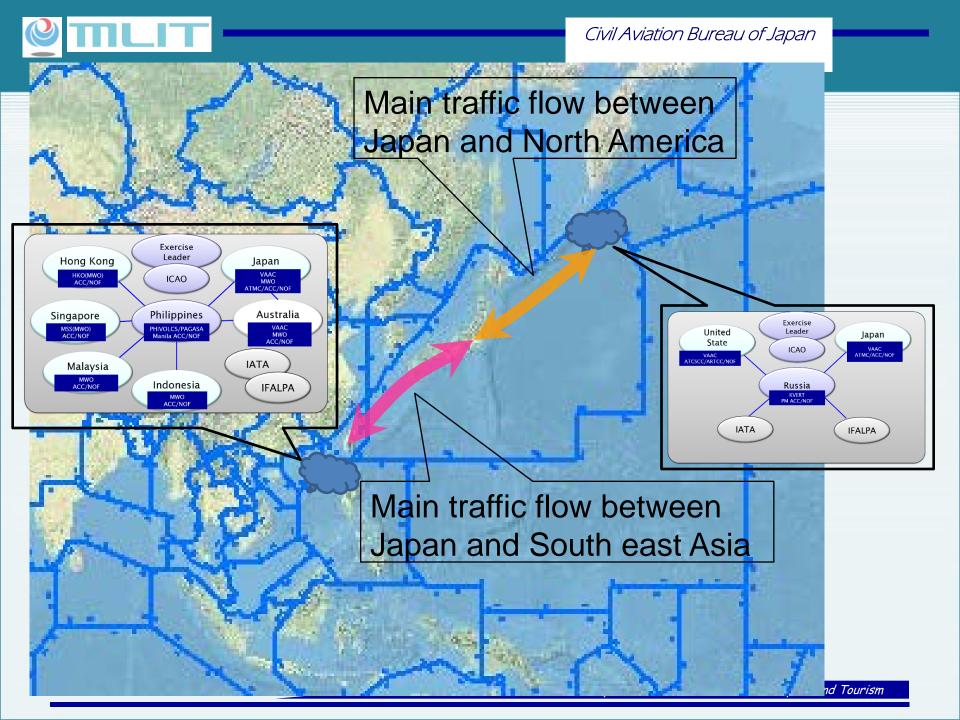


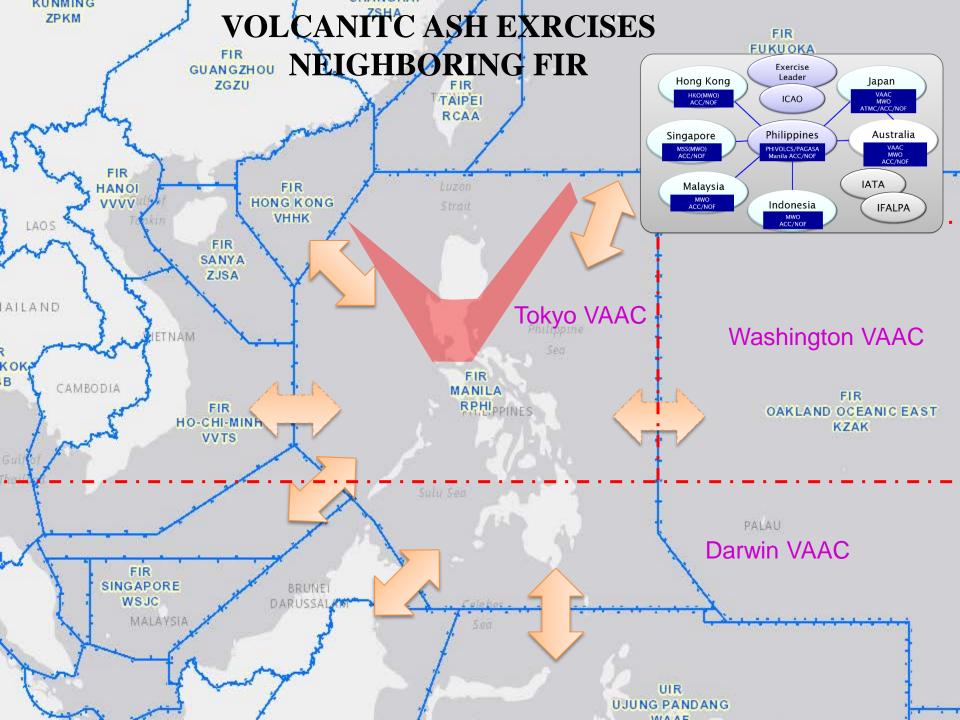
# 4. Volcanic ash exercise



## **Ring of Fire**









# 5. Conclusion



**How ATFM Assists with Disaster Recovery** 

11th Mar. (mainly response to earthquake)

14 of 86 diverted aircraft declared emergency. ⇒ All landed safely.

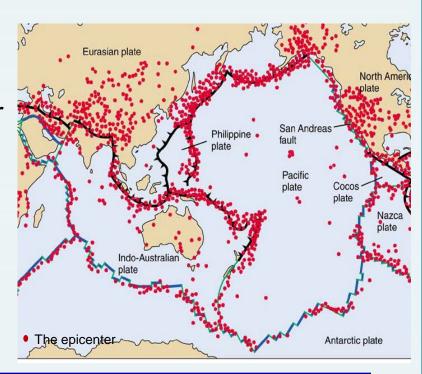
- 1. To Balance Demand and Capacity
  - Domestic ATFM
  - Cross-Border ATFM






### Lessons

- ➤ In such a disaster, unforeseen problems come about one after another. For instance, infrastructure was crippled, including many forms of communication. it is difficult to manage air traffic properly only by domestic ATFM. Cross-Border ATFM will adequately assist other ATFM.
- ➤ Between Japan and Korea, and between Japan and Taipei, there is a Letter of Agreement on ATFM to implement crossborder ATFM smoothly. It is necessary for us to make an arrangement from a contingency point of view.
- Since there are a great deal of earthquakes in the APAC region, it is important to develop cross-border ATFM even in non-emergency situations and prepare for any contingency.





# THANK YOU VERY MUCH!!



Jun.2013 RJSS



# Any questions?