# AFI Region Implementation of FRA

AFI FRA Gap Analysis

By: The FRA PMT



### Overview

- Response from 36\* states
- Presentation is based on states AND an assumption made on the FIR limits
- Other assumptions
  - Availability of a system/procedure is 100%
  - Where system supported coordination exists, its assumed they are available with all the adjacent FIRs

Data from Tanzania covers Airspace above FL245 for HBBA & HRYR FIRs

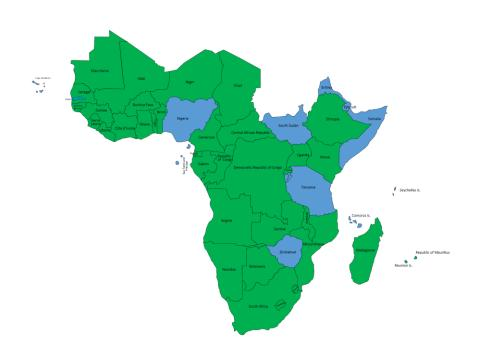
# AFI Region Implementation of FRA

- Status does not necessarily mean a technology is lacking/not implemented
  - It could be based on the interpretation of the questions
  - It could mean an amendment to an existing procedure is required
- States are requested to review the data submitted and confirm accuracy

#### **AFI Region Communication Capabilities**

State VHF Coverage

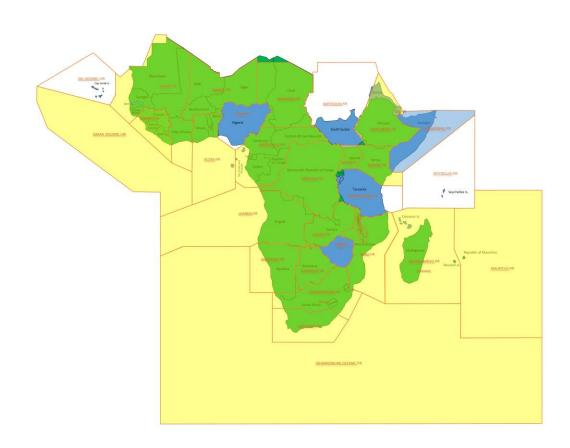
Legend	
VHF Coverage	
No VHF Coverage	
Countries with no Data	



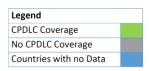
FIR VHF Coverage

# VHF Coverage No VHF Coverage Countries with no Data FIR COVERAGE

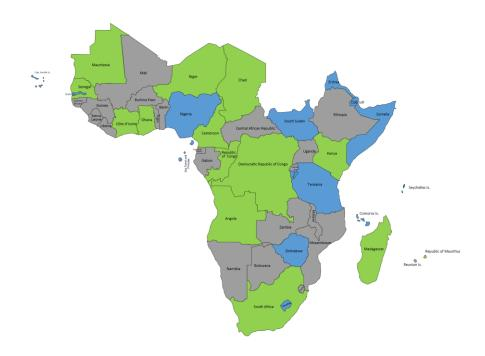
#### **AFI Region Communication Capabilities**



State CPDLC Coverage



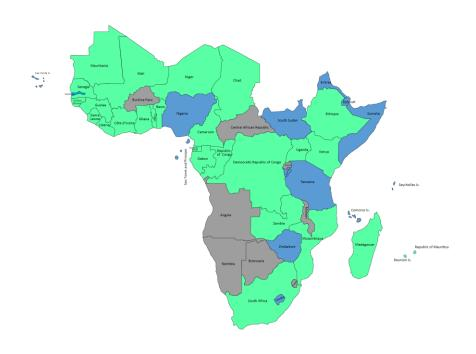
#### **AFI Region Communication Capabilities**



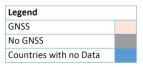
#### State HF Coverage



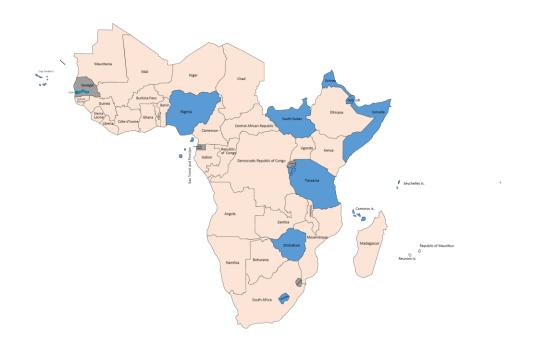
#### **AFI Region Communication Capabilities**



State GNSS Coverage



# AFI Region Navigation Infrastructure Space Based Infrastructure



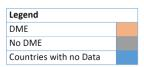
#### State VOR Coverage



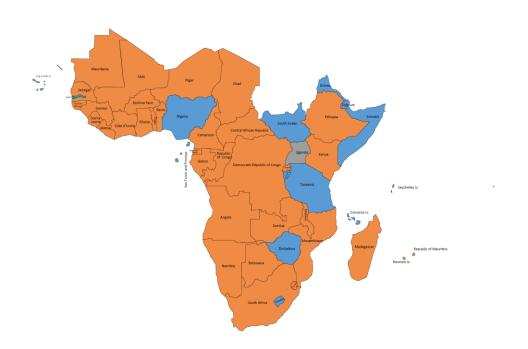
# AFI Region Navigation Infrastructure Ground Based Infrastructure




### State DME Coverage



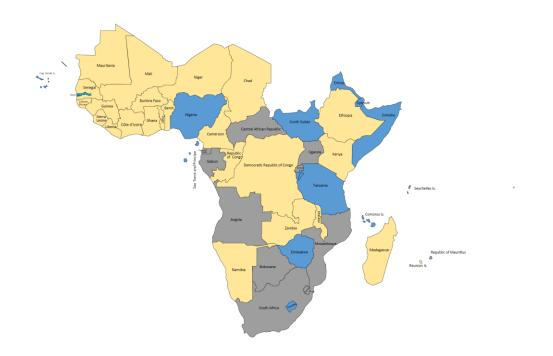
# AFI Region Navigation Infrastructure Ground Based Infrastructure



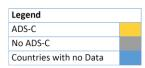
State ADS-B Coverage



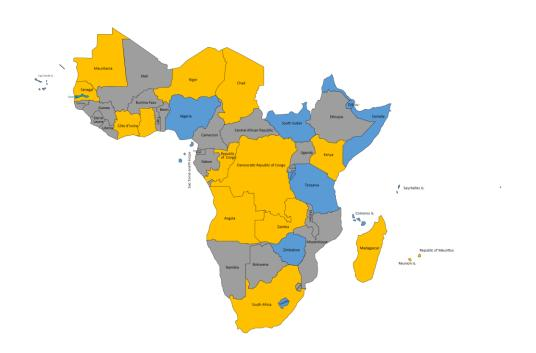
# AFI Region Surveillance Capabilities ADS-B Ground/SPACE



State ADS-C Coverage



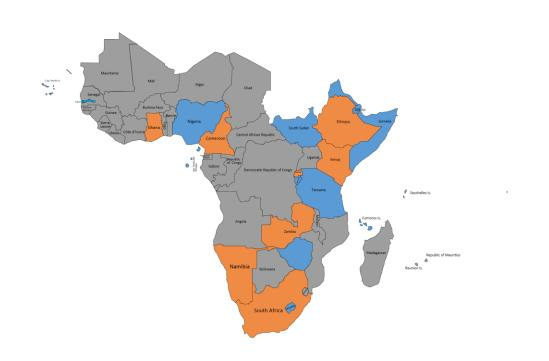
## AFI region Surveillance Capabilities ADS-C



#### State PSR Coverage



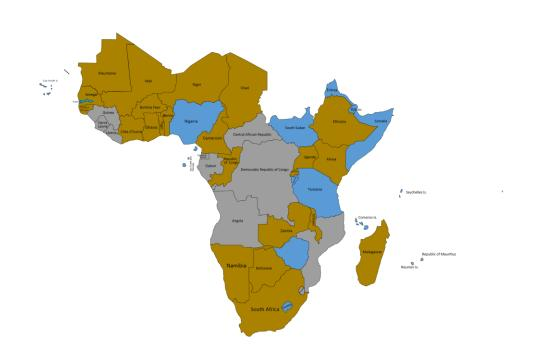
### AFI Region Surveillance Capabilities PSR




#### State SSR Coverage



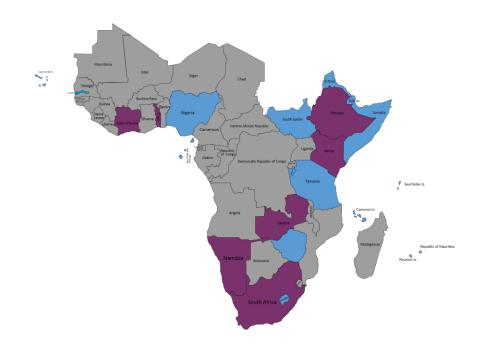
# AFI Region Surveillance Capabilities SSR



State MLAT Coverage

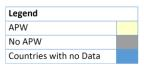


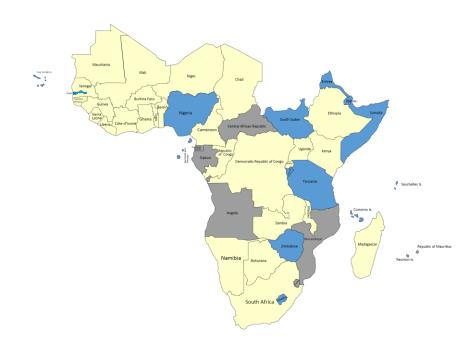
### AFI Region Surveillance Capabilities MLAT



# AFI Region Ground Based Safety Net Capabilities Conflict Alert (STCA/MTCA)

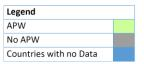
State STCA Coverage

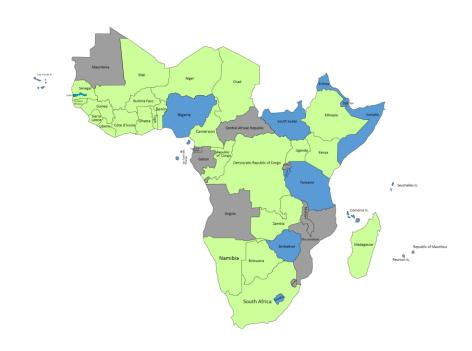




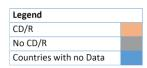
#### AFI Region Ground Based Safety Net Capabilities Conflict Alert - Area Proximity Warning (APW)

State APW Coverage

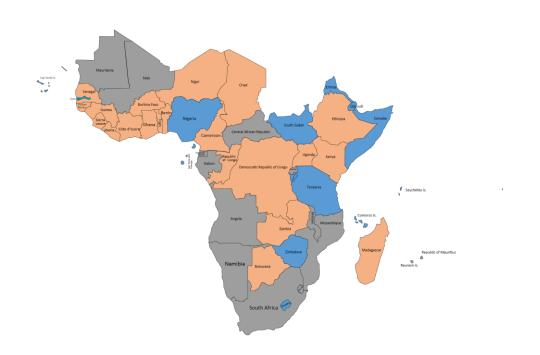





### State CDR Coverage



# AFI Region Conflict Detection/ Resolution Tools Conflict Detection and Resolution (CD/R)

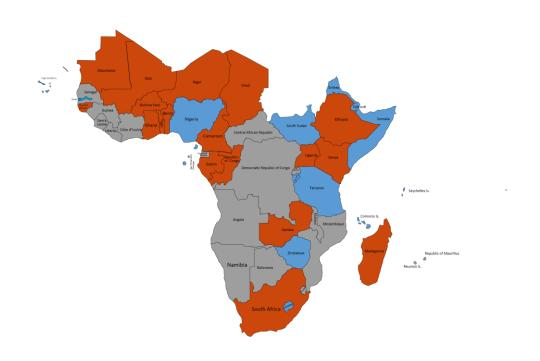


#### State MONA Coverage





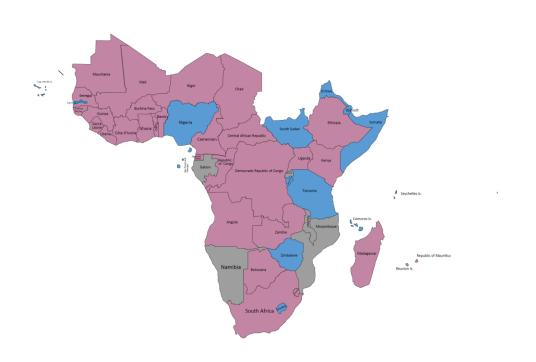
# AFI Region Conflict Detection/ Resolution Tools Monitoring Aids (MONA)



AFI Region System Support Co-ordination (SYSCO)
ATS/Aeronautical Message Handling System (AMHS)

State AMHS Coverage

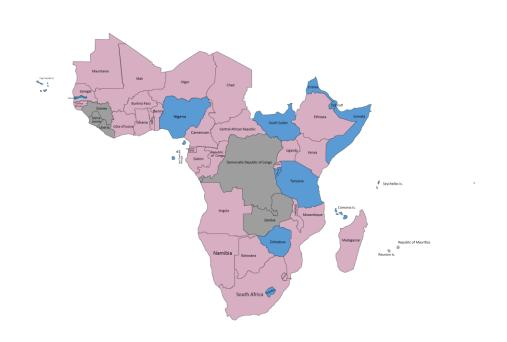




# AFI Region System Support Co-ordination (SYSCO) Aeronautical Fixed Telecommunication Network (AFTN)

State AMHS Coverage

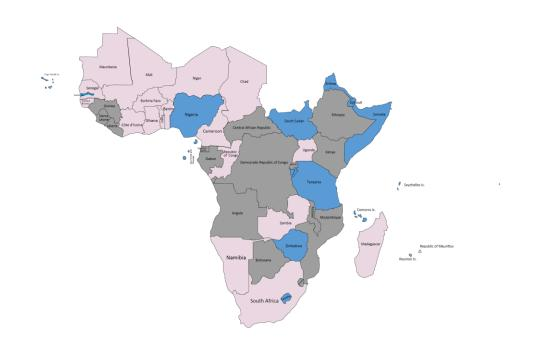




# AFI Region System Support Co-ordination (SYSCO) ATS Inter-Facility Data Communication (AIDC)

State AIDC Coverage

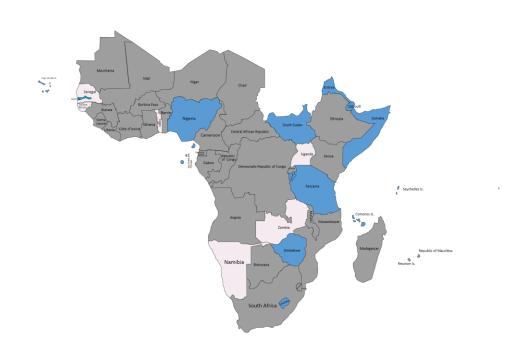




# AFI Region System Support Co-ordination (SYSCO) On-Line Data Interchange(OLDI)

State
OLDI Coverage



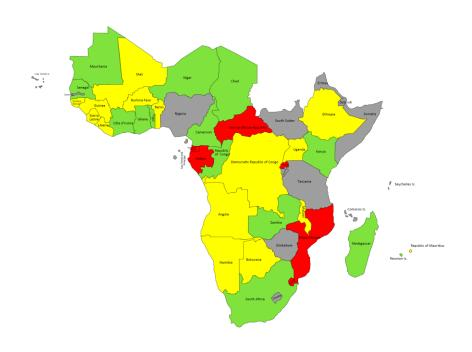


FRA Countries Readiness by Weight

Legend	
Fully Ready	
Almost ready	
Not ready	
No Data	

Data as at 30<sup>th</sup> May 2022

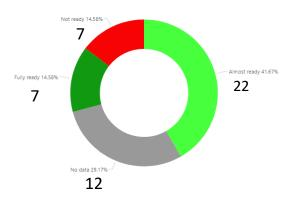
#### AFI Region Implementation of FRA



#### AFI Region Implementation of Surveillance

### FRA Countries Readiness by Surveillance

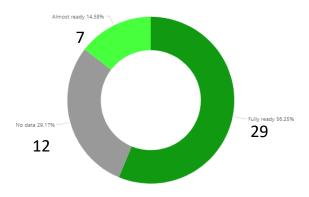
PSR SSR ADS/B ADS/C MLAT





### FRA Countries Readiness by Communication

VHF CPDLC HF

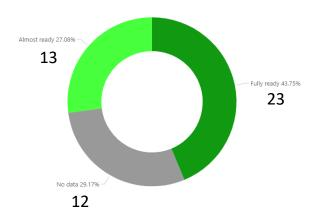


#### AFI Region Implementation of Communication



### FRA Countries Readiness by Coordination

AFTN AMHS AIDC OLDI

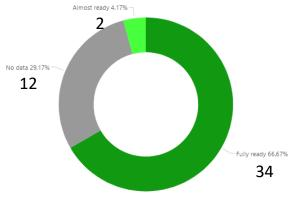


#### AFI Region Implementation of System Supported Coordination



### FRA Countries Readiness by NAVIGATON

GNSS DME VOR

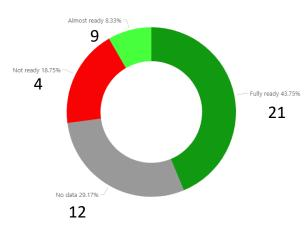


#### AFI Region Implementation of Method of Navigation



### FRA Countries Readiness by SAFETY NETS

APW STCA/M TCA CD&R MONA

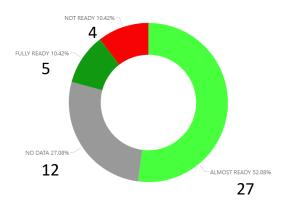


#### AFI Region Implementation of Safety Nets



#### **Readiness by Airspace Layout**

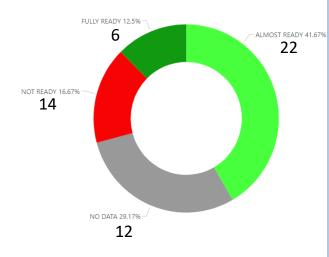
- Fixed ATS Route Network
- Published Direct Routing
- Unpublished Directs
- Free Routing Airspace
- Implemented ATFM
- Implemented FUA



#### AFI Region Implementation of Airspace Layout



### FRA Countries Readiness by weights combined



#### AFI Region Implementation of Airspace Layout







