O°OACI · HA

APIRG/18 Meeting Report Appendix A

EIGHTEENTH MEETING OF THE AFI PLANNING AND IMPLEMENTATION REGIONAL GROUP (APIRG/18)

DIX-HUITIÈME RÉUNION DU GROUPE RÉGIONAL AFI DE PLANIFICATION ET DE MISE EN OEUVRE (APIRG/18)

(KAMPALA, UGANDA, 27 – 30 MARCH 2012)

LIST OF PARTICIPANTS/LISTE DES PARTICIPANTS

ALGERIA

1. M. Bannekhal Abdelkader

Chef de Bureau Navigation Aérienne a la

DACM

Tel: +213 21 920 932 Fax: +213 21 921 054

E-mail: a_bannekhal@yahoo.fz

2. M. Alili Small

Chef du CCR Alger (ENNA) et directeurde L'exploitation de la Navigation Aérienne Tel: +213 21 672 130 / 661 504 166

Fax: +213 21 672 130

E-mail: denaccr@enna.dz

3. M. Mohamed El Arbi Mahfoud

Chef de Service Maintenance Système

(ENNA)

E-mail: mahfoud-mohamedlarbi@enna.dz

4. Abdelkrim Hessainia

Tel: +213 21 920 932 Fax: +213 21 921 045

E-mail: hessainia.ab@yahoo.fr

5. Demiai Abdelatif

Chef de Département Infrastructure

Aéroportuaire (EGSA/ALGER

Tel: +213 553 2487/82 Fax: +213 21 509 219

E-mail: demiai_abdelatif@yahoo.fr

ANGOLA

6. Emanuel de Sacramanto Vieira Candengue

ENANA - Member of the Board

Tel: +244 930920505 Tel: +244 9207092505

E-mail: ecandengue@enana-ao.com

7. Jose Mariano Airosa De Oliveria

Director of Engineering

ENANA Luanda

Tel: +244 923 697 050

Email: <u>Airosa.oliveira@gmail.com;</u> ideoliveira@enana-ao.com

8. Miguel Politano Fernando

Regional Director ENANA-EP Luanda Angola

Tel: +244 923 606 924 E-mail: mipof@hotmail.com

9. Bernarda Henrique

Director of Air Navigation

ENANA-EP +244 222 651106 Fax: 244 22 65 1038

E-mail: bhenrique@enana.ao.org

10. Arquimedes Antunes Ferreira

Air Navigation Director

Instituto Nacional da Aviação Civil INAVIC

Rua Miguel de Melo 96, 6ºAndar

P.O. Box 569

Luanda Angola

E-mail: arquimedesf@gmail.com

BOTSWANA

11. Major General Jefferson G. Tlhokwane

Chief Executive Officer

Botswana Civil Aviation Authority

P.O. Box 250

Plot 61920, Letsema Office Park

Gaborone, Botswana Tel: +267 391 32 56 Fax: +267 391 31 21

E-mail: tlhokwane@caab.co.bw

12. Oganne Ndono Maroba

Director, ANS

Civil Aviation Authority

P.O. Box 250

Gaborone

Tel: +267 391 307 Fax: +267 3930 165

E-mail: omaroba@caab.co.bw

13. Wilfred Radimpa Moketo

Manager, ANS (Technical)

Civil Aviation Authority

P.O. Box 250

Gaborone

Tel: +267 713 80661/3688200

Fax: +267 3930 165

E-mail: wmoketo@caab.co.bw

14. Penny Lesolle

Chief Meteorologist

Department of MET Services

P.O. Box 10100

Gaborone; Botswana Tel: +267 3612270 Fax: +267 3956282

E-mail: plesolle@gov.bw

15. Tshire Jeremiah

Principal Meteorologist

Department of MET services

P.O. Box 10100

Gaborone

Tel: +267 3952694 Fax: +267 3911427

E-mail: tjeremiah@gov.bw

BURUNDI

16. Emmanuel Habimana

Directeur Adjoint

Régie des Services Aéronautiques

B.P. 694 Bujumbura

Tel: +257-22216572 Mob: +25778750052 Fax: +25722223428

E-mail: <u>habiem2001@yahoo.fr</u>; ehabimana@rsa.bi; rsa@rsa.bi

17. Pie Kibavu

Chef de Service des Télécommunications

Aéronautiques

B.P. 694

Bujumburara

Tel: +257-223427

Mob: +257-78925088

Fax: +2572223428 kpie23@yahoo.fr

18. Jean Pierre Niyukuri

Chef des infrastructures Aeroportuaires

B.P. 694

Bujmbura, Burundi

Tel: +257 78 735 948

+257 22 222 734

Fax: +257 22 223 428

E-mail: jpniyukuri@rsa.bi

19. Pascal Ntimpirangeza

Chef ad. intérim du Service de la Navigation

Aérienne B.P. 694 Bujumbura

Tel: +257-22224239

Fax: +257-2223428

E-mail: pntimpirangeza@rsa.bi; ntizapeco@yahoo.fr

BURKINA FASO

20. Moumouni Dieguimde

Permanent Representative on the Council of

ICAO

999 University Street - Suite 15.30

Montreal, Quebec

H3C 5J9 Canada

Tel: +514-954-6257/8325 Fax: +514-954-6662

E-mail: burkinafaso@icao.int

21. Kone Hassane Ibrahim Chef Bureau Navigation Aerienne

01 BP 1158 Ouagadougou 01

Burkina Faso

Tel: +226 50 30 64 88 Fax: +226 50 31 45 44 E-mail: hkone92@yahoo.fr

22. Nikiema Goama

Directeur des Infrastructures et des

Equipements

01 BP 1158 Ouagadougou 01

Burkina Faso

Tel: +226 50 30 64 88 Fax: +226 50 31 4544

E-mail: goama.nikiema@gmail.com

CAMEROUN

23. Englebert Zoa Etundi

Representative of Cameroun to ICAO 999, Rue Universite, Montreal Ouebec, Canada, Suite 12.30 H3C 5J9

Tel: +514 954 5705/514 638 2213

Fax: +514 954 6738

E-mail: ezoaetundi@icao.int; cameroon@icao.int

24. Allabira Mamadou

Deputy Director General

Cameroon Civil Aviation Authority

+237 22 30 34 85

Fax: +237 22 30 33 62

E-mail: allabira.manadou@ccaa.aero

25. Christien Tsamo

Inspector General

Cameroun Civil Aviation Authority BP 6998, Yaoundé, Cameroon

Tel: +237 22 303 090 Fax: 237 22 303 362

E-mail: christientsamo@ccaa.aero

26. Paule Assoumou Koki Director of Aviation Safety

Cameroon Civil Aviation Authority P. O. Box 6998, Yaoundé, Cameroon

Tel: +237 76 159 571 Fax: +237 22 303362

E-mail: paule.assoumou.koki@ccaa.aero

27. Jean Pierre Kouogueu

Director Aeronautical Exploitation Cameroon Civil Aviation Authority

Tel: +237 99 685666 Fax: 237 77 30 3362

E-mail: jpkouogueu@hotmail.com pierre.kougueu@ccaa.aero

28. Raymond Bisse Bell

Head of Air Traffic Services

Cameroon Civil Aviation Authority

PO Box 6998

Yaoundé

Tel: +237 94630569

E-mail: raymond.bisse@caa.aero

29. Apollin Komguem Magni

Responsible des Operations (ANSP)

BP 4063 Douala Cameroon

Tel: +237 9621 00 04 Fax: +237 3342 92 92 E-mail: apollink@yahoo.fr

CAPE VERDE

30. Alberto Silva

Air Navigation Inspector

Cape Verde CAA

Box 238 E-Praia, Cape Verde

Tel: +238 260 3430/31/32

Fax: +238 241 075

E-mail: albertos@acivil.gov.cv

31. Agnelo Barbosa

Cape Verde CAA

Av. Cidade Lisboa 34, 3°

E-Praia, Cape Verde

Tel: +238-2603430/31/32

Fax: +238-2617510

E-mail: abarbosa@acivil.gov.cv

32. AguinaldoMorais Sanga

Asasa - Icha do Sal - Cabo Verde

CP. No. 58 – Carbo Verde

Tel: +238 241 42 55 Fax: +238 241 33 36

E-mail: Aguinaldo-morais@yahoo.com.br

33. Vital Santos

Aviation Technical ASA, SA

Cape Verde Tel:+238 9799911 Fax:+238 241 3336 E-mail: vsantos@asa.cv

COMORES

34. Oulovavo Mchami Ahamada Directeur de la Sécurité de la Navigation Aérienne et des Aérodromes (DSNA) B.P. 72 Moroni, Union Des Comores

Tel: +269 333 2136 Fax: +269 773 0948

E-mail: oulovavo2007@yahoo.fr

35. Said Ismaêla Abdou

Chef du Service de la Navigation Aérienne

ANACM-Comores B.P. 72 Moroni Union Des Comores Tel: + 269 336 0771 Fax: +269 773 0948

E-mail: ismafils@hotmail.com

CONGO

36. Symphorien Montole

Inspecteur aux Infrastructures et équipements aéroportuaires

ANAC

BP.128, Brazzaville

Congo

Tel: +242 (0) 55 560 195

E-mail: montolesysmphs@yahoo.fr

37. Theodrore Bienvenu Otoungabea Onguieme

Chef De Division AIM **ANAC-CONGO**

78, we Kintélé Ouénze Brazzville

Republique du Congo Tel: +242 (0) 66 308 559 E-mail: ootb oeht@yahoo.fr

38. Ange Madangui

Commandant d'aerodrome de Brazzaville

ANAC

Tel: +242 (0) 69 920 469 E-mail: madangui@yahoo.fr

COTE D'IVOIRE

39. Angaman Boa

Inspector Aerodrome/Point Focal APIRG

ANAC

12 BP 1385 Abidjan 12 Tel: +225 01 497892 Fax: +225 21276346

Email: boachaang@yahoo.fr

DJIBOUTI

40. Abdoulkarim Houssein Mohamed

Adjoint du Chef de la Division Maintenance

Djibouti International Airport Tél: + 253 21 341 795 Mobile: +253 77 834 176

E-mail: Abdoulkarim.houssein@aeroport-

jib.aero; abhoou2000@yahoo.fr

41. Ibrahim Moussa Farah

Standards & Procedures Manager Djibouti International Airport

Tel: + 253 213 44 127 Mobile: + 253 77811870

E-mail: Ibrahim.moussa@aeroport-jib.aero

42. Ahmed Djama Barreh

Chef de la Division Trafic Aerien Aeroport International de Djibouti

B.P. 204 Diibouti

Tel: +253-340101

Fax: +253-340723, 253340350 E-mail: aeroport@intnet.dj;

ahmed.djama@aeroport-jib.aero;

barreh77@vahoo.com

DRC

43. Ngaki Mungulu

Operations Director RVA (DRC)

Kinshasa, D.R. C

Tel: +243 815 028 322

E-mail: ngakibertin@yahoo.fr

44. Mbuyi Nyembue Eldonny

Chief of Air Navigation Division /RVA

Kinshasa, D.R.C

Tel: +243 81 526 3542 / 243 990756309

E-mail: eldonnymbuyi@yahoo.fr;
eldonnymbuyi@gmail.com

ERITREA

45. Mesfin Berhane Tekie

Head, CNS

Eritrean Civil Aviation Authority

P.O. Box 957

Asmara

Tel: +291-1-181424 Fax: +291-1-181520

E-mail: mesfin.berhane6@gmail.com;

berhanemabi@yahoo.com

FRANCE

46. Matthieu Dabin

Space System for Aviation

THALES ALENIA SPACE

Toulouse, France

Tel: +33 607877530

E-mail:

matthieu.dabin@thalesaleniaspace.com

47. Patridge G. Craig

Manager - Business Development

INEO

36 The Pavilion Juniper Drive

Dowerglen X4, South Africa

Tel: +27 832 986 134

E-mail: <u>Craig.partridge@ineo-gufsuez.com</u>

48. Amine Bach-chaouch

Procedure Designe ENAC/CGX

13 rue Croix Baragnon – 31000

France

Tel: +33 614 66 8810

E-mail: amine.bach.chaouch@cgxaero.com

49. Bernard Catlla

Director Africa, French CAA

Direction Générale de l'Aviation Civile

Mission de la Coopération Internationale

Tel: +33-623750289

Fax: +33-1-58094016

E-mail: bernard.catlla@aviation-

civile.gouv.fr

50. Abel Carr

Regional Manager/Technical Advisor

Thales Air Systems

B.P. 20351

94628 Rungis Cedex

France

Tel: +33 687 225 789

Fax: +33 179 612 200

E-mail: abel.carr@thalesgroup.com

51. Jean-Paul Jucobin

Manager, Technical Adviser

France/Egis Avia

192, Rue Jean-Jacques Rousseau

92138 Issy-les Moulineaux Cedex

Tel: +331 41 235 659/33 634 132 326

Fax: +331 41 235 659

E-mail: jean-paul.jucobin@egis.fr

52. Patrice Bouëdo

Manager, Technical Adviser

France/Egis Avia

192, Rue Jean-Jacques Rousseau

92138 Issy-les Moulineaux Cedex

Tel: +33516570120/33635554095

Fax: +33562244964

E-mail: patrice.bouedo@egis.fr

53. Moisan Loic

Chef du Service Navigation Aerienne

Ocean Indien

Direction des Services de la Navigation

Aérienne

Aerodrome de Saint Denis Gillot

BP 52 Saint Denis Cedex

Tel: +262 262 728 801

E-mail: loic.moisan@aviation-civile.gouv.fr

54. Guy Lagarrigue

Délégué aux affaires internationales et

commerciales de l'Ecole Nationale de

l'Aviation Civile (ENAC)

7 avenue Eduard Berlin

31055 Toulouse Cedex 4

Tel: +33 (0) 562174005

E-mail: guy.lagarrigue@enac.fr

GAMBIA

55. Farafana Malanga Jatta

Aeronautical Communications Services

Manager

Gambia Civil Aviation Authority

Banjul International Airport

Tel: +220 33 59 920 +220 44 72 831 Mob: +220 99 69 687 Fax: +220 4472 190

E-mail: fjatta@gcaa.aero

56. Sulayman Junkung Jabang

Director Air Navigation

The Gambia Civil Aviation Authority

Banjul International Airport

Tthe Gambia

Tel: +220 4472 831

Cell: +220 996 2063 / 3359 922

Fax: +220 4472190

E-mail: junkung78@hotmail.com /

sjabang@gcaa.aero

57. Paul Bass JR

Director Flight Safety Standards Gambia Civil Aviation Authority Banjul, International Airport Gambia

Tel: 220-996 1951

E-mail: pbass2@gmail.com

pbass2@gmail.aero

GHANA

58. Barnaby Perigrino Matter

Manager Navigation Aids

Ghana Civil Aviation Authority

P M B KIA, Airport

Accra Ghana

Tel: +232 20 814 8313 Fax: +233 302 773 293

E-mail: bmatteer@gcaa.com.gh

59. Martex Boye Atoklo

Assistant Director ANS

Ghana Civil Aviation Authority

Accra Ghana

Tel: +233 27 778 0586 Fax: +233 302 773 293 E-mail: matokklo@»hotmil.com

60. Boateng Prince Bismarck

Director of Engineering

PMB, KIA

Accra, Ghana

Tel: +233 302 760596/

+233 302 773 293

E-mail: pbboateng@yahoo.co.uk

61. Daniel Acquah

Director Safety Regulation

Ghana Civil Aviation Authority

PMB, KIA, ACCRA GHANA

Tel: +233-302-776171 Ext1300

Fax:+233-302-773293

E-mail: dacquah@gcaa.com.gh

62. Albert Taylor

Director, Air Traffic Management Ghana

Civil Aviation Authority Private Bag, Kotoka Int'l Airport, Accra, Ghana

Tel: +233 20201 8277 Fax: +233 302 773293

E-mail: ATaylor@gcaa.com.gh

63. Edward Baah

Deputy Director, ATM

Ghana Civil Aviation Authority

PMB KIA Accra, Ghana Tel: +233 244 230 999

Fax: +233 302 773293 E-mail: ebaah@gcaa.com.gh

GUINEA

64. Kalagban Oulare

Chef Département

Agence Navigation Aérienne

B.P. 3025

Tel: +224 62 412 502

E-mail: relaou@yahoo.fr

65. Fara Tolno

Chef Section SBN

Direction Nationale Aviation Civile

B.P. 95

Tel: +224 64 449 889 /

+224 60 544 330

Fax: +224 30 453 457

E-mail: tolnofars1@yahoo.fr

ETHIOPIA

66. Girma Yami Hunde Advisor to Director General

Ethiopian Civil Aviation

P.O. Box 978

Addis Ababa, Ethiopia Tel: +251 910 908803

E-mail: girma-y2007@yahoo.com

67. Shimeles Kibreab Zrufael

Rep. Deputy Director Air Navigation Ethiopian Civil Aviation Authority

P.O. Box 978

Bole Addis Ababa, Ethiopia Tel: +251 11 6650 265

E-mail: shimleskibreab@gmail.com; caa.airnav@ethionet.et

KENYA

68. R.J. Lubanga

Director Air Navigation Services Kenya Civil Aviation Authority P.O. Box 30163-00100 GPO

Nairobi, Kenya Tel: +254 20 827 470

Fax: +254 20 82 2 300

E-mail: rlubanga@kcaa.or.ke

69. T. A. Chocho

Manager, ANS/Aerodrome/Meteorology

Regulation

Kenya Civil Aviation Authority P.O. Box 30163-00100 GPO

Nairobi, Kenya

Tel: +254 20 827 470 Fax: +254 20 822 300 E-mail: tchocho@kcaa.or.ke

70. H. Olwenge

Manager Air Traffic Services Kenya Civil Aviation Authority P.O. Box 30163-00100 GPO

Nairobi, Kenya Tel: +254 20 827 470

Fax: +254 20 822 300

E-mail: holwenge@kcaa.or.ke

71. Olivio De Angelis

Business Development Olivio De Angelis P.O. Box 14929 – 00800

Nairobi, Kenya

Tel: +254 20 827 470 Fax: +254 20 822 300

E-mail: <u>olivioafrica@</u>yahoo.com

72. Justina Nyaga

Director East African School of Aviation

(DEASA)

Kenya Civil Aviation Authority (KCAA)

Box 30163-00100

NAIROBI

Tel: 254-20 6823602 (-5) Fax: 254-20-6823699 E-mail: jnyaga@easa.ac.ke

jnyaga@kcaa.or.ke

LESOTHO

73. Letsoaka Henry Sekonyela Airport General Manager Department of Civil Aviation P.O. Box 629, Maseru 100

> Tel: +266 22 350 692 Fax: +266 22 350 380

E-mail: sekonyela@mopwt.gov.ls

ITALY

74. Davide Tangorra

Business Development

ENAV S.p.A.

Business development Department

Via Salaria, 716 – 00138

Rome, Italy

Tel: +39 346 4258275 Fax: +39 06 81662107

E-mail: davide.tangorra.tsky@enav.it

MADAGASCAR

75. Harvey Gabriel Lemamisy

Chef de Département Navigation Aérienne

Aviation Civile de Madagascar

Tel: +261 3279 728 53 Fax: 261 20 22 247 26 E-mail: Harvey@acm.mg / Hgtekams@yahoo.com 76. Razafy Robert Jean

Madagascar Civil Aviation

E-mail: Robert_razafy@yahoo.com

MALAWI

77. Alfred C Mtilatila

Director Civil Aviation

Private BagB311 Lilongwe 3 Malawi

Tel: + 2651 770 520 Fax: +265 1 771 478

E-mail: amtilatila@yahoo.co.uk

78. Dixie .D.P Kwatani

Chief Air Traffic Services Officer Department of Civil Aviation

P/Bag B311, Lilongwe 3

Tel: +265 1770577 Fax: +265 1774986

E-mail: dkwatani@yahoo.com

MALI

79. Issa Salif Goïta

Responsable des opérations

BP 36 Bamako

Mali

Tel: +223 76 323 970

E-mail: bertheadama@yahoo.fr;

bertheada@asecna.org

MAURITANIA

80. Dramane Diop

Directeur Technique

Aéroport de Nouakchott

B.P. 5605

Nouakchott

Tel: +222-45250971/36242520

Fax: +222-45258859

E-mail: diop.abderrahmane@yahoo.fr

81. Aboubelerine S. Ould Mohamed El Hacen

Director General

Agence Nationale de l'Aviation Civile

(ANAC) - Mauritania

BP 91 – Nouakchott, Mauritania

Tel: + 222 45 24 4006 Fax: 222 45 25 35 78

Email: abseddigh@gmail.com /

abseddigh@anac.mr

82. Ould Abdellahi Abdel Jelil

Director

Agence Nationale de l'Aviation Civile

(ANAC)

Nouakchott, Mauritania

Tel: +222 46 521 491 Fax: +22 45253578

E-mail: mohamed@anac.mr

83. Sid Elemine Mohammed

Chief Section AIS

Agence Nationale de l'Aviation Civile

(ANAC) Nouakchott, Mauritania

Tel: +222 22 162 040 Fax: +222 45 259 838

E-mail: Hamid072003@yahoo.com

md.sidielemine@anac.mr

MAURITIUS

84. Sarupanand Kinnoo

Deputy Director of Civil Aviation

Department of Civil Aviation

SSR International Airport

Plaine Magnien

Republic of Mauritius

Tel: +230-6032000

Fax: +230-6373164

E-mail: civil-aviation@mail.gov.mu

MOROCCO

85. Mouti Mohamed

ONDA

-123RUE239, HAY MLY Abdallah

Casablanca

Tel: 212 660 1000.35

Fax: +212 5222 539 123

E-mail: moutimed@gmail.com

86. Tahri Abdelkader

ONDA

Mazola, Rue 02 RES. MALAK APPT 02 HAY HASSANI

Cassablanca

Tel: +212 660 00 042

Fax; +212 522 539 123

E-mail: a.tahri@onda.ma

MOZAMBIQUE

87. Emanuel Chaves

Board Member

Airports of Mozambique Fax: +258 825 94 700

E-mail: Emanuel.chaves@aeroportos.co.mz

NAMIBIA

88. Angeline Simana Paulo

Director of Civil Aviation (Acting)

Republic of Namibia

Ministry of Works and Transport

P/Bag 13225, Ausspannplatz

Tel: +264 811242735 Fax: +264 61 2088153

E-mail: APaulo@mwtc.gov.na

89. Victor Likando

Chief Air Traffic Controller Namibia DCA Fare Way Hotel Tel: +264 61 702 217 / 702212/4

Fax: +264 61 702 218

 $E\text{-mail:}\ \underline{victorlikando@yahoo.com}\ /$

catco@dca.com.na

NIGER

90. Halidou Moussa

Representative of Niger to ICAO

Member of the Air Navigation Commission

999 University Street

Suite 8.23

Montreal Quebec, H3C-5S9

Canada

E-mail: mhalidou@icao.int

91. Hassane Ousseini

National Coordinator (USOAP & USAP)

ANAC BP 729 Niamey

Niger

Tel: +227 9494 1425 Fax: +227 2073 8056

E-mail: hassanousseini@yahoo.fr

92. Moustapha Amadou Roufai

Chef de Departement Navigation Aerienne

ANAC

BP 727 – Niamey Tel: +227 969 724 89 Fax: +227 207 380 56

E-mail: moustapharouf@yahoo.fr

NIGERIA

93. Olumuyiwa Benard Alili

Representative of Nigeria to ICAO 999 University Str. Montreal Canada

Tel: +1 514 954 8289 Fax: +1 514 954 8315 E-mail: obaliu@icao.int

94. Harold Olusegun Demuren

Director General

Nigerian Civil Aviation Authority

Aviation House Ikeja

Murtala Mohammed Airport

Ikeja, Lagos

Tel: 234 (1) 472 1521 Fax: 234 (1) 279 0421

E-mail: hodemuren@yahoo.co.uk

95. Arowolo Omodele Adesola

Deputy General Manager (CNS)

Aviation House Ikeja

Murtala Mohammed Airport

Ikeja, Lagos

Tel: 234 (80) 570 99623

Fax: 234 (1) 279 0421

E-mail: omodelearowolo@yahoo.com

96. Nnamdi Udoh

Managing Director/CEO Nigerian Airspace Agency

Lagos

Tel: +234 8033084349

+234 805 509 6117

E-mail: nnamdidhe@yahoo.co.uk

97. John Onyegiri

General Manager, Safety

NAMA

MMA, Ikeja, Lagos

Tel: +234 803 3494 892

+234 705 5366 003

E-mail: john.onyegiri@yahoo.com

98. Mukaila Solola

Director of Operations

Nigerian Airspace Management Agency

PMB 21084, Ikeja, Lagos, Nigeria

Tel: 805 509 6177

E-mail: masolala@yahoo.com

99. Ikenna Anyaegbunam

PA/MD /CE

Nigerian Airspace Management Agency

Lagos, Nigeria

Tel: +230 8023210877

E-mail: miniciyke@yahoo.com

100. Saliu Oladipo Dawuda

General Manager

Airworthiness Standards & Approvals

Aviation House, Ikeja

Nigeria

Tel: +234 8055 093320 / +234 8055 7739628

E-mail: sodawuda@yahoo.com

101. Ferdinand Anukwe

General Manager WPL

NAMA

MMA, Ikeja, Lagos

Tel: Fax: E-mail:

102. Adebiyi Popoola

General Manager (ANS)

Nigerian Civil Aviation Authority

Aviation House Ikeja

Murtala Mohammed Airport

Ikeja, Lagos

Tel: 234 (80) 5509 3316 Fax: 234 (1) 279 0421

E-mail: jiire2002@yahoo.co.uk

RWANDA

103. Emmanuel Sabiiti

Chief Air Navigation Technical Services

C/o BP 1122, Kigali

Rwanda

104.

Tel: +250 252583441 / 250 788508271

Fax: +250 252 582609 E-mail: <u>esabiiti@caa.gov.rw</u> / Esabiiti@yahoo.com

Eustache Karagire

Director Air Navigation Services

P.O. Box 1122

Kigali, Rwanda

Tel: +250 252 585 845 Fax: +250 252 582 609

E-mail: ekaragire@caa.gov.rw

SENEGAL

105. Atab Bodian

Conseiller

Agence Nationale Aviation Civile de la

Météorologie

Dakar

Tel: +221 776379084

E-mail: bodian12atab@hotmail.com

106. Mamina Kamara

Chef de Service M.T.O.

Agence Nationale Aviation Civil de la

Météorologie

Tel: +221 775 554 187 Fax: +221 33 820 1317

E-mail: maminakamara@yahoo.fr

107. Aichetou Sow

Air Navigation Inspector

Agence Nationale Aviation Civile et de la

Météorologie

No. G65 cite Mamelles Aviation

Dakar, Senegal

Tel: +221 774 500 415 Fax: +221 33 8200 403

E-mail: shatousow@yahoo.fr

108. Ndoumbe Niang Thioune

Chief of Aerodrome Standards

Agence Nationale de l'Aviation Civil et de

la Météorologie Tel: +221 8 695 335

Fax; +221 8 200 403

E-mail: ndoumbe_thioune@yahoo.fr

SEYCHELLES

109. Lise Morel

G M Telecoms and Information System

Seychelles Civil Aviation Authority

P O Box 181 Victoria, Mahe

Sevchelles

Tel: + 248 2527205

Fax: 248 4384009

E-mail: lmorel@scaa.sc

110. Esmee Martine Samson

General Manager, Air Navigation Services Seychelles Civil Aviation Authority

P.O. Box 181 Victoria, Mahe Seychelles

Tel: +248 252 7206 Fax: +248 438 4032 E-mail: esamson@scaa.sc

SOMALIA

111. Mohamoud Abdi Harun

Air Navigation Manager

Somali Civil Aviation and Meteorology

Authority

Tel: +252 61 527 8585

112. Moses Lusambili

Maintenance Engineer

C/o ICAORD - ESAF

P.O. Box 46294-00100

Nairobi, Kenya

Tel: +254 20 7622 785 Fax: +254 20 7122 345

E-mail: icao.somalia@icao.unon.org

113. Francis Munyango Kiryowa

FIC Supervisor/ATCO

ICAO Ŝomalia

PO. Box 46294-00100

Nairobi

Tel: +254 20 7622785/6/9

E-mail: icao.somalia@icao.unon.org

114. Mohamud Sheikh Osman Mohamed

Meteorological Forecaster

C/o ICAORD – ESAF

P.O. Box 46294-00100

Nairobi, Kenya

Tel: +254 20 7622785 Fax: +254 20 7122345

E-mail: icao.somalia@icao.unon.org

SOUTH AFRICA

115. Levers Mabaso

Permanent Representative of South Africa

on the Council of ICAO

999 University Street, Suite 10.20

Montreal, Quebec

H3C 5J9

Tel. : (514) 954 6683 Fax : (514) 954 6691

E-mail: southafrica@icao.int

116. Tshepo Peege

Deputy Director-General

Civil Aviation Private Bag X193

Pretoria, 0001

Tel: + 27 12 309 3184

Fax: +27 12 309 3529 E-mail: peegeT@dot.gov.za

117. Janine Prins

Deputy Director, Airspace

Private Bag X193

Pretoria, 0001

Tel: + 27 12 309 3498

Fax: +27 12 309 3906

E-mail: prinsj@dot.gov.za

118. Princess Nokuthula Msomi

Assistant Director, Search and Rescue

Department of Transport

Private bag X193

Pretoria 0001

Tel: +27 12 309 3411

Fax: +27 12 309 3736

E-mail: msomiP@dot.gov.za

119. Gaborekwe Khambule

Senior Manager, Aviation MET Services

South African Weather Service

Aviation Weather Service Centre

P.O. Box 1194

O.R. Tambo International Airport

Johannesburg 1627

Tel: +27 11 390 9320

Fax: +27 11 390 9332

E-mail:

gaborekwe.khambule@weathersa.co.za

120. Ntobeko Nkangane

Unit Manager

Aviation Meteorology

South African Weather Service

P.O. Box 1194

O.R. Tambo International Airport, 1627

Tel: +271-1-3909328 Fax: +271-13909332

E-mail: ntobeko.nkangane@weathersa.co.za

Jeoffrey Matshoba 121.

Senior Manager, Air Navigation Services

Private Bag X73 Halfway House

16185

Tel: +27 11 545 1370 Fax: +27 11 5451282

E-mail: matshobaj@caa.co.za

Nelson Motlagoilwe Nkabiti 122.

Senior Manager; Aerodromes and Facilities

Private Bag X73 Halfway House Midrand 1685

Tel: + 27 11 545 1091 Fax: + 27 11 545 1451 E-mail: nkabitin@caa.co.za

Maxwell Bhekizitha Mkhize

MET Authority

442 Rigel Avenue South

Erasmusrand Pretoria 0181

Tel: +27 12 3676084 Fax: + 27 11 3909332

E-mail: bheki.mkhize@weathersa.co.za

124. Patrick Dlamini

Chief Executive Officer

ATNS Head Office, Private Bag X15,

Kempton Park, 1620 Tel: +27 116 071 382 Fax: +27 1160 71 432 E-mail: petuniaz@atns.co.za patrickd@atns.co.za

125. François Coetzee

Senior Manager: Aeronautical Information

ATNS

Private Bag X15 Kempton Park

1627

Tel: +27 11 607 1276

E-mail: francoisC@atns.co.za

Makaya Ephraim Mamogale 126.

Systems Engineer

Private Bag x 15, Kempton Park

1620, South Africa Tel: +27 116071244

Email: makaya@atns.co.za

127. Carel Gersbach

Senior Manger, CNS Planning

ATNS

Private bag X15 Kempton Park

1621

Tel: +27 11 607 1120 E-mail: carelC@atns.co.za

128. Rush Lehutso

Executive Commercial

ATNS

Private bag X15 Kempton Park

1620

Tel: +27 11 607 1330

Fax: N/A

E-mail: rushjL@atns.co.za

129. **Uvesh Gopichund**

ATM Specialist

ATNS

Private bag X15

Kempton Park

1620

Tel: +27 11 607 1285

E-mail: <u>uveshG@atns.co.za</u>

130. Susann Brits

> Manager Business Development Air Traffic & Navigation Services

Private bag X15 Kempton Park

1620, South Africa

Tel: +27 82 569 9849 Fax: +27 11 607 0410

E-mail: susannb@atns.co.za

Leon Nel 131.

Systems Engineer

ATNS

Kempton Park

1620, South Africa Tel: +27 11 6071229

E-mail: leonn@atns.co.za

132. Joe Musandiwa

Senior Manager Business Development

P.O. Box 51008

WierdaPark

0149, South Africa

Tel: +27 11 607 1332 Fax: +27 11 607 1452

E-mail: josephm@atns.co.za

133. Lwazi Janda

Manager, Business Development (Acting)

Block C

Eastgate Office Park

South Boulevard Rd, Bruma

Tel: +27 11 607 1154

E-mail: lwaziJ@atns.co.za

134. Kevin Ewels

ARMA-ATNS

AFI Regional Monitoring Agency

South Africa

Tel:+27 11 9286506

Fax:+27 11 9286546

Mobile: 0820854045

E-mail: afirma@atns.co.za

135. Nomthandzo Thandi Mosupye

Senior Manager: Marketing &

Communications

ATNS

Private Bag x15

Kempton Park 1612

Tel: +27 11 607 1399

E-mail: thandime@atns.co.za

SUDAN

136. Yahia Elheday

Flight Operations Director

Civil Aviation Authority

P O Box 430,

Khartoum

Sudan

Tel: +249 9 12912467

Email: yelheday7@gmail.com

137. Abu Bakr Alsiddig

Deputy Director ANSSU

Sudan Civil Aviation Authority

P.O. Box 430

Khartoum, Sudan

Tel: +249 123 499 420

E-mail: abubakratco@live.com

138. Yahia Hassan Elhoda Mohamed

Flight Operations Director

Sudan Civil Aviation Authority

P.O. Box 430

Khartoum, Sudan

Tel: +249 123 499 420

E-mail: Yelheday7@gmail.com

SWAZILAND

139. Douglas F. Litchfield

Representative of Swaziland on the Council

of ICAO

999 University Street

Suite 15.50

Montreal

Ouebec, Canada H3C 5J9

Tel: +1-514-583-8363

Fax: +514-954-6756

E-mail: sadc@icao.int

140. Simo Shongwe

ANS Inspector

Swaziland Civil Aviation Authority

P.O. Box D361

The Gables

Ezulwini

Tel: +2684046711

Fax: +26825184084

E-mail: simo@swacaa.co.sz;

simoshoe@yahoo.com

141. Solomon Dube

Director General

Swaziland Civil Aviation Authority

P.O. Box D361

The Gables

Ezulwini

Tel: +268 2404 6617

Fax: +268 2404 6694

E-mail: solomon@swacaa.co.sz

TANZANIA

142. Charles M. Chacha

Director, ANS

Tanzania Civil Aviation Authority

P.O. Box 2819

Dar es Salaam; Tanzania E-mail: cchaha@tcaa.go.tz

143. Saidi A. Onga Chief ATM

Tanzania Civil Aviation Authority

P.O. Box 2819

Dar es Salaam; Tanzania E-mail: songa@tcaa.go.tz

144. Aspedito S. Mfugale

Chief, AIS

Tanzania Civil Aviation Authority

P.O. Box 2819

Dar-es-Salaam; Tanzania E-mail: amfugale@tcaa.go.tz

145. Valentina Kayombo

Chief Air Navigation Engineer Tanzania Civil Aviation Authority

P.O. Box 2819

Dar-es-Salaam; Tanzania E-mail: <u>vkayombo@tcaa.go.tz</u>

146. Clara Mpili

Principal CNS Inspector

Tanzania Civil Aviation Authority

P.O. Box 2819

Dar-es-Salaam; Tanzania E-mail: cmpili@tcaa.go.tz

147. Rodney Chubwa

Senior Business Financial Analyst

P O. Box 2819

DAR ES SALAAM

Tel: +255 22 2198100 Fax: 255 22 284 4300

Email: rchumbwa@tcaa.go.tz

148. Jude Patrick Mkai

Chief Aerodromes & ANS Inspector

Tanzania CAA

P.O.Box 2819

DAR-ES-SALAAM

Tel: +255 754 694880 E-mail: jmkai@tcaa.go.tz

TCHAD

149. Mahamat Saleh Douga

Directeur General de l'Autorité de

l'Aviation Civile

Tchad

Tel: +235 66 272890 Fax: 235 22522909

E-mail: douga.mahamatsaleh@yahoo.fr

150. Brahim Guihini Dadi

Directeur de l'exploitation Technique et des

Infrastructure BP. 96 Ndjamena

Tchad

Tel: +235 99 91 92 76 Fax: +235 22 52 29 09

E-mail: brahimdadi@yahoo.fr

151. Traoguingue Sarahaoubaye

Chef de Division (CNS/ATM)

Autorite de l'Aviation Civile

N'Djamena - Tchad

B.P. 96

Tel: +235-66298002 Fax: +325-22522909

E-mail: Sarabaye kk@yahoo.fr

TOGO

152. Pelenguei Magnourewa

Chef Service Navigation

Aérienne/Inspecteur

ANAC-TOGO

BP: 2699 Boulevard de la paix

Lomé; Togo

Tel: +228222 63740

Mobile: +22890885061

Fax: +228 222 60860

Email: pelengueismael@yahoo.fr

pelengueimagnourewa@yahoo.fr

TUNISIA

153. Mohamed Ali Ben Abdelsalem

Directeur du Centre de Contrôle Régional à

l'OACA

Office de l'Aviation Civile et Des Aéroports

Aéroport International

Tunis Carthage

E-mail:

mohamedali.benabdessalem@oaca.nat.tn

154. Hatem Oueslati

Sous Directeur de la Sécurité de la Navigation Aérienne et des Aéroports Ministère du Transport Direction Générale de l'Aviation Civile Aéroport International Tunis Carthage

E-mail: hatem.oueslati@mt.gov.tn

UGANDA

155. John Wycliffe Kabbs Twijuke Representative of Uganda on ICAO Council 999 University Street, Montreal Canada

Tel: + 1 514 954 8224 E-mail: <u>uganda@icao.int</u>

156. W. Rama MakuzaManaging DirectorUganda Civil Aviation AuthorityP.O. Box 5536

Tel: +256 414 321426 / 752 756 875

Fax: +256 414 321 401 E-mail: rmakuza@caa.co.ug, aviation@caa.co.ug

157. Zephaniah M. Baliddawa Chairman CAA Board Uganda Civil Aviation Authority P.O. Box 5536 Kampala

Tel: +256 41 321401 E-mail: aviation@caa,co.ug

158. Richard Ruhesi

Ag. Director, Air Navigation Services Uganda Civil Aviation Authority P.O. Box 5536 Kampala

Tel: +256 752643073 Fax: +256 414 320964

E-mail: <u>rruhesi@caa.co.ug.ug</u> / richard.ruhesi@gmail.com

159. John Tusubira Kagoro Director Airports & Aviation Security Uganda Civil Aviation Authority P.O. Box 5536 Kampala

Tel: +256 752 792221

Fax: +256 414 320571 /414 321401

E-mail: jkagoro@caa.co.ug / jkagoro@yahoo.com

160. Nicholas Ndema Senior Technical Officer Ciivil Aviation Authority P.O.Box 5536, Kampala

> Tel: + 256 414 320905 +256 414 320964 E-mail: nndema@caa.co.ug

161. Rebecca Mayanja
Specialist, Frequency planning,
P.O. Box 7376
Kampala

Tel: +256 321 2339 000 E-mail: rmayanja@ucc.co.ug

162. Julis Rubagumya Manager Uganda Revenue Authority UGANDA Tel: + 256 717 440294

163. Faisal Mbalire Senior Air Transport Officer Ministry of Works & Transport P.O. Box 10, ENTEBBE

Email: jrubagumya@ura.go.ug

Tel: +256 778882348

Email: faisal.mbalire@gmail.com

164. Anania Mbabazi Board Member Civil Aviation Authority P.O. Box 5536 Kampala Tel: +256-7512 743688

Tel: +256-7512 743688 Email: ambabazi@aim.ug

165. Benard Wandera
Ag. Director
East Africa Civil Aviation Academy
P.O.Box 333
SOROTI, UGANDA
Tel: +256 754490015

166. Clare Agaba

Fax: +256454461292

Manager Finance Civil Aviation Authority P.O. Box 5536 Kampala, Uganda

Tel: + 256 75 648323 Email: <u>cagaba@caa.co.ug</u>

167. Nigel Sanders

Senior Regional Air Transport Officer

UNWFP

Clement Hill land, Kampala, Uganda Tel: +256-757 799510

E-mail: Nigel.Sanders@wfp.org

168. Dorothy Kaweesi

Board Member

Civil Aviation Authority

P.O.Box 5538 KAMPALA

Tel: +256 776 699991/+256 752 699991 E-mail: dorotykaweesi@yahoo.com

L-man. dorotykaweesi@yane

169. Ronny Barongo

Ag. Manager SMS/QA Civil Aviation Authority

P.O.Box 5536 KAMPALA

Tel: +256 414 320906

E-mail: rbarongo@caa.co.ug

170. Kahirita Ngabirano

Under Secretary Ministry of Defence P.O.Box 3798

KAMPALA, UGANDA Tel: +256 772 473250

Tel: kahiriitafrancis@yahoo.co.ug

171. Ignie Igunduura

Manager Public Affairs Civil Aviation Authority

P. O. Box 5536

Kampala, Uganda Tel: +256 414 32 1437

Fax: +256 414 32 1401

E-mail: iigunduura@caa.co.ug

172. Dolores Mutyaba
Manager Economic Regulation
Civil Aviation Authority

P.O. Box 5536 Kampala, Uganda

Email: dmutyaba@caa.co.ug

173. John Bulindi-Kyojo

Manager Operations

Civil Aviation Authority

P.O. Box 5536

Kampala

Tel: +256 752 765 036 Email: jbulindi@caa.co.ug

174. Fred Bamwesigye

Director Human Resource & Administration

Civil Aviation Authority

P.O. Box 5536

Kampala

Tel: +256 752 643093

E-mail: fbamwesigye@caa.co.ug

175. Sebastian Cherotin

Commander

Joint Air Defence Co-ordination Centre

Uganda Peoples Defences Force

P.O. Box 105

Civil Aviation Authority

P.O.Box 5536 Kampala

Tel: +256 2 632857

176. David Clay Amoni

Ag. MATM

Civil Aviation Authority

P.O. Box 5536

KAMPALA

Tel: +256 751 613119 Fax: +256 414 320964

Email: damoni@caa.co.ug

177. Francis Wanyama

FSS Officer

Civil Aviation Affairs

P.O. Box 5536

Kampala

Tel: + 256 754 448 907 Fax: +256 414 320375

E-mail: fwanyama@caa.co.ug

178. Babimpa Alexandar Black Air Traffic Control Officer Civil Aviation Authority P.O. Box 5536 Kampala

Tel: +256 752 954709

E-mail: <u>babimpa5@yahoo.com</u>

Daisy Namono 179.

Board Director

Civil Aviation Authority

P.O. Box 5536

KAMPALA

Tel: +256 772 697904

Email: namono_2000@yahoo.com

180. Justin Epellu-Opio

Board Member

Civil Aviation Authority

P.O. Box 5536

Kampala

Tel: 256 782 794448

Email: jepela@yahoo.com

Gerald Harry Ekinu 181.

Senior Economist

P. O. Box 10

Entebbe

Tel: +256 772470611

Email: ghekinu@yahoo.co.uk

182. Silver Kaija

Assistant Commissioner Air Transport

Ministry of Works & Transport

ENTEBBE

Tel: +256 772 454286 +256 414 320135

E-mail: skaij@yahoo.com

183. Ronald Wesonga

Systems Manager

Department of MET

Uganda

P. O. Box 7025

Tel: 256 772 454680

Email: wesonga7@hotmail.com

184. Jackson Rwakishaija

Quality Manager

Meteorology

P.O. Box 3

Entebbe

Tel: +256 414 320920

Fax: +256 414 321403

Email: jacskonrwakishaija@gmail.com

Sam Wonekha

Manager Upcountry Airports

Civil Aviation Authority

P. O. Box 5536

KAMPALA

Tel: +256 414 321465

Fax: +256 414 321401

Email: swonekha@caa.co.ug

186. Ruth Apolot

Senior Engineer Planning & Development

Civil Aviation Authority

P.O. Box 5536

Kampala

Tel: +256 773 663163/755 773163

Email: rapolot@caa.co.ug

187. Daniel Wanjala

Senior ATM Inspector

Civil Aviation Authority

P. O. Box 5536

Kampala

Tel: +256 712 926402

Email: dwanjala@caa.co.ug

188. Frank Wananda

Senior ATM Officer

Civil Aviation Authority

P.O. Box 5536

Kampala

Tel: +256 779 262632

Email: fwananda@yahoo.co.uk

189. Aloysius Mulekezi

Principal Communications Officer (AIS)

Civil Aviation Authority

P.O. Box 5536

KAMPALA

TEL: +256 772 210891

Email: amulekezi@caa.co.ug

aloysm2000@yahoo.co.uk

190. Agnes Kobusinge

Senior Technical Officer

Civil Aviation Authority

P. O. Box 5536

Kampala

Tel: +256 782 042995

Email: akobusinge@caa.co.ug

191. Ayub Sooma Manager Aerodromes Maintenance Civil Aviation Authority P.O. Box 5536 **KAMPALA**

> Tel: ++256 752 507618 Email: asooma@caa.co.ug

192. Kiyita M. Kyambadde Board Member Civil Aviation Authority P.O. Box 5536 Kampala

Tel: +256 772 774432 Email: kmkiyita@gmail.com

193. Paul Birungi Kajura Pilot, UPDAF P.O. Box 386 Entebbe

> Tel: +256 772 509934 Email: birahaza@yahoo.com

194. Norbert Luyombya Airport Operations Assistant Civil Aviation Authority P O Box 5536 Kampala Tel: +256 712687909

Email: nluyombya@caa.co.ug

Geofrey Okot Principal ATMO/Planning, Training & ICAO Liaison Civil Aviation Authority

P.O. Box 5536 KAMPALA

Tel: +256 414320906 +256 772686721 Fax: +256 414 320964 E-mail: gokot@caa.co.ug

Alex Wanda 196. Principal Planning Engineer Civil Aviation Authority P.O.Box 5536 KAMPALA

> Tel: +256 712 330055 Fax: awanda@caa.co.ug

197. Alex Albinus Ochan **ATM Specialist** Civil Aviation Authority P.O. Box 5536 Kampala

> Tel: +256 752 760935 Fax: +256 414 320964

Email: ochanalex@yahoo.co.uk

198. Sarah Sebunya **Corporation Secretary** Civil Aviation Authority P.O. Box 5536 **KAMPALA**

> Tel: +256 752 710138 Fax: +256 414 321138 Email: ssebunya@caa.co.ug

199. Moses Kaniike Ag. Manager AIM Civil Aviation Authority P.O.Box 5536 KAMPALA

> Tel: +256 414 782813789 Fax: +256 414 320964 Email: mkaniike@caa.co.ug

200. Samalie Kisekka Director Finance Civil Aviation Authority P.O. Box 5536 Kampala

Tel: +256 752 481300 Email: skisekka@caa.co.ug

201. Margret Kagendo **SATM Officer** Civil Aviation Authority P.O. Box 5536 **KAMPALA**

> Tel: + 256 775 344633/792851744 Email: kaggs28@yahoo.com

202. Hope Kamusiime Manager Quality Assurance Uganda Civil Aviation Authority P.O. Box 5536 Kampala

Tel: +256 751 595071

Email: hkamusiime@caa.co.ug

203. Okello Thomson

Operations Officer

Uganda Civil Aviation Authority

P. O. Box 5536

Kampala

Tel: +254 772 434 716 E-mail: tokello@caa.co.ug

204. Peter Asiimwe

Technical Officer CAA (Uganda)

P. O. Box 5536 Kampala

Tel: +256 776305042 / 701305042

E-mail: pasiimwe@caa.co.ug

USA

205. Cornelia Wilson-Hunter

Manager

Safe Skies for Africa Program

1200 New Jersey Ave SE; W88-304

Washington, DC 29590

United States

Tel: +1 202 366 9521 Fax: + 202 493 2216

E-mail: cornelia.hunter@dot.gov

206. Susan Mcdermott

Deputy Assistant Secretary for Aviation and

International Affairs

1200 New Jersey Ave SE; W88-304

Washington, DC 29590

United States

Tel: +1 202 366 9521 Fax: +1 202 493 2216

E-mail: susan.mcdermott@dot.gov

207. Moira D. Keane

FAA Representative in Africa

Office of International Affairs-API -Federal

Aviation Administration

c/o US Embassy - Dakar, Senegal

Tel: +221-33-829-2180 Mob: +221-77-637-6944

E-mail: mo.keane@faa.gov

208. Dennis L. Jones

Senior Air Safety Investigator

Office of Aviation Safety

Major Investigations division (AS-10)

490 L'Enfant Plaza East S.W.

Washington, DC 20594

Tel: +202+314-6321 Fax: +202-314-6329

E-mail: jonesd@ntsb.gov

ZAMBIA

209. Alex Sinyangwe

Chief ATC Officer

Dept. Of Civil Aviation

P O Box 50137

Lusaka

Tel: +260 211 253250 / 0977421424

Fax: +260 211 251841

E-mail: asinyangwe@yahoo.com

210. Ariel Henry Phiri

Systems Development Engineer

National Airports Corporation

Tel: +260 211271044 Ext. 301 /

+260211271037

Fax: +260 211271118

E-mail: ariel.phiri@lun.aero

211. Harrison John Banda

Chief Tels. Officer

Box 50137

Lusaka

Tel: +260 955 880699

Fax: +260 211 251841

E-mail: <u>harryban16@hotmail.com</u>

212. Edward Bonnie Manjolo

Manager Air Traffic Services

National Airports Corporation Ltd

PO Box 30175, Lusaka

Zambia

Tel: +260978694395

Fax: 260211271118

E-mail: edwardmanjolo@yahoo.com

ZIMBABWE

213. David Chawota

General Manager/CEO

Civil Aviation Authority of Zimbabwe

P. Bag CY 7716, Coursewqy

Harare

Tel: +263 4 585093

Fax: 263 4 585096

Email: dchawota@caaz.co.za

E-mail:

214. **Emmond Chaves** Airports of Mozambique Tel: +25882597400

Email: emmond.chares@aeroports.com

ACI

215. **David Camper**

> Director, Safety & Technical Airports Council International PO 302

800 Rut du Square Victoria

Montreal, Quebec H47 168, Canada

Tel: +1 514 654 1216 Fax: +1 514 373 1201 E-mail: <u>dgamper@aci.ero</u>

AFRAA

Dr. Elijah Chingosho 216.

AFRAA Secretary General

Red Cross Road

South C off Mombasa Road

P O Box 20116

Nairobi 00200 – Kenya

Tel: +254 737 085 456

Fax: +254 600 1173

E-mail: echingosho@afraa.org chingoshoe@hotmail.com

AFCAC

217. Mesfin Fikru Woldeyohannes

Director Safety and Technical Services

AFCAC

Leopold Sedar Senghor International Airport

BP 2356

Dakar, Sénégal

Tel: +221 33 859 8812 Fax: +221 33 820 7018 E-mail:mfikru@afcac.org

218. Fidelis C. Onyeyiri

> Technical Adviser to Secretary General African Civil Aviation Commission

Leopold Sedar Senghor International Airport

BP 2356

Dakar, Sénégal

Tel: +221 33 859 8800 Fax: +221 33 820 7018

ASECNA

Appolin Komguem Magni 219.

Operations Manager ASECNA

BP 4063 Douala

Tel: +237 96210004 /+237 99002250

Fax: +237 33429292

E-mail: apollink@yahoo.com

220. Halarau Djibo

Responsable des opérations p.i.

ASECNA BP 1096 Niger

Tel: +227 94 60 87 13

E-mail: halaroub@vahoo.fr

221. Claire-Josette Obame-Edou

Directeur de l'Exploration Technique

Agence Pour la Sécurité de la Navigation

Aérienne en Afrique et a Madagascar

Direction Générale

32-38, avenue Jean Jaurès

Dakar Sénégal

BP 3144

Tel: + 221 33 849 68 08 Cell: + 221 773332788

Fax: +221 33 823 46 54

E-mail: obame edoucla@asecna.org

222. Kokouvi Atchrimi

Chief Operations

ASECNA BP 80305

Lomé: Togo

Tel: 228 9011 9878 / 2226 2101 Email: stph_atch@yahoo.fr

atchrimi@ascna.org

223. Sanogo Tene Issabre

Agent d'encadrement

ASECNA - BP3144 Dakar Sénégal

Tel: +221-338695243 Mob: +221 77 960 3734 Fax: +221-338203784 E-mail: tisanogo@yahoo.fr

224. Dispama Jean-Paul ASECNA Burkina Faso 01 BP 63 Ouagadougou Tel: +226 70 291 090

+226 76 555 505 Fax: +226 50306557

E-mail: asecna.dfca@yahoo.fr

225. Gil-Esopi Bolekia Bueriberi ATS Manager

ASECNA Malabo B.P. 416

Equatorial Guinea Tel: + 240 222273944

Fax: +240 333 093501

E-mail: <u>guineena@asecna.org</u>/ <u>guilbokekia@yahoo.com</u>

226. Gustave Coffi Dovonou Responsable des Opérations

ASECNA BP: 70 Ndjamena

Tchad

Tel: +235 63302226

Email: dovonouf@asecna.org

227. Gakou Abdoul Keder

Director of AIS

Responsible of Op

Responsible of Operations

ASECNA

Nouakchott, Mauritania

Tel: +222 36681198/22245584 E-mail: <u>Gakouabd@ascena.org</u> <u>kader1032000@yahoo.fr</u>

228. Assoumane Aboubacar Civil Aviation Engineer

ASECNA/AANN P O Box 1096

Niger

Tel: + 227 96968529 Fax: + 227 20 73 5895

Email: aboubacar@yahoo.fr

229. Sall Aminata Diop

ATM Project Manager

Direction Générale

ASECNA - Dakar

32-38 Av. Jean-James Tel: +221 772213447 /

el: +221 7/2213447 / +221 338695640

E-mail: sallaminata@asecna.org

230. Sidi Kone

Responsable des opérations

Abidjan 15 BP 918

Tel: +225 21715880 /

+225 0530 7947 Fax: 225 2127 7171

E-mail: konesidi@wasecna.org

231. Wodiaba Samake

Chef du Département Navigation Aérienne

Direction Générale ASECNA

32-38, AV. Jean James

Dakar, Sénégal

Tel: +221 775298769 Fax: 221 33820752

E-mail: samakewod@asecna.org

232. Mamadou Diop

Chef du Département Ingénierie et

Prospective

Direction Générale ASECNA

32-38, AV. Jean James

Dakar, Sénégal

Tel: +221 33 869 5120

E-mail: diopmam2@asecna.org

233. Roland Kameni Doudie

Responsable Etudes et Développement

Direction Générale ASECNA

32-38, AV. Jean James

Dakar, Sénégal

E-mail: kamenirol@asecna.org

234. Apollin Magni Komguem

Responsable des Operations

B.P. 4063

Douala, Cameroun

Tel: +237-99002250

Fax: +237-33429292

E-mail: komguemmagniapo@asecna.org

apollink@yahoo.fr

235. Gbaguidi Carin

Active Director of ATS

Representation ASECNA

Tel: +229-94013210/ 97481483 E-mail: caringba@yahoo.fr

236. Mawule-Atikpo-Amah Ayayi

Responsable des Operations

ASECNA

Moroni, Comores

P.O. Box 2527, Comores

Tel: +269 773 1593 Fax: +269 773 2613

E-mail: mauleatikporama@ascena.org

237. Atchrimi Kokouvi

Responsable des Operations

ASCENA – Togo B.P. Box 80305

Lome- Togo

Tel: +228 22 26 2102 Mob: +228 9011 9878

E-mail: <u>steph_atech@yahoo.fr</u> atchrimikok@ascena.org

238. Sidy Gueye

Responsable des Opérations par intérim

Représentation ASECNA Sénégal

Tel: +221 33 869 2307 Fax: +221 33 820 0656 E-mail: sgueye@yahoo.fr

BAGASOO

239. Emmanuel Akatue

Executive Director

BAGASOO

Abuja-Nigeria

Tel: +234-104545130 Mob:+234-812999982 E-mail: tbah@bagasoo.org

240. Tidiane Bah

Technical Coordinator - Flight Operations

BAGASOO Abuja-Nigeria

Tel: +234-8086662135

E-mail: eakatue@bagasoo.org

BOEING

241. Chamson Andjorin

Director Boeing

Aviation Safety AFI,ME P O Box 54289, Dubai Tel: +971561741500

E-mail: chamsoun.andjorin@boeing.com

CANSO AFRICA

242. Boni Dibate

Project Liaison Officer Eastgate Office Park

South Boulevard Rd

Bruma South Africa

Tel: +27 11 607 1001

Fax: +27 11 607 1001

E-mail: boni.dibate@canso.org

EAC-CASSOA

243. Mtesigwa Maugo

Executive Director

Plot 41/43 Circular Road

EAC-CASSOA

P.O. Box 873

Entebbe, Uganda

Tel: +006-752-332-047

Tel: +006-312-266-930

E-mail: mmaugo@cassoa.org

244. Robert Mwesigwa Nviiri

Technical Coordinator

EAC-CASSOA

Plot 41/43 Circular Road

P.O. Box 873

Entebbe, Uganda

Tel: +256 414 322 047

Fax: +256 414 322 049

E-mail: rmwesigwa@cassoa.org

245. Luke Kangogo Kittony

Manager, Airworthiness

EAC-CASSOA

Plot 41/43 Circular Road

P.O. Box 873

Entebbe, Uganda

Tel: +256 414 322 047

Fax: +256 414 322 049

E-mail: lkittony@cassoa.org

246. Mr. Ambrose Akandonda

EAC CASSOA

P.O. Box 873

Entebbe, Uganda

Tel: +256 414 322047

Email: <u>aakandonda@gmail.com</u>

COSCAP-UEMOA

247. Manzi Nika Meheza

Regional Inspector, Aerodromes

01 BP 6159 Ouagadougou Burkina Faso

Tel: +226-79205490 Fax: +226-50304505 E-mail: meheza@yahoo.fr

EAST AFRICAN COMMUNITY

248. Ladislaus Matindi

Principal Civil Aviation Officer

P.O. Box 1096 Arusha, Tanzania

Tel: +255-27-2504253/8 Mobile: +255-754326892 Fax: +255-27-2504255/4481 E-mail: matindi@eachq.org

IATA

249. Grobotek Tanja

Assistant Director SO&I

IATA

88 Stella Street, Johannesburg

Tel: +27 11 523 2714 Fax: 27 11 523 2704 E-mail: grobotekt@iata.org

250. Gaoussou Konate

Regional Director - SO&I, AFI

Private Bag X9 Postnet Suite 970

Benmore 2010, South Africa

Tel: +27-115232732 Fax: +27-115232704 E-mail: konateg@iata.org

IFATCA

251. Keziah P. A. Ogutu

Executive Vice-President Africa and Middle

East

P.O. Box 56819 – 00200

Nairobi, Kenya

Tel: +254 722 386 001 Fax: +254 20 827 102

E-mail: <u>kezogutu@yahoo.com</u> <u>evpafm@ifatca.org</u>

IFALPA

252. Souhaiel Dallel

Executive Vice-President

IFALPA

Residence Amine Apt. A6

Berges du Lac II 1053 Tunis, Tunisia Tel: +21698320771

E-mail: souhaiel.dallel@topnet.tn

ROBERTS F.I.R.

253. Soumah Abdourahamane

Air Traffic Control Officer Roberts Flight Information Region Post Office Box 79, Robertsfield 1520 Harbel, Margibi County

Liberia

Tel: +231 886 74 5534 E-mail: abdstozo@yahoo.fr

254. Jonathan M. Kolako

Head of AIS

Roberts Flight Information Region Post Office Box 79, Robertsfield 1520 Harbel, Margibi County

Liberia

Mobile: +231 886 900 555

Fax: Nil

E-mail: jmkolako@hotmail.com

SITA

255. Getaneh Desta Woldemichael

Business Development Director - NESA SITA - 18 Eglin Rd., Sunninghill, 2157

Sandton, Johannesburg, South Africa

Tel: +27 11 517 7082 Mob: +27 8900 3195 Fax: +27 86 545 2997

E-mail: desta.getaneh@sita.aero

ICAO

256. Benjamin Raymond

Secretary General

999 University Str. Montreal Canada

E-mail: Secgen@icao.int

257. Nancy Graham

Director, Air Navigation Bureau 999 University Str. Montreal Canada

Tel: +1 514 951 2265 E-mail: gnancy@icao.int

258. Meshesha Belayneh

Regional Director

ICAO ESAF

P.O. Box 46294 - 00100

Nairobi, Kenya

Tel: +254 20 76 2 2394 Fax: +254 20 762 1092

E-mail: MBelayaneh@icao.int

259. Mam Sait Jallow

Regional Director

ICAO WACAF

Dakar, Senegal

E-mail: MJallow@icao.int

260. Boitshoko Sekwati

Deputy Regional Director

ICAO ESAF

P.O. Box 46294 - 00100

Nairobi, Kenya

Tel: +254 20 762 2370 Fax: +254 20 762 1092

E-mail: BSekwati@icao.int

261. Evalou Gnang

Acting ICAO Deputy Regional Officer

ICAO WACAF Dakar, Senegal

E-mail: EGnang@icao.int

262. Prosper Zo'o Minto'o

Regional Officer

Communication, Navigation & Surveillance

ICAO ESAF

P.O. Box 46294 – 00100

Nairobi, Kenya

Tel: +254 20 76 2 2367 Fax: +254 20 762 1092

Tax. +234 20 702 1072

E-mail: PZoomintoo@icao.int

263. Seboseso Machobane

Regional Officer,

Air Traffic Management

ICAO ESAF

P.O. Box 46294 - 00100

Nairobi, Kenya

Tel: +254 20 76 2 2372 Fax: +254 20 762 1092

E-mail: SMachobane@icao.int

264. Lambert Ndiwaita

Regional Officer

Aerodromes and Grounds Aids

ICAO ESAF

P.O. Box 46294 - 00100

Nairobi, Kenya

Tel: +254 20 76 2 2371

Fax: +254 20 762 1092

E-mail: LNdiwaita@icao.int

265. Milton Tumusiime

Regional Officer, Flight Safety

ICAO ESAF

P.O. Box 46294 - 00100

Nairobi, Kenya

Tel: +254 20 76 2 2675 Fax: +254 20 762 1092

E-mail: MTumusiime@icao.int

266. Nabintu Ntakobajira

Administration Officer

ICAO ESAF

P.O. Box 46294 - 00100

Nairobi, Kenya

Tel: +254 20 76 2 2369

Fax: +254 20 762 1092

E-mail: NNtakobajira-zahinda@icao.int

267. Benoit Okossi

Regional Officer

Aeronautical Meteorology

ICAO WACAF

Dakar, Senegal

E-mail: AOkossi@icao.int

268. George Baldeh

Regional Officer,

Aeronautical Information

ICAO WACAF Dakar, Senegal

E-mail: GBaldeh@icao.int

269. Eugene Voudri Regional Officer

24

Flight Safety ICAO WACAF Dakar, Senegal

E-mail: EVoudri@icao.int

270. Sainarayan A.Environment Officer999 University Str. Montreal Canada ICAO, Montreal

E-mail: asainavayan@icao.int

APPENDIX 1.2A

Status of Implementation of select Conclusions/Decisions of APIRG/17 Meeting — Action Plan —

Conclusion No Strategic Objective*	Title of Conclusion	Text of Conclusion	Responsibility	Deliverable	Action Agreed by ANC on 8 March 2011 (ANC 186-6)	Reporting/ Completion date
C 17/3	Next Generation of	That, States in the AFI Region	States	Qualified and	Request Secretariat to	2011
	Aviation	take necessary actions to ensure		competent	explore means to support	
A	Professionals	that an adequate number of		aviation	States in the AFI Region to	
		qualified and competent aviation professionals to operate, manage		professionals	improve this situation and attract and retain competent	
		and maintain the future			personnel to work in the	
		international air transport			aviation field.	
		systems is developed and			u viation fiera.	
		retained.				
C 17/4	Mechanism for Data	That States that have not done so,	States	Implementation	Support the conclusion to	
	Collection to support	are requested to establish, when		of mechanism	establish a mechanism to	2011
D	Regional	possible, a mechanism for data		and information	collect data to support	
	Performance Metrics	collection, processing and		of regional	Regional performance	
		storage and provide the		performance	metrics.	
		information to the corresponding		metrics		
		Regional Office for the identified				2011
		regional performance metrics.				2011

Conclusion No Strategic Objective*	Title of Conclusion	Text of Conclusion	Responsibility	Deliverable	Action Agreed by ANC on 8 March 2011 (ANC 186-6)	Reporting/ Completion date
C 17/7	Establishment of	That:		Regional	Noted actions taken in the	2011
	Regional Aviation			Aviation Safety	AFI Region to implement	
A	Safety Teams	 a) ICAO Regional Offices should be the champions in the establishment of Regional Aviation Safety Teams (RAST); and b) The Terms of Reference of the RAST should be established so that in soliciting participants from States, appropriate individuals are identified for participation. 		Teams (RAST)	RASTs.	

Conclusion No Strategic Objective*	Title of Conclusion	Text of Conclusion	Responsibility	Deliverable	Action Agreed by ANC on 8 March 2011 (ANC 186-6)	Reporting/ Completion date
C 17/10 A	Aerodrome Certification	That: States which have not done so should while developing their legislative frameworks ensure that Aerodrome Inspectors are adequately empowered to impose operating restrictions and sanctions at aerodromes in cases where non-conformances have been identified; and b) where aerodrome certification has not been implemented, the Aerodrome Operators should commit to certification of their aerodromes by 2011.	States	Certification of aerodromes	Support the conclusion and request States to address the lack of aerodrome certification activities and the implementation of runway and safety areas (RESA).	2011
C 17/15 D	Development of an AFTN Database	That: a) States provide AFTN centers with statistics software for the automation of AFTN data collection; and b) ICAO develops a secured data base to facilitate web-based electronic compilation of AFTN statistical data collection and monitoring.	States	Statistics software Web-based database	Noted.	2011

Conclusion No Strategic Objective*	Title of Conclusion	Text of Conclusion	Responsibility	Deliverable	Action Agreed by ANC on 8 March 2011 (ANC 186-6)	Reporting/ Completion date
C 17/25 D	Implementation of CPDLC	That, States implement CPDLC procedures for en-route operations in their managed oceanic and remote continental airspace.	States	CPDLC Procedures	Noted.	2011
C 17/26 D	Implementation of RCP concept	a) That States take the advantage of RCP concept stated in ICAO Doc 9869 to improve the provision of aeronautical mobile service (AMS) meeting service level agreements; and b) ICAO support the implementation of the RCP concept through Regional Seminars and Workshops.	States	Meeting service level agreements Seminars/ Workshops	Noted and support the implementation of the RCP concept through regional seminars and workshops.	2011
C 17/28 D	Need for a High Level Meeting on AFI GNSS Strategy	That, in order to assist AFI States in making an informed decision on the regional strategy for the introduction of GNSS applications, AFCAC organize as a matter of urgency a high level meeting in coordination with ICAO, ASECNA, IATA, AFRAA and other relevant stakeholders.	AFCAC	Meeting as a matter of urgency	Noted.	Completed

Conclusion No Strategic Objective*	Title of Conclusion	Text of Conclusion	Responsibility	Deliverable	Action Agreed by ANC on 8 March 2011 (ANC 186-6)	Reporting/ Completion date
C 17/34 D	ICAO Position for the ITU WRC-2012	That, States and Air Navigation Service Providers (ANSPS): a) continue their efforts on implementation of the relevant elements of ICAO Assembly Resolution A32-13 and in particular, participate in the preparatory work of the ITU and the ATU for WRC; and b) continue to assign high priority to the tasks relating to the protection and availability of Radio frequency spectrum allocated to aeronautical services and in particular, actively participate in the relevant activities of the ITU-R and ATU.	States/ANSPs	Protection of Radio frequency spectrum	Noted. The ANC acknowledges the efforts made by AFI States in supporting ICAO policies at ITU Conferences.	2011
C 17/38 D	Non-application of charges for the utilization of aeronautical frequency spectrum	That, AFI States refrain from subjecting Air Navigation Service Providers to charges for the utilization of Aeronautical Frequency Spectrum, including aeronautical communications supported by VSAT Stations.	States	Non-application of charges for the utilization of aeronautical frequency spectrum	Noted and applauds the implementation of VSAT services in the AFI Region.	2011

Conclusion No Strategic Objective*	Title of Conclusion	Text of Conclusion	Responsibility	Deliverable	Action Agreed by ANC on 8 March 2011 (ANC 186-6)	Reporting/ Completion date
C 17/42 D	Resolution of Missing Flight Plans Problem	That, in order to effectively address the problem of missing flight plans between AFI ACCS, AFI states: take immediate measures to ensure that standard requirements for flight plan processing are adhered to; ensure that all FIRs collect/record information on missing flight plans and exchange such information/data with other FIRs; ensure that ACCs/FICs respond to queries from other ACCs/FICs regarding missing flight plans on a timely basis, providing details that might assist not just the affected firs but others in resolving the causes for missing flight plans; and bring the trend information/data on missing flight plans to the attention of the TAG for further action.	States	Solve missing flight plan problem	Noted and acknowledge that there are areas of no/poor flight plan coordination that need to be improved.	2011

Conclusion No Strategic Objective*	Title of Conclusion	Text of Conclusion	Responsibility	Deliverable	Action Agreed by ANC on 8 March 2011 (ANC 186-6)	Reporting/ Completion date
D D	Implementation of Strategic Lateral Offsets (SLOP) in the AFI Region	That, AFI States implement SLOP within their areas of responsibility, by AIRAC effective date 30th November 2010, in line with provisions in PANS-ATM Doc 4444 Chapter 16 and the following guidance: a) SLOP will be applied in those oceanic FIRs where fixed routes are established; b) SLOP will be applied in all areas of the continental AFI Region except in those areas where ATC separation is provided by surveillance, unless approved by the State; and c) SLOP will be applied in oceanic random routing areas (AORRA and IORRA) with effect from the target date of AIRAC date of 2 June 2011.	States	Implement SLOP	Noted. The Commission welcomed this positive development. The increased reliance on highly accurate navigation systems in African airspace increases the possibility of collision should a loss of vertical separation occur to aircraft in the same route. The ANC also noted that this is particularly good news in a region with challenging geography, vast remote regions, communications deficiencies and largely procedural air traffic control.	2010/2011

Conclusion No Strategic Objective*	Title of Conclusion	Text of Conclusion	Responsibility	Deliverable	Action Agreed by ANC on 8 March 2011 (ANC 186-6)	Reporting/ Completion date
C 17/46	AFI PBN	That:				
D	Implementation Regional Plan	the AFI Regional PBN implementation plan is updated and endorsed as at Appendix G 3.4D to this report, to more accurately reflect PBN implementation goals in Assembly Resolution A36-23, guidance in the PBN Manual (Doc 9613), and regional planning guidance provided by APIRG; and		Update AFI Regional PBN implementation plan	Noted .The Commission encourages the region to work towards the implementation of PBN.	2011
		Implementation Plan be included in AFI Doc 003.				
C 17/51 D	Lowering of RNAV/RNP Routes UM214 and UM215	That, the ICAO Regional Offices carry out further consultations with the States concerned about the lowering of RNAV/RNP routes UM214 and UM215 from FL330 down to FL320, taking			Noted.	2011
		into account operational considerations.				

Conclusion No Strategic Objective*	Title of Conclusion	Text of Conclusion	Responsibility	Deliverable	Action Agreed by ANC on 8 March 2011 (ANC 186-6)	Reporting/ Completion date
C 17/52	Dissemination of a	That, pursuant to the SP AFI/08			Noted . The Commission	Completed
	letter inviting	RAN Meeting, Recommendation			encourages the	
D	proposals for	6/10, ICAO disseminate, as a			establishment of the AFI	
	establishment of the	matter of urgency, the letter			Flight Procedures	
	AFI Flight	inviting interested States and			Programme (FFP).	
	Procedures	international organizations to				
	Programme (FPP)	submit proposals for				
		establishment and hosting of the				
		AFI FPP.				

Conclusion No Strategic Objective*	Title of Conclusion	Text of Conclusion	Responsibility	Deliverable	Action Agreed by ANC on 8 March 2011 (ANC 186-6)	Reporting/ Completion date
D 17/61 D	Establishment of the AFI Flight Plan Transition Task Force (FPLT TF)	That, in order to enable a harmonized regional implementation of Amendment 1 to the fifteenth edition of PANS-ATM (Doc 4444) in coordination with other ICAO Regions:	ICAO HQ	Task Force	Noted the decision and expressed concern over the progress for the implementation of the ICAO FPL 2012. The Secretariat is called upon to assist the AFI Region wherever possible.	2010/2011
		the AFI Flight Plan Transition Task Force (FPLT TF) is established with the terms of reference (TOR) at Appendix 3.4J to this report; b) the Task Force should, if practical hold its first meeting as soon as possible but no later than September 2010;		Support AFI Region to implement FPL 2012	region wherever possible.	2011
		c) c) AFI States are urged to provide to the Task Force information requested with regard to its studies and assessments, with minimum delay; and				
		d) APIRG noting that its next regular meeting could be in late 2011, directed the ATS/AIS/SAR SG to endorse the regional strategy and plan including changes thereto, on its behalf.				

Conclusion No Strategic Objective*	Title of Conclusion	Text of Conclusion	Responsibility	Deliverable	Action Agreed by ANC on 8 March 2011 (ANC 186-6)	Reporting/ Completion date
C 17/66	Development and	That:				
D	promulgation of contingency plans	a) AFI States develop/update and promulgate contingency plans in accordance with Annex 11 and Annex 15 provisions;	States	Contingency plans	Noted.	2011
		b) AFI States use available ICAO guidance material for the development and promulgation of contingency plans including the template at	States	Contingency plans		2011
		Appendix 3.4K to this report; ICAO Regional Offices carry		Survey		2011
		out a survey on the status of development of contingency plans in the AFI region in order to take remedial actions as necessary; and				2011
		d) ICAO Regional Offices expedite responses to States on matters related to development of contingency plans, as well processes for approval of contingency				
		plans submitted by States.				

Conclusion No Strategic Objective*	Title of Conclusion	Text of Conclusion	Responsibility	Deliverable	Action Agreed by ANC on 8 March 2011 (ANC 186-6)	Reporting/ Completion date
C 17/68 D	Search and Rescue Services	That, with the objective to foster the implementation of SAR services and improvement of SAR systems in the Region, AFI states are: urged to establish joint aviation/maritime rescue coordination centres (RCCs) in order to optimize usage of resources and coordination; b) encouraged to establish sub-regional task forces to progress the development SAR cooperative arrangements and integration of SAR services; c) urged to consider entering into agreements with States that have adequate facilities (within or outside the sub-region) to assist in SAR operations; and d) encouraged to include officials from other State organs who are part of the States SAR organization, in their delegations to relevant ICAO meetings and workshops.	States	SAR services	Noted . The Commission was informed by the Secretariat on several initiatives done in the AFI Region to improve SAR services. The Commission called upon States to make efforts to implement measures requested by this conclusion.	2011

Conclusion No Strategic Objective*	Title of Conclusion	Text of Conclusion	Responsibility	Deliverable	Action Agreed by ANC on 8 March 2011 (ANC 186-6)	Reporting/ Completion date
C 17/82 D	Measures to improve the issuance and dissemination of SIGMET	That: the ICAO Regional Offices of Dakar and Nairobi evaluate the provision of SIGMET information in all AFI MWOs through the RODB and State missions;		SIGMET information	Noted the conclusion observing that similar issues associated with communications exist.	2011
		ICAO Regional Offices encourage States to establish arrangements between adjacent MWOs for the provision of SIGMET information in MWOs where telecommunications or organizational issues are still inadequate;	ICAO Headquarters/ WMO	Arrangements between MWOs		2011
		c) WMO in coordination with ICAO, be invited to provide additional training in the issuance of VA and TC SIGMETs to some MWOs not able to issue the required SIGMETs;	States	Training	The Secretary General is requested to coordinate with WMO for additional training related to issue of VA and TC SIGMETs.	2011
		d) the ICAO Regional Offices of Dakar and Nairobi update the AFI SIGMET guide for additional details of VA and TC test Update AFI SIGMENT guide	2011			
		e) the MWOs provider States endeavor to address the identified deficiencies in the issuance and dissemination of SIGMET.		Address SIGMET deficiencies		2011

Conclusion No Strategic Objective*	Title of Conclusion	Text of Conclusion	Responsibility	Deliverable	Action Agreed by ANC on 8 March 2011 (ANC 186-6)	Reporting/ Completion date
C 17/86 D	Transition from AIS to AIM	That, recognizing the limitations of the current AIS, which does not meet the new global ATM system requirements envisioned by the ATM operational concept, and taking into consideration the ICAO roadmap for the transition from AIS to AIM: a) States that have not yet done so, are urged to develop national plans to implement the transition from AIS to AIM and send them to the ICAO ESAF and WACAF Regional Offices before 31 December 2010; and	States	Develop national plans	Noted. The transition in the AFI Region will benefit if a robust communication infrastructure exists. The Commission called upon the Secretariat to support/monitor the transition of AIS to AIM through regional mechanisms.	2010
		b) AFI AIM implementation task force monitor the progress of transition from AIS to AIM in the AFI Region and support regional and national planning efforts.		Monitor /Support transition AIS to AIM		2011

Conclusion No Strategic Objective*	Title of Conclusion	Text of Conclusion	Responsibility	Deliverable	Action Agreed by ANC on 8 March 2011 (ANC 186-6)	Reporting/ Completion date
C 17/92 D	Development and management of a National e-TOD Programme	That, States, in accordance with sound management principles and procedures, should: develop a framework and a detailed planning including priorities and timelines, for the implementation of a national e-TOD programme; adopt/follow a collaborative approach, involving all concerned parties, in the implementation of e-TOD provisions; and make an inventory of and evaluate the quality of existing terrain and obstacle data sources, and in the case of data collection, consider carefully the required level of details of collected terrain and obstacle data with particular emphasis on obstacle data and associated cost.	States	National e-TOD programme	Noted.	2011

Conclusion No Strategic Objective*	Title of Conclusion	Text of Conclusion	Responsibility	Deliverable	Action Agreed by ANC on 8 March 2011 (ANC 186-6)	Reporting/ Completion date
C 17/97 D	Adoption of the AIS to AIM Transition Roadmap	That, States adopt the roadmap as guidance material to plan, manage and facilitate the global transition from AIS to AIM within the AFI Region including planning of the scope and prioritizing projects and actions for the transition to AIM.	States	AIS to AIM Transition Roadmap	Noted.	2011
C 17/100 A	Development of the AFI web-based Air Navigation Deficiency Database	That, in order to enable States and international organizations to contribute directly to the deficiency database on a continuous basis, ICAO Regional Offices expedite the development of a web-based AFI Air Navigation Deficiencies Data Base (AANDD).	States/ international organizations	Web-based AFI Air Navigation Deficiencies Database (AANDD)	Noted .States/international organizations should contribute to update the deficiencies database.	2011
C 17/105	Amendment of APIRG TOR and Procedural Handbook	That: the Terms of Reference and tasks of the group be amended as at Appendix 7A to this report; and the amendments be reflected in the APIRG Procedural Handbook.		Updated Terms of Reference	Noted. The Commission expressed its support to the establishment of RASG in the AFI Region.	2011

^{*} Note: ICAO established the following Strategic Objectives for the period 2005-2010:

A: Safety - Enhance global civil aviation safety;

B: Security - Enhance global civil aviation security;

C: Environmental Protection - Minimize the adverse effect of global civil aviation on the environment;

D: Efficiency - Enhance the efficiency of aviation operations;

E: Continuity - Maintain the continuity of aviation operations;

F: Rule of Law - Strengthen law governing international civil aviation.

— END —

Methodology for transition to a performance based Global ATM System

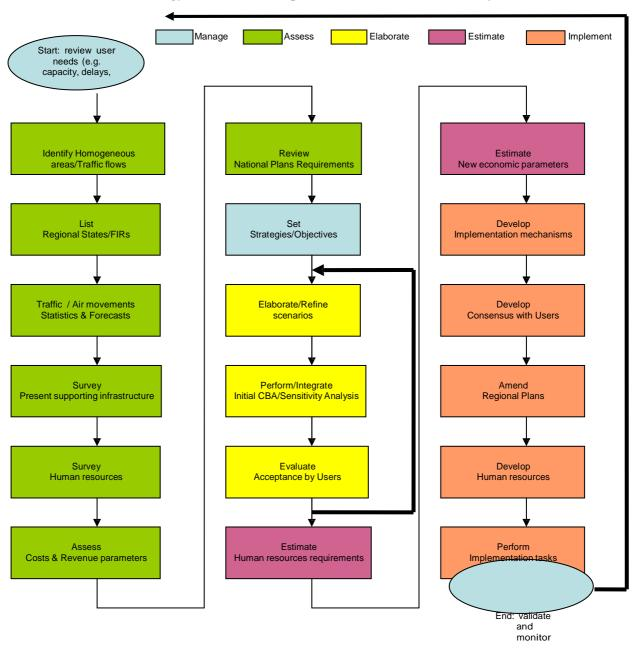


Figure 1. Planning flow chart

Extracted from the Global Air Navigation Plan (Doc 9750), Chapter 1

Transition Approach of the global Performance Manual, Doc 9883

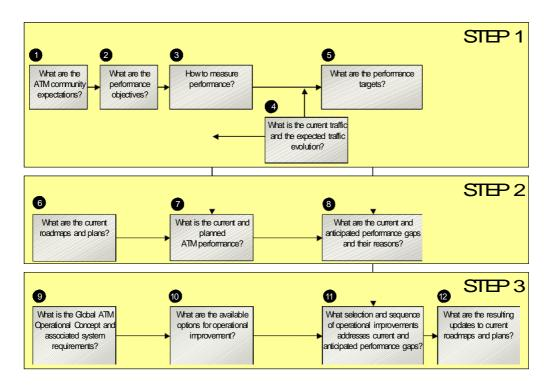


Figure 2 – Performance-based transition approach

Extracted from Part II of the Manual on Global Performance of the Air Navigation System (Doc 9883)

PERFORMANCE FRAMEWORK FORM (Sample)

REGIONAL PERFORMANCE OBJECTIVES /NATIONAL

	Benefits						
Efficiency •	reductions in fuel consumption; ability of aircraft to conduct flight more closely to preferred trajectories; increase in airspace capacity; facilitate utilization of advanced technologies (e.g., FMS based arrivals) and ATC decision support tools (e.g., metering and sequencing), thereby increasing efficiency.						
	Strategy Short tern (2010) Medium term (20						
ATM OC COMPONENTS	TASKS	TIMEFRAME START-END	RESPONSIBILITY	STATUS			
AOM	En-route airspace analyze the en-route ATS route structure and implement all identifiable improvements; implement all remaining regional requirements (e.g. RNP 10 routes); and finalize implementation of WGS-84 monitor implementation progress develop a strategy and work programme to design and implement a trunk route network, connecting major city pairs in the upper airspace and for transit to/from aerodromes, on the basis of PBN and, in particular, RNAV/5, taking into account interregional harmonization; monitor implementation progress GPI/5: performance-based navigation	2005-2008					

PERFORMANCE FRAMEWORK FORM — EXPLANATORY NOTES

- 1. Performance framework form: This form is an output and management form which is applicable to both regional and national planning and includes references to the Global Plan. Other formats may be appropriate but should contain as a minimum the elements described below.
- 2. Performance objective: Regional/national performance objectives should be developed using a performance-based approach that best reflects the necessary activities needed to support regional/national ATM systems. During their life cycle, performance objectives may change depending on the ATM system's evolution; therefore, throughout the implementation process, these should be coordinated with and be available to all interested parties within the ATM Community. The establishment of collaborative decision making processes ensures that all stakeholders are involved in and concur with the requirements, tasks and timelines.
- 3. Regional performance objective: Regional performance objectives are the improvements required to the air navigation system in support of the global performance objectives, and are related to the operating environments and priorities applicable at the regional level.
- 4. National performance objective: National performance objectives a rethe improvements required to the air navigation system in support of the regional performance objectives, and are related to the operating environments and priorities applicable at the State level.
- 5. Benefits: The regional/national performance objectives should meet the expectations of the ATM community as described in the operational concept and should lead to benefits for stakeholders and be achieved through operational and technical activities aligned with each performance objective.
- 6. Strategy: ATM evolution requires a clearly defined progressive strategy including tasks and activities which best represent the national and regional planning processes in accordance with the global planning framework. The goal is to achieve a harmonized implementation process evolving toward a seamless global ATM system. For this reason, it is necessary to develop short (1 to 5 years) and medium term (6 to 10 years) work programmes, focusing on improvements to the system indicating a clear work commitment for the parties involved.
- 7. ATM operational concept components: Each strategy or set of tasks should be linked with associated components of the ATM operational concept. The designators for ATM components are as follows:
- AOM Airspace organization and management
- DCB Demand and capacity management
- AO Aerodrome operations
- TS Traffic synchronization
- CM Conflict management
- AUO Airspace user operations
- ATM SDM ATM service delivery management
- 8. Tasks: The regional/ national work programmes, using this PFF templates, should define tasks in order to achieve the said performance objective and at the same time maintain a direct relation with ATM system components. The following principles should be considered when developing work

programme:

- The work should be organized using project management techniques and performance-based objectives in alignment with the strategic objectives of ICAO.
- All tasks involved in meeting the performance objectives should be developed using strategies, concepts, action plans and roadmaps which can be shared among parties with the fundamental objective of achieving seamlessness through interoperability and harmonization.
- The planning of tasks should include optimizing human resources as well as encouraging dynamic use of electronic communication between parties such as the Internet, videoconferences, teleconferences, e-mail, telephone and facsimile. Additionally, resources should be efficiently used, avoiding any duplication or unnecessary work.
- The work process and methods should ensure that performance objectives can be measured against timelines and the national and regional progress achieved can be easily reported to PIRGs and ICAO Headquarters respectively.
- 9. Timeframe: Indicates start and end time period of that particular task(s).
- 10. Responsibility: Indicates the organization/entity/person accountable for the execution or management of the related tasks.
- 11. Status: The status is mainly focused on monitoring the progress of the implementation of that task(s) as it progresses toward the completion date.
- 12. Linkage to global plan initiatives (GPIs): The 23 GPIs, as described in the Global Plan, provide a global strategic framework for planning for air navigation systems and are designed to contribute to achieving the regional/national performance objectives. Each performance objective should be mapped to the corresponding GPIs. The goal is to ensure that the evolutionary work process at the State and regional levels will be integrated into the global planning framework.

AFI REGIONAL PERFORMANCE OBJECTIVES/NATIONAL PERFORMANCE OBJECTIVES FOR PBN

AFI REGIONAL PERFORMANCE OBJECTIVES/NATIONAL PERFORMANCE OBJECTIVES OPTIMIZATION OF THE ATS ROUTE STRUCTURE IN EN-ROUTE AIRSPACE

Benefits

Environment Efficiency Safety

- reduction in gas emissions
- ability of aircraft to conduct flight more closely to preferred trajectories
- increase in airspace capacity
- facilitate utilization of advanced technologies (e.g., FMS-based arrivals) and ATC decision support tools (e.g., metering and sequencing), thereby increasing efficiency

Strategy

Short term (2010)

Medium term (2011-2015)

ATM OC COMPONENTS	TASKS	TIMEFRAME START-END	RESPONSIBILITY	STATUS
AOM	En-route airspace	2008		
	develop regional implementation plan	2008-2009	AFI PBN TF	Completed
	develop regional action plan	2009-2010	AFI PBN TF	Completed
	 establish collaborative decision making (CDM) process 	2010	States	Continuous
	develop airspace concept based on AFI PBN regional implementation plan, in order to design and implement a trunk route network, connecting major city pairs in the upper airspace and for transit to/from aerodromes, on the basis of PBN, e.g. RNAV 10 and RNAV 5, and taking into account interregional harmonization	2009-2012	AFI PBN TF/States	In progress
	• harmonize national and regional PBN implementation plans	2010-2016	AFI PBN TF/States	On-going
	develop performance measurement plan	2010-2012	States	In progress
	formulate safety plan	2010-2012	States	To be developed
	publish national regulations for aircraft and operators approval using PBN manual as guidance material	2010-2011	States	To be developed
	identify training needs and develop corresponding guidelines	2010-2011	States	In progress
	identify training programmes and develop corresponding guidelines	2010-2011	AFI PBN TF/States	in progress
	formulate system performance monitoring plan	2010-2011	AFI PBN TF/States	To be developed
	implementation of en-route ATS routes	2010-2012	AFI PBN TF/States	In progress
	monitor implementation progress in accordance with AFI PBN implementation plan and State implementation plan	2010 and beyond	AFI PBN TF/States	On-going

AFI REGIONAL PERFORMANCE OBJECTIVES/NATIONAL PERFORMANCE OBJECTIVES OPTIMIZATION OF THE ATS ROUTE STRUCTURE IN TERMINAL AIRSPACE

Benefits

Environment Efficiency Safety

- reduction in gas emissions
- ability of aircraft to conduct flight more closely to preferred trajectories
- increase in airspace capacity
- improved availability of procedures
- facilitate utilization of advanced technologies (e.g., FMS based arrivals) and ATC decision support tools (e.g., metering and sequencing), thereby increasing efficiency

Strategy

Short term (2010)

ATM OC COMPONENT S	TASKS	TIMEFRAME START-END	RESPONSIBILITY	STATUS
AOM	Terminal airspace	2008		
	develop regional implementation plan	2009	AFI PBN TF	Completed
	develop regional action plan	2009-2010	AFI PBN TF	Completed
	develop State PBN implementation plan	2009 (see note1)	States	In progress (X States have completed)
	• establish collaborative decision making (CDM) process	2010	States	In progress
	develop airspace concept based on AFI PBN roadmap, in order to design and implement an optimized standard instrument departures (SIDs), standard instrument arrivals (STARs), holding and associated instrument flight procedures, on the basis of PBN and, in particular RNAV 1 and Basic-RNP 1	2009-2012	PBN TF/States	In progress
	develop performance measurement plan	2010-2012	States	In progress
	formulate safety plan	2010-2012	States	To be developed
	publish national regulations for aircraft and operators approval using PBN manual as guidance material	2010-2011	States	To be developed
	identify training needs and develop corresponding guidelines	2010-2011	States	In progress
	identify training programmes and develop corresponding guidelines	2010-2011	AFI PBN TF	To be developed
	formulate system performance monitoring plan	2010-2012	AFI PBN TF/States	In progress
	develop a regional strategy and work programme implementation of SIDs and STARs	2009-2012	AFI PBN TF/States	In progress
	monitor implementation progress in accordance with AFI PBN implementation roadmap and State implementation plan	2010 and beyond	AFI PBN TF/States	On going

Linkage to GPIs

GPI/5: performance-based navigation; GPI/7: dynamic and flexible ATS route management; GPI/8: collaborative airspace design and management; GPI/10: terminal area design and management; GPI/11: RNP and RNAV SIDs and STARs; GPI/12: FMS-based arrival procedures.

	OPTIMIZATION OF VERTICALL	Y GUIDED RNP A	APPROACHES			
	Benef	iits				
Environment Efficiency Safety	 reduction in gas emissions increased accessibility to aerodromes, including continuity of access increased runway capacity reduced pilot workload availability of reliable lateral and vertical navigation capability 					
ATM OC COMPONENTS	TASKS	TIMEFRAME START-END	RESPONSIBILITY	STATUS		
AOM	Terminal airspace	2008				
non.	develop regional implementation plan	2008 – 2009	AFI PBN TF	Completed		
	develop regional action plan	2009-2010	AFI PBN TF	Completed		
	develop State PBN implementation plan	2009	States	In progress		
	establish collaborative decision making (CDM) process	2010	States	In progress		
	develop airspace concept based on AFI PBN implementation plan, in order to design and implement RNP APCH with Baro-VNAV or LNAV only (see note 1) in accordance with relevant Assembly resolutions, and RNP AR APCH where beneficial	2009 – 2012	AFI PBN TF/States	In progress		
	develop performance measurement plan	2010-2012	States	In progress		
	formulate safety plan	2010-2012	States	To be developed		
	publish national regulations for aircraft and operators approval using PBN manual as guidance material	2010-2011	States	To be developed		
	identify training needs and develop corresponding guidelines	2010-2011	States	In progress		
	identify training programmes and develop corresponding guidelines	2010-2011	AFI PBN TF/States	To be developed		
	• implementation of APV procedures	2010 - 2016	AFI PBN TF/States	In progress		
	Formulate system performance monitoring plan	2010-2012	AFI PBN TF/States	in progress		
linkage to GPIs	GPI/8: collaborative airspace design an management; GPI/11: RNP and RNAV					

Note 1: States that have not already done so should complete preparation of their national PBN implementation plans as soon as possible.

Note 2: Where altimeter setting does not exist or aircraft are not suitably equipped for APV.

AFI REGIONAL PERFORMANCE OBJECTIVES/NATIONAL PERFORMANCE OBJECTIVES FOR SEARCH AND RESCUE (SAR)

	ESTABLISHMENT OF SUB-REGIONAL SAR ARRANGEMENTS						
	В	enefits					
Efficiency and Safety	• •						
ATM OC COMPONEN TS	TASKS	TIMEFRAME START-END	RESPONSIBILITY	STATUS			
N/A	conduct AFI Regional SAR workshop	every year	ICAO				
	 establish collaborative decision making process Collaboration between states Networking process by setting up a website; nominate a focal point within ICAO to manage the website Nominate a focal point within each state/organization to coordinate SAR issues 	2011 – 2012	ICAO /States	Not started			
	develop needs assessment and gap analysisconduct self audits	2011 – 2012	APIRG/STATES	Not started			
	develop regional action plan to resolve the deficiencies	2011 – 2012	APIRG/STATES	Not started			
	conduct regional SAR Administrators training and SAR Mission Coordinators training	2011 – 2012	ICAO	Not started			
	determine regional and sub regional organisation, functions and responsibilities, accommodation and equipment needs.	2011 – 2012	APIRG/ STATES	Not started			
	produce draft legislation, regulations, operational procedures, letters of agreement SAR plans and safety management policies for regional SAR provision using IAMSAR manual as guidance.	2010 – 2012	APIRG	Implementation on a continuous basis			

	determine future training needs and develop training plans and conduct training as required	2010 – permanent	APIRG/STATES	Implementation on a continuous basis
	 develop SAR plan alerting procedures resource databases interface procedures with aerodrome emergency procedures and generic disaster response providers RCC check lists staffing, proficiency and certification plans preventive SAR programmes quality programmes education and awareness programmes in-flight emergency response procedures 	2011 – 2012	States	Not started
	conduct SAR exercises required: -National -Multinational	2012 - Permanent	States	Not started
	monitor implementation process	As appropriate	ICAO/States	Not started
linkage to GPIs	N/A			

Notes:

- 1. Enablers: Regional Organizations like SADC, ECOWAS, CEMAC, EAC etc.
- 2. The Task Force has identified the following groups of RCCs as potential base for regional/sub-regional SAR close co-operation e.g. SAR exercise, training, meetings etc..
 - Casablanca, Canarias, Dakar, Roberts, Sal,
 - Algiers, Asmara, Cairo, Tripoli, Tunis,
 - Accra, Brazzaville, Kano, Kinshasa, Ndjamena, Niamey,
 - Addis, Entebbé, Khartoum, Mogadishu, Nairobi,
 - Southern African States,
 - > Antananarivo, Mauritius, Seychelles.
- 3. All work requires close cooperation with all States affected, ICAO, IMO, Cospas-Sarsat and other worldwide bodies as require.

Performance Objectives

ATM PERFORMANCE OBJECTIVES

REGIONAL PERFORMANCE OBJECTIVE - IMPLEMENTATION OF THE NEW ICAO FPL PROVISIONS BY 15 NOVEMBER 2012

Environment Efficiency • reduction in fuel consumption and reduction of carbon emissions • ability of air navigation service providers t make maximum use of aircraft capabilities • ability of aircraft to conduct flights more closely to their preferred trajectories • facilitate utilization of advanced technologies thereby increasing efficiency • increase airspace capacity • optimized demand and capacity balancing through the efficient exchange of information • enhance safety by use of modern capabilities on board aircraft • enhance the success of SAR operations • generally enable PBN and other advanced navigation capabilities

Strategy

Short term (2010-2012)

ATM OC COMPONENTS	TASKS	TIMEFRAME START-END	RESPONSIBILITY	STATUS
AUO SDM	plan the transition arrangements to ensure that the changes from the current to the new ICAO FPL form occur in a timely and seamless manner and with no loss of service	2009-June 2011	States	Completed
	ensure that the capabilities of local systems are fully adaptable to the changes envisaged in the new FPL form	2010 to June 2012	States	On-going Not completed
	ensure the ability of FDPS's to parse information correctly to guarantee that misinterpretation of data does not occur	2010 to June 2012	States	On-going Not completed
	analyze each individual data item within the various fields of the new flight plan form, comparing the current values and the new values to verify any issue regarding the provision of service by the flight planning facility itself or downstream units	2010 to June 2012	States	On-going Not completed
	ensure that there are no individual State peculiarities or deviations from the flight plan provisions	2012	States	Ongoing

	ensure that the accepting ATS Reporting Office accepts and disseminates all aircraft capabilities and flight intent to all the downstream ACCs as prescribed by the PANS-ATM provisions	2012	States	Ongoing
	• in order to reduce the change of double indications it is important that any State having published a specific requirement(s) which are now addressed by the amendment should withdraw those requirements in sufficient time to ensure that aircraft operators and flight plan service providers, after 15 November 2012, use only the new flight plan indications	2010-2012	States	Ongoing
	• inform on the implementation status to the ICAO regional offices on an ongoing basis	2010-2012	States	Ongoing
	• keep the Flight Plan Implementation Tracking System (FITS) up to date based on the information provided by the States	2010-2012	ICAO Regional Offices	Ongoing
linkage to GPIs	GPI/5 RNAV and RNP (Performance GPI-12 Functional integration of ground GPI/18 Aeronautical Information		rborne system	

APIRG 15, APIRG/16 and Other Outstanding Routes

Table 1A - Route segments still required, to be implemented by the time of APIRG/18

IATA to review the requirements and re-submit the list with supporting details

No	Route Designator	Meeting	Country	Comment
1.	UG402	APIRG15	Algeria, Niger, Burkina Faso, Benin	Accelerate Implementation
2.	UG404	APIRG15	Morocco, Algeria, Mali, Niger	Accelerate Implementation
3.	UG629	APIRG15	Morocco, Algeria, Mali, Niger, Nigeria	Accelerate Implementation
4.	UG981	APIRG15	Niger, Nigeria, Cameroun, Guinea, Gabon	Accelerate Implementation
				IATA to review & re-submit
5.	UM220	APIRG 16	Sudan	Review with South Sudan
6.	UM365	APIRG 16	Sudan	Review with South Sudan
7.	UM665	APIRG 16	Sudan	Accelerate Implementation

Table 1B - Routes/segments identified by ATM/AIM/SAR SG/12 as no longer required

1	UG403	APIRG15	Algeria, Niger	No longer Required
2	UG616	APIRG15	Niger, Nigeria	No Longer Required
3	UB525	APIRG 16	Ethiopia, Sudan, Egypt	No Longer Required; UT124
4	UL612	APIRG 16	DR Congo, Sudan, Egypt	No Longer Required; UG607

 $Table\ 2\ -\ Unimplemented\ Routes/segments\ developed\ by\ PRND\ WG/1\ (2010)\ to\ be\ implemented\ by\ time\ of\ APIRG/18$

No	Temp.	Route Segment	Country	Comment
	Designator			
1.	UT127	TIKAR-MRW	Sudan	Internal Route structure Review
2.	UT151	OXILO-DCT-LAG	Nigeria	VHF Coverage. To be reviewed in line with required comms/surveillance implementation.
3	UT152	MLK-DCT-LAG	Sudan	Implementation suspended; Suggest use of UB763
4	UT253	NV-KESOM-MOGDU-DCT-BKK	India	India to be approached to expedite implementation. ICAO interregional coordination support required
5	UT261	BRN-DCT-ATMUL	Egypt	Awaiting Military Clearance
6	UT263	LUKRO-KAN	Nigeria	Implementation suspended; Suggest UH206 via JOS To be reviewed by Nigeria in line with required comms/surveillance implementation

7	UT271	TLE-MPK	Nigeria	Implementation suspended; Suggest UA609 via OPALA To be reviewed by Nigeria in line with required comms/ surveillance implementation
8	UG402	TMS-DCT-GAO-DCT-TYE	Algeria	On-going
9	UW900	OZT-GAO-LV (See UG981 APIRG 15)	Nigeria	VHF Coverage To be reviewed by Nigeria in line with required comms/ surveillance implementation

Table 3- New User Preferred Routes

To be implemented by time of APIRG/18

10 00	Impremented	Dy time of APIKG/18	1	
No	Route Designato r	Route Segment	Country	Comment
1.	UB533	DAR-Nampula - DV-VNP	Tanzania, Mozambique	Extension of UB533 NV-VNP Has been coordinated. Both States to finalize implementation. Implementation January 2012 AIRAC date
2.	UTxxx	NBO-NDJ (BUN-FL)	DR Congo, Chad	Previously existed route
3.	UG650	NBO-JED (NV-GWZ-ASM- JDW)	Ethiopia, Eritrea	Eretria/Ethiopia co-ordination
4.	UTxxx	NBO-ALG	Sudan, Chad, Libya, Algeria	New
5.	UT384	DAROT- P4	Mogadishu, Seychelles	Re-align to connect T940. IATA to coordinate with both States
6.	RouteLab 3	ADD-BKK, NBO-BKK	NONE in AFI	ICAO Asia Region (8 Routes)
7.	UQ579	DWA-IMKAT-EKBUL- MUBAK-TAREM	Eretria, Ethiopia, Kenya, Uganda	iFLEX route
8.	UQxxx	NBO-BKO	Kenya, Uganda, DR Congo, Cameroun, Nigeria, Ghana and ASECNA.	iFLEX route
9.	UQxxx	IAD (Washington)-ADD	Several Countries	iFLEX route

Table 4 – Other ATS Routes developed after APIRG/17

No	Route Designat or	Route Segment	Country	Comment
1.	UQ592	BIRNI-ODMAP	Nigeria	iFLEX 2
2.	UQ583	KITEK-KNA-KTM	Sudan	iFLEX 2
3.	UT419	ASKON-MLK-TIKAT- OHA(-GEREK-HDH)	Sudan Ethiopia Asmara	iFLEX 2
4.	UB535 ¹	JUB-SAGBU	Sudan	Route Lab 1
5.	UT129	ALEMU-GWZ	Ethiopia	Route Lab 1
6.	UQ597	DANAD-METSA	Egypt	iFLEX 2: Pending resolve of "No-Fly" zone in Tripoli FIR
7.	UQ598	DITAR-PASAM	Egypt Libya	iFLEX 2: Pending resolve of "No-Fly" zone in Tripoli FIR
8.	UQ599	KFR-ALSEP-KHG	Egypt Libya	iFLEX 2: Pending resolve of "No-Fly" zone in Tripoli FIR
9.	UQ595	KHG-KIRET	Egypt	iFLEX 2: Pending resolve of "No-Fly" zone in Tripoli FIR
10.	UQ594	LIGAT-KARUK- ORMOL	Egypt Libya	iFLEX 2: Pending resolve of "No-Fly" zone in Tripoli FIR
11.	UQ596	IPOBA-TWARG- TUKAM-IMRAD	Algeria Libya Egypt	iFLEX 2: Pending resolve of "No-Fly" zone in Tripoli FIR
12.	UQ853	DJA-TWARG	Algeria	iFLEX 2: Pending resolve of "No-Fly" zone in Tripoli FIR
13.	UW325	SIPKI-GOVEL-MISRU- MENIT-FL	Chad CAR DRC	Requested in July 2011

----END----

-

¹ Conventional route

AFI ATS ROUTES CATALOGUE (AARC) TEMPLATE

AFI/00X	ATS Route Name:	Entry-Exit:	Inter-R Cross Referentif any	legional nce		Users Priority		Originator of Proposal Date of Proposal		
	Route Description	Concerned I	Expected		Implementation Status		P Status	Action Taken / Required		Deadline for each Action
Flight Level	l Band:									
Potential Ci	ity Pairs:									
Conclusions	s/Remarks	1				<u>'</u>		Last updated		1
								Originator of		
AFI/00X	ATS Route Name:	Entry-Exit:		Regional Reference		Users		Proposal		
		·	if any			Priority		Date of Proposal		
	Route Description	Concerned	Expected Implemen- tation date		Implementation Status	AN	P Status	Action Taken /	Required	Deadline for each Action
Flight Level	l Band:									
Potential Ci	ity Pairs:									
Conclusions	s/Remarks	\\						Last updated		1

PBN ROUTE NETWORK DEVELOPMENT WORKING GROUP (PRND WG)

TERMS OF REFERENCE

A) TERMS OF REFERENCE

- 1. Review the AFI ATS route network in order to assess its capacity and constraints;
- 2. Based on the airspace user needs and in coordination with stakeholders (States, International Organizations, user representative organizations and other ICAO Regions), AFI Regional Performance Objectives, the Regional PBN Implementation Plan, as well as related ICAO provisions and guidance material, identify requirements and improvements for achieving and maintaining an efficient route network in the AFI Region;
- 3. Propose a strategy and prioritized plan for development of improvements to the route network, highlighting:
 - areas that require immediate attention
 - interface issues with adjacent ICAO Regions
 - the implementation of PBN
- 4. Develop a working depository for route proposals that will be used as a dynamic reference document for ongoing discussions on routes under development/modification. In this respect, the Working Group should explore the utility that can be realized from the route catalogue concept/ATS route database;
- 5. Engage the necessary parties regarding routes under consideration;
- 6. Recognizing that, prior to implementation of new ATS routes or changes to existing routes, States are to conduct safety assessments in accordance with provisions of Annex 11 to the Chicago Convention, continue to sensitize States on the importance of this obligation and need to coordinate with the ARMA;
- 7. After adoption by the ATM/AIM/SAR SG, or as delegated by the same, submit completed route proposals for amendment of the Basic ANP Table ATS-1, to the AFI Regional Offices for processing;
- 8. Assess the role that may be contributed by a special project for a comprehensive review of the AFI ATS route network as envisaged by APIRG 15 and make recommendations, with detailed project description if the role of a project is confirmed.

B) COMPOSITION

It is recognized that in order to facilitate the effectiveness of proceedings of the Working Group, the preferable core size of the Working Group should be about 15 members. However, that this does not preclude other AFI States from attending proceedings of the Working Group as necessary, the PRND Working Group will comprise:

a) experts nominated by AFI Provider States from both civil aviation entities and military authorities;

Cape Verde, Ghana (*to confirm*), Kenya Mozambique, Namibia, Nigeria, Seychelles, Somalia, South Africa, Swaziland, Tanzania, Zimbabwe (*Agreed at the PRND WG/2 Meeting*);

- b) ARMA, ASECNA, IATA, IFALPA and IFATCA;
- c) representatives from adjacent States and concerned international organizations (on ad-hoc basis).

C) WORKING ARRANGEMENTS

The Working Group shall:

- a) report to the ATM/AIM/SAR Sub Group through the PBN TF (or its successor);
- b) meet as required and at least once a year; and
- c) use electronic communication between members as much as feasible.

--- END ---

AFI RVSM SAFETY POLICY



JULY 2011

TABLE OF CONTENTS

CONTENTS P	'AGE
SECTION 1: INTRODUCTION	3
SECTION 2: RVSM OPERATIONAL APPLICATION	3
SECTION 3: AFI RVSM SAFETY MAINTENANCE	4
SECTION 4: AFI RVSM MAINTENANCE SAFETY OBJECTIVES	4
SECTION 5: AFI RVSM MAINTENANCE SAFETY DELIVERABLES	4
SECTION 6: STATE RVSM NATIONAL MANAGER	5

AFI REDUCED VERTICAL SEPARATION MINIMUM (RVSM) SAFETY POLICY

1. INTRODUCTION

This document, the AFI RVSM Safety Policy Document, sets out the Safety Policy and the Safety Objectives in order to guide the safe maintenance of the AFI RVSM system in the AFI Region.

The AFI RVSM Safety Policy Document is intended to provide a framework to facilitate the safety regulation process for the maintenance of AFI RVSM.

The AFI RVSM Safety Policy Document provides guidance to States to ensure that safety is continuously met, the aircraft approval process is effective, the target levels of safety are being met, operational errors do not increase and ATC procedures and equipment introduced to manage RVSM remain effective.

2. RVSM OPERATIONAL APPLICATION

The application of AFI RVSM is maintaining the safe vertical separation minimum of, 1000 FT, between adjacent State CAA RVSM Approved aircraft between the Flight Levels FL290 and FL410 inclusive. This provides six additional cruising levels to air traffic, increases the capacity of the Air Traffic Management system and facilitates the task of Air Traffic Services in maintaining a safe, orderly and expeditious flow of traffic. The additional capacity and system benefits of AFI RVSM shall, by facilitating the Air Traffic Control function, also continue to enhance safety benefits.

AFI RVSM shall be applied between State CAA RVSM approved aircraft within the confines of the designated AFI RVSM airspace. Therefore, all operators proposing to operate across the lateral limits of the AFI RVSM airspace shall be required to indicate on Filed Flight Plans their RVSM status i.e. W. Non-RVSM approved aircraft, other than bone fide State aircraft, shall not be permitted to operate within RVSM airspace. Non-RVSM approved State aircraft shall indicate on their Flight Plans, STS: Non RVSM.

Uninterrupted climb through AFI RVSM airspace to FL430 or above by non RVSM approved aircraft will be permitted.

Uninterrupted descent through AFI RVSM airspace from FL430 or above by non RVSM approved aircraft will be permitted

There will be no RVSM Transition Airspace within the AFI Region.

AFI RVSM requires that specific training of aircrew and ATC staff shall be performed to ensure safe RVSM operations. ATC equipment and procedures shall be maintained in such a way that they ensure the maintenance of safe AFI RVSM.

3. AFI RVSM SAFETY MAINTENANCE

This Safety Policy has been established to meet the requirements of ICAO Standards, Recommended Practices, Global best practices and guidance material on managing collision risk consequent to safe AFI RVSM operations.

The following statements define the AFI RVSM Safety Policy:

- (i) AFI RVSM applies an explicit, pro-active approach to safety management in maintaining continued safe RVSM operations.
- (ii) The responsibility of management for the safe performance of AFI RVSM is recognised. Each States RVSM Program Manager is responsible for the overall management of RVSM within the State. The RVSM National Program Manager is responsible for liaison with the Regulatory Authority and ARMA.
- (iii) AFI RVSM shall be conducted in accordance with ICAO provisions, Global best practices and guidelines as applicable.
- (iv) 100% of aircraft operating within the designated AFI RVSM airspace shall be RVSM approved excluding bone fide non approved State aircraft;
- (v) AFI RVSM shall minimise the contribution to RVSM related incidents by maintaining a safe RVSM system as far as is reasonably practicable.

4. RVSM MAINTENANCE SAFETY OBJECTIVES

AFI RVSM shall not contribute to an increase in incidents or accidents by ensuring that:

- (i) In accordance with ICAO SARP's the management of vertical collision risk within RVSM airspace shall meet the Target Level of Safety of 5 x 10 ⁻⁹ fatal accidents per flight hour;
- (ii) In accordance with ICAO SARP's, the risk of mid-air collision in the vertical dimension within RVSM airspace, due to technical height keeping performance, shall meet a Target Level of Safety of 2.5 x 10 ⁻⁹ fatal accidents per flight hour.

5. RVSM SAFETY DELIVERABLES

5.1 Collision Risk Assessment

A Collision Risk Assessment (CRA) shall be carried out annually in order to provide the evidence that the collision risk in RVSM airspace meets the Target Level of Safety required by ICAO.

5.2 Safety Management System Plans

Each State shall ensure that their SMS plan appropriately addresses all RVSM System elements. These elements shall be made available during routine safety audits for review.

6 STATE RVSM NATIONAL MANAGER

The State RVSM National Manager shall facilitate the overall application and maintenance of RVSM in accordance with the AFI RVSM safety policy within the States area of responsibility.

Each State shall ensure that the ARMA has the most current contact details for the nominated State RVSM Manager.

---END---

RVSM MINIMUM DEFICIENCIES REPORTING LIST

	REDUCED VERTICAL SEPARATION MINIMA (RVSM)										
1.	AFI/RAN 8 Rec. 5/21	No safety data		No contribution to CRA	CAAs/ACCs to periodically submit data to ARMA	Target date: 1/8/2011					
2.	Annex 6	No records of Approvals/ Withdrawals	2006	RVSM safety reduction in separation	RVSM Approvals/Withdrawals to be submitted to ARMA (F2, F3)	Target date: 1/8/2011					
3.	Annex 6	No or limited Height Monitoring	2006	No monitoring of ASE	CAAs to comply with Height Monitoring Plan	Target date: 1/8/2011					

Note: ICAO Council definition of a Deficiency:

A deficiency is a situation where a facility, service or procedure does not comply with a regional air navigation plan approved by the Council, or with related ICAO Standards and Recommended Practices, and which situation has a negative impact on the safety, regularity and/or efficiency of international civil aviation.

--- END ---

STATUS OF DEVELOPMENT OF CONTINGENCY PLANS IN THE AFI REGION

	Status of Development of Contingency Plans in the AFI Region (February 2012)								
	State	CP Date Submitted Submitted		CP on A		Remarks			
				Yes	No				
1.	Algeria	??							
2.	Angola	??							
3.	Benin	Yes		-	No	By ASECNA			
4.	Botswana	Yes	Oct 2010	Yes	-	Under revision			
5.	Burkina Faso	Yes		-	No	By ASECNA			
6.	Burundi	No							
7.	Cameroun	Yes		-	No	By ASECNA			
8.	Canary Islands (Spain)	??							
9.	Cape Verde	No							
10.	Central African Republic	Yes		-	No	By ASECNA			
11.	Chad	Yes		-	No	By ASECNA			
12.	Comoros	Yes		-	No	By ASECNA			
13.	Congo	Yes		-	No	By ASECNA			
14.	Cote D'Ivoire	Yes		-	No	By ASECNA			
15.	D.R. Congo	No							
16.	Djibouti	No							
17.	Egypt	??							
18.	Equatorial Guinea	Yes		-	No	By ASECNA			
19.	Eritrea	Yes	May 2010	Yes	-				
20.	Ethiopia	Yes	Aug 2003	-	No				
21.	Gabon	Yes		-	No	By ASECNA			
22.	Gambia	No							
23.	Ghana	No							
24.	Guinea	Yes	Apr 2011	-	No	Roberts FIR			
25.	Guinea-Bissau	Yes		-	No	By ASECNA			
26.	Kenya	No							
27.	Lesotho	No							
28.	Liberia	Yes	Apr 2011	-	No	Roberts FIR			
29.	Libya	No							

MINIMUM CNS/ATM DEFICIENCIES REPORTING LIST

	Status of Development of Contingency Plans in the AFI Region (February 2012)									
	State	CP Date Submitted Submitted			APIRG plate	Remarks				
				Yes	No					
30.	Madagascar	Yes	Feb 2012	Yes	-	By State and ASECNA				
31.	Malawi									
32.	Mali	Yes		-	No	By ASECNA				
33.	Mauritania	Yes		-	No	By ASECNA				
34.	Mauritius	Yes	Apr 2009	-	No					
35.	Morocco	??								
36.	Mozambique	No								
37.	Namibia	No								
38.	Niger	Yes		-	No	By ASECNA				
39.	Nigeria	No								
40.	Reunion (France)	??								
41.	Rwanda	No								
42.	Sao Tome and Principe	No								
43.	Senegal	Yes		-	No	By ASECNA				
44.	Seychelles	Yes	Apr 2009	-	No					
45.	Sierra Leon	Yes	Apr 2011	-	No	Roberts FIR				
46.	Somalia	No								
47.	South Africa	Yes	Apr 2011	Yes	-					
48.	South Sudan	Yes	Sep 2011	Yes	-	By Sudan				
49.	Sudan	Yes	Sep 2011	Yes	-					
50.	Swaziland	No								
51.	Tanzania	No								
52.	Togo	Yes		-	No	By ASECNA				
53.	Tunisia	??								
54.	Uganda	No								
55.	Zambia	No								
56.	Zimbabwe	No								

AFI AIR TRAFFIC MANAGEMENT/METEOROLOGY (AFI ATM/MET) TASK FORCE

TERMS OF REFERENCE

1. Terms of Reference

- 1.1 Under guidance from ICAO Secretariat:
 - a) Evaluate the current and future requirements for MET in support of ATM in the AFI Region and update Regional Air Navigation Plan accordingly and provide guidance material to assist States to develop MET services to meet these requirements;
 - b) Assess aviation meteorological services, systems and architecture in the region and how they can integrate weather information into decision support tools;
 - c) Review and update the AFI Volcanic Ash Contingency Plan (VACP) and monitor VACP exercises;
 - d) Investigate sub-regional exchange of MET information and associated agreements that facilitate ATM operations particularly over busy routes that overlap different FIRs;
 - e) Promote coordination between MET and ATM communities in the AFI Region to enhance the level of understanding of MET requirements and capabilities in support of ATM;
 - f) Monitor global policy associated with source data and delivery of MET products for ATM;
 - g) Coordinate with MET/SG and ATM/AIS/SAR/SG on framework for contingency plan for specific phenomenon including volcanic ash, radioactive cloud, tropical cyclone and Tsunami with reference to developments made WMO scientific steering committee;
 - h) Report to the MET/SG Sub-group of APIRG for further co-ordination through the ICAO Secretariat with other relevant bodies.
- 1.2 The objective being to improve efficiency of ATM and airlines by providing tailored regional MET products needed to optimize flight routes in all weather conditions.
- 1.3 The Benefits will be to increase efficiency save time and fuel as well as reduce carbon emissions.

2. Work Programme

- 2.1 The work to be addressed by the AFI ATM/MET Task Force includes:
 - a) Develop regional MET requirements for ATM by:
 - conducting MET/ATM meetings (TF meetings, Seminars) to contribute in developing MET requirements for ATM;
 - analyzing existing ATM/MET surveys and develop new surveys, when necessary, to determine regional ATM requirements for MET;
 - recommending regional MET requirements for ATM to MET/SG Meetings;
 - Determining regional MET requirements for ATM.

- b) Developing methods to use weather information in decision support tools;
- c) Review and update the AFI Volcanic Ash Contingency Plan (VACP) by:
 - Regularly updating the VACP through new requirements from the IAVWOPSG
 - Conducting annual VACP exercises or AFI ATM/MET Volcanic Ash Exercises (VAEX/AFI);
 - reporting on annual VAEX/AFI to MET/SG meetings.
- d) Develop sub-regional exchange of MET information to facilitate ATM operations by:
 - Encouraging States develop agreements on the exchange of MET information that provides benefits to ATM operations on sub-regional level;
 - Encouraging States report developments to MET/ATM TF and MET/SG meetings;
 - Developing sub-regional exchange of MET information to facilitate ATM operations in busy routes.
- e) Develop regional implementation plan for Meteorological Service for Terminal Area (MSTA) by:
 - Monitoring developments of MSTA (pending approval at conjoint ICAO/WMO Divisional meeting 2014);
 - Monitoring ICAO Annex 3 developments (requirements for MSTA);
 - Developing regional implementation plan for MSTA;
 - Monitoring regional implementation of MSTA;
 - Reporting implementation progress to MET/SG.
 - Developing regional implementation plan for Meteorological Services for the Terminal Area.
- f) Monitor global policies associated with source data and delivery of MET products for ATM by:
 - monitoring global policies associated with source data and delivery of MET products for ATM :
 - reporting results to MET/SG meetings;
 - monitor global policies associated with source data and delivery of MET products for ATM.

3. Composition

- 3.1 The Task Force is composed of experts from:
 - a) South Africa, Senegal, France, Kenya, Gambia and Morocco.
 - b) Representatives of VAAC Toulouse, ASECNA, IATA, IFALPA and WMO are expected to participate in the work of the Task Force.

INTERNATIONAL CIVIL AVIATION ORGANIZATION



DRAFT VOLCANIC ASH CONTINGENCY PLAN AFI REGION

First Edition - April 2011

THIS DOCUMENT IS ISSUED BY THE WACAF AND NAIROBI OFFICES OF ICAO UNDER THE AUTHORITY OF THE APIRG

TABLE OF CONTENTS

FC	DREWARD	3
1.	ALERTING PHASE	6
2.	REACTIVE PHASE	7
3.	PROACTIVE PHASE	8
4.	AIR TRAFFIC CONTROL PROCEDURES	9
ΑΊ	TTACHMENT A - ANTICIPATED PILOT ISSUES WHEN ENCOUNTERING VOLCANIC ASH	12
ΑΊ	TTACHMENT B - ACTION TAKEN BY METEOROLOGICAL WATCH OFFICES (MWO)	12
ΑΊ	TTACHMENT C - ACTION TO BE TAKEN BY THE AFI VAAC IN THE EVENT OF A	
V	DLCANIC ERUPTION	14
ΑΊ	TTACHMENT D - PROCEDURES FOR THE PRODUCTION OF MODELLED ASH	
CC	DNCENTRATION CHARTS	15
ΑΊ	TTACHMENT E - EXAMPLE SIGMET, NOTAM, ASHTAM	16
۸٦	TTACHMENT E MAJOR VOI CANOES IN THE AEI REGION	17

FOREWARD

Within and adjacent to the Africa and Indian Ocean (AFI) Region there are areas of volcanic activities which are likely to affect flight in the AFI Region. The major volcanoes in the region are located in the following States: Algeria, Cameroon, Cape Verde Islands, Chad, Comoros Island, Democratic Republic of Congo, Djibouti, Eritrea, Ethiopia, France (Reunion Island), Kenya, Madagascar, Mali, Niger, Nigeria, Rwanda, Sao Tome and Principe, Spain (Canary Islands, Madeira), Sudan, Tanzania and Uganda. The names of the concerned volcano are listed in **Attachment F** (source: Smithsonian Institution).

The AFI Volcanic Ash Contingency Plan sets out standardised guidelines for the alerting of aircraft when eruptions occur, and procedures to be followed.

Volcanic ash is a hazard for flight operations. Recent encounters with volcanic ash have resulted in one or more of the following and other problems:

- Engine failures and malfunctions;
- Subsequent failure of electrical, pneumatical and hydraulic systems;
- Blocking of sensors, resulting inter alia in erroneous airspeed indications;
- Smoke, dust and/or chemical pollution of cabin air; resulting in the need for aircrews to use oxygen masks;
- Communication problems;
- Loss of visibility through cockpit windows.

Regulatory authorities of States of the Operator¹, or State of Registry ²as appropriate, should therefore prescribe appropriate operational procedures for flight crew to be followed in case of operation in or near airspaces that are contaminated by volcanic ash. Operators are required by ICAO Annex 6 to assess the risk of operation in volcanic ash and to implement appropriate mitigation measures in accordance with their Safety Management System as approved by the State of the Operator.

It should be noted that this document is an air traffic management (ATM) contingency plan including its interfaces with supporting services such as MET and AIS and that the Plan therefore primarily addresses the Provider States³. Where distinct actions by the Meteorological Watch Offices (MWOs) are described, these are additional procedures to be considered by MWOs. Where actions by Volcanic Ash Advisory Centre (VAAC) and Aircraft Operators are described, these are for clarification only.

Volcanic Ash can also affect the operation of aircraft on aerodromes. In extreme cases, aerodromes might no longer be available for operation at all, resulting in repercussions on the Air Traffic Management systems; e.g. diversions, revised traffic flow, etc.

These suggested procedures are not intended to establish or confirm a safe level of ash concentration. Operation through any area where volcanic ash is forecast is at the discretion of the operator.

NOTE: All modeled ash concentrations are subject to a level of uncertainty relative to errors in the estimation of the eruption strength.

¹ The term "State of the Operator" refers to the role of a Contracting State as the regulatory authority with regard to aircraft operators having been issued an Aircraft Operator's Certificate (AOC) by that State.

² The term "State of Registry" refers to the State on whose register the aircraft is entered.

³ The term "Provider State" refers to the role of a Contracting State as responsible for the provision of air navigation services within airspace over its territory and, as agreed by Regional Air Navigation Meeting, within defined airspace over the High Seas

Considering that a commercial aircraft will travel about 150 km (80 NM) in 10 minutes and that volcanic ash can rise to flight levels commonly used by turbine-engine aeroplanes in half that time, timely response to reports of volcanic ash is essential.

It is imperative that information on the volcanic activity is disseminated as soon as possible. In order to assist the staff in expediting the process in originating and issuing relevant messages (SIGMET, NOTAM, ASHTAM), a series of templates should be available for different stages of the volcanic activity. Examples of SIGMET, NOTAM and ASHTAM announcing volcanic activities in the different stages and operational measures are contained in **Attachment E**. ASHTAM is promulgated by service providers in the AFI Region, APIRG/16 Conclusion 16/52 refers.

A list of ICAO registered volcanoes should be available at the international NOTAM office with volcano name, number and nominal position. The volcanoes in the AFI region are listed in **Attachment F.**

In order to ensure the smooth implementation of the contingency plan in case of an actual volcanic eruption, annual AFI ATM/MET Task Force Volcanic Ash Exercises (VAEX/AFI) should be conducted.

Terminology

Area of Low Contamination: An airspace of defined dimensions where volcanic ash may be encountered at concentrations equal to or less than $2x10^{-3}$ g/m³.

Area of Medium Contamination: An airspace of defined dimensions where volcanic ash may be encountered at concentrations greater than $2x10^{-3}$ g/m³, but less than $4x10^{-3}$ g/m³.

Area of High Contamination: An airspace of defined dimensions where volcanic ash may be encountered at concentrations equal to or greater than $4x10^{-3}$ g/m³, or areas of contaminated airspace where no ash concentration guidance is available.

Note 1: Concentration areas are defined by the MET office co-located with the AFI VAAC: Toulouse MET Office.

Note 2: "defined dimensions" refers to horizontal and vertical limits.

The response to a volcanic event *that affects air traffic* has been divided into three distinct phases described briefly below. Volcanic activity at many locations is continuously monitored by the scientific community. Furthermore, flight crew are required to report observations of significant volcanic activity by means of a Special Air Report (Special AIREP). Arrangements are in place to ensure that such information is transferred without undue delay to the appropriate aeronautical institutions responsible for subsequent action:

ALERTING PHASE

The initial response, "raising the alert", commences when a volcanic eruption is expected. Alerting information will be provided by SIGMET, NOTAM or ASHTAM as appropriate and disseminated to affected aircraft in flight by the most expeditious means. In addition to the normal distribution list, the NOTAM/ASHTAM will be addressed to meteorological and volcanological agencies.

If it is considered that the event could pose a hazard to aviation, a Danger Area⁴ will be declared by NOTAM around the volcanic source. Normally, clearances will not be issued through the Danger Area.

⁴ Wherever this document discusses the possible establishment of Danger Areas, States are not prevented from establishing Restricted or Prohibited Areas over the sovereign territory of the State if considered necessary by the State concerned.

REACTIVE PHASE

The Reactive Phase commences at the outbreak of the volcanic eruption and entrance of volcanic ash into the atmosphere and mainly pertains to aircraft in flight. A "*Start of eruption SIGMET*" will be issued and a Danger Area will be declared by NOTAM. Clearances will not be issued through the Danger Area.

PROACTIVE PHASE

The Proactive Phase commences with the issuance of the first Volcanic Ash Advisory (VAA) and Volcanic Ash Graphic (VAG) after completion of reactive responses. Supplementary modelled ash concentration charts may be available. The volcanic ash forecasts up to T+18 hours are to be used to prepare SIGMET. SIGMET shall be issued as soon as practicable but not more than 12 hours before the commencement of the period of validity, and shall be valid for up to 6 hours. The T+12 hours and T+18 hours (and further into the future, if available) volcanic ash forecasts are to be used to prepare NOTAM/ASHTAM. Significant changes may result in a reversion to a temporary Reactive Phase situation and unscheduled issuance of VAA, VAG and ash concentration charts by Toulouse VAAC MET Office, SIGMET and NOTAM/ASHTAM. As appropriate, Danger Areas will be notified via NOTAM.

Note that where SIGMET and NOTAM are mentioned in this document, volcanic ash SIGMET and volcanic ash NOTAM are being referred to.

This document pays due respect to Standards and Recommended Practices in ICAO Annexes, WMO procedures, and guidance material contained in ICAO documents, including, but not limited to, the following:

ICAO Annex 3 – Meteorological Services for International Air Navigation; ICAO Annex 11 – Air Traffic Services; ICAO Annex 15 - Aeronautical Information Services; ICAO Doc 4444 – Procedures for Air Navigation Services – Air Traffic Management; ICAO Doc 8126 – Aeronautical Information Services Manual; ICAO Doc 8896 – Manual of Aeronautical Meteorological Practice; ICAO Doc 9691 – Manual on Volcanic Ash, Radioactive Material and Toxic Chemical Clouds; ICAO Doc 9766 – Handbook on the International Airways Volcanic Watch; ICAO Doc 9859 – Safety Management Manual; ICAO AFI SIGMET Guide; and WMO No.386 Volume I (Manual of Global Telecommunications System) Part II (Operational Procedures for the Global Telecommunications System).

1. ALERTING PHASE

- 1.1 This phase is characterised by a limited availability of information on the extent and severity of the volcanic event. The purpose of this phase is to ensure the safety of aircraft in flight and to promulgate information as a matter of urgency. Regardless of the extent of information available the alerting phase actions should be carried out for every event.
- 1.2 **ORIGINATING AREA CONTROL CENTRE (ACC) ACTIONS** (eruption in its own flight information region (FIR))
- 1.2.1 In the event of significant pre-eruption volcanic activity, a volcanic eruption occurring, or a volcanic ash cloud being reported which could pose a hazard to aviation, an ACC, on receiving information of such an occurrence, should carry out the following actions:
 - a) Define an initial Danger Area in accordance with established procedures, or if no such procedures have been established the danger area should be defined as a circle with a radius of 222 km (120 NM). If the eruption has not commenced or if no information on upper winds is available, the circle should be centred on the estimated location of the volcanic activity. If the eruption has started and predicted upper wind information is available, the circle should be centred 111 km (60 NM) downwind from while enclosing the volcano. The purpose of this initial Danger Area is to ensure safety of flight in the absence of any prediction from a competent authority of the extent of contamination.
 - b) Advise the associated Meteorological Watch Office (MWO) and the appropriate Volcanic Ash Centre (VAAC) (unless the initial notification originated from either of these entities). The VAAC will then inform the appropriate ACCs.
 - Alert flights already within the Danger Area and offer assistance to enable aircraft to exit the area in the most expeditious and appropriate manner. Aircraft that are close to the Danger Area should be offered assistance to keep clear of the area. Tactically re-clear flights which would penetrate the Danger Area onto routes that will keep them clear. The ACC should immediately notify other affected ACC's of the event and the location and dimensions of the Danger Area. It should also negotiate any re-routings necessary for flights already coordinated but still within adjacent flight information regions (FIRs). It is also expected that adjacent ACCs will be asked to reroute flights not yet coordinated to keep them clear of the Danger Area.
 - d) Ensure that a NOTAM/ASHTAM is originated. This must provide as precise information as is available regarding the activity of the volcano. The name (where applicable), reference number and position of the volcano should be included along with the date and time of the start of the eruption (if appropriate). It is imperative that this information is issued by the international NOTAM office and disseminated as soon as possible.
 - e) In order to assist the staff in expediting the process of composing the NOTAM/ASHTAM, a series of templates should be available for this stage of the volcanic activity. Example NOTAM and ASHTAM are provided in **Attachment E**.
- 1.2.2 In addition to sending the NOTAM/ASHTAM and any subsequent NOTAM/ASHTAM to the normal distribution list, it will be sent to the relevant meteorological agencies after adding the appropriate World Meteorological Organization (WMO) header. Example NOTAM and ASHTAM are provided in **Attachment E.**

1.3 ADJACENT ACC ACTIONS

- 1.3.1 During the Alerting Phase aircraft should be tactically rerouted to avoid the Danger Area. Any ash contamination should be contained within a limited area and disruption to traffic should not be excessive. Adjacent ACCs should take the following action to assist:
 - a) When advised, re-clear flights to which services are being provided and which will be affected by the Danger Area.
 - b) Unless otherwise instructed, continue normal operations except:
 - i) if one or more routes are affected by the Danger Area, stop clearing aircraft on these routes and take steps to reroute onto routes clear of the Danger Area; and
 - ii) initiate a running plot of the affected area.

2. REACTIVE PHASE

2.1 This phase commences at the outbreak of volcanic eruption. Major activities of the Reactive Phase are: Issuance of an eruption commenced SIGMET, eruption commenced NOTAM/ASHTAM and rerouting of airborne traffic. As appropriate, Danger Areas will be notified via NOTAM. This phase will last until such time as the Proactive Phase can be activated.

2.2 ORIGINATING ACC ACTIONS (eruption in its own FIR)

- 2.2.1 The ACC providing services in the FIR within which the volcanic eruption takes place should inform flights about the existence, extent and forecast movement of volcanic ash and provide information useful for the safe conduct of flights.
- 2.2.2 Rerouting of traffic commences immediately or may be in progress if the alerting time has been sufficient to facilitate activation of the Alerting Phase. The ACC should assist in rerouting aircraft around the Danger Area as expeditiously as possible. Adjacent ACCs should also take the Danger Area into account and give similar assistance to aircraft as early as possible.
- 2.2.3 During this phase the ACC should:
 - a) Maintain close liaison with its associated MWO. The MWO should issue a SIGMET message on the extent and forecast movement of the ash cloud based on appropriate sources of information.
 - b) Ensure a NOTAM is originated to define a Danger Area.
 - c) Ensure that reported differences between published information and observations (pilot reports, airborne measurements, etc.) are forwarded as soon as possible to the appropriate authorities.

d) Should significant reductions in intensity of volcanic activity take place during this phase and the airspace no longer is contaminated by volcanic ash, a NOTAMC cancelling the last active NOTAM shall be issued stating the cause for cancellation; new ASHTAM should be promulgated to update the situation. Otherwise, begin planning for the Proactive Phase in conjunction with the affected ACCs.

2.3 ADJACENT ACC ACTIONS

- 2.3.1 During the Reactive Phase the adjacent ACCs should take the following action:
 - a) Maintain close liaison with the originating ACC to design, implement and keep up to date measures which will enable aircraft to remain clear of Danger Areas.
 - b) In the event that tactical measures are required, the adjacent ACC should, in cooperation with the originating ACC, impose such measures.
 - c) Maintain a running plot of the affected area.
 - d) Begin planning for the Proactive Phase in conjunction with the appropriate ACCs concerned.

3. PROACTIVE PHASE

- 3.1 The Proactive Phase commences with the issuance of the first VAA/VAG by Toulouse VAAC after completion of the reactive responses. The VAA/VAG will contain forecasts of the expected vertical and horizontal extent of the volcanic ash cloud, and its expected movement, at six-hourly time-steps for the period T+0 to T+18 hours. In addition, the meteorological office co-located with the VAAC will issue ash concentration forecasts to supplement the VAA/VAG information, at six-hourly intervals with a nominal validity time of 0000Z, 0600Z, 1200Z and 1800Z which will define Areas of Low, Medium and High Contamination.
- 3.2 Following the Reactive Phase, the VAA/VAG and (where available) ash concentration forecasts should be used to define airspace volumes encompassing the furthest extent of contamination predicted for that period. These volumes should be used to:
 - a) publish NOTAM indicating the extent of Danger Areas, indicating which areas of contamination are included therein;
 - b) issue SIGMET warning of potential hazard from areas of volcanic ash contamination;
 - c) publish NOTAM to separately indicate the extent of Areas of Medium Contamination if not included in a Danger Area.
- 3.3 Longer term forecasts (i.e. beyond T+6 hours) should be used to generate NOTAM in order to ensure that adequate information is available to support flight planning. These messages should differentiate between levels of contamination.
- 3.4 Operators should use the information published regarding Areas of Low, Medium and High Contamination to plan their flights in accordance with their regulatory requirements and the service that will be provided in the airspace concerned. Operators should be aware that, depending on the State concerned, Danger Areas may be established to contain an Area of High Contamination, Areas of Medium/High Contamination, or Areas of Low/Medium/High Contamination.

- 3.5 The volcanic ash may affect any combination of airspace; therefore, it is impossible to prescribe measures to be taken for any particular situation. Nor is it possible to detail the actions to be taken by any particular ACC. The following guidance may prove useful during the Proactive Phase but should not be considered mandatory:
 - a) ACCs affected by the movement of the ash should continue to originate NOTAM/ASHTAM at appropriate intervals. ACCs concerned should continue to publish details on measures taken.
 - b) Depending on the impact of the volcanic ash, the appropriate ACC may take the initiative to organise teleconferences to exchange latest information on the developments with Toulouse VAAC, ANSPs and MWO's and operators concerned.
 - c) During this phase the VAAC should endeavour to assess the vertical extent of the ash contamination and provide appropriate VAA/VAG to define the contaminated airspace as accurately as possible. For the purpose of flight planning, operators should treat the horizontal and vertical limits of the Danger Area to be over-flown as they would mountainous terrain. Operators are cautioned regarding the risk of cabin depressurisation or engine failure resulting in the inability to maintain level flight above the Danger Area, especially where Extended Twin Operations (ETOPS) aircraft are involved.
 - d) Any reported differences between published information and observations (pilot reports, airborne measurements, etc.) should be forwarded as soon as possible to the appropriate authorities; and
 - e) When the airspace is no longer contaminated by volcanic ash, a NOTAMC cancelling the active NOTAM shall be promulgated. New ASHTAM should be promulgated to update the situation.

4. AIR TRAFFIC CONTROL PROCEDURES⁵

- 4.1 If volcanic ash is reported or forecast in the FIR for which the ACC is responsible, the following procedures should be followed:
 - a) relay all available information immediately to pilots whose aircraft could be affected to ensure that they are aware of the horizontal and vertical extent of the ash contamination;
 - b) if requested, suggest appropriate rerouting to assist flights to avoid areas of known or forecast ash contamination;
 - c) When appropriate, remind pilots that volcanic ash may not be detected by ATC radar systems;
 - d) If modelled ash concentration charts are available showing Areas of Low, Medium and High Contamination, the Provider State may establish Danger Areas. Depending on the State concerned, the Danger Areas will be established to contain an Area of High Contamination, Areas of Medium/High Contamination, or Areas of Low/Medium/High Contamination;

.

⁵ This information is adapted from the *Manual on Volcanic Ash*, *Radioactive Material and Toxic Chemical Clouds* (Doc 9691). Refer to this document for full details.

- e) In the absence of ash concentration guidance, the entire area of forecast volcanic ash should be considered as an Area of High Contamination, for the purposes of applying ATC procedures, until ash concentration guidance is available;
- f) Normally, ATC should not provide a clearance for an aircraft to enter or operate within a Danger Area. Assistance to enable an aircraft to exit a Danger Area in the most expeditious and appropriate manner should be provided;
- g) If the ACC has been advised by an aircraft that it has entered an area of ash contamination and indicates that a distress situation exists:
 - i) consider the aircraft to be in an emergency situation;
 - ii) do not initiate any climb clearances to turbine-powered aircraft until the aircraft has exited the area of ash contamination; and
 - iii) do not attempt to provide vectors without pilot concurrence.
- 4.2 Experience has shown that the recommended escape manoeuvre for an aircraft which has encountered volcanic ash is to reverse its course and begin a descent (if terrain permits). However, the final responsibility for this decision rests with the pilot.

5. GENERAL GUIDANCE FOR THE DEVELOPMENT OF ATS CONTINGENCY PLANS FOR VOLCANIC ${\rm ASH}^6$

- 5.1 In a contingency plan relating to volcanic ash certain steps need to be taken to provide a coordinated and controlled response for dealing with an event of this nature. Responsibilities should be clearly defined for the manager in charge, supervisors and Air Traffic Controllers (ATCOs). The plan should also identify the officials who need to be contacted, the type of messages that are to be created, the proper distribution of the messages and how to conduct business.
- 5.2 ATCOs need to be trained and be made aware of the potential effects if aircraft encounter unsafe levels of volcanic ash.
- 5.3 Some particular points of guidance are as follows:
 - a) Volcanic ash clouds may extend for hundreds of miles horizontally and reach the stratosphere vertically;
 - b) Volcanic ash may block the pitot-static system of an aircraft, resulting in unreliable airspeed indications;
 - c) Braking conditions at airports where volcanic ash has recently been deposited on the runway will affect the braking ability of the aircraft. This is more pronounced on runways contaminated with wet ash. Pilots and ATCOs should be aware of the consequences of volcanic ash being ingested into the engines during landing and taxiing. For departure it is recommended that pilots avoid operating in visible airborne ash; instead they should allow sufficient time for the particles to settle before initiating a take-off roll, in order to avoid ingestion of ash particles into the engine. In addition, the movement area to be used should be carefully swept before any engine is started;
 - d) Volcanic ash may result in the failure or power loss of one or all engines of an aeroplane;

⁶ This information is adapted from the *Manual on Volcanic Ash*, *Radioactive Material and Toxic Chemical Clouds* (Doc 9691). Refer to this document for full details.

- e) Airports might have to be declared unsafe for flight operations. This might have consequences for the ATM system.
- 5.4 The ACC serves as the critical communication link between the pilot, dispatcher and meteorologists during a volcanic eruption. During episodes of volcanic ash contamination within the FIR, the ACC has two major communication roles. First and of greatest importance is its ability to communicate directly with aircraft en route which may encounter the ash. Based on the information provided in the volcanic ash SIGMET and VAAs and working with MWO, the ATCOs should be able to advise the pilot of which flight levels are affected by the ash and the projected trajectory and drift of the contamination. Through the use of radio communication, ACCs have the capability to coordinate with the pilot alternative routes which would keep the aircraft away from the volcanic ash.
- Similarly, through the origination of a NOTAM/ASHTAM for volcanic activity the ACC can disseminate information on the status and activity of a volcano even for pre-eruption increases in volcanic activity. NOTAM/ASHTAM and SIGMET together with special AIREPs are critical to dispatchers for flight planning purposes. Operators need as much advance notification as possible on the status of a volcano for strategic planning of flights and the safety of the flying public. Dispatchers need to be in communication with pilots en route so that a coordinated decision can be made between the pilot, the dispatcher and ATC regarding alternative routes that are available. It cannot be presumed, however, that an aircraft which is projected to encounter ash will be provided with the most desirable route to avoid the contamination. Other considerations have to be taken into account such as existing traffic levels on other routes and the amount of fuel reserve available for flights which may have to be diverted to other routes to allow for the affected aircraft to divert.
- 5.6 The NOTAM/ASHTAM for volcanic activity provide information on the status of activity of a volcano when a change in its activity is, or is expected to be, of operational significance. They are originated by the ACC and issued through the respective international NOTAM office based on the information received from any one of the observing sources and/or advisory information provided by the Toulouse VAAC. In addition to providing the status of activity of a volcano, the NOTAM/ASHTAM also provides information on the location, extent and movement of the ash contamination and the air routes and flight levels affected. NOTAM can also be used to limit access to the airspace affected by the volcanic ash. Complete guidance on the issuance of NOTAM and ASHTAM is provided in Annex 15 — Aeronautical Information Services. Included in Annex 15 is a volcano level of activity colour code chart. The colour code chart alert may be used to provide information on the status of the volcano, with "red" being the most severe, i.e. volcanic eruption in progress with an ash column/cloud reported above flight level 250, and "green" at the other extreme being volcanic activity considered to have ceased and volcano reverted to its normal pre-eruption state. It is very important that NOTAM for volcanic ash be cancelled and ASHTAM be updated as soon as the volcano has reverted to its normal pre-eruption status, no further eruptions are expected by volcanologists and no ash is detectable or reported from the FIR concerned.
- 5.7 It is essential that the procedures which the ACC personnel, including supporting services such as MET and AIS should follow during a volcanic eruption/ash cloud event described in the foregoing paragraphs are translated into the local staff instructions (adjusted as necessary to take account of local circumstances). It is also essential that these procedures/instructions form part of the basic training for all MET, ATS and AIS personnel whose jobs would require them to take action in accordance with the procedures. Background information to assist the ACC or Flight Information Centre (FIC) in maintaining an awareness of the status of activity of volcanoes in their FIR(s) is provided in the ICAO monthly International Airways Volcano Watch (IAVW) website at: http://www2.icao.int/en/anb/met-aim/met/iavwopsg/Pages/default.aspx under Worldwide Weekly Volcanic Activity Reports webpage. The major AFI volcanoes are listed in **Attachment F**.

ATTACHMENT A - ANTICIPATED PILOT ISSUES WHEN ENCOUNTERING VOLCANIC ASH

- 1. Air Traffic Controllers (ATCOs) should be aware that flight crews will be immediately dealing with some or all of the following issues when they encounter volcanic ash:
 - a) smoke or dust appearing in the cockpit which may prompt the flight crew to don oxygen masks (could interfere with the clarity of voice communications);
 - b) acrid odour similar to electrical smoke;
 - c) multiple engine malfunctions, such as stalls, increasing Exhaust Gas Temperature (EGT), torching, flameout, and thrust loss causing an immediate departure from assigned altitude:
 - d) on engine restart attempts, engines may accelerate to idle very slowly, especially at high altitudes (could result in inability to maintain altitude or Mach number);
 - e) at night, St. Elmo's fire/static discharges may be observed around the windshield, accompanied by a bright orange glow in the engine inlet(s);
 - f) possible loss of visibility due to cockpit windows becoming cracked or discoloured, due to the sandblast effect of the ash;
 - g) cockpit windows could be rendered completely opaque; and/or
 - h) sharp distinct shadows cast by landing lights as compared to the diffused shadows observed in clouds (this affects visual perception of objects outside the aircraft).
- 2. Simultaneously, ATC can expect pilots to be executing contingency procedures. This may include a possible course reversal and/or an emergency descent.

ATTACHMENT B - ACTION TAKEN BY METEOROLOGICAL WATCH OFFICES (MWO)
IN THE EVENT OF A VOLCANIC ERUPTION⁷

⁷ This information is adapted from the *Handbook on the International Airways Volcano Watch (IAVW)* (Doc 9766). Refer to this document for full details.

- 1. On receipt of information of a volcanic eruption and/or the existence of volcanic ash, the MWO will:
 - a) Notify, if necessary, the AFI VAAC (Toulouse) designated to provide VAA/VAG for the FIR for which the MWO is responsible that a volcanic eruption and/or ash has been reported. In the event that the MWO becomes aware, from a source other than an ACC, of the occurrence of pre-eruption activity, a volcanic eruption or ash from any other source, the information will be passed with all available relevant details on the extent, forecast movement and concentration of volcanic ash immediately to the ACC and to the designated VAAC;
 - b) Reported differences between ash encounters by aircraft and the information published in VAA/VAG, SIGMET or NOTAM/ASHTAM received by an ACC shall be made available as soon as possible to the respective MWO, preferably in the form of an AIREP. The MWO will relay the information to the respective originators of the published information;
 - c) Notify adjacent MWOs designated to provide SIGMET that a volcanic eruption and/or ash cloud has been reported, provide available relevant details on the extent, forecast movement and (if known) concentration of volcanic ash. In the event that any other MWO becomes aware of the occurrence of volcanic ash cloud from any source other than the VAAC, the information should be passed immediately to the VAAC and any adjacent MWO(s) downstream of the moving ash cloud;
 - d) As soon as practicable, advise the ACC and the VAAC whether or not the volcanic ash is identifiable from satellite images/data, ground based or airborne measurements or other relevant sources;
 - e) Issue SIGMET relating to the horizontal and vertical extent of volcanic ash cloud and its expected movement (provided in the VA from Toulouse VAAC) for a validity period of up to 6 hours. The SIGMET shall include an observed (or forecast) position of the ash cloud at the *start* of the period of validity, and a forecast position at the *end* of the period of validity. The SIGMET should be based on the advisory information provided by the VAAC. Include in the SIGMET distribution list the two Regional OPMET Databanks (RODBs) in Dakar and Johannesburg (Pretoria RODB). As well as inter-regional distribution, the RODBs will ensure dissemination of the SIGMET to all the VAAC, the London World Area Forecast Centre (WAFC) and the AFI Bulletin Compiling Centres (BCC);
 - f) provide information to assist with the origination of NOTAM by ACCs and maintain continuous coordination with ACCs, adjacent MWOs and the VAAC concerned to ensure consistency in the issuance and content of SIGMET and NOTAM/ASHTAM; and
 - g) provide, if possible, regular volcanic briefings, based on the latest available ash observations and forecasts, to ACCs, Airport Operators and aircraft operators concerned, giving an outlook for beyond T+12 hours.

ATTACHMENT C - ACTION TO BE TAKEN BY THE AFI VAAC IN THE EVENT OF A VOLCANIC ERUPTION⁸

- 1. On receipt of information from a MWO or any other source, of significant preeruptive/eruption activity and/or a volcanic ash cloud observed, the VAAC should:
 - a) Initiate the volcanic ash computer trajectory/dispersal model in order to provide advisory information on volcanic ash trajectory to MWOs, ACCs and operators concerned;
 - b) Review satellite images/data and any available pilot reports of the area for the time of the event to ascertain whether a volcanic ash cloud is identifiable and, if so, its extent and movement;
 - c) Prepare and issue advisories on the extent, and forecast trajectory, of the volcanic ash contamination in message format for transmission to the MWOs, ACCs and operators concerned in the VAAC area of responsibility, and to the two Regional OPMET Data Banks (RODB) in Dakar and Pretoria. As well as inter-regional distribution, the RODBs will ensure dissemination of the advisory to all VAACs, the London World Area Forecast Centre (WAFC);
 - d) Monitor subsequent satellite information or other available observations to assist in tracking the movement of the volcanic ash;
 - e) Continue to issue advisory information (i.e. VAA/VAG), for validity periods T+0, T+6, T+12 and T+18 hours after data time, to MWOs, ACCs and operators concerned at least at 6 hour intervals, and preferably more frequently, until such time as it is considered that the volcanic ash is no longer identifiable from satellite data, no further reports of volcanic ash are received from the area and no further eruptions of the volcano are reported; and
 - f) Maintain regular contact with other VAACs and meteorological offices concerned, and, as necessary, the Smithsonian Institute Global Volcanism Network, in order to keep up to date on the activity status of volcanoes in the VAAC area of responsibility.

-

⁸ This information is adapted from the *Handbook on the International Airways Volcano Watch (IAVW)* (Doc 9766). Refer to this document for full details.

ATTACHMENT D - PROCEDURES FOR THE PRODUCTION OF MODELLED ASH CONCENTRATION CHARTS

- 1. The following procedures are to be applied by the meteorological office of a Provider State, having accepted, by regional air navigation agreement, the responsibility for providing a VAAC within the framework of the International Airways Volcano Watch (IAVW).
- 2. All VAA and VAG information issued by a meteorological office under designation as a VAAC within the framework of the IAVW shall be prepared in accordance with ICAO provisions.
- 3. Additionally, where feasible, the meteorological office may issue modelled ash concentration charts and corresponding coordinate data files at 6-hourly intervals showing the different ash concentrations for the validity periods T+0, T+6, T+12 and T+18 hours after data time. These charts will show forecast ash distribution in terms of Areas of Low, Medium and High Contamination and be published at the same time, and with the same validity periods, as the VAA/VAG described above. Updated charts and data files should be distributed prior to the end of the validity time of those previously distributed.
- 4. These data may be used by Provider States to prepare SIGMET, NOTAM/ASHTAM and to establish Danger Areas as appropriate.

ATTACHMENT E - EXAMPLE SIGMET, NOTAM, ASHTAM

Guidance on WMO headers referred to in Alerting Phase, paragraph 1.2.2 refers can be found in WMO No.386 Volume I (Manual of Global Telecommunications System) Part II (Operational Procedures for the Global Telecommunications System)

NOTAM Offices are reminded that ASHTAM (or NOTAM for volcanic ash) should be distributed via AFTN to their associated MWO, the SADIS Gateway and all the VAAC, in accordance with guidelines contained in ICAO Doc 9766 Chapter 4 paragraph 4.3.

1. SIGMET

WVUK02 EGRR 180105
EGGX SIGMET 2 VALID 180105/180705 EGRREGGX SHANWICK OCEANIC FIR VA ERUPTION MT KATLA PSN N6337
W01901 VA CLD OBS AT 0100Z N6100 W02730 - N6100 W02230 - N5800
W01730 - N5630 W02000 FL200/350 MOV SE 35KT FCST 0705Z VA CLD
APRX N5800 W02000 - N5730 W01200 - N5500 W00910 - N5430 W01530 - N5800 W02000=

Note: PSN replaces LOC as per Amendment 75 to Annex 3 (applicable 18 November 2010)

2. NOTAM alerting pre-eruptive activity

(A0777/10NOTAMN

- Q) BIRD/QWWXX/IV/NBO/W/000/999/6337N01901WXXX
- A) BIRD B) 1002260830 C) 1002261100 E) INCREASED VOLCANIC ACTIVITY, POSSIBLY INDICATING IMMINENT ERUPTION, REPORTED FOR VOLCANO KATLA 1702-03 6337.5N01901.5W ICELAND-S. VOLCANIC ASHCLOUD IS EXPECTED TO REACH 50,000 FEET FEW MINUTES FROM START OF ERUPTION.AIRCRAFT ARE REQUIRED TO FLIGHT PLAN TO REMAIN AT LEAST XXXNM CLEAR OF VOLCANO AND MAINTAIN WATCH FOR NOTAM/SIGMET FOR AREA.
- F) GND G) UNL)

Note: XXX is a distance established by the Provider State in accordance with paragraph 1.2.1 a)

3. NOTAM establishing Danger Area after initial eruption

(A0778/10 NOTAMR A0777/10

- Q) BIRD/QWWXX/IV/NBO/W/000/999/6337N01901WXXX
- A) BIRD
- B) 1002260900 C) 1002261200
- E) VOLCANIC ERUPTION REPORTED IN VOLCANO KATLA 1702-03 6337.5N01901.5W ICELAND-S. VOLCANIC ASHCLOUD REPORTED REACHING FL500. AIRCRAFT ARE REQUIRED TO REMAIN AT LEAST XXXNM CLEAR OF VOLCANO AND MAINTAIN WATCH FOR NOTAM/SIGMET FOR BIRD AREA.
- F) GND G) UNL)

Note: XXX is a distance established by the Provider State in accordance with paragraph 1.2.1 a)

4. NOTAM establishing Danger Area to include Area of High [or High/Medium or High/Medium/Low] Contamination

(A0503/10 NOTAMN

- Q)EGGN/QWWXX/IV/NBO/AE/000/350
- A) EGPX B) 1005182300 C) 1005190500
- E) TEMPORARY DANGER AREA HAS BEEN ESTABLISHED FOR VOLCANIC ASH AREA OF HIGH CONTAMINATION IN AREA 5812N00611W 5718N00216W 5552N00426W 5629N00652W
- F) SFC
- G) FL350)

5. NOTAM to define Area of Medium Contamination for which a Danger Area has not been established

(A0207/10 NOTAMN

- Q) EUEC/QWWXX/IV/AE/000/200
- A) EIAA B) 1005190700 C) 1005191300
- E) VOLCANIC ASH AREA OF MEDIUM CONTAMINATION FORECAST IN AREA 5243N00853W 5330N00618W 5150N00829W
- F) SFC
- G) FL200)

6. ASHTAM alerting pre-eruptive activity

VALI0021 LIRR 01091410

ASHTAM 005/10

- A) ROMA FIR B) 01091350 C) ETNA 101-06 D) 3744N01500E
- E) YELLOW ALERT
- J) VULCANOLOGICAL AGENCY

7. ASHTAM alerting eruptive activity

VALI0024 LIRR 01151800

ASHTAM 015/10

- A) ROMA FIR B) 01151650 C) ETNA 101-06 D) 3744N01500E
- E) RED ALERT F) AREA AFFECTED 3700N01500E 3900N01600E 3800N001700W SFC/35000FT G) NE H) ROUTES AFFECTED WILL BE NOTIFIED BY ATC J) VULCANOLOGICAL AGENCY

8. ASHTAM alerting reduction in eruptive activity

VALI0035 LIRR 01300450

ASHTAM 025/10

- A) ROMA FIR B) 01300350 C) ETNA 101-06 D) 3744N01500E
- E) YELLOW ALERT FOLLOWING ORANGE J) VULCANOLOGICAL AGENCY

ATTACHMENT F – MAJOR VOLCANOES IN THE AFI REGION

	MAJOR VOLCANOES IN THE AFI REGION					
	Volcano Name	Volcano Type	Volcano Status	Location		
1	TAHALRA VOLCANIC FIELD	Pyroclastic cones	Holocene	Algeria		
2	ATAKOR VOLCANIC FIELD	Scoria cones	Holocene	Algeria		
3	MANZAZ VOLCANIC FIELD	Scoria cones	Holocene	Algeria		
4	IN EZZANE VOLCANIC FIELD	Volcanic field	Holocene	Algeria-Niger border		
5	CAMEROON	Stratovolcano	Historical	Cameroon		
6	TOMBEL GRABEN	Cinder cones	Holocene	Cameroon		
7	MANENGOUBA	Stratovolcano	Holocene	Cameroon		
8	OKU VOLCANIC FIELD	Stratovolcano	Holocene	Cameroon		
9	NGAOUNDERE PLATEAU	Volcanic field	Holocene	Cameroon		
10	LA PALMA	Stratovolcanoes	Historical	Canary Islands		
11	HIERRO	Shield volcano	Radiocarbon	Canary Islands		
12	TENERIFE	Stratovolcano	Historical	Canary Islands		
13	GRAN CANARIA	Fissure vents	Radiocarbon	Canary Islands		
14	FUERTEVENTURA	Fissure vents	Holocene	Canary Islands		
15	LANZAROTE	Fissure vents	Historical	Canary Islands		
-	FOGO	Stratovolcano	Historical	Cape Verde Islands		
17	BRAVA	Stratovolcano	Holocene	Cape Verde Islands		
18	SAO VICENTE	Stratovolcano	Holocene	Cape Verde Islands		
-	TARSO TOH	Volcanic field	Holocene	Chad		
_	TARSO TOUSSIDE	Stratovolcano	Holocene	Chad		
21	TARSO VOON	Stratovolcano	Fumarolic	Chad		
22	EMI KOUSSI	Pyroclastic shield	Holocene	Chad		
23	LA GRILLE	Shield volcano	Holocene	Comore Island		
24	KARTHALA	Shield volcano	Historical	Comore Island		
25	KARISIMBI	Stratovolcano	Potassium-Argon	Democratic Republic Congo-Rwanda border		
-	VISOKE	Stratovolcano	Historical	Democratic Republic Congo-Rwanda border		
27	MAY-YA-MOTO	Fumarole field	Fumarolic	Democratic Republic of Congo		
28	NYAMURAGIRA	Shield volcano	Historical	Democratic Republic of Congo		
29	NYIRAGONGO	Stratovolcano	Historical	Democratic Republic of Congo		
30	TSHIBINDA	Cinder cones	Holocene	Democratic Republic of Congo		
31	ARDOUKOBA	Fissure vents	Historical	Djibouti		
32	GARBES	Fumarole field	Pleistocene-	Djibouti		
	BOINA	Fumarole field	Pleistocene-	Djibouti-Ethiopia border		
34	JALUA	Stratovolcano	Holocene	Eritrea		
35	ALID	Stratovolcano	Holocene	Eritrea		
	DUBBI	Stratovolcano	Historical	Eritrea		
	NABRO	Stratovolcano	Holocene?	Eritrea		
	ASSAB VOLCANIC FIELD	Volcanic field	Holocene	Eritrea		
-	GUFA	Volcanic field	Holocene	Eritrea-Djibouti border		
40	DALLOL	Explosion craters	Historical	Ethiopia		
41	GADA ALE	Stratovolcano	Holocene	Ethiopia		
42	ALU	Fissure vents	Holocene	Ethiopia		
43	DALAFFILLA	Stratovolcano	Historical	Ethiopia		
44	BORALE ALE	Stratovolcano	Holocene	Ethiopia Ethiopia		
-	ERTA ALE	Shield volcano	Historical	Ethiopia		
46	ALE BAGU	Stratovolcano	Holocene	Ethiopia		
47	HAYLI GUBBI	Shield volcano	Holocene	Ethiopia		
48	ASAVYO	Shield volcano	Holocene	Ethiopia Ethiopia		
_	MAT ALA	Shield volcano	Holocene	Ethiopia Ethiopia		
_	TAT ALI	Shield volcano	Holocene	Ethiopia Ethiopia		
51	BORAWLI	Stratovolcano	Holocene	Ethiopia Ethiopia		
_	AFDERA	Stratovolcano	Holocene?	Ethiopia		
_	MA ALALTA	Stratovolcano	Holocene	Ethiopia		
54	ALAYTA	Shield volcano	Historical	Ethiopia		
55	DABBAHU	Stratovolcano	Historical	Ethiopia		
JO	DADDATIO	Buatovolcano	Institution	Енноріа		

	MAJOR VOLCANOES IN THE AFI REGION					
	Volcano Name	Volcano Type	Volcano Status	Location		
56	DABBAYRA	Shield volcano	Holocene	Ethiopia		
57	MANDA HARARO	Shield volcanoes	Historical	Ethiopia		
58	GROPPO	Stratovolcano	Holocene	Ethiopia		
59	KURUB	Shield volcano	Holocene	Ethiopia		
60	MANDA GARGORI	Fissure vents	Anthropology	Ethiopia		
61	BORAWLI	Lava domes	Holocene	Ethiopia		
62	DAMA ALI	Shield volcano	Historical	Ethiopia		
63	GABILLEMA	Stratovolcano	Holocene	Ethiopia		
64	YANGUDI	Complex volcano	Holocene	Ethiopia		
65	AYELU	Stratovolcano	Holocene	Ethiopia		
66	ADWA	Stratovolcano	Holocene	Ethiopia		
67	HERTALI	Fissure vent	Holocene	Ethiopia		
68	LIADO HAYK	Maars	Holocene?	Ethiopia		
69	DOFEN	Stratovolcano	Holocene	Ethiopia		
70	FENTALE	Stratovolcano	Historical	Ethiopia		
71	BERU	Volcanic field	Holocene	Ethiopia		
72	KONE	Calderas	Historical	Ethiopia		
73	UNNAMED	Pyroclastic cones	Holocene	Ethiopia		
74	BOSET-BERICHA	Stratovolcanoes	Holocene	Ethiopia		
75	BISHOFTU VOLCANIC FIELD	Fissure vents	Holocene	Ethiopia		
76	UNNAMED	Fissure vents	Holocene	Ethiopia		
77	SODORE	Pyroclastic cones	Holocene	Ethiopia		
78	GEDAMSA	Caldera	Holocene	Ethiopia		
79	BORA-BERICCIO	Pumice cones	Holocene	Ethiopia		
80	TULLU MOJE	Pumice cone	Anthropology	Ethiopia		
81	UNNAMED	Fissure vents	Holocene	Ethiopia		
82	EAST ZWAY	Fissure vents	Holocene	Ethiopia		
83	BUTAJIRI-SILTI FIELD	Fissure vents	Holocene	Ethiopia		
84	ALUTU ALUTU	Stratovolcano	Radiocarbon	Ethiopia		
85	O'A CALDERA	Caldera	Holocene	Ethiopia		
86	CORBETTI CALDERA	Caldera	Holocene	Ethiopia		
87	BILATE RIVER FIELD	Maars	Holocene	Ethiopia		
88	TEPI	Shield volcano	Holocene	Ethiopia		
_	HOBICHA CALDERA	Caldera	Holocene?	Ethiopia		
90	CHIRACHA	Stratovolcano	Holocene?	Ethiopia		
91	TOSA SUCHA	Cinder cones	Holocene :	Ethiopia		
92	UNNAMED	Cinder cones	Holocene	Ethiopia		
93	KORATH RANGE	Tuff cones	Holocene?	Ethiopia		
_	MALLAHLE MALLAHLE	Stratovolcano	Holocene?	Ethiopia/Eritrea		
95	SORK ALE	Stratovolcano	Holocene?	Ethiopia/Eritrea		
96	MANDA-INAKIR	Fissure vents	Historical	Ethiopia-Djibouti border		
97	MOUSA ALLI	Stratovolcano	Holocene	Ethiopia-Eritrea-Djibouti border		
98	MEGA BASALT FIELD	Pyroclastic cones	Holocene	Ethiopia-Kenya border		
_	NORTH ISLAND	Tuff cones	Holocene	Kenya		
_	CENTRAL ISLAND	Tuff cones	Holocene	Kenya		
	SOUTH ISLAND	Stratovolcano	Historical	Kenya		
_	MARSABIT	Shield volcano	Holocene?	Kenya		
_	THE BARRIER	Shield volcano	Historical	Kenya		
	NAMARUNU	Shield volcano	Tephrochronology	Kenya		
	SEGERERUA PLATEAU	Pyroclastic cones	Holocene	Kenya		
_	EMURUANGOGOLAK	Shield volcano	Radiocarbon	Kenya		
	<u>emoroangogolak</u> SILALI	Shield volcano	Ar/Ar	Kenya Kenya		
_	<u>SILALI</u> PAKA	Shield volcano	Ar/Ar Ar/Ar	Kenya Kenya		
_						
109	<u>BOGORIA</u>	Shield volcano	Pleistocene-Geysers	Kenya		

MAJOR VOLCANOES IN THE AFI REGION					
Volcano Name	Volcano Type	Volcano Status	Location		
110 KOROSI	Shield volcano	Holocene	Kenya		
111 OL KOKWE	Shield volcano	Holocene	Kenya		
112 NYAMBENI HILLS	Shield volcano	Holocene	Kenya		
113 MENENGAI	Shield volcano	Tephrochronology	Kenya		
114 HOMA MOUNTAIN	Complex volcano	Holocene	Kenya		
115 ELMENTEITA BADLANDS	Pyroclastic cones	Holocene	Kenya		
116 OL DOINYO EBURRU	Complex volcano	Holocene	Kenya		
117 OLKARIA	Pumice cones	Radiocarbon	Kenya		
118 LONGONOT	Stratovolcano	Anthropology	Kenya		
119 SUSWA	Shield volcano	Holocene	Kenya		
120 CHYULU HILLS	Volcanic field	Anthropology	Kenya		
121 HARUJ	Volcanic field	Holocene	Libya		
122 WAU-EN-NAMUS	Caldera	Holocene?	Libya		
123 AMBRE-BOBAOMBY	Volcanic field	Holocene	Madagascar		
124 NOSY-BE	Cinder cones	Holocene	Madagascar		
125 ANKAIZINA FIELD	Cinder cones	Holocene	Madagascar		
126 ITASY VOLCANIC FIELD	Scoria cones	Radiocarbon	Madagascar		
127 ANKARATRA FIELD	Cinder cones	Holocene	Madagascar		
128 MADEIRA	Shield volcano	Radiocarbon	Madeira		
129 TIN ZAOUATENE VOLCANIC FIELD	Volcanic field	Holocene	Mali		
131 TODRA VOLCANIC FIELD	Cinder cones	Holocene	Niger		
132 BIU PLATEAU	Volcanic field	Holocene?	Nigeria		
133 PITON DE LA FOURNAISE	Shield volcano	Historical	Reunion Island		
134 SAO TOME	Shield volcano	Holocene?	Sao Tome and Principe		
135 JEBEL MARRA	Volcanic field	Radiocarbon	Sudan		
	Scoria cones		Sudan		
136 KUTUM VOLCANIC FIELD		Holocene?			
137 MEIDOB VOLCANIC FIELD	Scoria cones	Holocene	Sudan		
138 BAYUDA VOLCANIC FIELD	Cinder cones	Radiocarbon	Sudan		
139 JEBEL UMM ARAFIEB	Shield volcano	Holocene?	Sudan		
140 <u>OL DOINYO LENGAI</u>	Stratovolcano	Historical	Tanzania		
141 KILIMANJARO	Stratovolcano	Holocene	Tanzania		
142 MERU	Stratovolcano	Historical	Tanzania		
143 IGWISI HILLS	Tuff cones	Holocene	Tanzania		
144 UNNAMED	Pyroclastic cone	Holocene	Tanzania		
145 SW USANGU BASIN	Lava domes	Holocene	Tanzania		
146 <u>NGOZI</u>	Caldera	Radiocarbon	Tanzania		
147 IZUMBWE-MPOLI	Pyroclastic cones	Holocene	Tanzania		
148 RUNGWE	Stratovolcano	Radiocarbon	Tanzania		
149 KYEJO	Stratovolcano	Historical	Tanzania		
150 FORT PORTAL	Tuff cones	Radiocarbon	Uganda		
151 KYATWA	Tuff cones	Holocene?	Uganda		
152 KATWE-KIKORONGO	Tuff cones	Holocene	Uganda		
153 BUNYARUGURU	Maars	Holocene	Uganda		
154 KATUNGA	Tuff cone	Holocene	Uganda		
155 BUFUMBIRA	Cinder cones	Holocene?	Uganda		
156 MUHAVURA	Stratovolcano	Holocene	Uganda-Rwanda border		

AFI STRATEGY FOR THE IMPLEMENTATION OF NEW ICAO FLIGHT PLAN FORMAT AND SUPPORTING ATS MESSAGES

Recognizing that:

The Global Air Traffic Management Operational Concept (Doc 9854) requires information management arrangements that provide accredited, quality-assured and timely information to be used to support ATM operations;

ATM Requirement 87 in the Manual of Air Traffic Management System Requirements (Doc 9882) provides that 4-D trajectories be used for traffic synchronization applications to meet ATM system performance targets, explaining that automation in the air and on the ground will be used fully in order to create an efficient and safe flow of traffic for all phases of flight;

The amended ICAO Flight Plan and associated ATS Message formats contained in Amendment 1 to the Fifteenth Edition of the PANS ATM (Doc 4444, applicable 15 November 2012) have been formulated to meet the needs of aircraft with advanced capabilities and the evolving requirements of automated air traffic management systems;

The complexities inherent in automated computer systems preclude the adoption of a single regional implementation date and transitions to the new flight plan format will therefore occur in accordance with the declared transition period described in this document.

All States shall implement all provisions of Amendment 1 to the Fifteenth Edition of the PANS ATM (Doc 4444, applicable 15 November 2012).

APIRG/17 established the AFI FPLT TF under Decision 17/61 to facilitate and guide the transition and implementation.

The AFI implementation of Amendment 1 to the PANS-ATM shall:

- a) Ensure that all States and airspace users implement all the provisions of Amendment 1 from 15 November 2012, not just selected aspects of the Amendment;
- b) Acknowledge that States, having taken all practical efforts to fully implement all the Amendment 1 provisions in accordance with guidelines, are obliged, in event of any non-implemented provisions, to inform ICAO about the "significant difference" in accordance with established ICAO procedures by 30 June 2011 and publish such difference in their State AIPs. However, that such action may not be taken before interested stakeholders including international organizations have been given an opportunity to intervene in pre-empting the "significant difference."

Note: The "significant difference" in this context does not relate to Standards and the obligation imposed by Article 38 of the Convention. It however, relates to provisions of Annex 15 to the Convention, inter alia, under section 4.1 thereof, regarding publication of significant differences between State practices and SARPs and procedures.

c) Ensure that, from 15 November 2012, all States and airspace users accept and disseminate the 'NEW' flight plan and associated ATS message formats only, and transmission of 'PRESENT' flight plan is forthwith discontinued.

Note: In the context of the implementation, 'PRESENT' refers to the existing flight planning and ATS message formats as defined in the current version of the PANS-ATM and 'NEW' refers to the amended provisions as contained in Amendment 1 to the PANS-ATM.

The AFI transition to the PANS-ATM Amendment 1 provisions shall:

- a) Comply with the regional guidance provided by APIRG's FPLT TF;
- b) Preserve global consistency in implementation by basing implementation activities, to the extent possible, on Guidelines 1 to 6 as described in the ICAO guidance material circulated under cover of State Letter AN 13/2.1-09/9, dated 6 February 2009;
- c) Ensure that the FPLT TF undertakes coordination to facilitate harmonization with implementation in neighbouring regions;
- d) Ensure that State specific constraints are reduced, if not eliminated;
- e) Declare a transition period from 1 January 2012 until 14 November 2012, comprising;
 - 1 January to 31 March 2012 ANSPs software delivery and internal testing,
 - 1 April to 30 June 2012 ANSPs implementation, and
 - 1 July to 14 November 2012 at 23:59 airspace users testing and implementation.

f) Encourage States:

- To commence with implementation process as soon as practical, and not await the transition period;
- Not to implement 'NEW' capability before the commencement of the ANSPs external testing and implementation period;
- Insofar as possible, to complete ANSP implementation of 'NEW' capability by the end of the ANSP's external testing and implementation period.
- g) Recognizing the risk to automated systems of having all airspace users simultaneously commencing 'NEW' on the common implementation date (15 November 2012), encourage users to take full advantage of the airspace users testing and implementation period to ensure operational readiness of flight planning systems;
- h) Encourage States (ANSPs) and airspace users to coordinate appropriate implementation methodologies in order to ensure a staggered migration of airspace users to 'NEW' during the airspace users testing and implementation period (i.e. 1 July 14 November 2012);
- i) Encourage States (ANSPs) and airspace users to immediately commence preparations to implement Amendment 1 provisions in accordance with the declared transition period and report progress to the Regional Offices quarterly (i.e., January, April, July and September);

- j) Require States to keep the Regional Offices updated on of scheduled transition dates;
- k) Require States to make necessary preparations in order to accommodate up to 120 hours prior to Estimated Off Blocks Time (EOBT) as of 15 November 2012; and
- Require that States retain capability to simultaneously support 'PRESENT' and 'NEW' provisions (flight plan and ATS message format) from the activation of their 'NEW' capabilities until the end of the transition period (i.e. until and inclusive of 14 November 2012), at which point transmission of 'PRESENT' shall be discontinued.

--- END ---

TERMS OF REFERENCE

AFI FLIGHT PLAN TRANSITION TASK FORCE (FPLT TF)

Terms of reference:

- 1) Conduct a comprehensive review of Amendment 1 to the Fifteenth Edition of the PANS ATM (Doc 4444, effective 15 November 2012) in order to identify, study and address implementation complexities arising from the adoption of amended PANS ATM Chapter 4, Chapter 11, Appendix 2 and Appendix 3 provisions relating to the ICAO Flight Plan and associated ATS Message formats;
- 2) Collect and analyze information on the status of AFI ANSP flight plan processing systems including ongoing upgrades to such systems;
- 3) On the basis of the above, and in accordance with relevant additional ICAO provisions and the SP AFI/8 RAN Recommendation 6/5, develop a coordinated AFI transition strategy and plan with associated timelines to enable the streamlined coordinated implementation of the amended Flight Plan and ATS Message provisions contained in Amendment 1 to the Fifteenth Edition of the PANS ATM; and
- 4) Periodically review the status of preparedness and propose solutions.

Considerations:

In addressing these terms of reference, the Task Force should consider, inter alia, the following aspects:

- a) Likelihood that changes within the systems in the AFI Region could differ from systems in other ICAO Regions and accordingly provide recommendable Regional action with global goals;
- b) Inter and intra regional issues;
- c) Impact on inter-system co-ordination messaging;
- d) Impact on non-automated flight plan processing systems:
- e) Systems that transition early will need to be capable of handling both "NEW" and "PRESENT" instruction sets;
- f) Inter-system exchanges need to take account of differing automation capabilities in order to avoid excessive message rejection;
- g) Establishment of an Information Management system to track implementation timelines for various States/systems;
- h) Management of Repetitive Flight Plans;
- i) Implications for presentation formats, including paper & electronic flight progress strips;
- j) Impacts to users (flight planning systems etc);

- k) Appropriately timed withdrawal of existing State or Regional specific requirements to ensure consistency with new (global) instruction set; and
- 1) Existing ICAO guidance material.

Membership

Core members:

- ATM specialist and systems engineering experts (CNS) from AFI States and ANSPs with existing and planned automated flight plan processing systems
- ASECNA, IATA, IFALPA, IFATCA,

Note:

Algeria, Kenya, Senegal, Seychelles, South Africa, Sudan and Tanzania have offered their expertise as core members.

Other members

AFI States and ANSPs other than the above

Expertise from States, ANSPs outside the AFI Region that may be invited by the Task Force based on beneficial inputs they may contribute

Note:

Industry participation including systems providers, if required, is to be included under responsibility of State delegations. The Task Force may however, invite specific expertise from international organizations and relevant aviation industry entities (including vendor organizations) in order to enhance information available for the Task Force to progress its work. Such invitations shall be managed to exclude promotion of commercial interests.

Reporting

The Task Force shall report progress to the AFI ATM/AIM/SAR Sub-Group in coordination with CNS Sub-Group. However, owing to the limited time available for planning and in some cases acquisition of systems, valuable planning information emanating from the Task Force may, after coordination with Secretary of APIRG be provided to States without waiting for forthcoming meetings of the AFI ATM/AIM/SAR Sub-Group.

--- END ---

STRATEGY FOR IMPLEMENTATION OF THE ATS MESSAGE HANDLING SYSTEM (AMHS) IN THE AFI REGION

TABLE OF CONTENT

1.	Introduction	. 3
2.	Object of the document	. 3
3.	Background	. 3
3.1	OVERVIEW OF AMHS	4
3.2	Technical provision	. 5
3.3	Requirements for the Network	. 5
3.4	STATUS OF AMHS implementation Activities	. 5
4.	IMPLEMENTATION TIMEFRAME	6
5.	STRATEGY FOR IMPLEMENTATION OF THE ATSMHS IN THE AFI REGION	8

1. INTRODUCTION

The ATS Message Handling System (AMHS), which has been defined in the ICAO Aeronautical Telecommunication Network (ATN) standards, is intended to be a replacement for the current legacy Aeronautical Fixed Telecommunications Network (AFTN).

In order to assist States /Organizations on the matters relating to the implementation of ATS Messages Handling System (AMHS) in the AFI region and to ensure a uniform, smooth and harmonious implementation and regional interoperability, the AMHS/I/TF was requested to develop a Draft AFI AMHS Implementation Strategy.

2. OBJECT OF THE DOCUMENT

This document presents the draft AFI strategy to guide States and/or Organizations in implementation of AMHS within the AFI Region as required by the terms of reference of the AFI AMHS/I/TF meeting, Nairobi, Kenya, 20-21 May 2011. The document contains:

- A background about the states of AMHS implementation in AFI and other Regions
- an AFI implementation strategy

3. BACKGROUND

The exchange of ATS messages, as part of the Aeronautical Fixed Service (AFS) defined in ICAO Annex 10 Volume II is an essential function to the safety of air navigation and to the regular, efficient and economical operation of ATS provision. The Aeronautical Fixed Telecommunications Network (AFTN/CIDIN) has so far provided an effective store-and-forward messaging service for the conveyance of text messages, using character-oriented procedures. However, with regard to the future requirements in the exchange of ATS messages and the technological evolution, AFTN/CIDIN technology is now becoming obsolete, and is not sufficiently flexible to support messaging functions found in modern messaging systems (such as transfer of binary information and data folders).

With a view to meet the critical requirements of the aviation community for enhancing its ground data communications by means of up to date technology, ICAO has specified that the Aeronautical Telecommunications Network (ATN) may replace the existing networks based on AFTN. The Aeronautical Telecommunication Network (ATN) will enable seamless communications between ground users (e.g. ANSPs, Airlines) and aircraft.

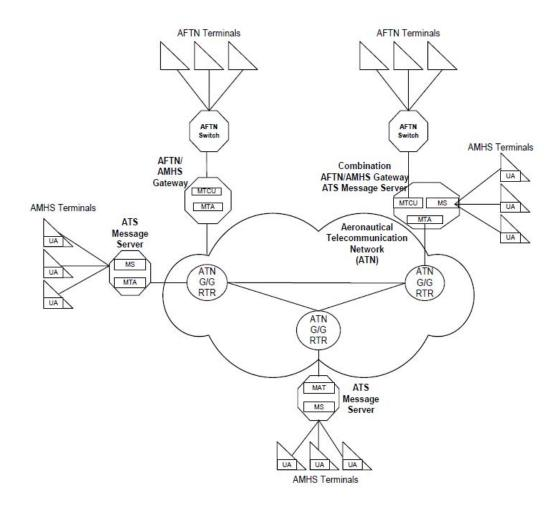
The most recent development with regard to messaging in the ATS environment is the ATS Message Handling System (AMHS). The AMHS is a natural evolution from AFTN/CIDIN and replaces the telegraphic style of working with a modern Message Handling System based on international Standards. The AMHS, being an ATN application utilizes the infrastructure of the ATN network, however this is not a prerequisite for the initial deployment of AMHS.

The AMHS is designed according to the International Telecommunication Union's (ITU) X.400 messaging standard which provides the core messaging framework similar to modern day email messages for the use of exchanging messages between Air Traffic Service users over the ATN. As an X.400-based system, the AMHS is specified in such a way that messages can be transferred from the sender to the recipient by passing reliably through intermediate AMHS systems. The AMHS system at the originating station, when it

first receives a newly submitted message, must determine the AMHS system that will receive the AMHS message. This may be:

- the destination AMHS,
- a relay AMHS, or
- the AFTN.

3.1 OVERVIEW OF AMHS



In terms of functionality, the AMHS comprises the following components:

- the Message Transfer Agent (MTA) which performs the function of the message switch,
- the User Agent (UA) which performs the user access to the MTA and provides an appropriate user interface,
- the Message Store (MS) which provides the intermediary storage between MTA and UA and is
 usually co-located with the MTA, and
- the Access Unit (AU) which provides for intercommunication with other Messaging.

Three categories of AMHS end systems are defined for the support of the ATS Message Handling Service:

- the ATS message server (MTA)
- the ATS message user agent (UA)

.

the AFTN/AMHS gateway.

3.2 TECHNICAL PROVISION

The provisions pertaining to AMHS, such as SARPs, technical manuals and /or specifications and general guidance material are now available and the Industry has so far developed systems to provide AMHS along these guidelines. The following ICAO documents constitute the main references:

- Annex 10, Volume II, Chapter 4
- Annex 10, Volume III, Part I, Chapter 3
- Doc 9880 Part IIB
- Manual for the ATN using IPS Standards and Protocols (Doc 9896)
- Doc 9705

3.3 REQUIREMENTS FOR THE NETWORK

The performance network to support the AMHS is very important to ensure a reliable AMHS service. From the ICAO SARPS, AMHS could be implemented using ISO or IPS protocols. There are already national AMHS implementations in place, based on the TCP/IP protocol suite. In addition, ANSPs have the necessary TCP/IP expertise on hand from various national applications. The broad market of TCP/IP products would facilitate rapid implementation with reasonable costs.

In the AFI Region, the States adopted to implement the AMHS under ATN/IPS as the ground-ground network in line with several ICAO Regions. Today, the majority of the links of current AFTN circuits are configured at 9600 kbps.

The implementation of the AMHS requires more bandwidth because of the overhead of the protocol. The network speed in areas of high traffic density is 64 kbps with at least 32 kbps in general. The AFI strategy will thus have to take into account the necessity of increasing the network capacity through the implementation of a successful ATN network.

This increased capacity will necessarily have an associated cost and may require the upgrade of the network infrastructures.

3.4 STATUS OF AMHS IMPLEMENTATION ACTIVITIES

At present, there are many initiatives and activities aiming at a rapid implementation and operation of the ATS Message Handling System (AMHS). At the level of ICAO, Regional working groups are tasked with the development of guidelines and the coordination of implementation. Regional AMHS workshops are conducted to facilitate coordination between States and exchange of information with manufacturers. In addition, trials and operational implementations are underway.

The 17th APIRG meeting, Ouagadougou, Burkina Faso, 2-6 August 2010 per conclusion 17/17 set up a Task Force to coordinate and plan for the implementation of AMHS in the AFI Region; and the SAT/16 meeting Recife, 02-06 May 2011 per conclusion 16/13 calls States to participate in the forthcoming regional Seminars and workshops organized by ICAO to support the implementation of AMHS regional Plans requirements.

Today, some AFI States have already installed AMHS systems, conducted trials and demonstrations for implementation of AMHS and have taken actions for the introduction of AMHS operationally on a national basis. It is therefore necessary to develop a regional strategy, in order to conduct a standardized and harmonized implementation process within the AFI Region.

4. AFI AMHS IMPLEMENTATION TIMEFRAME

The implementation of the AMHS will follow several stages. Currently, only a very few states within the AFI region have AMHS infrastructures and the necessary network capacities. The AFI strategy should therefore take into account the experience gained from the equipped countries and progress studies conducted.

2011 -2013 Experimentation

During this period, pioneer and new States will continue to install AMHS systems. The experimentations and testing of interoperability will be expedited. This phase will allow the constraints related to the implementation and especially to the interconnections to be determined.

2011 - 2015 Validation of the architecture ATN - Upgrade of the network capacities

The harmonization and the increase of the network capabilities are necessary for the implementation of the AMHS. Several projects related to satellite VSAT networks of the AFI region are currently on going and in particular the audit of the AFISNET network which will involve some modifications to the network.

During the current phase, the ATN architecture will be validated and the increase of the capabilities of the various connections will be completed. These modifications can involve the modifications of the network infrastructure;

Due to the financial resources which it could require, the priority will be given to the main links establishing the ATN Backbone, which will allow to conduct effectively the experiments and to validate the ATN backbone.

During this period, the priority will be given to the systems of extremity AMHS in case of replacement of AFTN switches.

This deadline takes into account the necessary time for the validation of the ATN and AMHS architectures as well as the planning and the mobilization of the necessary financing.

From 2015 - Deployment in the main centers

In 2015, it can be considered that the ATN backbone and the network capabilities are quite completed.

The systems of extremity ATN / AMHS will then be deployed in the main centers with an AMHS/AFTN Gateway if required

From 2017 General Deployment

From 2017 onwards, all the End Systems of the network will have to be AMHS compatible. Various end-system such as the automated systems for the management of ATS data will be updated and the exchange I of ATS messages through the AMHS.

5. STRATEGY FOR IMPLEMENTATION OF THE AMHS IN THE AFI REGION

Considering the initiatives related to the AMHS implementation in the AFI region and the AMHS implementation activities progress in the other ICAO regions and in Industry, the AFI States/Organizations should take into consideration the following strategy to implement AMHS in the AFI region.

Considering:

- 1) The requirements for a reliable, secured and homogenous ground-to-ground Aeronautical Telecommunication Network to support the ATS Message Handling System (AMHS);
- 2) The availability of ICAO SARPs and technical manuals for the ATN/AMHS, the availability of equipment and readiness of vendors to support the AMHS ground-to-ground communications;
- 3) The availability of AMHS Transition and Implementation guidance materials required to assist States to ensure harmonization of procedures and protocols and thereby assure interoperability within the region;
- 4) The need for States using the currently AFTN systems for communication with other States and Regions to migrate gradually and harmoniously to the AMHS system by replacing the aging AFTN switches with ATS Message Transfer Agents (MTA);
- 5) The efforts of AFI States to take over and implement ATN/ AMHS; and
- 6) the need to support States to ensure a uniform, smooth and harmonious implementation;

THE GENERAL STRATEGY FOR THE IMPLEMENTATION OF AMHS INFRASTRUCTURE IN THE AFI REGION IS AS FOLLOWS:

- a) Deploy a backbone network of ATN/IPS to provide a reliable infrastructure to initially support ground-to-ground applications (AMHS, AIDC...);
- Use the TCP/IP communication protocol for the initial implementation of ATS Message Handling Systems, as a transition mechanism to enable AMHS operations to commence ahead of eventual full SARPs compliance;
- c) The backbone States to implement in the short term a interoperable AMHS infrastructure and to conduct trials and studies on bilateral and multilateral basis in AFI region and on inter-regional basis to validate the operational implementation of AMHS and AMHS/AFTN Gateway;
- d) The BBIS states with interface to other regions that adopt TCP/IP or, should establish connection based on bilateral agreement;
- e) The none backbone States, to implement gradually AMHS when replacing their aging current AFTN systems and to connect to backbone States using the ATN/ IPS protocols and the appropriate security provision;

IN ORDER TO ACHIEVE THE ABOVE STRATEGY THE FOLLOWING IS REQUIRED OF STATES AND ORGANIZATION IN THE AFI REGION:

- a) States shall provide implementation in compliance with Annex 10 SARPS and ICAO
 Manuals, and with the Plans, Policies and AMHS Transition and Implementation guidance
 Materials adopted by APIRG;
- b) Backbone States shall upgrade their network capability and later migrate to an IP sub-network capability for interconnection with other Backbone States and Non-backbone States.
- States shall work co-operatively to assist each other on a multinational basis to implement the ATN and AMHS in an expeditious and coordinated manner and to ensure system inter-operability; and
- d) States shall organize training of personnel to provide necessary capability to maintain and operate the ground-to-ground ATN/AMHS infrastructure and applications;

STRATEGY IMPLEMENTATION PLAN

	Short term 2011-2013	Mid-term 2014-2017	Long term2018-2023
APIRG technical provision	Elaboration of AFI technical provision	Implementation based on the AFI technical provision	
Telecommunications Infrastructure	Upgrade of ANSP VSAT networks and validation of the AMHS topology	Integration of AFI VSAT network and implementation of the AMHS topology	Full operational implementation of AMHS backbone and applications
Implementation of AMHS	Operation of (the existing AFTN system and progressive implementation of AMHS systems on national or regional basis	Implementation of AMHS systems at all Main AFTN centers and experimentation of inter-regional links	Completed transition of all the AFTN centers and full operational implementation
Operational deployment	AMHS trials on national basis and regional	Pursue of Trials on regional basis and operational implementation	Full AMHS operational implementation

Conclusion

The implementation of the ATN / AMHS requires the commitment of all the actors as was reaffirmed during the first meeting of the AMHS TASKFORCE. It will require the implementation of new systems of extremity ATN as well as the availability of an ATN network combining capabilities and adequate performances.

APPENDIX 3.4B

TERMS OF REFERENCE, WORK PROGRAMME AND COMPOSITION OF THE AFI ATS MESSAGE HANDLING SYSTEM IMPLEMENTATION TASK FORCE (AFI AMHS/I/TF)

1-TERMS OF REFERENCE

- 1) Conduct a comprehensive review of ICAO Standards and Recommended Practices (SARPs) pertaining to the Air Traffic Services Message Handling Service (ATSMHS) application as specified in Annex 10 Aeronautical Telecommunications Volume II and Volume III, and guidance material contained in ICAO Manual on detailed specifications for the Aeronautical Telecommunication Network (ATN) using ISO/OSI standards and protocols (Doc.9880), Global Air Navigation Plan (Doc 9750) and other relevant provisions;
- 2) Collect and analyze information on the status of AFI ANSPs ATS Message Handling Systems plans, including ongoing upgrades to existing systems and;
- 3) On the basis of the above, develop a coordinated AFI transition strategy and plan with associated timelines to enable the streamlined coordinated implementation of AMHS.

Considerations

In addressing its terms of reference, the Task Force should consider, *inter alia*, the following aspects:

- 1) AFI AMHS systems should be:
 - a. implemented in accordance with ICAO SARPs and technical specifications, and
 - b. interoperable with systems implemented by other ICAO Regions.

c.

- 2) Personnel training for operational migration from AFTN to AMHS;
- 3) AFS network backbone capabilities;
- 4) Systems that transition early will need to be capable of handling both AMHS and AFTN messages;
- 5) Establishment of an Information Management system to track implementation timelines; and
- 6) Impacts to users (compliance to new flight plan format, availability of qualified personnel, etc).

2-WORK PROGRAMME

Task	Global	Subject	Target date
No.	Plan	~	zuzget umte
	Initiative		
1	GPI-22	Conduct of a Regional Survey on:	CNS/SG/5
		1. AFS circuits specifications (circuit type, modulation	2013
		rate, protocol, ITU code, VSAT network)	
		2. AMHS implementation status (implementations, plans,	
		levels of service, protocols, implementation challenges,	
		level of knowledge on AMHS and ATN, etc.) Team Leader: Secretariat	
		Team members: All Task Force Core members	
		References:	
		APIRG/15 Report	
		• ICAO Annex 10 (Vol. 2 and Vol.3)	
		• ICAO Doc 9880	
2	GPI-22	Draft AFI AMHS Implementation Plan	CNS/SG/5
		1. Draft AFI ATN Architecture	2013
		2. Draft AFI ATN Network Service Access Point	
		Addressing Plan	
		3. Draft AFI AMHS Implementation Plan	
		a. AFI FASID CNS1B Table	
		b. AFI FASID CNS1C Table	
		<u>Team Leader: Rwanda</u>	
		Team members: Angola, Ethiopia, Kenya, Mozambique,	
		Rwanda, Sudan, Zimbabwe and ASECNA	
		References:	
		 Report of the Second Meeting of AFI ATN Planning Task Force 	
		• AFI Air Navigation Plan, FASID (CNS)	
		• ICAO Annex 10 (Vol. 2 and Vol.3)	
3	GPI-22	Draft AFI AMHS Manual	CNS/SG/5
		1. Introduction	2013
		2. AFI AMHS Requirements	
		3. AFI ATS Messaging Service Profile	
		4. System implementation - Guidelines for system	
		requirements	
		5. AMHS management	
		6. Tests and validation of systems	
		7. Operational procedures and recommendations	
		8. Miscellaneous	

Task	Global	Subject	Target date
No.	Plan		
	Initiative		
		9. Appendices	
		<u>Team Leader: South Africa (ATNS)</u>	
		Team members: Somalia (CACAS), South Africa, Tanzania,	
		Uganda and ASECNA	
		References:	
		• ICAO EUR AMHS Manual (Doc 020)	
		• ICAO Annex 10 (Vol. 2 and Vol.3)	
		• ICAO Doc 9880	

3-COMPOSITION

Core members: Algeria, Angola, Botswana, Egypt, Ethiopia, Ghana, Kenya, Malawi, Niger, Nigeria, Rwanda, Senegal, South Africa (ATNS), Sudan, Tanzania, Tunisia, Uganda, Zimbabwe, ASECNA, IFATSEA and Roberts FIR.

Other members: All AFI States and Air Navigation Service Providers (ANSPs) with implemented and planned AMHS systems.

Note: Members should nominate suitable experts involved in aeronautical telecommunications operations and systems engineering.

APPENDIX 3.4C

AFI

ATN ROUTING ARCHITECTURE PLAN

EXECUTIVE SUMMARY

This document provides technical guidance on the Planning and Implementing the transition to the Aeronautical Telecommunication Network (ATN) for ground communication within the ICAO AFI Region.

The routing architecture is based upon the need for a ground-ground infrastructure to eventually replace the existing AFTN infrastructure. For this reason, the routing architecture uses the existing AFTN infrastructure as a guideline for the positioning of ATN equipment.

The routing architecture is designed primarily for the ground-ground environment. It is intended that this architecture will be suitable as the routing architecture for the introduction of the airground communication requirements.

INTRODUCTION

This document presents an initial plan for the routing architecture within the AFI Region.

Terms used

Aeronautical Fixed Telecommunication Network (AFTN): a low-speed network providing the majority of ground-ground data communication services within the ICAO realm. This term is defined in ICAO Annex 10.

Boundary Intermediate Systems (BIS): a router that supports IDRP and routes PDUs to more than one routing domain. This term is defined in ICAO Doc. 9705.

Backbone Boundary Intermediate Systems (BBIS): a router that primarily routes PDUs between routing domains and does not support End Systems.

Note: This definition is similar to that found in ICAO Doc. 9705 and is meant to be consistent with that definition. This definition is made on the assumption that this version of the routing architecture is limited to the ground-ground infrastructure.

End Boundary Intermediate Systems (EBIS): a router that primarily routes PDUs between routing domains and connected End Systems.

End Systems (ES): an ATN system that supports one or more applications and that is a source and/or destination for PDUs.

Inter-Regional Boundary Intermediate Systems (IRBIS): a router that routes PDUs between systems (both End Systems and Boundary Intermediate Systems) within the Region with routers outside of the Region. These routers are the entry points into the Region and exit points from the Region for PDUs.

Network Service Access Point (NSAP) (address): a 20-octet value that uniquely identifies an interface between the Transport Layer and the Network Layer. In the ATN it provides the address of transport entity providing ATN Internet services.

Acronyms used

AFTN - Aeronautical Fixed Telecommunication Network

BIS - Boundary Intermediate Systems

BBIS - Backbone Boundary Intermediate Systems

CLNP - Connectionless Network Protocol
EBIS - End Boundary Intermediate Systems

ES - End System

IDRP - Inter-Domain Routing Protocol

IS - Intermediate System
PDU - Protocol Data Unit

ROUTING DOMAIN FUNDAMENTALS

The ATN consists of a set of End-Systems (ESs) and a set of Intermediate Systems (ISs). ESs are the source and destination of all data and are where the applications reside. ISs are better known as routers and relay PDUs from one system to another.

The ISs and ESs are organized into *Routing Domains*. Routing Domains are used to define sets of ystems (that typically operate together) into clusters. These clusters have two major properties:

- they are controlled by a single administration/organization, and
- a significant amount of the traffic is internal to the cluster.

The single most important characteristic is that they are controlled by a single administration or organization. This characteristic is manifested in technical terms by mutual trust between all routers in a routing domain. Routing protocols are based on the fact that the information exchanged between *intra*-domain routers can be trusted. No special reliability or trust is required to accept information about advertised routes.

The second characteristic, most traffic is internal to a routing domain, is more an artifact of proper network engineering.

Routing domains are established through the NSAP addressing conventions established for the ATN in Doc. 9705, Sub-Volume 5. All systems with NSAP addresses defined with the same address prefix are by definition in the same routing domain.

Intra-Domain Routing

Intra-domain routing is the routing of PDUs from the source to destination where both are in the same domain. Intra-domain routing implies one or more ISs capable of routing PDUs across the domain. Examples of intra-domain routing would be CLNP-capable routers exchanging PDUs between two Local Area Networks.

Since the ATN is specified across State boundaries, there are no SARPs requirements for intra-domain routing. The choice and configuration of internal routers is a local matter.

Inter-Domain Routing

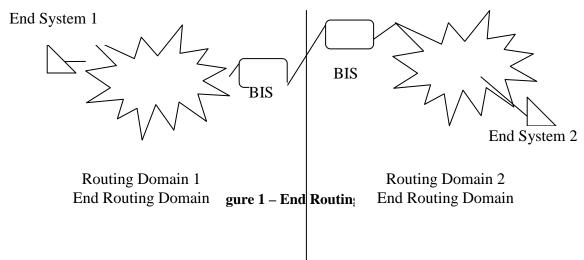
The central definition of routing in the ATN is concerned with inter-domain routing. This is a particularly difficult problem since by the very nature of inter-domain routing, the information received cannot be fully trusted.

Inter-domain routing is based upon the mutual distrust of the received routing information. First, reliability mechanisms must be built-in to ensure the reliable transfer of the information. Second, the received information must be filtered to ensure that it meets the suitability constraints of the received system (in other words, can it be believed.)

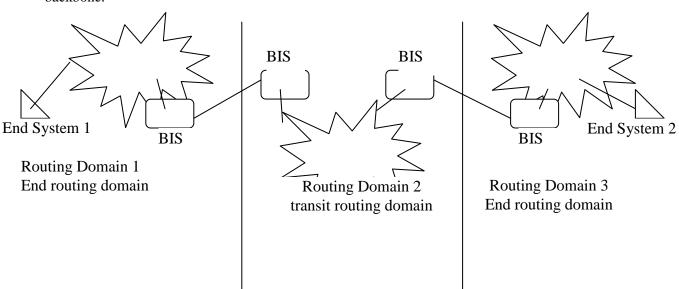
After receiving the routing information, the inter-domain router must build routing tables based upon its internal policy about routing its data.

Types of Routing Domains

There are two basic types of routing domains: end routing domains, and transit routing domains. An end routing domain routes PDUs to and from end-systems within its routing domain. Figure 1 shows an end routing domain.



A transit routing domain routes PDUs between two or more routing domains, and may as an option also act as an end routing domain. An example of a transit domain is where a set of backbone routers is configured in their own routing domain with all of the end systems in end routing domains attached to the backbone.



Note: A transit routing domain may or may not be part of the backbone. That is, a routing domain may consist of BISs none of which are backbone routers.

Figure 2 – Transit Routing Domains

Routing Domain Construction

Based on the above, a routing domain consists of at least one inter-domain router.

Note: There must be at least one BIS. There is no requirement for any other equipment.

Routing domains are elements of the physical structure of the ATN.

ROUTER FUNDAMENTALS

All routers discussed within this document are ICAO Doc. 9880 compliant Boundary Intermediate Systems (BISs).

Note: Individual States may elect to use other routers that do not comply with the ATN IDRP requirements as found in ICAO Doc. 9880 within the limits of their own States. These router are internal State issues and outside the scope of this document.

Boundary Intermediate System Overview

Boundary Intermediate Systems comprise the interfaces between networks, and in particular, between different routing domains. The term "Boundary Intermediate System" can often be replaced with the more common term "router".

An important consideration in developing the routing architecture is the different roles that routers take within the ATN environment.

Router Types

There will be two primary types of BISs employed within the Region:

- Backbone BISs (BBISs), and
- End BISs (EBISs).

Backbone BISs

A BBIS is a router that primarily routes PDUs between routing domains. These routers are typically higher performance routers that aid in the efficient flow of data between domains. BBISs may have End-Systems connected to them, but often are limited to only router-to-router connections.

BBISs can be further subdivided into Inter-regional BBISs and Regional BBISs. Inter-regional Backbone BBISs are those backbone routers that connect to BBISs in other regions.

Regional BBISs are backbone routers that only connect to routers within the Region.

Note 1: A single high performance router may act as both a Regional BBIS and an Inter-regional BBIS based upon meeting the requirements for performance and reliability.

Note 2: For completeness of the routing architecture, it must be mentioned that the routers out-side of the

Region to which Inter-regional Backbone BISs attach are, in fact, Inter-regional Backbone BISs in the

other Region.

Note 3: The interconnection of backbone BISs typically require higher capacity communication lines based on the consolidation of traffic through those backbone routers. Even though the architecture takes into account existing AFTN infrastructure facilities, the need to upgrade the communication facilities as traffic through the backbone increases may be necessary.

Note 4: It is possible for some States to provide transit routing from their routing domains to the routing domains of other States using BISs that are not backbone routers.

End BISs

End BISs are connected to one or more BBISs and provide routing services to a single routing domain. Further, End BISs do not act as a transit router for passing PDUs between other routing domains.

AFI REGIONAL ROUTING ARCHITECTURE

The AFI Regional routing architecture is based upon several concepts:

- 1. from a routing domain point of view, the Region can be considered an "autonomous" area, that is, there is a difference between routers located within the Region and outside the Region.
- 2. routing domains and confederations of routing domains may be applied to areas within the Region.
- 3. States will make their own implementation and transition decisions.

The routing architecture can be divided into several distinct parts:

- the definition of the backbone routing structure for passing information between routing domains within the Region;
- the definition of the routing structure for passing information from this Region to other Regions;
- the definition of the routing structure between routing domains not on the backbone; and
- the definition of the routing structure for use in end-routing domains.

The first component is the definition of the backbone routing structure that supports the exchange of data within the Region. This part defines the interconnection of the major communication facilities in the Region and how they cooperate to link all of the systems in the Region.

The second part is needed to define how data will be routed between the systems within the Region with those systems outside the Region. More importantly, the structure describes how all global ATN systems are accessible from systems in the Region.

The third component is the definition of the structure that allows end routing domains to exchange data across the backbone to another end routing domain. This part defines how the end routing domains connect through the backbone.

The fourth component defines the routing structure that is used within an end routing domain. This part defines how the individual routing domains may be used to pass data.

Regional Backbone

The definition of a Regional Backbone is based upon the efficiencies that may be realized by concentrating the ATN traffic at major communication centres and using the economy of scale in passing this information between major communication centres.

The rationale for defining Regional backbone sites is based upon existing VSAT networks in the AFI Region and the flow of both AFTN traffic and possible future air-ground ATN traffic.

Within the Region there exist four VSAT networks (AFISNET, CAFSAT, NAFISAT and SADC) that can be used to simplify the definition of the backbone architecture.

However, it must be understood that the expected growth in communication traffic over the ATN could quickly exceed the capabilities of the existing communication infrastructure. Planning for the increased traffic loads will be needed as soon as ATN traffic begins to flow.

The architecture and communication requirements define a routing plan that incorporates alternate routing and communication paths so that no single router or communication failure can isolate major parts of the Region.

The initial AFI BBISs sites are defined in the following table by identifying those communication centres that are participating in more than one VSAT network as shown at **Attachment A**. Additional backbone sites will need to be identified in the future for increased reliability of the interconnections between the networks. This is done in subsequent paragraphs.

Item	ATN backbone router site	State
1	Antananarivo	Madagascar
2	Dakar	Senegal
3	Dar es Salaam	Tanzania
4	Johannesburg	South Africa
5	Kinshasa	Dem. Rep. of Congo
6	Luanda	Angola
7	Mauritius	Mauritius
8	N'djamena	Chad

Table 4.1 - Definition of initial AFI ATN Backbone router sites

At each ATN Backbone site, there should be at least one BBIS. States that are to be invited to committing to operate backbone routers are identified in the table above.

AFI Backbone router requirements

The definition of BBIS and the location of these routers may be affected by the requirements for backbone routers. A backbone router must meet several performance and reliability requirements:

- Availability
- Reliability
- Capacity; and
- Alternate routing.

Availability

A backbone router must provide a high-level of availability (24 hours a day, 7 days a week).

Reliability

A backbone router must be very reliable system that may require redundant hardware or more than one router per site.

Capacity

As a communication concentrator site, a backbone router must be capable of supporting significantly more traffic than other ATN routers.

Alternate routing

Based upon the need for continuity of service, backbone routers will require multiple communication links with a minimum of two and preferably three or more backbone routers to guarantee alternate routing paths in case of link or router failure.

Routing policies

States providing Regional BBISs must be capable of supporting routing policies that allow for Regional transit traffic and for dynamic re-routing of traffic based upon loading or link/router failures.

Inter-Regional Backbone

The second component of the AFI Regional Routing Architecture is the definition and potential location of Inter-Regional Backbone Routers. The manner in which this architecture was developed was to ensure that the use of the existing communication infrastructure is possible to the greatest degree. The use of the existing communication infrastructure should reduce the overall cost of transitioning to the ATN.

To re-state from the previous section, the Inter-Regional BBISs provide communication from routers within the AFI Region to routers in other regions. These Inter-Regional BBISs provide vital communications across regions and therefore need to have redundant communication paths and high availability. (Note: This can be accomplished through multiple routers at different locations.)

Within the current AFTN network environment, the following locations have been identified to initially serve centres outside the AFI Region:

Entry/Exit Centre	Region served
Addis Ababa	Middle East
Algiers	Europe
Casablanca	Europe
Cairo	Europe, Middle East
Dakar	South America
Johannesburg	Asia/Pacific, South America
Nairobi	Asia
Tunis	Europe

Table 4.2 - Centres with circuits to other Inter- Regional Backbones

For the transition to the ATN, connectivity to the other Regions should be a priority. This is especially important as other Regions begin the transition to the ATN and begin deploying ATN BISs.

Long Term Implementation

The transition to a fully implemented ATN requires that connectivity amongst the ICAO regions be robust. That is, there is the need to ensure alternate paths and reliable communication. Table 4.2 presents a minimal Inter-Regional Backbone that provides a minimum of 2 circuits to other ICAO regions that communicate directly with the AFI Region. For longer term implementation of the ATN, it would be advisable to have 3 circuits to each Region.

Initial Implementation

Note: Information is needed on the plans of States in implementing ATN.

The initial implementation of the ATN, outside of the AFI Region, will most likely be in North America, Europe and Asia/Pacific. Therefore, initial transition planning in AFI may focus on Europe and Asia/Pacific.

For connecting to Europe, there should be four (4) Inter-Regional BBISs. For example, the following locations would be candidates for such routers: Algiers, Cairo, Casablanca and Tunis.

Note: The locations presented above are examples of possible router sites. The selection of actual locations will be based on implementation schedules and circuit availabilities.

For connecting to the Middle East, Inter-Regional BBISs may be located at the locations of the existing AFTN centres, Cairo and Addis Ababa. However, these routers would not be needed until such time as ATN traffic is destined for that Region and the location of the routers would be determined at that time. For connecting to the ASIA/PAC, Inter-Regional BBISs may be located at the locations of the existing AFTN centres, Johannesburg and Nairobi. However, these routers would not be needed until such time as ATN traffic is destined for that Region and the location of the routers would be determined at that time. For connecting to the SAM Region, Inter-Regional BBISs may be located at the locations of the existing AFTN centres, Dakar and Johannesburg. However, these routers would not be needed until such time as ATN traffic is destined for that Region and the location of the routers would be determined at that time. In the future, Luanda could be added for interface with the SAM Region.

Routing between Backbone Routers and Routing Domains

The third component of the AFI ATN routing architecture is the definition of the routing structure between end routing domains within the AFI Region through the regional ATN backbone. This is done by linking routing domains within the coverage area of each VSAT network to the ATN backbone sites on the same network. In this process additional backbones are identified.

Based upon the exiting VSAT network coverage areas, sub-regions are defined for routing efficiencies. These sub-regions are used to concentrate traffic. The goal of this architecture is to use the existing communication infrastructure and the facilities available at existing AFTN centres to the maximum degree possible.

Within the AFISNET area, six major routing domains can be identified:

- ASECNA member States, which could form a routing confederation
- Ghana
- Nigeria
- Roberts FIR
- Sal FIR; and
- Sao Tome and Principe.

Within the ASECNA ensemble, two additional backbones could be located at Brazzaville and Niamey to concentrate traffic as in the current AFTN.

In the Ghana domain, Accra is being linked to Sao Tome by VSAT for VHF extension. This facility could be used in the future to link the Sao Tome domain to the ATN. Thus Accra BIS will be a transit router for Sao Tome. For added reliability, Lagos BIS should transit through Accra, while Kano BIS is linked to N'djamena and Niamey.

In the SADC VSAT coverage area, each State constitutes a routing domain that will be linked to the Johannesburg BBIS.

In the NAFISAT coverage area, each State also constitutes a routing domain. The additional BBIS identified is at Khartoum. Each routing domain has at least two links to the ATN. The BB locations are defined in Table 4.3. The table is organized with one site identified as a potential backbone router site identified above. This site is listed first and in bold text. The remainder of the sites in each sub-region follows.

Note: The identified backbone router sites are only examples. Actual backbone router sites will be determined by implementation schedules and States' willingness to implement backbone routers.

Location (State) of BB (including amendments by AFI Aeronautical VSAT

Networks Managers)

Addis Ababa (Ethiopia)

Sub-Regional sites: None

Other BBIS sites: Khartoum, Nairobi, Jeddah

Other Regions: MID

Accra (Ghana)

Sub-Regional sites: None

Other BBIS sites: Dakar, Niamey

Other Regions: None

Algiers (Algeria)

Sub-Regional sites: None

Other BBIS sites: Casablanca, Tunis, Niamey

Other Regions: EUR

Antananarivo (Madagascar)

Sub-Regional sites: SADC:Johannesburg

Other BBIS sites: Mauritius Other Regions: None

Brazzaville (Congo)

Sub-Regional Sites: NAFISAT: Nairobi, SADC: Kinshasa, Luanda

Other BBIS sites: Dakar, Niamey, N'djamena

Other Regions: None

Cairo (Egypt)

Sub-Regional Sites: Tunis Other BBIS sites: Khartoum Other Regions: EUR, MID

Casablanca (Morocco)

Sub-Regional Sites: EUR:Lisbon Other BBIS sites: Algiers, Dakar

Other Regions: EUR

Dakar (Senegal)

Sub-Regional Sites: CAFSAT: Recife,Las Palmas, SADC:Johannesburg Other BBIS sites: Casablanca, Niamey, Accra, Brazzaville, Conakry

Other Regions: SAM

Dar es Salaam (Tanzania)

Sub-Regional Sites: NAFISAT:Nairobi

 $Location \ (State) \ of \ BB \ (including \ amendments \ by \ AFI \ Aeronautical \ VSAT$

Networks Managers)

Other BBIS sites: Kinshasa, Johannesburg

Other Regions: None

Ezeiza (Argentina)

Sub-Regional sites: SADC:Johannesburg

Other BBIS sites: None Other Regions: AFI

Jeddah (Saudi Arabia)

Sub-Regional Sites: NAFISAT:Addis Ababa,Khartoum

Other BBIS sites: None Other Regions: AFI

Johannesburg (South Africa)

Sub-Regional Sites: AFISNET:Dakar,Antatanarivo, CAFSAT:Ezeiza Other BBIS sites: Luanda, Kinshasa, Dar es Salaam, Plaisance

Other Regions: SAM, ASIA/PAC

Kano (Nigeria)

Sub-Regional Sites: None

Other BBIS sites: Niamey, N'djamena

Other Regions: None

Khartoum (Sudan)

Sub-Regional sites: NAFISAT:N'djamena, SADC:Kinshasa Other BBIS sites: Cairo, Jeddah, Addis Ababa, Nairobi

Other Regions: MID

Kinshasa (Democratic Republic of Congo)

Sub-Regional sites: AFISNET:Brazzaville,N'djamena, NAFISAT:Khartoum

Other BBIS sites: Dar es Salaam, Johannesburg

Other Regions: None

Las Palmas (Gran Canaria)

Sub-Regional sites: AFISNET:Dakar Other BBIS sites: Lisbon, Recife

Other Regions: SAM, EUR

Lisbon (Portugal)

Sub-Regional sites: CAFSAT: Casablanca

Other BBIS sites: Las Palmas

Other Regions: AFI

Luanda (Luanda)

Sub-Regional sites: CAFSAT:Recife, AFISNET:Brazzaville

Other BBIS sites: Johannesburg

Other Regions: SAM

Nairobi (Kenya)

Sub-Regional Sites: AFISNET:Brazzaville, SADC:Plaisance,Dar es Salaam

Other BBIS sites: Khartoum, Addis Ababa

Other Regions: ASIA/PAC

N'djamena (Chad)

Sub-regional sites: NAFISAT:Khartoum, SADC:Kinshasa

Other BBIS sites: Niamey, Brazzaville, Kano

Other Regions: None

Niamey (Niger)

Location (State) of BB (including amendments by AFI Aeronautical VSAT

Networks Managers)

Sub-Regional Sites: None

Other BBI sites: Dakar, Algiers, N'djamena, Kano, Brazzaville, Accra, Conakry

Other Regions: None

Plaisance (Mauritius)

Sub-Regional sites: NAFISAT:Nairobi

Other BBIS sites: Antananarivo, Johannesburg

Other Regions: None

Recife (Brazil)

Sub-Regional sites: AFISNET:Dakar, SADC:Luanda

Other BBIS sites: Las Palmas

Other Regions: AFI

Roberts (Guinea)Sub-Regional sites: None

Other BBIS sites: Dakar, Niamey

Other Regions: None

Tunis (Tunisia)

Sub-regional sites: NAFISAT:Cairo

Other BBIS sites: Algiers Other Regions: EUR

Table 4.3 – Definition of Geographic Location of BB Sites

Routing within end domains

The fourth component of the AFI routing architecture is the definition of routing within end domains.

Routing Domains

Each State is expected to have one or more routing domains. Where a State chooses not to implement an ATN BIS, it may choose to incorporate its systems into a routing domain of another State.

The AFI ATN Backbone will consist of routers from the selected States. Each of these routers will be part of its State's routing domain.

Note: This means that the backbone will not be configured with its own routing domain.

Routing to the backbone and between backbone routers will be controlled through IDRP policies. Each State will be responsible for the designation of routing policies for its End Systems and End BISs. Individual States will also be responsible for establishing routing policies for routing to its designated BBIS.

The use of routing confederations is for further study. It should be noted that the establishment of routing confederations within the AFI Region could simplify considerably the routing architecture since a routing confederation can be viewed externally as a single routing domain.

End BISs

It is assumed that naming and addressing (and routing domain definition) will be done on a Regional basis. Further, for areas within the Region that may utilize an End BIS serving more than one State, the naming structure will be based on the Regional NSAP format defined in Doc. 9880. Further, States may

choose to either implement the Regional (or Sub-Regional) NSAP format or the State NSAP format based on whether it installs a BIS.

AFI Regional Routing Architecture

Summarizing the information presented above, the AFI Regional Backbone network will consist of at least one BBIS router in each of the sub-regions identified above. The actual location of the routers will be based upon implementation schedules and the choices of States.

The Inter-Regional BBISs may be configured to provide both Regional routing services and Extra-Regional routing services. However, these routers must be engineered with sufficient performance capabilities to provide such services.

The chart at **Attachment B** shows the configuration of the AFI routing architecture.

Transition Issues

This area needs further work. Information about plans of the States is required.

ATN Transition

Based upon the previous sections, the implementation of the ATN within the AFI Region may require considerable planning for the transition of the AFTN.

Initial Regional Implementation

The very beginning of ATN implementation will be bilateral testing between States. For this scenario, each State will need at a minimum:

- an ATN-compliant router,
- a means for managing the router,
- an ATN application, and
- a circuit connecting the States.

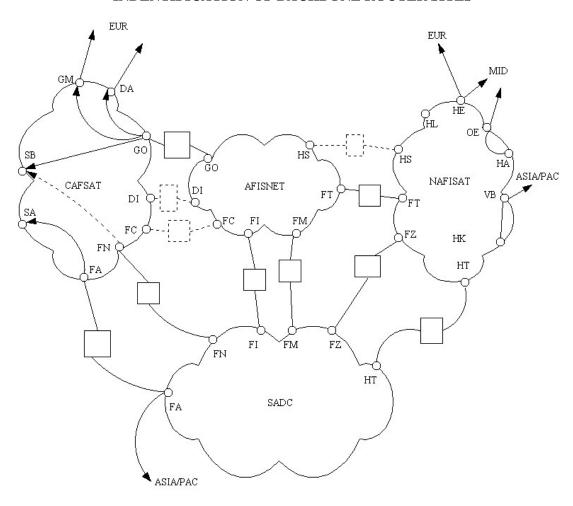
States involved in bilateral ATN trials should consider the use of the trial infrastructure in expanding the ATN throughout the Region.

Regional ATN Implementation

At a certain time, sufficient bilateral trials will be underway to permit a region-wide ATN network based upon the plan presented above. As each State implements the ATN applications and network infrastructure, it will be added to the Regional infrastructure according to this plan.

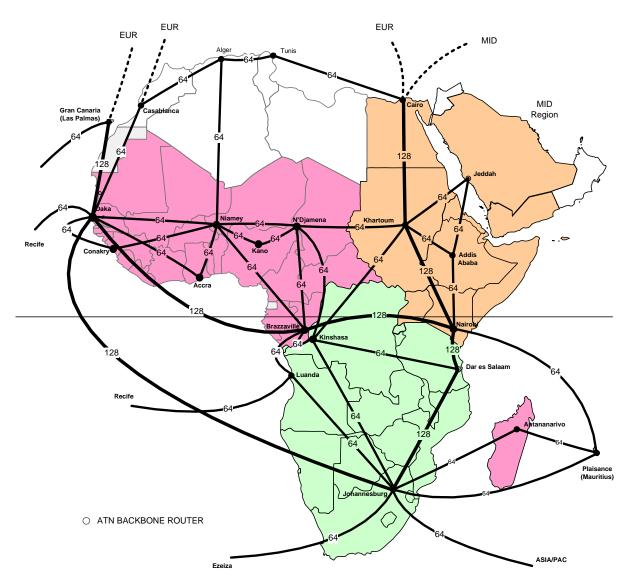
Attachment A

INDENTIFICATION OF BACKBONE ROUTER SITES



Attachment B

ATN BACKBONE



AFI ATN BACKBONE INTERCONNECTIVITY

.____

APPENDIX 3.4D

AFI Frequency Management Group (FMG) Action Plan

Action	By	deadline	Status of
	·		implementation
Development of the Terms of Reference for the Rapporteur of the AFI Frequency Management Group	Secretariat	30/06/2011	Completed
Allocation of necessary resources to ensure that the designated Officer is available to participate in all activities of relevance to his/her mandate	ASECNA	Continuous	Completed in 2011 and 2012 through hosting of AFI FMG/2 and WRC-12 preparatory workshop, as well as attendance at WRC-12.
Establishment of national regulatory provisions to protect the use of Fixed Satellite Service (FSS) for the provision of aeronautical telecommunications services	States/ICAO	31/12/2012	Follow up action to be taken on implementation of Recommendation 724 (WRC-07)
Development of a model of a national coordination framework to facilitate efficient dialogue between appropriate authorities and resolution of issues related to the provision, the optimum operation and protection of aeronautical telecommunications spectrum,	States/ICAO	31/12/2013	
Survey on AFI States policies and regulations pertaining to aeronautical telecommunications, and determination of areas of required assistance by AFI/FMG	ICAO	31/12/2011	Survey conducted. Data awaited from States
Coordination of trials on HF Propagation forecast with all States within the same frequencies allotment areas defined in AFI FASID Chart CNS 2.	States/ANSPs	31/12/2012	AMS Survey conducted in 2012, in coordination with IATA
Organization of regional workshops/seminars on the RCP concept (Doc 9869) as called for by APIRG Conclusion 17/26 to facilitate its implementation by AFI	ICAO	31/12/2013	
Review and update AFI database COM Lists	States/ICAO	31/12/2012	AFI COM Lists No.1, 2 and 3 are being updated in coordination with States
Finalization and maintenance of the Frequency Assignment Planning Software	States/ICAO	31/12/2012	Software under evaluation by

Action	Ву	deadline	Status of implementation
			ICAO Regional Offices
Coordination between States and stakeholders for the development of regional strategies,	States/ICAO	31/12/2013	
Specifications and criteria for software integrity validation	Rapporteur Cameroon, Ghana, Morocco, Rwanda and South Africa	31/12/2013	

APPENDIX 3.4E

Draft Terms of Reference for the Rapporteur of the AFI Frequency Management Group (AFI FMG)

A. Terms of Reference

The Rapporteur of the AFI Frequency Management Group (AFI/FMG) nominated among the members of the Group is tasked to coordinate the activities of the Group. He develops his activities in the frame of the Action Plan driven from the outcomes of the meetings of the Group in particular through:

- 1. The follow up of the implementation of AFI/FMG Conclusion and Decisions that need coordinated activities on frequency spectrum management within AFI region;
- 2. The promotion of AFI Civil Aviation position to the AFI institutions involved in frequency spectrum management (African Telecommunication Union (ATU); African Broadcasting Union-ABU, Regional Direction of International Telecommunication Union (ITU)...)
- 3. The Report to the ICAO Aeronautical Communication Panel bodies (AC Panel and AC Working Group F) on the current developing activities on frequency spectrum management in AFI Region;
- 4. The coordination with the similar Rapporteur on frequency management Group nominated in the neighboring ICAO regions
- 5. The provision to the report to APIRG/CNSG of the status of implementation of APIRGB Conclusions and Decisions pertaining to AFI/FMG activities.
- 6. Any other activities that could enhance the development of the optimum usage and ensure the protection of Aeronautical Frequency Spectrum.

B. General List of actions

In the short and near term the main activities of the Rapporteur of AFI Frequency management Group can be listed as follow:

- 1. Ensure the complete collection of COM List
- 2. Ensure the follow up of the usage of the frequency planning software with feedback from AFI FMG Members
- 3. Participate to the analysis of the results of the surveys by users (ANSPs forecast on HF, IATA survey on VHF Coverage, Interferences mitigation issues...);

C. Participation to meetings dealing with Aeronautical Frequency Spectrum

To develop efficiently his assigned tasks, the Rapporteur of AFI Frequency Management Group should be provided with the adequate resources aiming to ensuring his participation to the mayor events that could be of interest of the Group mandate. In the other hand the Rapporteur should endeavor to ensure a relevant yearly planning of his activities allowing him to attend these meetings:;

The following meetings are activities with great relevance to AFI/FMG:

- a) African Telecommunication Union Meeting for the preparation of WRCs;
- b) ACP Working Group F meetings
- c) CPM meetings
- d) WRC meeting
- e) Regional Seminar/Workshops on frequency spectrum mangement

Appendix 3.4F

Description of strategies for the implementation of the ICAO Global Plan initiatives pertaining to Communications, Navigation and Surveillance (CNS)

(Global Air Navigation Plan, Doc 9750)

1. COMMUNICATION INFRASTRUCTURE (GPI-22)

Description of strategy

- 1.1. ATM depends extensively and increasingly on the availability of real-time or near real-time, relevant, accurate, accredited and quality-assured information to make informed decisions. The timely availability of appropriate aeronautical mobile and fixed communication capabilities (voice and data) to accommodate ATM requirements and to provide the adequate capacity and quality of service requirements is essential. The aeronautical communication network infrastructure should accommodate the growing need for information collection and exchange within a transparent network in which all stakeholders can participate.
- 1.2. The gradual introduction of performance-based SARPs and system-level and functional requirements will allow the increased use of commercially available voice and data telecommunication technologies and services. In the framework of this strategy, States should, to the maximum extent possible, take advantage of appropriate technologies, services and products offered by the telecommunication industry.
- 1.3. Considering the fundamental role of communications in enabling aviation, the common objective is to seek the most efficient communication network service providing the desired services with the required performance and interoperability required for aviation safety levels at minimum cost.

2. DATA LINK APPLICATIONS (GPI-17)

Description of strategy

- 2.1. The implementation of less complex data link services (e.g. pre-departure clearance, oceanic clearance, D-ATIS, automatic position reporting) can bring immediate efficiency benefits to the provision of ATS. Transition to the use of data link communications for more complex safety-related uses that take advantage of a wide variety of CPDLC messages, including ATC clearances, is already being successfully implemented.
- 2.2. Use of CPDLC and implementation of other data link applications can bring significant advantages over voice communication for both pilots and controllers in terms of workload and safety. In particular, they can provide efficient linkages between ground and airborne systems, improved handling and transfer of data, reduced channel congestion, reduced communication errors, interoperable communication media and reduced workload. The reduction of workload per flight translates into capacity increases and enhanced safety.
- 2.3. Communication data link and data link surveillance technologies and applications should be selected and harmonized for seamless and interoperable global operations. ADS-C, ADS-B and CPDLC are in service in various regions of the world but lack global harmonization. Current regional initiatives, including utilizing unique message subsets and CPDLC procedures, hinder efficient development and acceptance for global aircraft operations. Existing and emerging technologies should be implemented in a harmonized global manner in the near term to support long-term goals. Harmonization will define global equipage requirements and therefore minimize user investment.

2.4. FANS-1/A and aeronautical telecommunication network (ATN) applications support similar functionality, but with different avionics requirements. Many internationally-operated aircraft are equipped with FANS-1/A avionics initially to take advantage of data link services offered in certain oceanic and remote regions. FANS-1/A equipage on international business aviation aircraft is underway and is expected to increase.

3. NAVIGATION SYSTEMS (GPI-21)

Description of strategy

- 3.1. Airspace users need a globally interoperable navigational infrastructure that delivers benefits in safety, efficiency and capacity. Aircraft navigation should be straightforward and conducted to the highest level of accuracy supported by the infrastructure.
- 3.2. To meet those needs, the progressive introduction of performance-based navigation must be supported by an appropriate navigation infrastructure consisting of an appropriate combination of global navigation satellite systems (GNSS), self-contained navigation systems (inertial navigation system) and conventional ground-based navigation aids.
- 3.3. GNSS provides standardized positioning information to the aircraft systems to support precise navigation globally. One global navigation system will help support a standardization of procedures and cockpit displays coupled with a minimum set of avionics, maintenance and training requirements. Thus, the ultimate goal is a transition to GNSS that would eliminate the requirement for ground-based aids, although the vulnerability of GNSS to interference may require the retention of some ground aids in specific areas.
- 3.4. GNSS-centered performance-based navigation enables a seamless, harmonized and cost-effective navigational service from departure to final approach that will provide benefits in safety, efficiency and capacity.
- 3.5. GNSS implementation will be carried out in an evolutionary manner, allowing gradual system improvements to be introduced. Near-term applications of GNSS are intended to enable the early introduction of satellite-based area navigation without any infrastructure investment, using the core satellite constellations and integrated multisensory airborne systems. The use of these systems already allows for increased reliability of non-precision approach operations at some airports.
- 3.6. Medium/longer-term applications will make use of existing and future satellite navigation systems with some type of augmentation or combination of augmentations required for operation in a particular phase of flight.

4. WORLD GEODETIC SYSTEM – 1984 (GPI-20)

Description of strategy

- 4.1. The geographical coordinates used across various States in the world to determine the position of runways, obstacles, aerodromes, navigation aids and ATS routes are based on a wide variety of local geodetic reference systems. With the introduction of RNAV, the problem of having geographical coordinates referenced to local geodetic datums is more evident and has clearly shown the need for a universal geodetic reference system. ICAO, to address this issue, adopted in 1994 the World Geodetic System 1984 (WGS-84) as a common horizontal geodetic reference system for air navigation with an applicability date of 1 January 1998.
- 4.2. Fundamental to the implementation of GNSS is the use of a common geographical reference system. ICAO adopted the WGS-84 Geodetic Reference System as that datum, and many States have implemented or are implementing the system. Failure to implement, or a decision to use an alternative reference system, will create a seam in ATM service and will delay the full realization of GNSS benefits. Completion of the implementation of the WGS-84 Geodetic Reference System is a prerequisite for a number of ATM enhancements, including GNSS.

5. SITUTIONAL AWARENESS (GPI-9)

Description of strategy

- 5.1. The further implementation of enhanced surveillance techniques (ADS-C or ADS-B) will allow reductions in separation minima and an enhancement of safety, increase in capacity, and improved flight efficiency, all on a cost-effective basis. These benefits may be achieved by bringing surveillance to areas where there is no primary or secondary radar, when cost-benefit models warrant it. In airspaces where radar is used, enhanced surveillance can bring further reductions in aircraft separation minima and improve, in high traffic density areas, the quality of surveillance information both on the ground and in the air, thereby increasing safety levels. The implementation of sets of quality-assured electronic terrain and obstacle data necessary to support the ground proximity warning systems with forward-looking terrain avoidance function as well as a minimum safe altitude warning (MSAW) system will benefit safety substantially.
- 5.2. Implementation of surveillance systems for surface movement at aerodromes where weather conditions and capacity warrant will also enhance safety and efficiency while implementation of cockpit display of traffic information and associated procedures will enable pilot participation in the ATM system and improve safety through greater situational awareness.
- 5.3. In remote and oceanic airspace where ADS-C is used, FANS capabilities exist on many air transport aircraft and could be added to business aircraft. ADS-B can be used to enhance traffic surveillance in domestic airspace. In this respect, it should be noted that the 1090 extended squitter is available and should be accepted as the global choice for the ADS-B data link.
- 5.4. At terminal areas and at aerodromes surrounded by significant terrain and obstacles, the availability of quality-assured terrain and obstacle databases containing digital sets of data representing terrain surface in the form of continuous elevation values and digital sets of obstacle data of features, having vertical significance in relation to adjacent and surrounding features considered hazardous to air navigation, will improve situational awareness and contribute to the overall reduction of the number of controlled flight into terrain related accidents.

6. AERONAUTICAL RADIO SPECTRUM (GPI-23)

Description of strategy

- 6.5. States need to address all regulatory aspects on aeronautical matters on the agendas for International Telecommunication Network (ITU) World Radiocommunication Conferences (WRC). Particular attention is drawn to the need to maintain the current spectrum allocations to aeronautical services.
- 6.6. The radio spectrum is a scarce natural resource with finite capacity for which demand from all users (aeronautical and non-aeronautical) is constantly increasing. Thus the ICAO strategy on aeronautical radio spectrum aims at long-term protection of adequate aeronautical spectrum for all radio communication, surveillance and radio navigation systems. The process of international coordination taking place in the ITU obliges all spectrum users (i.e. aeronautical and non aeronautical) to continually defend and justify spectrum requirements. Civil aviation operations are expanding globally creating pressure on the already stressed and limited available aeronautical spectrum.
- 6.7. The framework of this initiative involves the support and dissemination by States of the ICAO quantified and qualified policy statements of requirements for aeronautical radio frequency spectrum agendas for ITU World Radiocommunication Conferences (WRC). This is necessary to maintain the current spectrum allocations to aeronautical services and ensure the continuing availability of adequate aeronautical radio spectrum and ultimately the viability of existing and new air navigation services globally.

APPENDIX 3.4G

VSAT NETWORKS BEST PRACTICES

		Best practices	Guidance		etwork comp		
			material	AFISNET	CAFSAT	NAFISA T	SADC
1.	Year of			1995	TBC	2008	2007
	completion						
2.	Period of Inception			TBC	TBC	TBC	TBC
3.	Membershi p	N/A					
4.	Satellite used	Contingency planning required to ensure continuity of service in case of disruption or failure of operated satellite States shall provide the degree of facility reliability and availability consistent with their operational requirement.	ICAO, Annex 11 – Air Traffic Services, Section 2.30 ICAO, Annex 10, Volume I, Section 2.5 and Attachment F ICAO, Doc 9859 - Safety Management Manual.	No	No	No	No
5.	Transpond er (Up/Down)	Contingency planning required to ensure continuity of service in case of disruption or failure of operated satellite States shall provide the degree of facility reliability and availability consistent with	ICAO, Annex 11 – Air Traffic Services ICAO, Annex 10, Volume I, Section 2.5 and	No	No	No	No
6.	Frequency band	In accordance with ITU Radio	Attachment F ICAO, Doc 9859 - Safety Management Manual. ITU, Radio gulations	Yes	Yes	Yes	Yes
	vana	Regulations	Summons				
7.	Topology	Meshed network		Yes	Yes	Yes	Yes
8.	Satellite access method	Multiple Frequency – Time Division Multiple Access (MF-TDMA)	ICAO, Annex 10, Aeronautical Telecommunicatio ns, Volume III	Yes	No	Yes	Yes

		Best practices	Guidance		twork comp		
			material	AFISNET	CAFSAT	NAFISA T	SADC
			ICAO, Doc 9776, Manual on VHF Digital Link Mode 2 ICAO, Doc 9805, Manual on VHF Digital Link Mode 3				
9.	Lease Bandwidth	Available bandwidth should accommodate current and future services	ICAO, Annex 10, Aeronautical Telecommunicatio ns, Volume II ICAO, Annex 11, Air Traffic Services ICAO, Doc 4444 – PANS/ATM ICAO, Doc 9880- Detailed Technical Specifications on ATN ICAO, Doc 7474 (ANP/FASID)	Yes	Yes	Yes	Yes
10.	Administra tive arrangeme nts	States commitment should be formalized and documented, including delegation of operational, technical and financial authority (as applicable).	ICAO, Doc 7474 (ANP/FASID) – Guidelines for multinational facility/service	No	No	Yes	Yes
11.	Technical arrangeme nts (Maintena nce Manageme nt)	Network control centre (NCC) should be implemented for all networks.	ICAO, ALLPIRG/5, Conclusion 5/16	No	No	Yes	Yes
12.	Network control centre (NCC)	Network control centre (NCC) should be implemented for all networks. Dedicated Engineering Service Channels recommended	ICAO, ALLPIRG/5, Conclusion 5/16	No	No	Yes	Yes
13.	Dedicated engineerin g service channel	A dedicated service channel is recommended to facilitate coordination of maintenance	ICAO Annex 10, Volume I, Attachment F	Yes	Yes	No	No

		Best practices	Guidance	Ne	twork comp	liance statu	S
		•	material	AFISNET	CAFSAT	NAFISA T	SADC
		between networks'				-	
		stations	7010 1 10	**	**	**	**
14.	Services supported	Aeronautical fixed services (AFTN,	ICAO, Annex 10, Aeronautical	Yes	Yes	Yes	Yes
	supported	ATS/DS)	Telecommunicatio				
		Aeronautical	ns, Volume II				
		mobile service	ICAO, Annex 11,				
		(AMS) – Extended	Air Traffic				
		VHF radio coverage	Services ICAO, Doc 4444				
		Aeronautical	– PANS/ATM				
		Telecommunication	ICAO, Doc 9880-				
		Network (ATN)	Detailed Technical				
		applications	Specifications on				
		(AMHS, AIDC)	ATN ICAO, Doc 7474				
			(ANP/FASID)				
15.	New	To be defined.	,	N/A	N/A	N/A	N/A
	Services to						
	be supported						
16.	supported Funding	Sustainable funding	ICAO, Doc 9082	Yes	Yes	No	No
100	mechanism	mechanism	– Policies on user	105	100	110	110
	for the	required for all	charges				
15	networks	networks.	ICAO Des 7474	No	No	Ma	N-
17.	Connecti- vity	Full connectivity required within and	ICAO, Doc 7474 – Air Navigation	NO	NO	No	No
	(internal	between all the	Plan (FASID)				
	connectivit	networks	Connectivity				
	y and	ICAO to address all	Matrices for				
	interconne ctions with	the identified non- technical issues.	ATS/DS and AFTN				
	other	teenmear issues.	AFI AFTN				
	networks)		Routing Directory				
18.	Manage-	Formal agreements	ICAO Annex 10,	No	No	No	No
	ment of interconne	recommended to address	Aeronautical Telecommunicatio				
	ctions	interconnection	ns, Vol.II, Paras.				
		issues	2.4.1 and 2.4.4				
19.	Base band	Use of standardised	ICAO, Annex 10,				
	transmis- sion	bit-oriented	Aeronautical Telecommunicatio				
	protocols	protocols Internet Protocol	ns, Volume III				
	protocols	Suite (IPS)	ICAO, Doc 9896				
		recommended	– Manual on ATN				
		X25 to be	using IPS				
		discontinued	Standards and Protocols				
			AFI/7 -				
			Recommendation				
			9/6				
			APIRG Conclusion 13/10				
			APIRG				
			Conclusion 16/13				
			APIRG				

		Best practices	Guidance	Ne	etwork comp	oliance statu	S
		-	material	AFISNET	CAFSAT	NAFISA T	SADC
			Conclusion 16/14				
20.	Transmis- sion speed	AFTN main circuits: 1200 bauds ATN circuits: 9.6 Kbps ATN backbone circuits: 64 Kbps	APIRG Conclusion 12/13 APIRG ATN/TF/2 Report	Yes	Yes	Yes	Yes
21.	AFTN circuit availability	Circuit availability should be monitored and provided to ICAO Regional Office on monthly basis. Minimum requirement is: 97%	ICAO, Doc 7474, ANP (AFI/7 Recommendations 9/3 and 9/4)	Yes	Yes	Yes	Yes
22.	Message transit times	Message transit times should be monitored and provided quarterly to ensure that operational requirements are met.	ICAO, Annex 11, Air Traffic Services, Chapter 6 ICAO, Doc 8259, Manual on the Planning and Engineering of AFTN APIRG Conclusion 12/13	No	No	No	No
23.	AFTN circuit loading	Performance evaluation of AFTN circuits is required on the basis of statistics collected for a period of minimum three days at the interval of six months from 23 to 25 April and October. These include traffic volume, traffic statistics and circuit occupancy, which are needed to assess the suitability of the modulation rate of AFTN circuits.	ICAO, Doc 8259, Manual on the Planning and Engineering of AFTN	No	No	No	No

APPENDIX 3.4H

TASK FORCE ON THE DEVELOPMENT OF REGIONAL PROJECT ON AN AFI INTEGRATED AERONAUTICAL TELECOMMUNICATION INFRASTRUCTURE TERMS OF REFERENCE

1. Vision

- a) Continue to improve safety within the AFI region.
- b) Enhance AFI Aeronautical Infrastructure safety.
- c) Improve the contribution of infrastructure in AFI safety endeavours.
- d) To enhance contribution of aeronautical communications infrastructure in the AFI region.
- e) Enhancement of safety through elimination of deficiencies associated with AFI aeronautical infrastructure.

2. Objectives

- a) Develop a sustainable and integrated/interoperable VSAT networks to provide aeronautical telecommunications services in AFI region;
- b) Upgrade technical capabilities of the networks to comply with the ICAO SARPs and guidance material, user requirements and global best practices;
- c) Ensure financial sustainability of the networks through equitable and fair allocation of costs to states and users;
- d) Create harmonious and seamless administrative oversights for the networks;
- e) Enlist states' commitment to this initiative;
- f) Achieve the ATN concept for AFI; and
- g) Apply appropriate costs-effective technologies.

3. Deliverables

The deliverables expected from the Task Force include:

3.1. Technical:

	Purpose of the multinational air navigation facility/service and its				
	operational and technical justifications.				
	This should include the overall plan and targets for the development and the				
	establishment of the facility/service.				
TECHNICAL	The likely implications if any, on regulations, working routines, equipment,				
TECHNICAL	premises and maintenance should be included. Information on the expected				
	consequences on the overall AFI air navigation system or any part thereof				
	should also be included.				
	Deliverables				
	a) Detailed gap analysis based on ICAO SARPs and guidance material,				

- user requirements and global best practices;
- b) Architectural requirements; Recommendations for a road-map, to be implemented by States; and
- c) Maintenance.

Need for an amendment to the AFI Regional Air Navigation Plan.

Assess the need if the establishment of a multinational facility/service will necessitate an amendment to the AFI Regional Air Navigation Plan, to be carried out in accordance with established procedures.

Deliverable

Amendment proposal to the Air Navigation Plan as appropriate.

Composition of the Technical Team:

 Egypt, ATNS (South Africa, Team Leader), Tanzania, ASECNA, Roberts FIR, Botswana, Mozambique, Nigeria, IATA, Rwanda, France/Reunion, Swaziland, Uganda, SITA, CACAS

3.2. Financial:

Financial implications and cost-effectiveness.

Related information should include estimates of the total costs of the multinational facility/service covering, as required, research and development, implementation, operation and maintenance, administration, and capital costs. how all costs incurred prior to the operational phase will be financed; assessing savings which may accrue from the implementation of the facility/service and comparing these savings to the total cost estimates; proposals as to how cost shares of States participating in the provision of the project are to be determined. Also, assessment needs to be provided on impact on users from charges for the facility/service concerned.

FINANCIAL

Financial aspects

The participation of States in the provision of a multinational facility/service is based on the assumption that any State having supported and agreed to the implementation of such a facility/service and making use of it should also shoulder its respective share of the costs involved.

Deliverables

- a) Cost estimates;
- *b)* Funding (project teams and integrated network model);
- c) Cost recovery methods (cost sharing amongst states, billing); and

Maintenance.

Composition of the Financial Team:

• ATNS (South Africa), ASECNA (**Team Leader**), IATA, France, Kenya, Uganda

Administrative:

Managerial implications and other contractual aspects

The participating States would need to formalize in an agreement the terms under which the multinational facility/service is to be provided. A primary aim of the agreement should be to ensure that the costs involved are shared among the participating States in a fair and equitable manner.

ADMINISTRATIVE

Deliverables

- *a)* Oversight model;
- b) States' commitment;
- c) Legal issues; Governance; and
- d) Maintenance.

Composition of the Administrative Team:

• ATNS (South Africa), ASECNA, Egypt, IATA, Namibia, Kenya (**Team Leader**),

Tanzania

3.4 Administrative:

	Agreement.							
	The various basic provisions that would normally have to be covered are							
	addressed below in the sequence they would usually appear:							
	a) Objective of the agreement.							
	b) Obligations of States party to the agreement.							
	c) Definition and description of the facility/service.							
	d) Establishment and operation of the facility/service.							
	e) Legal responsibility.							
	f) Liability aspects.							
	g) Managerial aspects:							
LEGAL	1) Governing bodies and decision-making arrangements.							
LEGAL								
	2) Organization and staffing.							
	3) Consultation.							
	h) Financial aspects:							
	1) Pre-implementation considerations.							
	2) Cost determination.							
	3) Cost sharing.							
	4) Recovery of costs from users.							
	5) Budgeting.							
	6) Authority to approve the budget.							
	7) Financial auditing.							

- 8) Taxation and other government levies.
- i) Procedures for settlement of disputes.
- j) Accessions, withdrawals, amendments to and termination of agreement.

Deliverables

Draft agreement

APPENDIX 3.4I

VSAT NETWORK PERFORMANCE DATA COLLECTION FORMS(PDCF)

(Template for CAFSAT Node)

Centre:
Date:

Parameters	Values	Remarks					
Fixed Parameters							
Intelsat link Name	IS 901 @°E						
Transponder Number	36/36						
_	LONG = ddd, mm						
C. A. III. A. E. Al. CA. A.	O/E	Under WGS 84 Format					
Satellite Earth Station	LAT = dd, mm N/S						
Coordinates	AZ = ddd, mm O/E						
	EL = dd, mm N/S						
Antenna Type and Size	m						
	Tx:dBi						
Antenna Gain	Rx:dBi						
SSPA type	X W						
Up Converter Frequency	MHz						
Down Converter Frequency	MHz						
	Global Dynamic parameters						
EIRP							
G/T							
C/N0							
BER							
MTBF							
MTTR							
Para	Parameter for Carrier Performance						
Carrier failure rate							
C/N0							
BER							

Appendix 3.4I

1: Performance of Aeronautical Fixed Service supported by CAFSAT

Performance of AFTN

Centre: Atlántico

Date /

	24007																				
Country	Terminal I	Terminal II	Support	COM Protocol	Speed	Transit Time	Routing	Monthly Availability 2011								Ann Avei Ava bili	ual rage ila-				
								01 02 03 04 05 06					1								
Brazil	Atlántico	Dakar	CAFSAT					TX	RX	TX	RX	TX	RX	TX	RX	TX	RX	TX	RX	TX	RX

2: Qualitative performance of ATS/DS

Centre : Date /

Country	Terminal I	Terminal II	Support	Connexion Time	Nb of Attempts	One Way Latence Time	Voice Quality (1 to 5)	Мо	Monthly Availability 2011		011	½ Annual Average Availability		
Brazil	Atlán-tico	Dakar	CAFSAT					01	02	03	04	05	06	
											Ţ			

3: Qualitative performance of Future CNS Services

Country	Terminal 1	Terminal II	Support	Provided Service	COM Protocol	Speed Trans Time		Routing		Availability 2005-2010		Remarks			
									05	06	07	08	09	10	
Brazil	Atlántico	Dakar	CAFSAT	AIDC											
Spain	Las Palmas	Sal	CAFSAT	AMHS											

APPENDIX 3.4J

RESOLUTION COM6/24 (WRC-12)

Consideration of technical and regulatory actions in order to support existing and future operation of fixed-satellite service earth stations within the band 3400-4200 MHz, as an aid to the safe operation of aircraft and reliable distribution of meteorological information in some countries in Region 1

The World Radiocommunication Conference (Geneva, 2012),

considering

- a) that remote and rural areas often still lack a terrestrial communication infrastructure that meets the evolving requirements of modern civil aviation;
- b) that the cost of providing and maintaining such an infrastructure could be expensive, particularly in remote regions;
- c) where an adequate terrestrial communication infrastructure is not available, fixed-satellite service (FSS) earth stations are the only viable option to augment the communication infrastructure in order to satisfy the overall communications infrastructure requirements of the International Civil Aviation Organization (ICAO) and to ensure distribution of meteorological information under the auspices of the World Meteorological Organization (WMO);
- d) that the use of FSS earth stations deployed in some countries in Region 1 for aeronautical communications has the potential to significantly enhance communications between air traffic control centres as well as with remote aeronautical stations.

noting

- a) that the FSS is not a safety service;
- b) that, by its Resolution 20 (Rev.WRC-03), WRC resolved to instruct the Secretary-General "to encourage ICAO to continue its assistance to developing countries which are endeavouring to improve their aeronautical telecommunications ...";
- c) Recommendation ITU-R SF.1486 on sharing methodology between fixed wireless access systems in the fixed service (FS) and very small aperture terminals (VSATs) in the FSS in the 3 400-3 700 MHz band;
- d) Report ITU-R S.2199 on studies on compatibility of broadband wireless access systems and FSS networks in the 3 400-4 200 MHz band;
- *e)* Report ITU-R M.2109 on sharing studies between International Mobile Telecommunications-Advanced (IMT-Advanced) systems and geostationary-satellite networks in the fixed-satellite service in the 3 400-4 200 MHz and 4 500-4 800 MHz frequency bands,

resolves to invite ITU-R

to study possible technical and regulatory measures in some countries in Region 1 to support the existing and future FSS earth stations in the $3\,400-4\,200\,\text{MHz}$ band used for satellite communications related to safe operation of aircraft and reliable distribution of meteorological information referred to in *considering c*),

invites

all members of the Radiocommunication Sector, ICAO and WMO to contribute to these studies,

instructs the Director of the Radiocommunication Bureau to include the results of these studies in his Report to WRC-15 for the purposes of considering adequate actions in response to resolves to invite ITU-R above,

instructs the Secretary-General to bring this Resolution to the attention of ICAO and WMO.

-END-

APPENDIX 3.4K

DRAFT GNSS IMPLEMENTATION STRATEGY FOR THE AFI REGION

1. Introduction

- 1.1 The purpose of the AFI GNSS strategy is to define an evolution path for replacement of ground-based navigation aids, i.e. VOR/DME/ILS/NDB, ensuring that operational and other concerns such as positive cost-benefit are fully taken into account.
- 1.2 The AFI GNSS strategy assumes availability of a GNSS meeting of the specified parameters at every phase of deployment. It does not analyze GNSS systems configuration per se nor the advantages and disadvantages of various deployment strategies.

2. General Considerations

- 2.1 By necessity, satellite-based and ground-based navigation systems will co-exist for a period of time. Considering that the operation of a dual system is detrimental to a positive cost-benefit, users and providers will co-operate with the view of reducing the duration of the transition period as much as possible, having due regard for the following principles:
- The level of safety will not be downgraded during the transition;
- GNSS-based service must, before the end of the transition period, fully meet the required parameters of accuracy, availability, integrity and continuity for all phases of flight;
- During the transition, gradually evolving levels of functionality will be available;
- Operational advantage shall be taken in to consideration the available and capabilities at every step of deployment;
- Methods of application will take into account full consideration of safety considerations of any functional limitations;
- Users must be given sufficient advance notice to re-equip before ground-based systems are decommissioned.

3. Evolving Functionality

3.1 Phase I (Short term), up to 2012÷

This phase will allow the use of GNSS as a primary-means of navigation for en-route, and for NPA; and as a supplemental-means navigation system for TMA. Existing ground infrastructure remains intact.

3.2 Phase II (Medium term) -2013 - 2016:

This phase will allow for:

a) <u>En-route phase</u>: sufficient capability to meet en-route navigation requirements everywhere in the AFI Region. GNSS will continue to be used as principal en-route

navigation. The same principle will be characterized by a clearly planned transition for the use of GNSS as the sole means for en-route navigation. Navigational aids will accordingly not be replaced, subject to consultation with the users.

- b) <u>Terminal areas</u>: sufficient capability to meet TMA navigation requirements everywhere in the AFI region. GNSS is approved as sole-means for TMAs, taking into account technical and legal developments, and institutional aspects.
- c) Terminal area VOR/DME/NDB, and Locators not associated with ILS, will not be replaced during Phase II.
- d) <u>Approach and landing phase:</u> sufficient capability for APV1 in the whole AFI Region. ILS will continue to be provided at aerodromes¹.

Note 1: Where the requirements for approach and landing can be met by APV 1, ILS CAT I should not be replaced.

During Phase II, the implementation of Long- term GNSS will be developed.

3.3. Phase III (Long term) 2017 onwards:

It is assumed that more constellations of navigation satellites will be available to support GNSS as the sole-means of navigation from en-route to CAT I operations. CAT I by SBAS or GBAS will be available in those locations where analysis of historical MET data or traffic characteristics justifies the requirement. Other requirements will be met by ground-based augmentation system (GBAS). During Phase III, ILS CAT I will not be replaced, subject to consultation with users. Where CAT II/III ILS requirements have been confirmed, these facilities will remain unless technical evolution then demonstrates that the requirement can be supported by GBAS or SBAS.

4. The strategy will be reviewed periodically. In particular, it will be reviewed and updated at the beginning of each planning phase to ensure continuous relevance in support of the global ATM operational concept, taking into account technological evolution and developments in the field of GNSS.

5. Summary of AFI GNSS Strategy

AFI GNSS Strategy – Synopsis

	Short term	Medium term	Long term
Time scale	2008 – 2012	2013 – 2016	2017 and beyond
Certification	Primary for en-route Supplemental for TMA Non-precision approach (NPA)	Primary means from en route to APV	Primary means from en route to CAT-I
Oceanic and Remote Continental En route	Basic GNSS	Basic GNSS	Multi-constellation GNSS
Continental En route	Basic GNSS	Basic GNSS	Multi-constellation GNSS

	Short term	Medium term	Long term			
Terminal	Basic GNSS	Basic GNSS	Multi-constellation			
			GNSS			
Approach and	Basic GNSS with	Basic GNSS with	Multi-constellation			
Landing	Barometric Altimetry	ABAS, SBAS*	GNSS with ABAS,			
			SBAS, GBAS			
			CAT I (GLS)			
			CAT II/III/ (GLS) as			
			required			

*Note: As from 18 November 2010, it is expected that ICAO Annex 10, Volume I will enable Category I approach operations supported by satellite-based augmentation system (SBAS). The upper vertical alert limit (VAL) for CAT I operations has drastically been increased from 15.0 m to 35.0 m. However, a vertical alert limit greater than 10 m for a specific system design may only be used if a system-specific safety analysis has been completed.

GNSS INFRASTRUCTURE IN SUPPORT OF PBN REQUIREMENTS

		Short term	Medium term	Long term		
Tim	e scale	2008 – 2012	2013 – 2016	2017 and beyond		
Certi	fication	Primary for en-route Supplemental for TMA Non-precision approach (NPA)	Primary means from en route to APV	Primary means from en route to CAT-I		
Oceanic and Remote	GNSS Configuration	Basic GNSS	Basic GNSS	Multi-constellation GNSS		
Continental/ En route	PBN Nav Spec	RNAV-10, RNP-4	RNAV-10, RNP-4	RNAV-10, RNP-4		
Continental	GNSS Configuration	Basic GNSS	Basic GNSS	Multi-constellation GNSS		
En route	PBN Nav Spec	RNAV-5, RNAV-1	RNAV-5, RNAV-2, RNAV-1	RNAV-5, RNAV-2, RNAV-1		
	GNSS Configuration	Basic GNSS	Basic GNSS	Multi-constellation GNSS		
Terminal	PBN Nav Spec	RNAV-1 in a surveillance environment Basic RNP-1 in non- surveillance environment	Expand RNAV-1, or RNP-1 application Mandate RNAV-1, or RNP-1 in high density TMAs	RNAV-1 in a surveillance environment Basic RNP-1 in non- surveillance environment		
	GNSS Configuration	Basic GNSS	Basic GNSS with ABAS, SBAS*	Multi-constellation GNSS with ABAS, SBAS*		
Approach	PBN Nav Spec	RNP APCH: NPA RNP APCH: APV with Baro-VNAV or RNP AR APCH: APV with Baro-VNAV	RNP APCH: NPA RNP APCH: Expand APV (with Baro-VNAV and/or augmented GNSS) Expand RNP AR APCH: APV with Baro-VNAV	RNP APCH: NPA RNP APCH: APV (with Baro-VNAV and/or augmented GNSS) RNP AR APCH: APV with Baro-VNAV		

^{*}Note: Although SBAS operations not yet included in the PBN concept contained in ICAO Doc 9613, they have been introduced in the spirit of Assembly Resolution A36-23.

6. SBAS implementation criteria

- 1. Availability of conclusive cost-benefit analysis (APIRG Conclusion 17/29 refers)
- 2. Full compliance with ICAO technical requirements (Standards and Recommended Practices);
- 3. Agreement between stakeholders on pre-implementation cost benefit analyses on case by case basis;
- 4. Application of the user pays principle across all sectors (SBAS users). National authorities shall prevent cross-subsidization of non civil aviation users of SBAS.

-END-

APIRG/18 Meeting Report Report on agenda item 3.4 Appendix 3.4L

APPENDIX 3.4L

AFI SURVEILLANCE STRATEGY

Draft - Revision 0.1

23 June 2011

	REVISION INDEX SHEET					
Version	Revision	Date	Reason for Change	Pages Affected		
Draft	0	23/06/11	New Document	All		

PROLOGUE

Air traffic is growing at a significant rate. There is also an increasing demand for more operating flexibility to improve aircraft efficiency and to reduce the impact of air travel on the environment. Improved tools are required to safely manage increasing levels and complexity of air traffic. Aeronautical surveillance is one such important tool in the air traffic management (ATM) process.

Surveillance plays an important role in air traffic. The ability to accurately determine, track and update the position of aircraft has a direct influence on the minimum distances by which aircraft must be separated (i.e. separation standards), and therefore on how efficiently a given airspace may be utilized.

In areas without electronic surveillance, where air traffic management is reliant on pilots reporting their position verbally, aircraft have to be separated by relatively large distances to account for the uncertainty in the reported position because of the delivery delay and the low rate at which the information is updated.

Conversely, in areas where electronic surveillance systems are used, and aircraft positions are updated frequently, the airspace can be used more efficiently by safely accommodating a higher density of aircraft through reduced separation minima. In this way the surveillance function provides an indication of any unexpected aircraft movements and is an important safety function.

Accurate surveillance can furthermore be used as the basis for automated alerting systems. The ability to accurately track aircraft enables air traffic controllers to be alerted when an aircraft is detected to deviate from its assigned altitude or route or when the future positions of two or more

aircraft are predicted to fall below minimum acceptable separation standards. Alerts may also be provided when the aircraft strays below the minimum safe altitude or enters a restricted area.

The existing fixed route structure provides increased certainty of aircraft movements making it easier for controllers to manage air traffic. With improved navigation performance on board aircraft, airspace users are demanding greater flexibility to determine the most efficient routes to satisfy their operating conditions. There is a push for restrictions associated with flying along fixed routes to be lifted. In such an environment, accurate surveillance is required to assist controllers in the detection and resolution of any potential conflicts associated with the flexible use of airspace which will result in a more dynamic environment.

The main objective of this strategy is to propose the surveillance systems that are suitable to be applied in short and medium terms within the AFI Region and to define an evolutionary path that will promote safety, interoperability and cost effectiveness of the required infrastructure to meet the future air traffic management needs. The surveillance strategy should be seen as a guidance document to all stakeholders, without any regulatory or mandatory requirements. Appropriate regulations should be published by Air Navigation Authorities when the use of new surveillance techniques is to be introduced in the States.

This strategy is a live document and should be reviewed and updated every two years.

TABLE OF CONTENTS

1	Introdu	action 5		
	1.1	Purpose		5
	1.2	Structure of the Document	Error! Bookmark not defined.	
	1.3	Applicability 5		
2	1.4 Aerona	Reference Documents 6 autical Surveillance – Air-Grou	nd Surveillance Systems 6	
	2.1	Non-Cooperative Sensors / Sy	stems 6	
	2.2	Independent Cooperative Sens	sor Systems 7	
3	2.3 ATS S	Dependent Cooperative Syster ervices – Evolution of Aeronau		
	3.1	En-route control service	11	
	3.2	Approach control service	12	
5	3.3 Survei	Aerodrome control service llance Performance Framework	13 14	
	5.1	En-Route Surveillance	14	
	5.2	Approach Surveillance	15	
6	5.3 List of	Terminal Surveillance 16 Acronyms and Abbreviations	18	

AFRICA-INDIAN OCEAN SURVEILLANCE STRATEGY

Introduction

Purpose

The surveillance strategy should be seen as a link between the Global Air Navigation Plan for CNS/ATM Systems (Doc. 9750), the AFI Plan and the individual stakeholders' strategy for the air surveillance applications.

Implementation of surveillance systems should be based on a harmonized strategy for the AFI Region that would take into account the operational requirements and relevant cost-benefit analyses. It should also be based on action plans to ensure that AFI States, Regional and International Organizations implement the necessary systems in accordance with consistent timescales.

The surveillance technologies considered in this strategy, to meet present and future ATM expectations are:

- Voice Reporting;
- Primary Radar (PSR);
- Secondary Surveillance Radar (SSR);
- Multilateration (MLAT);
- Automatic Dependent Surveillance-Contract (ADS-C); and
- Automatic Dependent Surveillance-Broadcast (ADS-B).

In order to provide a global view of the surveillance strategy, the operational drivers, the required surveillance infrastructure and the regional studies and trials proposed in this document have been displayed in each chapter in a chronological presentation.

The timeframes illustrated in this document define the tentative dates when surveillance systems are estimated to become regionally operational. Nevertheless, some of the surveillance systems described in this strategy will be used to solve local issues prior to the timescales in this document, and thereby will migrate from pioneer areas into bigger regional areas.

Applicability

This strategy was developed for use by the following stakeholders group within the Africa-Indian Ocean (AFI) Region:

- The departments of the National Supervisory Authorities of AFI countries who are responsible for verifying ATM Surveillance Systems;
- The departments of the civil and military ANSP of AFI states who are responsible for procuring/designing, accepting, and maintaining ATM Surveillance Systems;
- The Airport Operators, who are responsible for procuring/designing, accepting, and maintaining Surveillance Systems at airports level; and
- The Airspace Users, who are the final client of the ATM Surveillance Systems chain.

Reference Documents

• Doc 9924, Aeronautical Surveillance Manual;

Aeronautical Surveillance – Air-Ground Surveillance Systems

The aeronautical surveillance system may be broadly divided into four parts:

- a "remote surveillance subsystem" installed within the target under surveillance, which has two main functions: to collect the data from different onboard sensors/interfaces and to transmit them to other parts of the system or to other users;
- a sensor system that receives and collects surveillance information about targets under surveillance;
- a communication system which connects the sensor systems to an SDP system and allows transfer of the surveillance data. Ground communication may also support control and monitoring of the sensor; and
- an data processing system that combines the data received from the different sensors in one data stream, optionally integrates the surveillance data with other and provides/distributes the data to the users in a specified manner removing the possible different specificities of the different types of sensors.

The sensor is a significant part of the aeronautical surveillance system. It provides surveillance information which is then presented to air traffic controllers. The available sensors/systems can currently be categorized as:

- Non-Cooperative
- Independent Cooperative
- Dependent Cooperative

The remainder of this section provides an high level overview of the sensors available for aeronautical surveillance applications.

Non-Cooperative Sensors / Systems

Primary Surveillance Radars (PSR)

Primary Surveillance Radars works by detecting reflections to transmitted pulses of radio frequency energy. The ground station typically consists of a transmitter, receiver and rotating antenna. The system transmits the pulses and then detects and processes the received reflections. The slant range of the target is determined by measuring the time from transmission of the signal to reception of the reflected pulses. The bearing of the target is determined by noting the position of the rotating antenna when the reflected pulses are received. Reflections are obtained from targets of interest and fixed objects (e.g. buildings) which tend to create clutter. Special processing techniques are used to remove the clutter.

In the 1960s and 1970s, Primary Surveillance Radars was widely used for en-route surveillance. From the late 1970s many air navigation service providers decided to discontinue use of Primary Surveillance Radars for that application mainly because of its high cost and inability to provide identification, which became more important with increasing traffic densities. Also, mandatory

requirements for aircraft to carry transponders in airspace with high traffic meant that surveillance could be provided using Secondary Surveillance Radars. In many countries the use of Primary Surveillance Radars is retained for defence or for weather-monitoring purposes rather than for the provision of civil ATC services.

Primary Surveillance Radars has not been standardized by ICAO, but remains a useful tool in busy terminal areas where it provides surveillance of aircraft not equipped with a transponder (intruder detection). The future use of traditional Primary Surveillance Radars is expected to decrease mainly due to widespread transponder carriage and the introduction of other surveillance technologies.

Primary Surveillance Radars is also used in airport surface surveillance applications to detect objects that stray onto the active areas of the airport and those aircraft with transponders that are configured to ignore SSR interrogations when on the ground.

Presently Primary Surveillance Radars are generally not the main means of providing surveillance because of its inability to provide target identification (this is mitigated to some extent by voice communication and specific procedures).

Independent Cooperative Sensor Systems

Secondary Surveillance Radars (SSR)

The Secondary Surveillance Radar system consists of two main elements, a ground-based interrogator/receiver and an aircraft transponder. The ground station typically consists of a rotating antenna. The aircraft's transponder responds to interrogations from the ground station enabling the aircraft's range and bearing from the ground station to be determined independently. The bearing of the aircraft from the radar is determined by measuring the position of the rotating antenna when the reply is received. The range accuracy is generally constant within the coverage volume. However the bearing, being an angular measurement, is less accurate for aircraft that are further away from the radar.

The transponder is allowed a fixed delay within which to decode the interrogation and prepare the reply for transmission. This fixed delay is taken into account by the ground sensor when processing the reply.

Reference transponders, installed at known locations on the ground are used to confirm that the radar is operating correctly. The system is usually configured to generate an alert if the radar fails to receive a reply from the site monitor or reports its position outside a predefined area centred on its true position.

Secondary Surveillance Radars evolved from military applications that required an aircraft to be identified as friendly or hostile. The Mode A/C service was subsequently developed for civil aviation. Since then, Secondary Surveillance Radars has been significantly enhanced to include the Mode S service. Secondary Surveillance Radars share the frequencies 1 030 MHz for interrogations and 1 090 MHz for replies with other systems:

- Mode A/C transponders provide an identity (Mode A) code and pressure altitude (Mode C) code in response to radar interrogations. The spacing of the interrogation pulses determines the mode and hence controls the transponder response. The Mode A identity code, in the form of a four-digit octal number, is assigned by ATC and entered into the transponder by the flight crew. The transponder receives altitude from an on-board pressure altitude encoder or air data computer.
- Mode S allows selective addressing of aircraft through the use of a 24-bit aircraft address that uniquely identifies each aircraft and has a two-way data link between the ground station and aircraft for the exchange of information. It was designed to be backward compatible with and supports all functions of Mode A/C. data link allows additional information such as airspeed, heading, ground speed, track angle, track angle rate vertical rate and roll angle to be obtained from the aircraft. Such aircraft derived data may be used to improve the tracking of the aircraft and to alleviate the need for radio calls for obtaining the information. Other information that may be obtained via the Mode S data link includes the aircraft ID, the altitude selected by the flight crew on the aircraft's mode control panel and an ACAS RA report.

Multilateration (MLAT)

A multilateration system relies on signals from an aircraft's transponder being detected at a number of receiving stations. MLAT uses a technique known as TDOA to establish surfaces that represent constant differences in distance between the target and pairs of receiving stations. The aircraft position is determined by the intersection of these surfaces.

Multilateration can theoretically be performed using any signals transmitted periodically from an aircraft. However, systems used for civil purposes are based only on Secondary Surveillance Radars transponder signals. A multilateration system requires a minimum of four receiving stations to calculate an aircraft's position. If the aircraft's pressure altitude is known then the position may be resolved using three receiving stations. However, in practice, operational multilateration systems have many more receiving stations to ensure adequate coverage and performance.

The accuracy of a multilateration system is non-linear within the coverage volume. It is dependent on the geometry of the target in relation to the receiving stations and the accuracy to which the relative time of receipt of the signal at each station can be determined. A multilateration system needs a common time reference to determine the relative TOA of the signal at the receiving stations. This is normally done in one of two ways:

- Centralized: all the received signals are sent to a central processing station where they
 are time-stamped by a common clock. In this case, the system must determine and make
 allowance for the message transit time between each receiving station and the central
 station. The system transmits messages between the central and receiver stations to
 monitor and adjust the transit time; or
- De-centralized: the clocks in all of the receivers are kept in synchronism by a common reference such as GNSS, or through the use of a transmitter at a known location. The

distance between this transmitter and the receiving stations is known, and by monitoring the time of receipt of the signals from this transmitter at each receiving station, adjustments can be made to ensure the receiver clocks remain synchronized.

Multilateration systems may include transmitting stations capable of interrogating aircraft transponders. This may be necessary if there are no other interrogations in the coverage area of the system to generate SSR reply signals. It may also be necessary to obtain Mode A code, pressure altitude and possibly other (through Mode S replies) aircraft data. Some systems also use the interrogations and subsequent replies to measure the range of the aircraft from the transmitting station in a similar manner to radar. This range measurement supplements the multilateration TDOA information.

Multilateration systems can also process extended squitter signals in two ways:

- by using TDOA, as with all other transponder signals; and
- by decoding the message content to determine the aircraft's position (latitude and longitude), pressure altitude and velocity.

MLAT therefore provides a transition to an environment where the majority of aircraft will be equipped with ADS-B.

Multilateration may be used for airport surface, terminal area and en-route surveillance. Its use for surface surveillance applications relies on aircraft transponders being active while being on the ground. In many aircraft, the transponder's operation is controlled by the weight-on-wheels switch, also known as the squat switch. Mode S transponders continue to transmit squitters and may be selectively interrogated while they are on the ground. However, Mode A/C transponders are often inhibited from replying to interrogations while the aircraft is on the ground to reduce the impact on nearby radar systems.

Dependent Cooperative Systems

Automatic Depandant Surveillance – Contract (ADS-C)

In ADS-C the aircraft uses on-board navigation systems to determine its position, velocity and other data. A ground ATM system establishes a "contract" with the aircraft to report this information at regular intervals or when defined events occur. This information is transmitted on point-to-point data links. This means the information cannot be accessed by other parties (i.e. other aircraft or other ATM systems). The aircraft operator and ATM provider each establish agreements with a data link service provider for delivery of the ADS-C messages. Information that may be transmitted in ADS-C reports includes:

- present position (latitude, longitude and altitude) plus time stamp and FOM;
- predicted route in terms of next and (next +1) waypoints;
- velocity (ground or air referenced); and
- meteorological data (wind speed, wind direction and temperature).

The airborne and ground systems negotiate the conditions under which the aircraft submits reports (i.e. periodic reports, event reports demand reports and emergency reports). Reports received by the ATM system are processed to track the aircraft on displays in a way similar to surveillance data obtained from SSR. The reporting rate for current oceanic operations is normally about 15 to 25 minutes. It is however possible for controllers to manually increase the reporting rate to support specific operations.

ADS-C is typically used in oceanic and remote areas where there is no radar. As a result, it is mainly fitted to long-range air transport aircraft and could support more efficient separation standards than in a case where ATC is reliant only on pilot reports. ADS-C is usually used in conjunction with CPDLC, which allows electronic data communication between ATC and flight crew as an alternative to voice communications.

Note: ADS-C is currently used entirely to provide procedural separation.

Automatic Depandant Surveillance – Broadcast (ADS-B)

ADS-B is the broadcast by an aircraft of its position (latitude and longitude), altitude, velocity, aircraft ID and other information obtained from on-board systems. Every ADS-B position message includes an indication of the quality of the data which allows users to determine whether the data is good enough to support the intended function.

The aircraft position, velocity and associated data quality indicators are usually obtained from an on-board GNSS. Current inertial sensors by themselves do not provide the required accuracy or integrity data, although future systems are likely to address this shortcoming. ADS-B position messages from an inertial system are therefore usually transmitted with a declaration of unknown accuracy or integrity. Some new aircraft installations use an integrated GNSS and inertial navigation system to provide position, velocity and data quality indicators for the ADS-B transmission. These systems are expected to have better performance than a system based solely on GNSS, since inertial and GNSS sensors have complementary characteristics that mitigate the weaknesses of each system. Altitude is usually obtained from the pressure altitude encoder (also used as the data source for Mode C replies).

Since ADS-B messages are broadcast, they can be received and processed by any suitable receiver. As a result, ADS-B supports both ground-based and airborne surveillance applications. For aeronautical surveillance, ground stations are deployed to receive and process the ADS-B messages. In airborne applications, aircraft equipped with ADS-B receivers can process the messages from other aircraft to determine the location of surrounding traffic in support of applications such as the CDTI. Other, more advanced ASAs are under development and are expected to have a significant impact on the way in which air traffic is managed.

Three ADS-B data links (or signal transmission systems) have been developed and standardized:

Mode S¹ 1 090 MHz ES (1 090 ES) was developed as part of the Mode S system. The standard Mode S acquisition squitter is 56 bits long. The 1 090 MHz ES contains an additional 56-bit data block containing ADS-B information. Each ES message is 120 microseconds long (8

¹ The manual on Technical Provisions for Mode S Services and Extended Squitter (Doc 9871) contains details on Mode S ES

microseconds of preamble and 12 microseconds of data). The signals are transmitted at a frequency of 1 090 MHz, and have a data transmission rate of 1 Mbps. The ADS-B information is broadcast in separate messages, each of which contains a related set of information (e.g. airborne position and pressure altitude, surface position, velocity, aircraft ID and type, emergency information). Position and velocity are transmitted twice per second. Aircraft ID is transmitted every 5 seconds. The transmission of ES ADS-B is an integral part of many Mode S transponders, although it may also be implemented in a non-Mode S transponder device as well. There is international agreement that Mode S ES will be used for air transport aircraft worldwide to support interoperability, at least for initial implementation.

Universal access transceiver² (UAT) has been designed as a general purpose aviation data link to allow uplink of information in addition to the transmission of ADS-B data. Since each UAT transceiver is allocated a time slot, the receiver is able to perform a range check, based on the time of receipt of the message, to provide a rudimentary validation of the broadcast position. This feature also allows aircraft receiving messages to determine their range from the ground station.

VHF digital link Mode 4³ (VDL Mode 4) was developed as a generic data link supporting CNS functions. The applicability was initially restricted to surveillance applications like ADS-C and ADS-B, but the regulatory restrictions were later removed so that VDL Mode 4 is now available as a CNS data link. The system supports broadcast and point-to-point communications for airground and air-air applications.

ATS Services – Evolution of Aeronautical Surveillance

Aeronautical surveillance systems are designed to be used by ATS to improve capacity and to enhance safety. In support of applications, the ATS surveillance system should provide for a continuously updated presentation of surveillance information, including position indications.

En-route control service

En-route control services usually encompass large volumes of airspace (including oceanic areas) where aircraft are well established on their flight paths and are typically in cruise mode. Aircraft generally fly at high speeds in this phase.

A surveillance system for area control typically needs to provide surveillance over large volumes of airspace including remote areas where ground infrastructure may be limited or non-existent. The surveillance system should support controller safety net alerts such as cleared level monitoring, route adherence monitoring and restricted area monitoring. The provision of medium-term conflict detection tools is desirable. Position updates may not need to be as frequent as in other environments.

Surveillance systems suitable for area control include ADS-C, particularly in oceanic and remote areas, SSR, MLAT and ADS-B. The following table summarises the proposed evolution of air traffic surveillance solutions in the region:

² The Manual on the Universal Access Transceiver (UAT) (Doc 9861) contains details of UAT.

³ The Manual on VHF Digital Link (VDL) Mode 4 (Doc 9816) contains details of the VDL Mode 4.

EN ROUTE AIRSPACE OPERATIONS

	Short term (2008-2015)	Mid- term (2016-2020)	Long term (2020 and beyond)
	Surveillance technologies*	Surveillance technologies*	Surveillance technologies*
Type 1	SSR where implemented	SSR where implemented	Reduced number of SSRs
	ADS-B	ADS-B	ADS-B
	MLAT	MLAT	MLAT
Type 2	ADS-C		
	SSR where implemented	SSR where implemented	Reduced number of SSRs
	ADS-B	ADS-B	ADS-B
	MLAT	MLAT	MLAT
Type 3	ADS-C	ADS-C	ADS-C
	Voice Reporting	Voice Reporting	Reduced Voice Reporting
Remote	ADS-C	ADS-C	ADS-C
	Voice Reporting	Voice Reporting	Reduced Voice Reporting
Oceanic	ADS-C	ADS-C	ADS-C
	Voice Reporting	Voice Reporting	Reduced Voice Reporting

^{*} Only when and where operationally justified and cost-effective.

Note:

- Type 1: Complex traffic pattern and a high density traffic;
- Type 2: Complex traffic pattern and a medium density traffic; and
- Type 3: Low density traffic.

Approach control service

Approach control services are provided to controlled flights arriving or departing from one or more aerodromes. Vectoring may be performed at higher traffic density levels, and changes in altitude and heading are frequent. Arriving traffic may be placed in holding patterns when demand for services exceeds the aerodrome or airspace capacity.

In this environment, the role of ATM is to manage the flow of traffic to and from the aerodrome, to separate arriving traffic from departing traffic. Aircraft are typically separated by lesser minima than in the case of area control. Aircraft speeds are lower than in the en-route phase of flight.

Surveillance systems suitable for approach control include primary radar, SSR, multilateration (MLAT) and ADS-B. The following table summarises the proposed evolution of air traffic surveillance solutions in the region:

APPROACH AIRSPACE OPERATIONS

	Short term (2008-2015)	Mid- term (2016-2020)	Long term (2020 and beyond)
	Surveillance technologies*	Surveillance technologies*	Surveillance technologies*
Type 1	SSR where implemented	SSR where implemented	MLAT
	PSR	PSR	ADS-B
	MLAT	MLAT	
	ADS-B	ADS-B	
Type 2	SSR where implemented	SSR where implemented	MLAT
	PSR	PSR where justified	ADS-B
	MLAT	MLAT	
	ADS-B	ADS-B	
Type 3	Voice Reporting	Voice Reporting	Voice Reporting

^{*} Only when and where operationally justified and cost-effective.

Note:

- Type 1: Complex traffic pattern and a high density traffic;
- Type 2: Complex traffic pattern and a medium density traffic; and
- Type 3: Low density traffic.

Aerodrome control service

Aerodrome control service is, inter alia, responsible for preventing collisions between aircraft in the vicinity of the aerodrome and between aircraft and vehicles in the manoeuvring area and between aircraft landing and taking off. Visual sighting of aircraft from the control tower is the primary means of determining position. During busy periods and in low visibility conditions, a surveillance system may be used to improve the safety and efficiency of aerodrome operations.

It also needs a high update rate in order to present a current picture in a rapidly changing environment.

A surveillance system supporting an aerodrome control service needs to have a high degree of accuracy to determine the location of targets on relatively narrow runways and taxiways, with the ability to detect both aircraft and vehicles, and to distinguish between closely spaced targets. The system also needs a high update rate in order to present a current picture in a rapidly changing environment. Aircraft and vehicles need to be clearly labelled on controller displays to avoid confusion. The surveillance system should support runway incursion monitoring and other alerting tools.

Surveillance systems suitable for aerodrome control include primary radar, secondary surveillance, multilateration and ADS-B. The following table summarises the proposed evolution of air traffic surveillance solutions in the region:

TERMINAL AIRSPACE OPERATIONS

	Short term (2008-2015)	Mid- term (2016-2020)	Long term (2020 and beyond)
	Surveillance technologies*	Surveillance technologies*	Surveillance technologies*
Type 1	SSR where implemented	SSR where implemented	MLAT
	PSR	PSR	ADS-B
	MLAT	MLAT	
	ADS-B	ADS-B	
Type 2	SSR where implemented	SSR where implemented	MLAT
	PSR	PSR	ADS-B
	MLAT	MLAT	
	ADS-B	ADS-B	
Type 3	Voice Reporting	Voice Reporting	Voice Reporting

^{*} Only when and where operationally justified and cost-effective.

Note:

- Type 1: Complex traffic pattern and a high density traffic;
- Type 2: Complex traffic pattern and a medium density traffic; and
- Type 3: Low density traffic.

Data Exchange Format

Motivation on the use of ASTERIX to be included here

Data Sharing Agreement – Template

Proposed data sharing agreement to be included in this section, with the necessary motivation.

Surveillance Performance Framework

En-Route Surveillance

S	SURVEILLANCE SYSTEMS PERFORMANCE FRAMEWORK		
	Performance Benefits		
Safety	Timely availability of reliable infrastructure capabilities will improve <i>safety</i> and efficiency in aviation as well as improving airspace and aerodrome capacity. Timely availability of adequate radio spectrum will ensure the provision of viable air navigation services on a global basis and thus improve <i>safety</i> and efficiency in aviation.		
Environment	Optimal routing will reduce carbon <i>emissions</i> .		
Efficiency	Timely availability of reliable communication capabilities will improve safety and <i>efficiency</i> in aviation as well as improving airspace and aerodrome capacity. Timely availability of adequate radio spectrum will ensure the provision of viable air navigation services on a global basis and thus improve safety and <i>efficiency</i> in aviation.		
Capacity	Timely availability of reliable infrastructure capabilities will improve safety and		

	efficiency in aviation as well as i		ce and aerodrome cap	acity.	
Cost	Optimal routing will reduce <i>operating cost</i>				
Effectiveness					
ATM					
Operational		Timeframe	Responsibility	Status	
Concept	Tasks / Project / Initiative	Start-End	responsioney	Status	
Components		Start Lina			
AOM, DCB, AO, TS,					
CM, AUO, ATMSDM					
AOM, DCB, AO, TS,					
CM, AUO, ATMSDM					
AOM, DCB, AO, TS, CM, AUO, ATMSDM					
AOM, DCB, AO, TS,					
CM, AUO, ATMSDM					
AOM, DCB, AO, TS,					
CM, AUO, ATMSDM					
	Risk Ma	nagement			
Risk Factors	Lack of Funding.				
	Delay of Aircraft Equipage.				
	System inter-operability & Harm	onization			
	Lack of SARPS.				
	Insufficient Data.				
Risk Mitigation	Identification and application of different funding resources.				
Kisk Willigation			resources.		
	Proactive consultation with ATM	•			
	Proactive consultation with Regulators.				
	Access to ATM Community plan	ining forums.			
	Linkage	e to GPI's			
GPI-9: Situational Awareness AO, TS, CM, AUO					

Approach Surveillance

SURVEILLANCE SYSTEMS PERFORMANCE FRAMEWORK		
	Performance Benefits	
Safety	Timely availability of reliable infrastructure capabilities will improve <i>safety</i> and efficiency in aviation as well as improving airspace and aerodrome capacity. Timely availability of adequate radio spectrum will ensure the provision of viable air navigation services on a global basis and thus improve <i>safety</i> and efficiency in aviation.	
Environment	Optimal routing will reduce carbon <i>emissions</i> .	
Efficiency	Timely availability of reliable communication capabilities will improve safety and <i>efficiency</i> in aviation as well as improving airspace and aerodrome capacity. Timely availability of adequate radio spectrum will ensure the provision of viable air navigation services on a global basis and thus improve safety and <i>efficiency</i> in	

	aviation.			
Capacity	Timely availability of reliable infrastructure capabilities will improve safety and efficiency in aviation as well as improving airspace and aerodrome <i>capacity</i> .			
Cost	Optimal routing will reduce <i>operating cost</i>			
Effectiveness		· ·		
ATM				
Operational	Tasks / Project / Initiative	Timeframe	Responsibility	Status
Concept	Tasks / Hoject / Indadive	Start-End		
Components				
AOM, DCB, AO, TS,				
CM, AUO, ATMSDM AOM, DCB, AO, TS,				
CM, AUO, ATMSDM				
AOM, DCB, AO, TS,				
CM, AUO, ATMSDM AOM, DCB, AO, TS,				
CM, AUO, ATMSDM				
AOM, DCB, AO, TS,				
CM, AUO, ATMSDM				
	Risk Ma	nagement		
Risk Factors	Lack of Funding.			
Kisk i actors	Delay of Aircraft Equipage.			
	System inter-operability & Harm	onization		
	Lack of SARPS.	omzation.		
	Insufficient Data.			
Risk Mitigation		different funding	racourcas	
Kisk Willigation	Risk Mitigation Identification and application of different funding resources. Proactive consultation with ATM Community.			
	Proactive consultation with Regu	•		
	Access to ATM Community plan			
	Access to ATM Community plan	ining forums.		
	Linkage	to GPI's		
GPI-9: Situational	Awareness	AO.	TS, CM, AUO	

Terminal Surveillance

	SURVEILLANCE SYSTEMS PERFORMANCE FRAMEWORK		
	Performance Benefits		
Safety	Timely availability of reliable infrastructure capabilities will improve <i>safety</i> and efficiency in aviation as well as improving airspace and aerodrome capacity. Timely availability of adequate radio spectrum will ensure the provision of viable air navigation services on a global basis and thus improve <i>safety</i> and efficiency in aviation.		
Environment	Optimal routing will reduce carbon <i>emissions</i> .		
Efficiency	Timely availability of reliable communication capabilities will improve safety and		

	efficiency in aviation as well as improving airspace and aerodrome capacity. Timely availability of adequate radio spectrum will ensure the provision of viable air navigation services on a global basis and thus improve safety and efficiency in aviation.			
Capacity	Timely availability of reliable in efficiency in aviation as well as i			
Cost	Optimal routing will reduce <i>oper</i>		ee and acroaronic cap	racity.
Effectiveness				
ATM Operational Concept	Tasks / Project / Initiative	Timeframe Start-End	Responsibility	Status
Components		50010 2110		
AOM, DCB, AO, TS, CM, AUO, ATMSDM				
AOM, DCB, AO, TS,				
CM, AUO, ATMSDM AOM, DCB, AO, TS,				
CM, AUO, ATMSDM				
AOM, DCB, AO, TS,				
CM, AUO, ATMSDM AOM, DCB, AO, TS,				
CM, AUO, ATMSDM				
	Risk Ma	nagement		
Risk Factors	Lack of Funding. Delay of Aircraft Equipage. System inter-operability & Harmonisation. Lack of SARPS. Insufficient Data.			
Risk Mitigation	Identification and application of different funding resources. Proactive consultation with ATM Community. Proactive consultation with Regulators. Access to ATM Community planning forums.			
	Linkage	e to GPI's		
GPI-9: Situational	Awareness	AO	, TS, CM, AUO	

List of Acronyms and Abbreviations

3D	Three Dimensional
3G	Third Generation
3GPP	Third Generation Partnership Project
AAIM	Aircraft Autonomous Integrity Monitoring
ABAS	Aircraft –based Augmentation
ACARS	Aircraft Communications, Addressing and Reporting System
ACAS	Airborne Collision Avoidance System
ACC	Area Control Centre
ADF	Automatic Direction Finder
ADS	Automatic Dependent Surveillance
ADS – B	Automatic Dependant Surveillance – Broadcast
ADS – C	Automatic Dependant Surveillance – Contract
AERMAC	Aeronautical Message and Communication (Software Product)
AFI	Africa – Indian ocean area
AFN	ATC Facilities Notification (Fans 1/A Message)
AFS	Aeronautical Fixed Service
AFTN	Aeronautical Fixed Telecommunications Network
AGC	Automatic Gain Control
AIDC	Air Traffic Services Inter – Facility Data Communications
AIMU	Aeronautical Information Management Unit
AIP	Aeronautical Information Publication
AIREP	Air Report
AMC	Airspace Management Cells
AMCP	Aeronautical Mobile Communications Panel
AMHS	ATS message Handling System
AMS	Aeronautical Mobile Service
AMS® S	Aeronautical Mobile-Satellite (R) Service
AMSS	Aeronautical Mobile-Satellite Service
ANR's	Air Navigation Regulations
AO	Aircraft Operators
AOC	Aircraft Operating Company / Committee
AORRA	Atlantic Ocean Random Route Area
APIRG	AFI Planning and Implementation Regional Group
APN	Access Point Name
APP	Approach
APR	Automatic Position Reporting
APV	Approach with Vertical Guidance
AR	Area of Routing
ASM	Airspace Management
A-SMGCS	Advanced Surface Movement Guidance & Control System
ASP	Aeronautical Surveillance Panel
ATA	Actual Time of Arrival
ATD	Actual Time of Departure
ATFM	Air Traffic Flow Management
ATIS	Automatic Terminal Information Service
ATN	Aeronautical Telecommunications Network

ATOM	ADSAT Trials Operations Manual		
ATS	Air Traffic Services or Aircraft Tracking System		
ATS/DS	Air Traffic Services of Africant Tracking System Air Traffic Service / Direct Speech		
ATSMHS	Air Traffic Services Message Handling System		
BA	Business Analyst		
BER	Bit Error Rate / Beyond Economical Repair		
BITE	Build-in Test Equipment		
BOM	Bill of Material		
BSA	Business Systems Administrator		
CAMU	Central Airspace Management Unit		
CAPEX	Capital Expenditure		
CATS-ACCID	Civil Aviation Technical Standards / Accidents and Incidents		
&INCID	Civil riviation reclinical standards / recidents and incidents		
CATS-AIRS	Civil Aviation Technical Standards / Met Information And		
CATO-AIRO	Aeronautical Info Services		
CATS-ARM	Civil Aviation Technical Standards / Aircraft Registration Markings		
CATS-ATO	Civil Aviation Technical Standards / Aviation Training Organisations		
CATS-ATS	Civil Aviation Technical Standards / Air Traffic Services		
CATS-ATS CATS-DG	Civil Aviation Technical Standards / Dangerous Goods		
CCA	Commissioner Civil Aviation		
CDI	Course Deviation Indicator		
CDP	Course Deviation Indicator Communications Data Processor		
CDR's	Communications Data Processor Conditional Routes		
CDRL			
CDU	Contract Document Requirement List Control and Display unit		
CEU	Central Executive Unit		
CFE	Customer Furnished Equipment		
CFIT	Controlled Flight Into Terrain		
CFMU	Central Flow Management Unit		
CLD	Clearance Delivery		
CLD	Context Management		
CNS	Communications, Navigation and Surveillance		
COM	Communications, Navigation and Surveillance Communications		
CPDLC	Communications Controller Pilot Data Link Communication		
CRC	Cycle Redundancy check		
CRM	Customer Relationship Management		
CRM	Customer Relationship Management Collision Risk Modelling		
CSD	Circuit Switched Data		
CTA	Circuit Switched Data Control Area		
CTR	Control Zone		
CUG	Closed User Group		
DAIW	Danger Area Infringement Warning		
DARPs	Dynamic user preference re-routes		
D-ATIS	Digital Automatic Terminal Information System		
DCPC	Direct Controller Pilot Communications (voice/data)		
DCW	Digital Chart of The World		
DDP	Delivered Duty Paid		
DECT	Digital Enhanced Cordless Telecommunications		
DEP	Departure		
DEL	Departure		

DE	Directional Finder		
DF	Directional Finder		
D-FIS	Digital Flight Information Service		
DGNSS	Differential Global Navigation Satellite System Dynamic Host Configuration, Protocol		
DHCP	Dynamic Host Configuration Protocol		
DI	Direction Indicator		
DL	Data Link		
DLC	Departure Clearance		
DME	Distance Measuring Equipment		
DTED	Digital Terrain Elevation Data		
DTM	Dual Transfer Mode		
DTMF	Dual Tone Multi Frequency		
DVD	Digital Versatile Disk		
DVOR	Doppler VOR		
DVR	Digital Video Recorder		
EASA	European Aviation Safety Agency		
EATCHIP	European Air Traffic Control Harmonisation and Integration Program		
EATMS	European Air Traffic Management System		
ECAC	European Civil Aviation		
ECP	Engineering Change Proposal		
EGNOS	European Geostationary Navigation Overlay System		
ETA	Estimated Time of Arrival		
EUR	European Region		
EUROCAE	European Organisation for Civil Aviation Equipment		
Eurocontrol	European Organisation for the Safety of Air Navigation		
FAA	Federal Aviation Administration		
FANS	Future Air Navigation Systems		
FAT	Factory Acceptance Tests		
FDP	Flight Data Processor		
FDPS	Flight Data Processing System		
FET	Further Education & Training		
FIC	Flight Information Centre		
FIR	Flight Information Region		
FIS	Flight Information Service		
FL	Flight Level		
FMC	Flight Management Computer		
FMECA	Failure Mode Effect and Critical Analyses		
FMP	Flow Management Position		
FMS	Flight Management System		
FOB	Free on Board		
FOR	Free on Rail		
FPL	Flight Plan		
FRACAS	Failure Mode Effect and Corrective Action System		
FRT	Fixed Radius Transition		
FTA	Fault Tree Analyses		
FTE	Flight Technical Error		
FUA	Flexible Use of Airspace		
GAAP	General Aviation Accident Prevention		
GBAS	Ground Based Augmentation System		

GES	Ground Earth Station		
GIC	GNSS Integrity Channel		
GLONASS	Global Navigation Satellite System (Russian Federation)		
GNSS	Global Navigational Satellite System		
GPRS	General Packet Radio Service		
GPS	Global Positioning System		
GS	Ground Speed		
GSM	Global System for Mobile Communications		
GUI	Graphical User Interface		
HDL	HF Data Link		
HF	High Frequency		
HFDL	High Frequency Data Link		
HFP	Human Factors Practitioner		
HFS	Human Factor Specialist		
HME	Height Monitoring Equipment		
HMI	Human Machine Interface		
HMU	Height Monitoring Unit		
HTTP	Hyper Text Transfer Protocol		
IAS	Indicated Air Speed		
ICG	Implementation Coordination Group		
ICT	Information Communication Technology		
IFR	Instrument Flight Rules		
ILS	Instrument Landing System		
IMAP	Internet Message Access Protocol		
INS	Inertial Navigation System		
IORRA	Indian Ocean Random Route Area		
IP	Internet Protocol		
IRS	Inertial Reference System		
IRU	Inertial Reference Unit		
ISD	Integrated Service Digital Network		
ISS	Investigation and Standards Specialist		
IT	Information Technology		
JAA	Joint Aviation Authorities		
JIT	Just In Time		
KSIA	King Shaka International Airport		
LAAS	Local Area Augmentation System		
LAN	Local Area Network		
LCC	Life Cycle Cost		
LCD	Liquid Crystal Display		
LIS	Logistic Information System		
LNAV	Lateral Navigation		
LRU	Line Replaceable Unit		
LS	Logistic Support		
LSA	Logistic Support Analyses		
LSP	Logistic Support Plan		
LSPP	Logistic Support Programme Plan		
MACS	Minimum Acceptable Communication Service		
MARS	Minimum Acceptable Radar Service		
MASPS	Minimum Aviation System Performance Standards		

	_			
MCDU	Multi Purpose Control and Display Unit (Acars and FMC)			
MCO	Marketing communications Officer			
MCOMS	Marketing and Communications Specialist			
MDF	Main Distribution Frame/ Management Development Facilitator			
MDP	Management Development Program			
MEL	Minimum Equipment List			
MER	Manager Employee Relations			
MET	Meteorological			
METAR	Aviation routine weather report			
MLS	Microwave Landing System			
MMR	Multimode Receiver			
MMS	Maintenance Management System (Software product)			
MNPS	Minimum Navigation Performance Specifications			
MNT	Mach Number Technique			
MODE S	Mode S SSR Data Link			
MRT	Multi Radar Tracking			
MSA	Minimum Sector Altitude			
MSAW	Minimum Safe Altitude Warning System			
MSSR	Monopulse Secondary Surveillance Radar			
MTBF	Mean Time Before Failure			
MTCA	Medium Term Conflict Alert			
MTTR	Mean Time To Repair			
NAVAID	Navigation Aids			
NDB	Non Directional Beacon			
NM	Nautical Mile			
NOTAM	Notice To Airmen			
NPA	Non-precision Approach			
NQF	National Qualifications Framework			
NSE	Navigation System error			
NSTB	National Satellite Test Bed			
OEM	Original Equipment Manufacturer			
OLDI	On Line Data Interchange			
OPS	Operations			
ORTIA	OR Tambo International Airport			
PANS-OPS	Procedure for ANS-Aircraft Operations			
PBN	Performance Based Navigation			
PBU	Period Of Beneficial Use			
PBX	Private Branch eXchange			
PCM	Pulse Code Modulation			
PCUG	Private Closed User Group			
PDA	Personal Digital Assistant			
PDC	Pre Departure Clearance			
PHS&T	Packaging, Handling, Storage and Transportation			
POP	Post Office Protocol			
POTS	Plain Old Telephone System			
PPP	Point-to-Point Protocol			
PSR	Primary Surveillance Radar			
PSTN	Public Switched Telephone Network			
PTN	Private Telecommunication Network			

PVN	Private Voice Network	
PWT	Personal Wireless Telecommunications	
QNH	Pressure Setting for Altimeters (Usually In Hecta Pascals)	
R/T	Radiotelephony	
RA	Resolution Advisory (ACAS A\C Warning)	
RAFC	Regional Area Forecasting Centre	
RAIM	Receiver Autonomous Integrity Monitoring	
RAM	Reliability, Availability and Maintainability	
RAN	Regional Air Navigation	
RCMMS	Remote Control Monitoring & Maintenance System	
RCMS	Remote Control and Monitoring System	
RCP	Required Communication Performance	
RDP	Radar Data Processor	
RF	Radius to Fix Area Navigation	
RFC	Request for Change	
RFP	Request for Proposal / Radar Front Processor	
RFQ	Request for Quotation	
RFT	Request for Tender	
RNAV	Required Area Navigation	
RNP	Required Navigation Performance	
ROD	Record of Decision	
ROI	Registration of Interest	
ROT	Runway Occupation Time	
ROX	Rate of Exchange	
RPL	Repetitive Flight Plan/ Recognition of prior Learning	
RPS	Recording And Playback System	
RSP	Required Surveillance Performance	
RTCA	Requirements and Technical Concepts for Aviation	
RVR	Runway Visual Range	
RVSM	Reduced Vertical Separation Minima	
SAM	South American Region	
SARP's	Standards and Recommended Practices	
SAT	Site Acceptance Tests or South Atlantic	
SATCOM	Satellite Communications	
SBAS	Satellite – based Augmentation System	
SBAS	Space Based Augmentation System	
SDH	Synchronous Digital Hierarchy	
SE	Systems Engineer	
SID	Standard Instrument Departure	
SIGMET	Information concerning en-route phenomena which may affect the	
	safety of aircraft operations	
SIGWX	Significant Weather	
SLA	Service Level Agreement	
SME	Small and Medium Size Enterprise	
SMS-C	Short Message Service Center	
SNMP	Simple Network Management Protocol	
SRA	Special Rules Airspace / Surveillance Radar Approach	
SRE	Surveillance Radar Element	
SRU	Shop Replace able Unit / Surveillance Radar Unit	

SSR	Secondary Surveillance Radar		
SSS	System Support Suite		
STAR	Standard Terminal Arrival Route		
STCA	Short Term Conflict Alert		
SWC	Soccer World Cup		
TA	Traffic Advisory (TCAS A/C Warning, Tactical Manoeuvre Required)		
TAAMS	Total Airport And Airspace Modelling Software		
TAF	Terminal Area Forecast		
TAR	Terminal Approach Radar		
TAS	True Air Speed		
TAT	Turn Around Time		
TCAS	Traffic Collision Avoidance System		
TCP	Transmission Control Protocol		
TDM	Track Definition Message (Time Division Multiplex)		
TET	Trainee Engineering Technician		
TGO	Target generating Officer		
TL	Technologist Logistics		
TLS	Target Level of Safety		
TMA	Terminal Control Area (Terminal Maneuvering Area)		
TMS	Air Traffic Management Specialist		
TOS	Traffic Orientation Scheme		
TSA	Temporary Segregated Area		
TSE	Total System Error		
UHF	Ultra High Frequency		
URS	User Requirement Statement / Specification		
USB	Universal Serial Bus		
VCCS	Voice Communication and Control Switch		
VCR	Visual Control Room		
VDF	VHF Directional Finder		
VDL	VHF Data Link		
VFR	Visual Flight Rules		
VHF	Very High Frequency		
VNAV	Vertical Navigation		
VoIP	Voice Over Internet Protocol		
VOR	VHF Omni directional Range		
VOR	VHF Omni directional Radio Range		
VPN	Virtual Private Network		
VSAT	Very Small Aperture Terminal		
WAAS	Wide Area Augmentation System		
WAFS	World Area Forecast System		
WAN	Wide Area Network		
WANA	Wide Area Network A		
WAP	Wireless Application Protocol		
WBS	Work Breakdown Structure		
WGS-84	World Geodetic Reference System 1984		
WiFi	Wireless Fidelity		
WLAN	Wireless Local Access Network		
www	World Wide Web		

APPENDIX 3.4L

Terms of Reference, Composition and Work Programme of AFI Aeronautical Surveillance Implementation Task Force

Term of Reference

The AFI Aeronautical Surveillance terms of reference are to:

- 1. Determine the operational performance requirements for aeronautical surveillance in the AFI Region, enroute, terminal areas (TMAs) and aerodromes operations.
- 2. Identify and quantify near term and long term benefits of relevant candidate surveillance systems.
- 3. Develop a draft AFI Surveillance plan including recommended target dates of implementation, taking into account:
 - Availability of SARPs,
 - Readiness of airspace users and air navigation service providers
 - Relevant RAN and APIRG recommendations, conclusions and decisions pertaining to aeronautical surveillance.
 - Work done by ICAO Surveillance Panel with the view to avoiding any duplication

Note: The Task Force should report to the next APIRG meeting with preliminary report to the ATM/AIM/SAR and CNS sub-groups.

Composition:

- Core members: ATNS (South Africa), ASECNA, IATA, Algeria, Ghana, Kenya, Nigeria, Rwanda, Tanzania and IFALPA.
 - States with large oceanic FIRs interface with other ICAO Regions and large continental coverage to be added to the composition as core members. (Democratic Republic of Congo, Mauritius and Seychelles)

Working Groups:

Working Group for the development of the AFI En-route Surveillance strategy

- Seychelles (Team Leader)
- South Africa
- Nigeria
- Ghana
- DRC
- IATA
- Mauritius
- Angola

Working Group for the development of the AFI Terminal Area Surveillance strategy

- ASECNA (Team Leader)
- Zambia
- South Africa
- IATA
- Tanzania

Future Work Programme

No.	Activity	Target dates
1.	Review and amend the AFI Surveillance Strategy	CNS SG5
	as necessary, based on available ICAO SARPs and	2013
	relevant guidance material	
2.	Collect relevant data to support categorization of	CNS/SG/5
	AFI Terminal Areas (TMAs) and Aerodromes, in	2013
	coordination with the ATM/AIM/SAR Sub-group.	
3.	Develop Surveillance Distribution Data Format	CNS SG/5
	(ASTERIX)	2013
4.	Develop Guidelines for Surveillance Data	CNS SG/5
	Exchange Agreements based on other regions best	2013
	practices	2013
5.	Develop Surveillance Data Distribution Format	CNS SG/5
<i>J</i> .	Develop Survemance Data Distribution Format	2013
6.	Monitor the status of implementation of the AFI	CNS/SG/5
	Surveillance Plan	2013
7.	Develop amendment proposals to the AFI Air	CNS SG/5
	Navigation Plan (Doc 7474), FASID, CNS Tables	2013
	4A and 4B	2013
8.	Develop regional performance objectives and	CNS/SG/5
	metrics	2013

APIRG/18 Meeting Report Report on agenda item 3.5 Appendix 3.5A

APPENDIX-3.5A

Insert Logo Here Organisation 1

Insert Logo Here Organisation 2

Insert Logo Here Organisation 3

Service Level Agreement Template

Edition : Edition Date : Status :

DOCUMENT APPROVAL

The following table identifies all management authorities that have successively approved the present issue of this document.

In witness whereof, the undersigned have executed this Agreement as of the date previously mentioned in this Agreement.

[Insert authority names below as appropriate]

AUTHORITY	NAME AND SIGNATURE	DATE
Aeronautical Information Services		
Data Originator		
Regulator		

DOCUMENT CHANGE RECORD

The following table records the complete history of the successive editions of the present document.

EDITION	DATE	REASON FOR CHANGE	SECTIONS PAGES AFFECTED

TABLE OF CONTENTS

1.	INTRODUCTION		
1.1	Scope		
1.2	Parties to the Agreement		
1.3	Perspective – Regulative Environment		
1.4	Term		
1.5	Conventions		
	1.5.1 Time		
	1.5.2 Quality Attributes		
	1.5.3 Data Categories		
2.	SERVICES AND SERVICE LEVELS		
2.1	Service Description		
	2.1.1 Regulation		
2.2	Optional Services		
2.3	Exclusions		
2.4	Limitations		
2.5	Entities Involved		
2.6	Service Levels		
	2.6.1 Data Originator		
	2.6.2 AISP		
2.7	Service Level Indications		
3.	MANAGEMENT ELEMENTS		
3.1	Rewards and Remedies		
3.2	Escalation Procedures		
3.3	SLA Lifecycle		
3.3	3.3.1 Reporting		
	3.3.2 Reviews		
	3.3.3 Change Process		
3.4	Points of Contact		
4.	REFERENCES		
4.1			
	·		
LVDIL	1. DADTIES TO ACDEEMENT		
	1: PARTIES TO AGREEMENT22: DATA TO BE PROVIDED5		
	-		

Appendix A to WP/17 on Agenda Item 3.5

TABLE 3: DATA ATTRIBUTES - ENTITY X	6
TABLE 4: SERVICE LEVEL INDICATIONS	
TABLE 5: POINTS OF CONTACT	

Appendix 3.5G to WP-17 on Agenda Item 3.5

1. INTRODUCTION

1.1 Scope

This Service Level Agreement (SLA) documents the agreed provision of service for the supply of aeronautical information (Data) by [organisation name] (The Data Originator) to [organisation name] (The AISP) and the agreed standards to which the said information shall be published by the AISP. This SLA is overseen and managed by the [organisation name] (The Regulator).

1.2 Benefits Gained from an SLA

An SLA is a contract between parties that defines the services provided, the indicators associated with these services, acceptable and unacceptable service levels, liabilities on the part of the service provider and the customer, and actions to be taken in specific circumstances.

In the scope of this SLA only modes of operation are discussed and formalised and financial components are not considered.

The basic objectives of an SLA are as follows:

- Better communication. It facilitates two-way communication between the parties. This
 communication starts at the beginning of the process to establish an SLA and continues
 throughout the life of the arrangement. The parties involved come together in order to
 understand each other's needs, priorities and concerns, and to gain an insight into the
 problems which may be faced by each party through the failure of each party to fulfil their
 obligations.
- Guards against expectation creep. It is not uncommon for one party's expectations of another to be higher than that which may be considered reasonable. Discussing these expectations and the resource commitments necessary to meet them is one activity undertaken in the establishment of an SLA. The process facilitates the identification and discussion of expectations. As a result, it helps identify service levels that are considered acceptable by each party and which are attainable and achievable.
- Mutually agreed standard. It sets an agreed standard against which performance may be
 measured. It identifies customer expectations, defines the boundaries of the service
 provision and clarifies responsibilities. In the absence of a shared understanding about
 needs and priorities, it is easy for conflicts to arise between parties. An SLA and the
 communication process involved in establishing it help to minimise the conflicts between
 the parties and provides a means for conflict resolution should a problem arise.
- A process for gauging service effectiveness. As the SLA defines standards against which
 the service may be measured and evaluated, it provides the basis for performing an
 assessment of the effectiveness of the service.

1.3 Parties to the Agreement

The following table describes and names the legal entities and their representatives who have reviewed and approved this SLA.

Entity	Address	Re presentative
[Insert Regulator details here]		
[Insert AISP details here]		
[Insert Data Originator details here]		

Table 1: Parties to Agreement

1.4 Perspective – Regulative Environment

A number of documents specify the regulatory requirements for the provision of information by Data Originators and its subsequent processing by AIS. These include:

- ICAO Annex 4 "Aeronautical Charts";
- ICAO Annex 5 "Units of Measurement to be Used in Air and Ground Operations";
- ICAO Annex 11 "Air Traffic Services":
- ICAO Annex 14 "Aerodromes":
- ICAO Annex 15 "Aeronautical Information Services".

These documents are further supported by guidance material, including:

- ICAO Doc 8126 "AIS Manual";
- ICAO Doc 8697 "Aeronautical Chart Manual";
- ICAO Doc 9674 "WGS-84 Manual";
- Operating Procedures for AIS Dynamic Data (OPADD).

[Add any State applicable regulation here]

1.5 Term

The term of this SLA shall be as follows:

Start Date: [Insert start date here]
End Date: [Insert end date here]
Duration: [Insert duration here]

Once agreed The AISP and The Data Originator cannot withdraw from all or part of this agreement within the above dates.

[Add any other agreed constraints of / specification for the scope here.]

1.6 Conventions

Within this SLA, the following conventions are used:

1.6.1 Time

1.6.2 Presentation of Date and Time in All-numeric Form

This SLA uses Co-ordinated Universal Time (UTC) as described in Attachment D of Annex 5.

This SLA uses the procedures for writing the date and time in all-numeric form as described in Attachment E of Annex 5.

Times expressed as a number of "Office hours" include the hours from 8:00 to 16:00 Dutch local time (Monday to Friday).

Times expressed as a number of "Office hours" include business hours, Monday through Friday, excluding designated holidays.

Unless specifically mentioned otherwise, all durations specified are in working days.

1.6.3 Quality Attributes / Definitions

Accuracy: A degree of conformance between the estimated or measured

value and the true value.

AIRAC System: A system aimed at advance notification based on common effective

dates, of circumstances that necessitate significant changes in

operating practices.

NOTAM System: A system of distributing notices by means of telecommunication,

that contain information concerning the establishment, condition or change in any aeronautical facility, service, procedure or hazard, the timely knowledge of which is essential to personnel

concerned with flight operations.

Resolution: A number of units or digits to which a measured or calculated

value is expressed and used.

Integrity: A degree of assurance that an aeronautical data item and its value have not

been lost or altered since its origination or authorised

amendment.

Timeliness: A characteristic by which either data is provided or actions performed,

with sufficient time remaining so as not to impact later actions and possibly jeopardise the achievement of the required result

within due time.

1.6.4 Data Categories

The following data classifications are used within this document:

Routine: There is a very low probability when using corrupted routine data that the continued safe flight and landing of an aircraft would be severely at risk with the potential for catastrophe.

The permitted maximum error rate is 1 in 1000, providing an integrity level of 1×10^{-3} .

Essential: There is a low probability when using corrupted essential data that the continued safe flight and landing of an aircraft would be severely at risk with the potential for catastrophe.

The permitted maximum error rate is 1 in 100,000, providing an integrity level of 1 x 10^{-5} .

Critical: There is a high probability when using corrupted critical data that the continued safe flight and landing of an aircraft would be severely at risk with the potential for catastrophe.

The permitted maximum error rate is 1 in 100,000,000, providing an integrity level of 1 x 10^{-8} .

1.7 Entities Involved for Data Provision

The following entities categories involved are used within this document:

1. Civil Aviation Authority (CAA)

The national body responsible for the overall supervision of aviation-related activities.

2. [Insert Organisation Name Here]

The organisation responsible for the provision of Air Navigation Services for the State.

3. Aeronautical Information Management/Services (AIM/AIS)

The unit of the ANSP responsible for the provision of Aeronautical Information Services (AIS) for the State.

4. Data Originator

Describe the data originator body here.

5. National Supervisory Authority (NSA)

2. SERVICES AND SERVICE LEVELS

2.1 Service Description

The Data Originator will provide the AISP with the Data for which it is responsible as listed in Table 2, below.

Data Entity	<u>Description</u>
X	
Υ	
Z	

Table 2: Data to be Provided

The AISP will, in turn, publish the information within the National Publication and in accordance with ICAO and National regulations.

2.1.1 Regulation

[Detail here the regulation that applies to this SLA]

2.2 Optional Services

[Detail any further services required here]

2.3 Exclusions

[Detail any further services required here]

2.4 Limitations

[Detail any further services required here]

2.5 Entities Involved

[Detail any the entities involved here]

2.6 Service Levels

2.6.1 Data Originator

All Data shall be provided in accordance with the following criteria:

- 1. The Data shall include its effective date.
- 2. The Data shall include its period of validity.
- 3. The Data shall be provided with the requested publication.
- **4.** The Data shall be prepared in accordance with the following standards:

a. [List standards here]

Additionally, the Data Originator shall provide each of the identified Data items in Table 2, in accordance with the following specific criteria:

APIRG/18/WP17 3.5G-12 Appendix 3.5G to WP-17on Agenda Item 3.5

2.6.1.1 Data Item x – Repeat for each data item.

The Data shall be provided at least [insert timeliness requirement] days prior to the effective date.

The Data shall be provided by [insert delivery requirement] means.

The Data shall be provided in [insert required format of delivery].

The Data shall be provided with the following quality attributes:

Attribute	Accuracy	Resolution	Inte grity Level	Note
X'1	20 m	1 second	Critical	
X'2	1 ft	0.1 ft	Essential	
X'3	n/a	n/a	Routine	Textual data

Table 3: Data Attributes - Entity X

The Data shall be provided by with the following mete-data:

1. [insert meta-data requirement].

[Add more requirements for the provision of information]

2.6.2 AISP

The AISP shall process the Data upon receipt.

The AISP shall present a draft publication including the Data for approval by **[insert approver]** at least **[insert timeliness requirement]** days prior to the effective date.

The AISP shall publish the Data within the requested publication unless otherwise agreed, in writing, with the Data Originator.

[Add more requirements for the publication of information]

2.7 Service Level Indications

The following measures will be used to assess the performance of the service:

APIRG/18/WP17 3.5G-13

Appendix 3.5G to WP-17on Agenda Item 3.5

Measure	Description	
measure	Description	Target date ¹ .
		Late provision must be alerted to the AIM as soon as known. The publication of this information will then be the subject of negotiation.
Format	The Data is provided by the Data Originator to the AIM, without errors in presentation or content, in the format detailed within this SLA.	95%
Draft Publication	The AIM will present a draft publication to the Data Originator for approval within the specified timeframe.	95% by required due date ² .
		100% within one day following due date ² .
Publication	The AIM will publish the Data within the required period (e.g. in compliance with the AIRAC cycle).	95% by required due date.
Quality of Publication	The IAIP product prepared will be provided in accordance with the applicable standards.	95%
Add and amend indications as required.		

Due date is used to mean the number of days in advance of the effective date that the information is to be provided to the AIS. This period is defined in section 2.6.1.

<u>Description</u>	Targe	<u>t</u>
The Data is delivered by the Data 100% Originator to the AIM with the required quality levels.		
		by due
	100%	within
	three followin	days or due
	The Data is delivered by the Data 100% Originator to the AIM with the required quality levels. The Data is delivered by the Data Originator to the AIM within the specified	The Data is delivered by the Data 100% Originator to the AIM with the required quality levels. The Data is delivered by the Data Originator to the AIM within the specified timeframe. 95% required date ¹ . 100%

Table 4: Service Level Indications

² Due date is used to mean the number of days in advance of the effective date that the draft publication is to be provided to the Data Originator.

3. MANAGEMENT ELEMENTS

3.1 Rewards and Remedies

[Detail rewards and remedies here]

3.2 Escalation Procedures

[Detail any escalation procedures here]

3.3 SLA Lifecycle

3.3.1 Reporting

[Detail any reporting here]

3.3.2 Reviews

[Detail any reviews here]

3.3.3 Change Process

[Detail the change process here]

3.4 Points of Contact

The following points of contact for execution of the SLA are:

Organisation	Primary Contact	Secondary Contact
[Insert Regulator details here]	[Insert Primary Contact details here, including name, role/job title, address, telephone, fax and email]	details here, including name, role/job title,
[Insert AISP details here]	details here, including	[Insert Secondary Contact details here, including name, role/job title, address, telephone, fax and email]
[Insert Data Originator details here]	details here, including	[Insert Secondary Contact details here, including name, role/job title, address, telephone, fax and email]

Table 5: Points of Contact

3.5G-15 Appendix 3.5G to WP-17 on Agenda Item 3.5

4. FUTURE INTENTIONS

4.1 General

Although outside the scope of this SLA, AIM and the [Data Originator] have a number of intentions for improvement which may have a consequential impact on this SLA.

The following sections outline these and should be considered during the review of the SLA, once it is in operation.

4.2 Describe future intentions here

5. REFERENCES

5.1 Refer to docs and add a short description.

End of Document

a) Proposal for Amendment to the AFI Basic ANP (Doc 7474 Vol. II) for the introduction of a new Section related to e-TOD

World Geodetic System – 1984 (WGS-84)

67. In order to ensure that quality (accuracy, resolution and integrity) and traceability requirements for the WGS-84 related geographical coordinate data are met, States must take measures to develop and introduce a quality system programme. This programme containing procedures, processes and resources should be in conformity with the International Organization for Standardization (ISO) 9000 series of quality assurance standards.

(Insert the following new Text)

Electronic Terrain and Obstacle Data (eTOD) Requirements

(FASID Table AIS 9)

- 68. Recognizing that significant safety benefits for international civil aviation will be provided by in-flight and ground-based applications that rely on quality electronic Terrain and Obstacle Data (eTOD), States should make every effort to implement the eTOD provisions in accordance with Chapter 10 of Annex 15 and Doc 9881.
- 69. FASID Table AIS-X sets out the requirements for the provision of Electronic Terrain and Obstacle Data (e-TOD) to be provided by States.
- 70. The implementation of e-TOD should involve different Administrations within and outside the Civil Aviation Authority i.e.: AIS, Aerodromes, Military, National Geographic and Topographic Administrations/Agencies, procedure designers, etc.
- 71. States, while maintaining the responsibility for data quality and availability, should consider to which extent the provision of electronic terrain and obstacle data could be delegated to national geodetic Institutes/Agencies, based on Service Level Agreement reflecting such delegation.
- 72. States should consider carefully the required level of details of collected terrain and obstacle data with particular emphasis on obstacle data and associated cost.
- 73. States should take into consideration the requirements for update/maintenance of data, especially related to obstacles.
- 74. States should work co-operatively with regard to the cross-border issue, for the sake of harmonization and more efficient implementation of e-TOD.

(Renumber the following paragraphs)

FASID TABLE AIS-X — e-TOD REQUIREMENTS

EXPLANATION OF THE TABLE

1 with the de	Name of the State, territory or aerodrome for which electronic Terrain and Obstacle Data (e-TOD) are required signation of the aerodrome use:
	RS — international scheduled air transport, regular use RNS — international non-scheduled air transport, regular use RG — international general aviation, regular use AS — international scheduled air transport, alternate use
2	Runway designation numbers
3	Type of each of the runways to be provided. The types of runways, as defined in Annex 14, Volume 1, Chapter I, are:
	NINST — non-instrument runway; NPA — non-precision approach runway PA1 — precision approach runway, Category I; PA2 — precision approach runway, Category II; PA3 — precision approach runway, Category III.
4	Requirement for the provision of Terrain data for Area 1, shown by an "X" against the State or territory to be covered.
5	Requirement for the provision of Terrain data for Area 2 (TMA), shown by an "X" against the aerodrome to be covered.
6	Requirement for the provision of Terrain data for Area 2 (45 Km radius from the ARP), shown by an "X" against the aerodrome to be covered.
7	Requirement for the provision of Terrain data for Area 3, shown by an "X" against the aerodrome to be covered.
8	Requirement for the provision of Terrain data for Area 4, shown by an "X" against the runway threshold to be covered.
9	Requirement for the provision of Obstacle data for Area 1, shown by an "X" against the State or territory to be covered.
10	Requirement for the provision of Obstacle data for Area 2 (TMA), shown by an "X" against the aerodrome to be covered.
11	Requirement for the provision of Obstacle data for Area 2 (45 Km radius from the ARP), shown by an "X" against the aerodrome to be covered.
12	Requirement for the provision of Obstacle data for Area 3, shown by an "X" against the aerodrome to be covered.
13	Remarks (timetable for implementation)
	Note: For Columns 4 to 12 use the following symbols:
	X- Required but not implemented XI- Required and implemented

STATE, TERRITORY OR AEROD WHICH ¢TOD IS REQUIR	ROME FO	DR	TE	RRAIN	DATA	REQUII	RED	OBSTACLE DATA REQUIRED				REMARKS	
CITY/AERODROME	RWY	RWY TYPE	Area	Are	ea 2	Area	Area	Area	Arc	ea 2	Area 3		
	No		1	TMA	45 Km	3	3 4	1	TMA	45Km	Alta 3		
1	2	3	4	5	6	7	8	9	10	11	12	13	
	•			ALG	ERIA					ı		l	
DAUA ADRAR/Touat RS	04 22	NPA											
DAAG ALGER/Houari Boumediene RS	05 23 09 27	NPA PA2 PA1 NPA											
DABB ANNABA/El Mellah RS	01 19 05 23	NPA PA1 NPA NINST											
DABC CONSTANTINE/Mohamed Boudiaf RS	14 32 16 34	NPA PA1 NPA PA1											
DAUG GHARDAIA/Noumérate RS	12 30	NPA PA1 NINST											
DAUH HASSI-MESSAOUD/Oued Irara RS	18 36 1 01 19	PA1 NPA											
DAUI IN-SALAH/ AS	05 23	NPA NPA											
DAOO ORAN/Es Sénia RS	07 25	NPA PA2											
DAAT TAMANRASSET/Aguennar AS	02 20 08 26	NPA PA1 NPA											
DABS TEBESSA/Tébessa RS	11 29 12 30	NPA NPA NPA NINST											

STATE, TERRITORY OR AERODI WHICH eTOD IS REQUIR	STATE, TERRITORY OR AERODROME FOR WHICH eTOD IS REQUIRED			RRAIN	DATA	REQUIE	RED		OBST R		REMARKS	
CITY/AERODROME	RWY	RWY	Area	Ar	ea 2	Area	Area	Area	Arc	ea 2		
	No	ТҮРЕ	1	TMA	45 Km	3	4	1	TMA	45Km	Area 3	
DAON TLEMCEN/Zénata RS	09 27	NPA NPA			•							
DAUZ ZARZAITINE/In Amenas RS	05 23 15 33	NPA NPA										
				ANC	GOLA							
FNHU HUAMBO/Albano Machado RS	11 29	NPA NPA										
FNLU LUANDA/4 de Fevereiro RS	05 23 07 25	NPA PA1										
				BE	NIN							
DBBB COTONOU/Cadjehoun RS	06 24	NPA PA1										
				BOTS	WANA					·		
FBFT FRANCISTOWN/ Francistown RS	11 29	NINST NINST										
FBSK GABORONE/Sir Seretse Khama Intl RS	08 26	PA1 NPA										
FBKE KASANE/Kasane RS	08 26	NPA NINST										
FBMN MAUN/Maun RS	08 26	NINST NINST										
FBSP SELEBI-PHIKWE/Selebi- Phikwe RS	12 30	NINST PA1 NINST										

STATE, TERRITORY OR AERODROME FOR WHICH eTOD IS REQUIRED			RRAIN	DATA 1	REQUIF	RED		OBST R	DATA D	REMARKS	
RWY	RWY	Area	Ar	rea 2	Area	Area	Area	Arc	ea 2	Aron 3	
No	ТҮРЕ	1	TMA	45 Km	3	4	1	TMA	45Km	Area 5	
06 24	PA1 NPA										
04L 22R	PA1 NPA										
			BUR	UNDI							
18 36	PA1 NPA										
			CAMI	EROON							
12 30	NPA PA2										
09 27	PA1 NPA										
13 31	NPA NINST										
03 21	NPA NINST										
01 19	NINST PA2										
•			CAPE	VERDE	3						
04 22	NPA NINST										
01 19 07 25	PA1 NPA										
	RED RWY No 06 24 04L 22R 18 36 12 30 09 27 13 31 03 21 01 19 04 22 01 19 07	RWY No RWY TYPE 06	RED RWY RWY Area 1 06 PA1 24 NPA 04L 22R 18 PA1 NPA 12 NPA 36 NPA 12 NPA AREA NPA 13 NPA AREA NINST 03 NPA NINST 01 NINST 19 PA1 01 NPA 01 NPA	RWY No	RWY No	RWY No	RWY No	RWY No	RWY No	RWY No	REQUIRED REQUIRED REQUIRED

STATE, TERRITORY OR AEROD WHICH eTOD IS REQUIR	ROME FO ED	OR .	TE	RRAIN 1	DATA I	REQUIF	RED			TACLE I EQUIRE		REMARKS
CITY/AERODROME	RWY	RWY TYPE	Area	Are	a 2	Area	Area	Area	Ar	ea 2	Area 3	
	No		1	TMA	45 Km	3	4	1	TMA	45Km		
FEFF BANGUI/M'Poko RS	17 35	NPA PA1										
FEFT BERBERATI/Berberati RS	17 35	NPA NINST										
				CH	AD							
FTTJ N'DJAMENA/N'Djamena RS	05 23	PA1 NPA										
	1	I	•	COMO	OROS							
FMCV ANJOUAN/Ouani RS	10 28	NPA NPA										
FMCZ DZAOUDZI/Pamanzi, Mayotte I. RS	16 34	NINST NPA										
FMCH MORONI/Prince Said IbrahimHahaia RS	02 20	PA1 NPA										
				CON	IGO							
FCBB BRAZZAVILLE/Maya-Maya RS	06 24	PA1 NPA										
FCPP POINTE NOIRE/Agostino Neto RS	17 35	NPA NPA										
			C	OTE D	IVOIR	E						
DIAP ABIDJAN/Felix Houphouet Boigny Intl RS	03 21	NPA PA2										
DIBK BOUAKE/Bouake RS	03 21	NPA PA1										

DEMOCRATIC REPUBLIC OF THE CONGO

S	STATE, TERRITORY OR AEROD WHICH & TOD IS REQUIR	ROME FO)R	TERRAIN DATA REQUIRED						OBST R	DATA ED	REMARKS	
CITY/AF	ERODROME	RWY	RWY	Area	Area 2		Area	Area	Area	Area 2			
		No	ТҮРЕ	1	TMA	45 Km	3	4	1	TMA	45Km	Area 3	
FZNA RS	GOMA/Goma	18 36	NINST NPA										
FZAA RS	KINSHASA/N'Djili	06 24	NPA PA1										
FZIC AS	KISANGANI/Bangoka	13 31	NPA NPA										
FZQA AS	LUBUMBASHI/Luano	07 25	PA1 NPA										
FZWA AS	MBUJI MAYI/Mbuji Mahi	17 35	NPA NINT										
		,	I		DJIB	OUTI	ı	l					
HDAM RS	DJIBOUTI/Ambouli	09 27	NPA PA1										
			1	•	EG	YPT			•				
HEBL RS	ABU-SIMBEL/Abu-Simbel	15L 33R 15L 33R	NPA NPA NPA NPA										
HEAX RS	ALEXANDRIA/Alexandria	04 22 18 36	NPA NPA NPA NPA										
HESN RS	ASWAN/Aswan	17 35	NPA PA1										
HECA RS	CAIRO/Cairo Intl	05L 23R 05R 23L 16 34	PA2 PA2 PA2 PA2 PA2 NPA NPA										
HEGN RS	HURGHADA/Hurghada	16 34	NPA PA1										
HELX RS	LUXOR/Luxor	02 20	NPA PA1										

STATE, TERRITORY OR AERODR WHICH eTOD IS REQUIRE	OR	TE	RRAIN	DATA	REQUIE	RED			OBSTACLE DATA REQUIRED					
CITY/AERODROME	RWY	RWY	Area	Aı	rea 2	Area	Area	Area	Arc	ea 2	Area 3			
	No	ТҮРЕ	1	TMA	45 Km	3	4	1	TMA	45Km	Alea 3			
HEMM MERSA-MATRUH/Mersa- Matruh RS	15 33	NPA NPA												
HESH SHARM EL SHEIKH/Sharm El Sheikh RS	04L 22R 04R 22L	PA1 NINST												
HESC ST. CATHERINE/St. Catherine RS	17 35	NPA NINST												
HETB TABA/Taba RS	04 22 14 32	NINST NPA												
			EQU	ATOR	IAL GU	INEA								
FGSL MALABO/Malabo RS	05 23	PA1 NPA												
				ERI	TREA	•		•	•	1				
HHAS ASMARA/Asmara Intl RS	07 25 12 30	PA1 NPA												
HHSB ASSAB/Assab RS	12 30	NPA NINST												
				ЕТН	IOPIA									
HAAB ADDIS ABABA/Bole Intl RS	07 25	NPA PA1												
HADR DIRE DAWA/Dire Dawa Intl RS	15 33	NINST NPA												
		FF	RANCE	(ILE I	DE LA R	REUNIO	N)							
FMME SAINT-DENIS/Gilot La Reunion RS	12 30 14 32	NINST NPA PA1 NINST												

S	STATE, TERRITORY OR AEROD WHICH eTOD IS REQUIR	ROME FO)R	TE	RRAIN	DATA	REQUIE	RED			TACLE I EQUIRE		REMARKS		
CITY/AF	ERODROME	RWY	RWY	Area	Ar	ea 2	Area	Area	Area	Arc	ea 2	Area 3			
		No	TYPE	1	TMA	45 Km	3	4	1	TMA	45Km	111000			
FOON RS	FRANCEVILLE/M'Vengue	15 33	PA1 NPA												
FOOL RS	LIBREVILLE/Leon M'Ba	16 34	PA1 NPA												
FOOG RS	PORT GENTIL/Port Gentil	03 21	NPA PA1												
		GAMBIA NJUL/Banjul Intl 14 NPA													
GBYD RS	BANJUL/Banjul Intl	14 32	NPA PA1												
		•			GH	ANA									
DGAA RS	ACCRA/Kotoka Intl	03 21	NPA PA1												
DGSI RS	KUMASI/Kumasi	02 20	NPA NPA												
DGLE RS	TAMALE/Tamale	05 23	NPA NPA												
					GUI	NEA									
GUCY RS	CONAKRY/Gbessia	06 24	PA1 NPA												
GUXN RS	KANKAN/Diankana	10 28	NPA NINST												
GULB RS	LABE/Tata	06 24	NINST NINST												
GUNZ RS	N'ZEREKORE/Konia	18 36	NPA NINST												
				Gl	UINEA	-BISS	AU	ı	ı				1		
GGOV RS	BISSAU/Osvaldo Vieira Intl	03 21	NPA PA1												

S	STATE, TERRITORY OR AERODR WHICH eTOD IS REQUIRI	ROME FO)R	TE	RRAIN	DATA :	REQUIE	RED		OBST R	FACLE I EQUIRE	DATA ED	REMARKS
CITY/AI	ERODROME	RWY	RWY	Area	Are	ea 2	Area	Area	Area	Ar	ea 2		
		No	ТҮРЕ	1	TMA	45 Km	3	4	1	TMA	45Km	Area 3	
					KE	NYA							
HKEL RS	ELDORET/Eldoret Intl	08 26	PA2 NPA										
HKMO RS	MOMBASA/Moi Intl	03 21 15 33	NPA PA1										
HKJK RS	NAIROBI/Jomo Kenyatta Intl	06 24	PA2 NPA										
					LESC	ОТНО		l	l				
FXMM RS	MASERU/Moshoeshoe I. Intl	04 22	NINST PA1										
		1		•	LIBI	ERIA		•	•				
GLRB RS	MONROVIA/Roberts Intl	04 22	PA2 NPA										
			I	LIBYAN	ARAE	3 JAMA	AHIRIY	A					
HLLB RS	BENGHAZI/Benina	15L 33R 15R 33L	PA1 NPA NPA PA1										
HLLS RS	SEBHA/Sebha	13 31	PA1 NPA										
HLLT RS	TRIPOLI/Tripoli Intl	06 24 09 27 18 36	PA1 PA2										
				N	IADAC	GASCA	R						
FMMI RS	ANTANANARIVO/Ivato	11 29	PA1 NPA										
FMNA RS	ANTSIRANANA/Arrachart	13 31	NPA NINST										

STATE, TERRITORY OR AERODI WHICH eTOD IS REQUIR	ROME FO)R	TE	RRAIN	DATA	REQUIE	RED			TACLE I EQUIRE		REMARKS
CITY/AERODROME	RWY	RWY	Area	Ar	ea 2	Area	Area	Area	Arc	ea 2	Area 3	
	No	ТҮРЕ	1	TMA	45 Km	3	4	1	TMA	45Km	nica s	
FMNM MAHAJANGA/Amborovy RS	14 32	NPA NINST			1							
FMNN NOSY-BE/Fascene RS	05 23	NPA PA1										
FMMS SAINTE-MARIE/Sainte-Marie RS	01 19	NPA NPA										
FMMT TOAMASINA/Toamasina RS	01 19	NPA PA1										
FMSD TOLAGNARO/Tolagnaro RS	07 25	NPA NPA										
	1	I		MAI	LAWI							
FWCL BLANTYRE/Chileka RS	10 28	PA1NP A NPA										
FWLI LILONGWE/Lilongwe Intl RS	14 32	PA1 NPA										
			•	M	ALI		•			•		
GABS BAMAKO/Senou RS	06 24	PA1 NPA										
GAGO GAO/Gao RS	07 25	NPA NINST										
GAKY KAYES/Kayes RS	08 26	NPA NINST										
GAKL KIDAL/Kidal RS	10 28	NPA NINST										
GAMB MOPTI-BARBE/Mopti-Barbe RS	05 23	NPA NINST										
GANR NIORO/Nioro RS	08 26	NPA NINST										
GATB TOMBOUCTOU/ Tombouctou RS	07 25	PA1 NPA										

STATE, TERRITORY OR AERODI WHICH eTOD IS REQUIR	ROME FO)R	TE	RRAIN	DATA 1	REQUIE	RED			TACLE I EQUIRE		REMARKS
CITY/AERODROME	RWY	RWY	Area	Arc	ea 2	Area	Area	Area	Arc	ea 2		
	No	ТҮРЕ	1	TMA	45 Km	3	4	1	TMA	45Km	Area 3	
	•		1	MAUR:	ITANIA	Λ		1				
GQPA ATAR/Atar RS	04 22	NPA NINST										
GQNI NEMA/Nema RS	10 28	NINST NPA										
GQPP NOUADHIBOU/Nouadhibou RS	03 21	PA1 NPA										
GQNN NOUAKCHOTT/Nouakchott RS	05 23	PA1 NPA										
GQPZ ZOUERATE/Zouerate RS	28 10	NPA NPA										
	1			MAUF	RITIUS							
FIMP MAURITIUS/Sir Seewoosagur Ramgoolam Intl RS	14 32	PA1 NPA										
	•			MOR	OCCO							
GMAD AGADIR/Al Massira RS	10 28	NPA PA1										
GMTA AL HOCEIMA/Cherif Al Idrissi RS	18 36	PA1 NINST										
GMMN CASABLANCA/Mohammed V RS	17 35	NPA PA2										
GMFK ERRACHIDIA/Moulay Ali Cherif AS	13 31	NPA PA1										
GMFF FES/Saïss RS	10 28	NPA PA1										
GMMX MARRAKECH/Ménara RS	10 28	PA1 NPA										
GMMZ OUARZAZATE/Ouarzazate RS	12 30	NPA PA1										

STATE, TERRITORY OR AEROD WHICH eTOD IS REQUI	ROME FORED)R	TE	RRAIN	N DATA	REQUII	RED		OBST R	TACLE D EQUIRE	OATA D	REMARKS
CITY/AERODROME	RWY	RWY	Area	A	rea 2	Area	Area	Area	Arc	ea 2	Area 3	
	No	ТҮРЕ	1	TMA	45 Km	3	4	1	TMA	45Km	Area 5	
GMFO OUJDA/Angads RS	06 24	PA1 NINST										
GMME RABAT/Salé RS	04 22	PA1 NPA										
GMTT TANGER/Ibnou-Batouta RS	10 28	NPA PA1										
GMAT TAN-TAN/Plage Blanche RS	14 22	NPA NINST										
GMTN TETOUAN/Saniat-Rimel RS	06 24	NPA NINST										
	1		N	MOZA	MBIQU	Е						1
FQBR BEIRA/Beira RS	12 30 06 24	PA1 NPA										
FQMA MAPUTO/Maputo Intl RS	05 23	NPA PA1										
			1	NAI	MIBIA	<u>I</u>	l	ı				1
FYKT KEETMANSHOOP/Keetmans hop RS	04 22 18 36	NPA NPA										
FYWB WALVIS BAY/Walvis Bay RS	09 27 12 30	NPA NPA										
FYWH WINDHOEK/Hosea KutakoWindhoek RS	08 26 16 34	PA1 NPA										
				NI	GER							
DRZA AGADES/Sud RS	07 25	NPA NINST										
DRRN NIAMEY/Diori Hamani Intl RS	09R 27L 09L 27R	PA1 NPA										

STATE, TERRITORY OR AERODE WHICH eTOD IS REQUIRE	ROME FO	OR	TE	RRAIN	N DATA	REQUI	RED			TACLE I EQUIRE		REMARKS
CITY/AERODROME	RWY	RWY	Area	A	rea 2	Area	Area	Area	Arc	ea 2	Area 3	
	No	ТҮРЕ	1	TMA	45 Km	3	4	1	TMA	45Km	Alta 3	
DRZR ZINDER/Zinder AS	06 24	NPA NINST										
				NIC	ERIA							
DNAA ABUJA/Nnamdi Azikiwe RS	04 22	NPA PA1										
DNCA CALABAR/Calabar RS	03 21	NPA PA1										
DNIL ILORIN/Ilorin AS	05 23	PA1 NPA										
DNKA KADUNA/Kaduna RS	05 23	PA1 NPA										
DNKN KANO/Mallam Aminu Kano Intl RS	06 24 05 23	PA2 PA2										
DNMM LAGOS/Murtala Muhammed RS	01L 19R 01R 19L	PA2 PA2 NPA PA2										
DNMA MAIDUGURI/Maiduguri RS	05 23	PA2 NPA										
DNPO PORT HARCOURT/Port Harcourt Intl RS	03 21	NPA PA1										
DNSO SOKOTO/Abubakar Saddiq III Intl RS	08 26	PA1 NPA										
	1			RW	ANDA	•				•		
HRYR KIGALI/Gregoire Kayibanda RS	10 28	NPA PA1										
			SAO TO	OME A	AND PF	RINCIPE	_ 					
FPST SAO TOME/Sao Tomé RS	11 29	PA1 NPA										
				SEN	EGAL							

PROME FO)R	TE	RRAIN	DATA :	REQUIE	RED					REMARKS
RWY	RWY	Area	Ar	ea 2	Area	Area	Area	Arc	ea 2	A 2	
No	ТҮРЕ	1	TMA	45 Km	3	4	1	TMA	45Km	Area 3	
15 33	NINST NPA			•							
18 36 03 21	PA2 NPA										
18 36	NPA NINST										
06 24	NPA NPA										
10 28	NINST NPA										
		:	SEYCI	HELLES	5						
13 31	NPA PA1										
1	1	S	IERR <i>A</i>	LEON	Έ				1		
12 30	NPA PA1										
			SOM	ALIA							
05 23	NINST NINST										
13 31	NINST NINST										
06 24	NPA NPA										
05 23	NPA PA1										
05 23	NPA PA1										
	RED RWY No 15 33 18 36 03 21 18 36 06 24 10 28 13 31 05 23 13 31 06 24 05 23 05	RWY No RWY TYPE 15 NINST 33 NPA 18 36 PA2 NPA 21 18 NPA 36 NINST 06 NPA NPA 24 NPA 10 NINST NPA 21 NPA 21 NPA 11 NPA 21 NPA 21 NPA 22 NPA 10 NINST 28 NPA 11 NINST 28 NPA 11 NINST 28 NPA 11 NINST 21 NINST 22 NPA 23 NINST 24 NPA 24 NPA 15 NPA 26 NPA 27 NPA 28 NPA 18 NPA 28 NPA 19 NPA 29 NPA 20 NPA 21 NPA 21 NPA 21 NPA 22 NPA 23 NINST	RED RWY RWY Area 1 15 NINST 33 NPA 18 36 PA2 03 NPA 21 18 NPA 36 NINST 06 NPA NPA 10 NINST NPA 11 NPA NPA 11 NPA 12 NPA 13 NPA PA1 S 13 NINST NINST 13 NINST 13 NINST 14 NINST 15 NINST 16 NPA PA1 17 NINST 18 NPA PA1 18 NPA NPA 19 NPA NPA 10 NINST 21 NPA NPA 22 NPA 30 PA1 13 NINST 13 NINST 14 NINST 15 NINST 16 NPA NPA 17 NPA 18 NPA 18 NPA 19 NPA 10 NPA 10 NPA 11 NINST 11 NINST 12 NPA 13 NINST 13 NINST 13 NINST 14 NPA 15 NPA 16 NPA 17 NPA 18 NPA 18 NPA 19 NPA 10 NPA 10 NPA 11 NINST 11 NINST 12 NPA 13 NINST 13 NINST 13 NINST 14 NPA 15 NPA 16 NPA 17 NPA 18 NPA 18 NPA 18 NPA 19 NPA 10 NPA 10 NPA 10 NPA 10 NPA 11 NPA 11 NPA 12 NPA 13 NINST 13 NINST 14 NPA 15 NPA 16 NPA 17 NPA 18 NPA 19 NPA 10 NINST 10 NINST 11 NINST 11 NINST 11 NINST 11 NINST 12 NPA 13 NINST 14 NPA 15 NPA 16 NPA 17 NPA 17 NPA 18	RWY RWY Area TMA	RWY No	RWY No	RWY No	RWY No	RED	REQUIRE REQUIRE REQUIRE REQUIRE	RED

STATE, TERRITORY OR AERODI WHICH eTOD IS REQUIR	ROME FO)R	ТЕ	RRAIN	DATA	REQUIF	RED			TACLE E EQUIRE		REMARKS
CITY/AERODROME	RWY	RWY	Area	Aı	ea 2	Area	Area	Area	Arc	ea 2	Area 3	
	No	TYPE	1	TMA	45 Km	3	4	1	TMA	45Km	inca 5	
FAAB ALEXANDER BAY/Alexander Bay RS	01 19 07 25 11 29	NPA NINST										
FABL BLOEMFONTEIN/Bloemfont ein AS	02 20 12 30	PA1 NPA NINST NINST										
FACT CAPE TOWN/Cape Town RS	01 19 16 34	PA1 NPA										
FADN DURBAN/Durban RS	05 23	NPA PA1										
FAJS JOHANNESBURG/Johannesb urg RS	03L 21R 03R 21L 15 33	PA2 MINST PA2 PA2 NINST NINST										
FAGM JOHANNESBURG/Rand RS	18 36	NPA NPA										
FALA LANSERIA/Lanseria RS	06L 24R 06R 24L 17 35	NPA NINST										
FAUP UPINGTON/Upington RS	01 19 08 26	NPA NPA										
		•	•	SF	AIN	•	•	•				
GCLP GRAN CANARIA/Gran Canaria, Canary I. RS	03L 21R 03R 21L	PA1 NPA NINST NINST										
GCHI HIERRO/Hierro, Canary I. RS	16 34	NPA NINST										

STATE, TERRITORY OR AERODE WHICH eTOD IS REQUIRE	ROME FO	OR	ТЕ	RRAIN	N DATA	REQUII	RED			TACLE I EQUIRE		REMARKS
CITY/AERODROME	RWY	RWY	Area	A	rea 2	Area	Area	Area	Arc	ea 2		
	No	ТҮРЕ	1	TMA	45 Km	3	4	1	TMA	45Km	Area 3	
GCLA LA PALMA/La Palma, Canary I. RS	01 19	NPA NINST										
CGRR LANZAROTE/Lanzarote, Canary I. RS	04 22	NPA NPA										
GEML MELILLA/Melilla RS	15 33	NPA NINST										
GCFV FUERTEVENTURA/ Fuerteventura, Canary I. RS	01 19	PA1 NPA										
GCXO TENERIFE NORTE/Los Rodeos, Canary I. RS	12 30	NPA NPA										
GCTS TENERIFE SUR/Reina Sofia, Canary I. RS	08 26	PA1 NPA										
				SU	DAN							
HSSJ JUBA/Juba RS	13 31	PA1 NINST										
HSKA KASSALA/Kassala AS	02 20	NINST NINST										
HSSS KHARTOUM/Khartoum RS	18 36	PA1 NPA										
HSPN PORT SUDAN/Port Sudan Intl RS	18 36	NPA PA1										
				SWAZ	ZILAND)						
FDMS MANZINI/Matsapha RS	07 25	NPA NINST										
				TO	OGO							
DXXX LOME/Tokoin RS	05 23	NPA PA1										
DXNG NIAMTOUGOU/Niamtougou RS	03 21	PA1 NPA										

S	TATE, TERRITORY OR AERODR WHICH ¢TOD IS REQUIRI	ROME FO)R	TE	RRAIN	DATA	REQUIF	RED		OBST R	TACLE I EQUIRE	DATA D	REMARKS
CITY/AF	ERODROME	RWY	RWY	Area	Aı	rea 2	Area	Area	Area	Arc	ea 2		
		No	ТҮРЕ	1	TMA	45 Km	3	4	1	TMA	45Km	Area 3	
					TUI	NISIA							
DTTJ RS	DJERBA/Zarzis	09 27	PA1 NPA										
DTMB RS	MONASTIR/Habib Bourguiba	08 26	PA1 NPA										
DTTX RS	SFAX/Thyna	15 33	NPA NPA										
DTKA RS	TABARKA/7 NOVEMBRE	09 27	NPA PA1										
DTTZ RS	TOZEUR/Nefta	09 27	PA1 NPA										
DTTF RS	GAFSA/Ksar	05 23	PA1 NPA										
DTTA RS	TUNIS/Carthage	01 19 11 29	NPA PA1 NPAIN ST PA1NP A										
		1		l	UGA	ANDA		I					
HUEN RS	ENTEBBE/Entebbe Intl	17 35	PA1 NPA										
			UNI	TED RI	EPUBI	LIC OF	TANZA	NIA	•				•
HTDA Salaam RS	DAR-ES-SALAAM/Dar-Es-	05 23	PA1 NPA										
HTKJ Intl RS	KILIMANJARO/Kilimanjaro	09 27	PA1 NPA										
HTZA RS	ZANZIBAR/Zanzibar	18 36	NINST NPA										

STATE, TERRITORY OR AERODI WHICH ¢TOD IS REQUIR	ROME FO)R	TE	RRAIN	DATA 1	REQUIF	RED		OBST	ΓACLE I EQUIRE	DATA ED	REMARKS
CITY/AERODROME	RWY	RWY	Area	Ar	rea 2	Area	Area	Area	Ar	ea 2	Area 3	
	No	ТҮРЕ	1	TMA	45 Km	3	4	1	TMA	45Km		
	EL AAIUN/El Aaiun 04 NI											
GSAI EL AAIUN/El Aaiun RS	04 22	NPA PA1										
GSMA SMARA/Smara RS	17 35	NINST NINST										
GSVO VILLA CISNEROS/Villa Cisneros RS	04 22	NINST NPA										
				ZAN	MBIA							
FLLI LIVINGSTONE/Livingstone Intl RS	10 28 15 33	NPA PA1 NPA										
FLLS LUSAKA/Lusaka Intl RS	10 28	PA1 NPA										
FLMF MFUWE/Mfuwe RS	08 26	NPA NPA										
FLND NDOLA/Ndola RS	10L 28R 10R 28L	NPA PA1 NPA										
				ZIMB	SABWE							
FVBU BULAWAYO/Bulawayo RS	13 31	NPA NPA										
FVHA HARARE/Harare RS	06 24	PA1 PA1										
FVFA VICTORIA FALLS/Victoria Falls RS	12 30	PA1 NINST										

AFI Region E-TOD IMPLEMENTATION PLAN Updated Timelines

Timelines:

GLOBAL

REGIONAL

NATIONAL

	AFI RI	EGIO	N -	E-7	ΓΟΙ) In	plei	nen	tatio	on T	ime	line	S					
		2000	01	02	03	04	05	06	07	08	09	10	11	12	13	14	15	16
Global	Provision of Terrain Data for Area 1																	
States	Angola																	
	Benin																	
	Botswana																	
	Burkina Faso																	
	Burundi																	
	Cape Verde																	
	Central African Republic																	
	Chad																	
	Comoros																	
	Congo																	
	Cote d'Ivoire																	
	Democratic Republic of Congo																	
	Djibouti																	
	Equatorial Guinea																	
	Eritrea																	
	Ethiopia																	
	Gabon																	
	Gambia																	
	Ghana																	
	Guinea																	
	Guinea Bissau																	
	Kenya																	
	Lesotho																	
	Liberia																	
	Madagascar																	
	Malawi																	
	Mali																	
	Mauritanie																	
	Mauritius																	
	Mozambique																	
	Namibia																	
	Niger																	
	Nigeria																	
	Rwanda																	
	Sao Tome and Principe																	
	Senegal																	
	Seychelles	1	-				-		-	-								
	Sierra Leone	1	-				-		-	-								
		1		-					-		-	-						
	Somalia South Africa	1		-					-		-	-						
	South Africa	 					1		1	-								
	Swaziland	 	-				-		-	-								
	Togo	<u> </u>	-						<u> </u>									
	Uganda	<u> </u>					1		<u> </u>	ļ								
	United Republic of Tanzania	ļ					<u> </u>											
	Zambia	ļ					<u> </u>											
	Zimbabwe																	

	AFI RI	EGIO	N -	E-7	ΓΟΙ) Im	plei	nen	tatio	on T	ime	line	S					
		2000	01	02	03	04	05	06	07	08	09	10	11	12	13	14	15	16
Global	Provision of Obstacle Data for Area 1																	
States	Angola																	
	Benin																	
	Botswana																	
	Burkina Faso																	
	Burundi																	
	Cape Verde																	
	Central African Republic																	
	Chad																	
	Comoros																	
	Congo																	
	Cote d'Ivoire																	
	Democratic Republic of Congo																	
	Djibouti																	
	Equatorial Guinea																	
	Eritrea																	
	Ethiopia																	
	Gabon																	
	Gambia																	
	Ghana																	
	Guinea																	
	Guinea Bissau																	
	Kenya																	
	Lesotho																	
	Liberia																	
	Madagascar																	
	Malawi																	
	Mali																	
	Mauritanie																	
	Mauritius																	
	Mozambique																	
	Namibia																	
	Niger																	
	Nigeria																	
	Rwanda																	
	Sao Tome and Principe																	
	Senegal																	
	Seychelles																	
	Sierra Leone																	
	Somalia																	
	South Africa																	
	Swaziland																	
	Togo																	
	Uganda																	
	United Republic of Tanzania																	
	Zambia																	
	Zimbabwe																	

, <u> </u>	AFI RI	EGIO	N -	E-	ΓΟΙ) In	ıpleı	men	tatio	on T	ime	line	s					
		2000	01	02	03	04	05	06	07	08	09	10	11	12	13	14	15	16
Global	Provision of Terrain Data																	
	for Area 2																	l
States	Angola																	
	Benin																	
	Botswana																	
	Burkina Faso																	
	Burundi																	
	Cape Verde																	
	Central African Republic																	
	Chad																	
	Comoros																	
	Congo																	
	Cote d'Ivoire																	
	Democratic Republic of Congo																	
	Djibouti																	
	Equatorial Guinea																	
	Eritrea																	
	Ethiopia																	
	Gabon																	
	Gambia																	
	Ghana																	
	Guinea																	
	Guinea Bissau																	
	Kenya																	
	Lesotho																	
	Liberia																	
	Madagascar																	
	Malawi																	
	Mali																	
	Mauritanie																	
	Mauritius																	
	Mozambique																	
	Namibia																	
	Niger																	
	Nigeria																	
	Rwanda																	
	Sao Tome and Principe																	
	Senegal																	
	Seychelles																	
	Sierra Leone																	
	Somalia																	
	South Africa																	
	Swaziland																	
	Togo																	
	Uganda																	
	United Republic of Tanzania																	
	Zambia																	
	Zimbabwe																	

	AFI RI	EGIO	<u>N</u> -	E-7	ΓΟΙ		plei					line	S					
		2000	01	02	03	04	05	06	07	08	09	10	11	12	13	14	15	16
Global	Provision of Obstacle Data for Area 2																	
States	Angola																	
	Benin																	
	Botswana																	
	Burkina Faso																	
	Burundi																	
	Cape Verde																	
	Central African Republic																	
	Chad																	
	Comoros																	
	Congo																	
	Cote d'Ivoire																	
	Democratic Republic of Congo																	
	Djibouti																	
	Equatorial Guinea																	
	Eritrea																	
	Ethiopia																	
	Gabon																	
	Gambia																	
	Ghana																	
	Guinea																	
	Guinea Bissau																	
	Kenya																	
	Lesotho																	
	Liberia																	
	Madagascar																	
	Malawi																	
	Mali																	
	Mauritanie																	
	Mauritius																	
	Mozambique																	
	Namibia																	
	Niger																	
	Nigeria		-			-												
	Rwanda																	
	Sao Tome and Principe																	
	Senegal			-					-				-	-				
	Seychelles			-					-				-	-				
	Sierra Leone		1			1			-							-		
	Somalia		-			-			1									
	South Africa		-			-												
	Swaziland	-	-			-			-									
		-	-			-			-									
	Togo Uganda			-					-				-	-				
	Uganda Linitad Danahii CT :			-					-				-	-				
	United Republic of Tanzania								-									
	Zambia								<u> </u>									
	Zimbabwe																	

	AFI RI	EGIO	N -	E-7	ΓΟΙ) Im	plei	nen	tatio	on T	ime	line	S					
		2000	01	02	03	04	05	06	07	08	09	10	11	12	13	14	15	16
Global	Provision of Terrain Data	2000			- 02	_ · ·					- 02							10
Global	for Area 3																	
States	Angola																	
	Benin																	
	Botswana																	
	Burkina Faso																	
	Burundi																	
	Cape Verde																	
	Central African Republic																	
	Chad																	
	Comoros																	
	Congo																	
	Cote d'Ivoire																	
	Democratic Republic of Congo																	
	Djibouti																	
	Equatorial Guinea																	
	Eritrea																	
	Ethiopia																	
	Gabon																	
	Gambia																	
	Ghana																	
	Guinea																	
	Guinea Bissau																	
	Kenya																	
	Lesotho																	
	Liberia																	
	Madagascar																	
	Malawi																	
	Mali																	
	Mauritanie																	
	Mauritius																	
	Mozambique																	
	Namibia																	
	Niger																	
	Nigeria																	
	Rwanda																	
	Sao Tome and Principe																	
	Senegal Senegal																	
	Seychelles																	
	Sierra Leone																	
	Somalia																	
	South Africa																	
	Swaziland																	
	Togo																	
	Uganda																	
	United Republic of Tanzania		1			1	1		1	1								<u> </u>
	Zambia		1			1	1		1	1								
	Zimbabwe																	
	Zimbabwe	1	<u> </u>	l		I	I		<u> </u>	<u> </u>	l		<u> </u>	L	L	l	<u> </u>	

	AFI RI	EGIO	N -	E-7	ΓΟΙ) Im	plei	nen	tatio	on T	ime	line	S					
		2000	01	02	03	04	05	06	07	08	09	10	11	12	13	14	15	16
Global	Provision of Obstacle Data for Area 3	2000		02				00	0.	00	0,5	-10					10	10
States	Angola																	
	Benin																	
	Botswana																	
	Burkina Faso																	
	Burundi																	
	Cape Verde																	
	Central African Republic																	
	Chad																	
	Comoros																	
	Congo																	
	Cote d'Ivoire																	
	Democratic Republic of Congo																	
	Djibouti																	
	Equatorial Guinea																	
	Eritrea																	
	Ethiopia																	
	Gabon																	
	Gambia																	
	Ghana																	
	Guinea																	
	Guinea Bissau																	
	Kenya																	
	Lesotho																	
	Liberia																	
	Madagascar																	
	Malawi																	
	Mali																	
	Mauritanie																	
	Mauritius																	
	Mozambique																	
	Namibia																	
	Niger																	
	Nigeria																	
	Rwanda																	
	Sao Tome and Principe																	
	Senegal Senegal																	
	Seychelles																	
	Sierra Leone		1						1	1								
	Somalia		1						1	1								
	South Africa		-							-								
	Swaziland								 									
	Togo								 									
	Uganda			-	-				-		-			-		-		
	United Republic of Tanzania		1						-	1								
	Zambia			-	-				-		-			-		-		
	Zimbabwe	-	-						-	-								
	Zimbabwe		<u> </u>	<u> </u>	<u> </u>			<u> </u>	1	<u> </u>	<u> </u>			<u> </u>		<u> </u>	<u> </u>	<u> </u>

	AFI RI	EGIO	N -	E-	ΓΟΙ) Im	plei	nen	tatio	on T	ime	line	S					
		2000	01	02	03	04	05	06	07	08	09	10	11	12	13	14	15	16
Global	Provision of Terrain Data																	
010041	for Area 4																	l
States	Angola																	
	Benin																	
	Burkina Faso																	
	Botswana																	
	Burundi																	
	Cape Verde																	
	Central African Republic																	
	Chad																	
	Comoros																	
	Congo																	
	Cote d'Ivoire																	
	Democratic Republic of Congo																	
	Djibouti																	
	Equatorial Guinea																	
	Eritrea																	
	Ethiopia																	
	Gabon																	
	Gambia																	
	Ghana																	
	Guinea																	
	Guinea Bissau																	
	Kenya																	
	Lesotho																	
	Liberia																	
	Madagascar																	
	Malawi																	
	Mali																	
	Mauritanie																	
	Mauritius																	
	Mozambique																	
	Namibia																	
	Niger																	
	Nigeria																	
	Rwanda																	
	Sao Tome and Principe																	
	Senegal Senegal																	
	Seychelles																	
	Sierra Leone	 																
	Somalia	1		-					-		-			-				
	South Africa	1		-					-		-			-				
	Swaziland	1	1						-	1						-		
	Togo	1	-			-			1	-		-						
	Uganda	1	-			-			1	-		-						
	United Republic of Tanzania	1	-			-			-	-		-						
	Zambia Zambia	1	-			-			-	-		-						
		1		-					-		-			-				
	Zimbabwe	1		<u> </u>					<u> </u>		<u> </u>			<u> </u>				

	AFI RI		<u>N</u> -		<u> </u>			<u>ne</u> n	<u>tati</u> c		<u>ime</u>	<u>line</u>	<u>S</u>					
		2000	01	02	03	04	05	06	07	08	09	10	11	12	13	14	15	16
Global	Provision of Obstacle Data for Area 4																	
States	Angola																	
	Benin																	
	Botswana																	
	Burkina Faso																	
	Burundi																	
	Cape Verde																	
	Central African Republic																	
	Chad																	
	Comoros																	
	Congo																	
	Cote d'Ivoire																	
	Democratic Republic of Congo																	
	Djibouti																	
	Equatorial Guinea																	
	Eritrea																	
	Ethiopia																	
	Gabon																	
	Gambia																	
	Ghana																	
	Guinea	1																
	Guinea Bissau																	
	Kenya	1																
	Lesotho																	
	Liberia																	
	Madagascar																	
	Malawi																	
	Mali																	
	Mauritanie																	
	Mauritius																	
	Mozambique																	
	Namibia																	
	Niger																	
	Nigeria																	
	Rwanda																	
	Sao Tome and Principe																	
	Senegal																	—
	Seychelles																	—
	Sierra Leone	+	1						1	1								
	Somalia	<u> </u>																
	South Africa	+	1						1	1								
	Swaziland	1																
	Togo	+	1						1	1								
	Uganda	+																
	United Republic of Tanzania	+										-			-	-		
	Zambia	+										-			-	-		
	Zimbabwe	1	1	-				 	 	 	 		 		 		 	

X = Implemented N = Non Implemented P = Plan Implementation

AIM PERFORMANCE OBJECTIVES (AIS-AIM Transition)

REGIONAL PERFORMANCE OBJECTIVES / NATIONAL PERFORMANCE OBJECTIVES TRANSITION FROM AIS TO AIM

	Benefits
Environment	reductions in fuel consumption;
Efficiency	 improved planning and management of flights;
	. efficient use of airspace;
Safety	. improved safety
KPI	Status of implementation of the AIRAC system in the AFI Region
	Status of implementation of QMS in the AFI Region
	Status of implementation of AIS Automation in the AFI Region
	Number of States complying with the AIRAC procedures
Proposed	Number of Posting of AIS information on the ICAO AFI Forum
Metrics	Number of States having developed and signed service Level Agreements between
AIS and data	Originators
	Number of States having organized QMS awareness campaigns and training
programmes	
	Number of States having implemented QMS
	Number of States having developed eAIP
	Number of States having developed a National Plan for the transition from AIS to
AIM	

Strategy Short term (2010-2011) Medium term (2011 – 2015)

ATM OC COMPONENTS	TASKS	TIMEFRAME START-END	RESPONSIBILITY	STATUS
AUO, ATM SDM	Improve the compliance with the AIRAC system	Ongoing	States & AFI AIMTF	Valid
	Use of the internet, including the ICAO AFI Forum, for the advance posting of the aeronautical information considered of importance to users;	2009 – 2011	States & ICAO	Valid
	Signature of service Level Agreements between AIS and data originators;	2009 – 2011	States	Valid
	Foster the implementation of AFI QMS based on the AFI Region Methodology for the implementation of QMS;	2009 – 2011	ICAO & AFI AIMTF & States	Valid
	Monitor the implementation of QMS until complete implementation of	2008 - 2013	ICAO & AFI AIMTF	Valid

	the requirements by all AFI States;								
	Foster the development of eAIPs by AFI States;	2009 - 2013	States & AFI AIMTF	Valid					
	Monitor the implementation of AIS automation in the AFI Region in order to ensure availability, sharing and management of electronic aeronautical information;	2008 -2013	ICAO & AFI AIMTF	Valid					
	Foster the development of National/regional AIS databases;	2010 – 2015	ICAO & AFI AIMTF & States	Valid					
Linkage to GPIs	GPI-5: performance-based navigation; GPI-11: RNP and RNAV SIDs and STARs; GPI-18: Aeronautical Information								

Abbreviations used in the Global ATM Operational Concept:

AO	Aerodrome Operations
AOM	Airspace Organization and Management
ATM SDM	ATM Service Delivery Management
AUO	Air User Operations
CM	Conflict Management
DCB	Demand and Capacity Balancing
TS	Traffic Synchronization

AIM PERFORMANCE OBJECTIVES (AIS-AIM Transition)

NATIO	ONAL PERFORMANCE OBJECTIVE - II	MPLEMENTATION	N OF WGS-84 AND e-T	OD								
	Bene	fits										
Environment Efficiency	 Supporting benefits described in performance WG8 -84 is a prerequisite for performance objectives for PBN. support approach and departure procedure 	ance-based navigation lure design and imples	, benefits described in pe	rformance								
Safety	 support aeronautical chart production a improve situational awareness support determination of emergency co support technologies such as ground production and production are support technologies. 	improve aircraft operating limitations analysis support aeronautical chart production and on-board databases improve situational awareness support determination of emergency contingency procedures support technologies such as ground proximity and minimum safe altitude warning systems										
KPI	 see benefits described in performance status of implementation of WGS-84 in status of implementation of e-TOD in the status of implementation of e-TOD in the status of implementation of e-TOD in the status of status having fully implementation. 	n the AFI Region the AFI Region (for A	reas 1 & 4)									
 Proposed Metrics number of States having fully implemented WGS-84 number of States having organized e-TOD awareness campaigns and training programmes number of States having implemented e-TOD for Areas 1 & 4. 												
	Strat Short term (2 Medium term (2010-2012)										
ATM OC COMPONENT		TIMEFRAME START-END	RESPONSIBILITY	STATUS								
ATM CM	 Electronic terrain and obstacle data (e-TOD) share experience and resources in the implementation of e-TOD through the establishment of an e TOD working group) 2008-2011	APIRG States	e-TOD WG has been established								
	• report requirements and monitor implementation status of e-TOL using a new AIS Table of the AF FASID (Ref. Appendix B)	2008-ongoing	APIRG States	APIRG/18 for amendment of FASID								
	develop a high level policy for the management of a national e-TOE programme		States	APIRG/18 for endorsement of e-TOD WG proposals								
ATM OC	 Electronic terrain and obstacle data (e-TOD) Provide Terrain and Obstacle data for area 1 	2008-2012	12 States									
		Provide Terrain and Obstacle AFI AIM TF										
	assessment of Annex 13 requirements related to the provision of e-TOD for area 2 and 3	e	States	AFI AIM TF to review								

	i i ppenam ete 22	Т							
	development of an action plan for the provision of e-TOD for area 2 and 3	2013	States	AFI AIM TF to review					
	provide necessary Terrain and Obstacle data for area 2	2015	States	AFI AIM TF to review					
	• provide necessary Terrain and Obstacle data for area 3	2015	States	AFI AIM TF to review					
ATM AUO	WGS-84 establish WGS-84 implementation goals in coordination with the national PBN implementation plan report requirements and monitor implementation status of WGS-84 using the new AIM-5 Table of the AFI FASID and take remedial action if required	2008- 2009 2012 2011- 2013	States APIRG States	APIRG/18 AFI AIM-TF					
	• completeWGS-84 implementation	2013	States						
Linkage to GPIs GPI-5: Performance-based navigation; GPI-9: Situational awareness; GPI-II: RNP and RNAV SIDs and STARs; GPI-18: Aeronautical Information; GPI-20: WGS-84; GPI-21: Navigation systems									

AIS/MAP PERFORMANCE OBJECTIVES (AIS-AIM Transition)

(implement	ELIMINATION OF IDENTIFIED AIS/MAP DEFICIENCIES (implementation of WGS-84 coordinates, publication of aeronautical charts and timely publication and updating of AIS/MAP documents, i.e. NOTAMs, AIPs, AICs, etc.)											
				Benefits								
Efficiency	•	impro	oved collaborative de	ecision-making thro	ugh sharing aeronau	tical data information						
Safety												
	Strategy Short term (2010) Medium term (2011 - 2015)											
ATM (COMPON			TASKS		TIMEFRAME START-END	RESPONSIBILITY	STATUS					
AIS/M	AP	•	publication aeronautical charts	of relevant s.	2008 - 2009 2011	States/ANSPs	Survey for APIRG					
		•	for en-route way	inates for terminal	2008 - 2009 2011	States/ANSPs	Survey for APIRG					
	 publication of AIPs, NOTAMs and AICs using standards formats. 											
		•		to develop action	2008 - 2009 2011	States/ANSPs	Survey for APIRG					

GPI/18: Aeronautical information; GPI/20: WGS-84

Linkage to GPIs

Table AIM-1

Responsibility for the provision of AIM Services

EXPLANATION OF THE TABLE

Column:

- 1 Name of the State or territory
- 2 Designated international NOTAM Office (NOF)
- 3 Designated State for AIP production
- 4 Designated State for aeronautical charts (MAP) production
- Designated State for the provision of the authoritative Integrated Aeronautical Information Database (IAID)
- 6 Designated State for the provision of the Pre-flight information services
- 7 Remarks additional information, as appropriate.

FASID TABLE AIM-1

Responsibility for the provision of AIM Services

State	NOF	AIP	MAP	IAID	Pre-Flight Briefing	Remarks
1	2	3	4	5	6	7
Angola						
Benin						
Burkina Faso						
Botswana						
Burundi						
Cape Verde						
Central African						
Republic						
Chad						
Comoros						
Congo						
Cote d'Ivoire						
Democratic Republic						
of Congo						
Djibouti						
Equatorial Guinea						
Eritrea						
Ethiopia						
Gabon						
Gambia						
Ghana						
Guinea						
Guinea Bissau						
Kenya						
Lesotho						
Liberia						
Madagascar						
Malawi						
Mali						
Mauritanie						
Mauritius						
Mozambique						
Namibia						
Niger						
Nigeria						
Rwanda						
Sao Tome and						
Principe						
Senegal						
Seychelles						
Sierra Leone	_					
Somalia						
South Africa						
Swaziland						
Togo						
Uganda						
United Republic of						
Tanzania						
Zambia						
Zimbabwe						

Table AIM-2 - Transition from AIS to MAP

Provision of AIM products and services based on the Integrated Aeronautical Information Database (IAID)

EXPLANATION OF THE TABLE

Column:

- Name of the State or territory for which the provision of AIM products and services based on the IAID is required.
- 2 Requirement for the implementation and designation of the authoritative IAID, shown by:
 - FI Fully Implemented
 - PI Partially Implemented
 - NI Not Implemented
 - Note 1 The IAID of a State is a single access point for one or more databases (AIS, Terrain, Obstacles, AMDB, etc). The minimum set of databases which should be integrated is defined in Annex 15.
 - Note 2 Information providing detail of "PI" should be given in the Remarks column (the implemented components of the IAID).
 - Note 3 The information related to the designation of the authoritative IAID should be published in the AIP (GEN 3.1)
- Requirement for an IAID driven AIP production, shown by:
 - FC Fully compliant (eAIP: Text, Tables and Charts)
 - PC Partially compliant
 - NC Not compliant
 - Note 4 AIP production includes, production of AIP, AIP Amendments and AIP Supplements
- 4 Requirement for an IAID driven NOTAM production, shown by:
 - FC Fully Compliant
 - NC Not compliant
- 5 Requirement for an IAID driven SNOWTAM production, shown by:
 - FC Fully Compliant
 - NC Not compliant
- 6 Requirement for an IAID driven PIB production, shown by:
 - FC Fully compliant
 - NC Not compliant
- Requirement for Charting systems to be interoperable with the IAID, shown by:
 - FC Fully compliant
 - PC Partially compliant
 - NC Not compliant
- 8 Requirement for Procedure design systems to be interoperable with the IAID, shown by:
 - FI Fully Implemented
 - PI Partially Implemented
 - NI Not Implemented

- 9 Requirement for ATS systems to be interoperable with the IAID, shown by:
 - FI Fully Implemented
 - PI Partially Implemented
 - NI Not Implemented
- Action Plan short description of the State's Action Plan with regard to the provision of AIM products and services based on the IAID, including planned date(s) of full compliance, as appropriate.
- Remarks additional information, including detail of "PC", "NC", "PI" and "NI", as appropriate.



FASID TABLE AIM-2 Integrated Aeronautical Information Database (IAID)

State	IAID	AIP	NOTAM	SNOWTAM	PIB	Charting	Procedure design	ATS	Action Plan	Remarks
State	2	3	4	5	6	7	8	9	10	11
Angola	2	3	4	3	0		8	9	10	11
Benin										
Burkina Faso										
Botswana										
Burundi										
Cape Verde										
Central African Republic										
Chad										
Comoros										
Congo										
Cote d'Ivoire										
Democratic Republic of Congo										
Djibouti										
Equatorial Guinea										
Eritrea										
Ethiopia										
Gabon										
Gambia										
Ghana										
Guinea										
Guinea Bissau										
Kenya										
Lesotho										
Liberia										
Madagascar										

	IAID	AIP	NOTAM		PIB	Charting	Procedure	ATS	Action Plan	Remarks
State							design			
1	2	3	4	5	6	7	8	9	10	11
Malawi										
Mali										
Mauritanie										
Mauritius										
Mozambique										
Namibia										
Niger										
Nigeria										
Rwanda										
Sao Tome and										
Principe Senegal										
Seychelles										
Sierra Leone										
Somalia										
South Africa										
Swaziland										
Togo										
Uganda										
United Republic of										
Tanzania Zambia										
Zimbabwe					7					

Table AIM-3

Terrain and Obstacles datasets and Airport Mapping Databases (AMDB)

EXPLANATION OF THE TABLE

٦. ١	1		
· (1)	111	m	1

- Name of the State or territory for which Terrain and Obstacles datasets and AMDB are required.
- 2 Compliance with requirement for the provision of Terrain datasets, shown by:

FC - Fully compliant

PC - Partially compliant

NC - Not compliant

3 Compliance with requirement for the provision of Obstacle datasets, shown by:

FC - Fully compliant

PC – Partially compliant

NC - Not compliant

4 Implementation of AMDB, shown by:

FI - Fully Implemented

PI - Partially Implemented

NI – Not implemented

- Action plan short description of the State's Action Plan with regard to compliance with the requirements for provision of Terrain and Obstacles datasets and implementation of AMDB.
- 6 Remarks— additional information, including detail of "PC" and "NC", as appropriate.

FASID TABLE AIM-3 Terrain and Obstacle datasets and Airport Mapping Database (AMDB)

State	Terrain Datasets	Obstacle datasets	AMDB	Action Plan	Remarks
1	2	3	4	5	6
Angola					
Benin					
Burkina Faso					
Botswana					
Burundi					
Cape Verde					
Central African					
Republic					
Chad				·	
Comoros					
Congo					
Cote d'Ivoire					
Democratic					
Republic of Congo					
Djibouti		-			
Equatorial Guinea					
Eritrea					
Ethiopia					
Gabon					
Gambia					
Ghana					
Guinea					
Guinea Bissau					
Kenya					
Lesotho					
Liberia					
Madagascar			•		
Malawi					
Mali					
Mauritanie					
Mauritius			_		
Mozambique		7			
Namibia					
Niger	₩				
Nigeria					
Rwanda					
Sao Tome and					
Principe					
Senegal					
Seychelles					
Sierra Leone					

State	Terrain Datasets	Obstacle datasets	AMDB	Action Plan	Remarks
1	2	3	4	5	6
Somalia					
South Africa					
Swaziland					
Togo					
Uganda					
United Republic of Tanzania					
Zambia					
Zimbabwe	·				



Table AIM-4

Aeronautical Data Quality

EXPLANATION OF THE TABLE

Column:

- 1 Name of the State or territory.
- 2 Compliance with the requirement for implementation of QMS for Aeronautical Information Services including safety and security objectives, shown by:
 - FC Fully compliant
 - PC Partially compliant
 - NC Not compliant
- Compliance with the requirement for the establishment of formal arrangements with approved data originators concerning aeronautical data quality, shown by:
 - FC Fully compliant
 - PC Partially compliant
 - NC Not compliant
- 4 Implementation of digital data exchange with originators, shown by:
 - FI Implemented
 - PI Partially Implemented
 - NI Not implemented
 - Note 1 Information providing detail of "PI" and "NI" should be given in the Remarks column (percentage of implementation).
- 5 Compliance with the requirement for metadata, shown by:
 - FC Fully compliant
 - PC Partially compliant
 - NC Not compliant
- 6 Compliance with the requirements related to aeronautical data quality monitoring (accuracy, resolution, timeliness, completeness), shown by:
 - FC Fully compliant
 - PC Partially compliant
 - NC Not compliant
- Compliance with the requirements related to aeronautical data integrity monitoring, shown by:
 - FC Fully compliant
 - PC Partially compliant
 - NC Not compliant
- 8 Compliance with the requirements related to the AIRAC adherence, shown by:
 - FC Fully compliant
 - PC Partially compliant
 - NC Not compliant
- Action Plan short description of the State's Action Plan with regard to aeronautical data quality requirements implementation, including planned date(s) of full compliance, as appropriate.
- Remarks additional information, including detail of "PC", "NC", "PI" and "NI", as appropriate.

FASID TABLE AIM-4 Aeronautical Data Quality

State	QMS	Establishment of formal agreements	Digital data exchange with originators	Metadata	Data quality monitoring	Data integrity monitoring	AIRAC adherence	Action Plan	Remarks
1	2	3	4	5	6	7	8	9	10
Angola									
Benin									
Burkina Faso									
Botswana									
Burundi									
Cape Verde									
Central African Republic									
Chad									
Comoros									
Congo									
Cote d'Ivoire									
Democratic Republic of Congo									
Djibouti									
Equatorial Guinea									
Eritrea									
Ethiopia									
Gabon									
Gambia									
Ghana									
Guinea									
Guinea Bissau									
Kenya									
Lesotho									

State	QMS	Establishment of formal agreements	Digital data exchange with originators	Metadata	Data quality monitoring	Data integrity monitoring	AIRAC adherence	Action Plan	Remarks
1	2	3	4	5	6	7	8	9	10
Liberia									
Madagascar									
Malawi									
Mali									
Mauritanie									
Mauritius									
Mozambique									
Namibia									
Niger									
Nigeria									
Rwanda									
Sao Tome and Principe									
Senegal									
Seychelles									
Sierra Leone									
Somalia									
South Africa									
Swaziland									
Togo									
Uganda									
United Republic of Tanzania									
Zambia									
Zimbabwe								_	

Table AIM-5

World Geodetic System-1984 (WGS-84)

EXPLANATION OF THE TABLE

Column:

- 1 Name of the State or territory for which implementation of WGS-84 is required.
- 2 Compliance with the requirements for implementation of WGS-84 for FIR and Enroute points, shown by:
 - FC Fully compliant
 - PC Partially compliant
 - NC Not compliant
- Compliance with the requirements for implementation of WGS-84 for Terminal Areas (arrival, departure and instrument approach procedures), shown by:
 - FC Fully compliant
 - PC Partially compliant
 - NC Not compliant
- Compliance with the requirements for implementation of WGS-84 for Aerodrome, shown by:
 - FC Fully compliant
 - PC Partially compliant
 - NC Not compliant
- 5 Compliance with the requirements for implementation of Geoid Undulation, shown by:
 - FC Fully compliant
 - PC Partially compliant
 - NC Not compliant
- Action Plan short description of the State's Action Plan with regard to WGS-84 implementation, including planned date(s) of full compliance, as appropriate.
- Remarks additional information, including detail of "PC" and "NC", as appropriate.

FASID TABLE AIM-5 World Geodetic System-1984 (WGS-84)

	FIR/ENR	Terminal	AD	GUND	Action Plan	Remarks
State						
1	2	3	4	5	6	7
Angola						
Benin						
Burkina Faso						
Botswana						
Burundi						
Cape Verde						
Central African Republic						
Chad						
Comoros						
Congo						
Cote d'Ivoire						
Democratic Republic of Congo						
Djibouti						
Equatorial Guinea						
Eritrea						
Ethiopia						
Gabon						
Gambia						
Ghana						
Guinea						
Guinea Bissau						
Kenya			_			
Lesotho						
Liberia						

	FIR/ENR	Terminal	AD	GUND	Action Plan	Remarks
State						
1	2	3	4	5	6	7
Madagascar						
Malawi						
Mali						
Mauritanie						
Mauritius						
Mozambique						
Namibia						
Niger						
Nigeria						
Rwanda						
Sao Tome and Principe						
Senegal						
Seychelles						
Sierra Leone						
Somalia						
South Africa						
Swaziland						
Togo						
Uganda						
United Republic of Tanzania						
Zambia						
Zimbabwe						

Table AIM-6

AERONAUTICAL CHARTS

EXPLANATION OF THE TABLE

Col	umn

- 1 Name of the State or territory for which aeronautical charts are required.
- 2 Compliance with the requirements for the Enroute Chart ICAO (ENRC) and the ATC Surveillance Minimum Altitude Chart ICAO (ATCSMAC), shown by:
 - FC Fully compliant
 - PC Partially compliant
 - NC Not compliant
- 3 Compliance with requirements for charts related to terminal areas (IAC, ARC, SID, STAR, VAC) shown by:
 - FC Fully compliant
 - PC Partially compliant
 - NC Not compliant
- 4 Compliance with the requirement for Aerodrome charts (ADC, ADGMC and APDC), shown by:
 - FC Fully compliant
 - PC Partially compliant
 - NC Not compliant
- 5 Compliance with the requirements for Obstacle Charts (AOC-A, PATC, AOC-E) shown by:
 - FC Fully compliant)
 - PC Partially compliant
 - NC Not compliant
- 6 Compliance with the requirement for WAC, shown by:
 - FC Fully compliant
 - PC Partially compliant
 - NC Not compliant
- Action plan short description of the State's Action Plan with regard to aeronautical charts implementation, including planned date(s) of full compliance, as appropriate.
- 8 Remarks— additional information, including detail of "PC" and "NC", as appropriate.

FASID TABLE AIM-6 Aeronautical Charts

State	ENR & ATCSMAC	Charts related to Terminal	AD Charts	Obstacle Charts	WAC	Action Plan	Remarks
State	•	Areas		_		_	
1	2	3	4	5	6	7	8
Angola							
Benin							
Burkina Faso							
Botswana							
Burundi							
Cape Verde							
Central African							
Republic							
Chad							
Comoros)
Congo							
Cote d'Ivoire							
Democratic							
Republic of							
Congo							
Djibouti							
Equatorial							
Guinea							
Eritrea							
Ethiopia							
Gabon							
Gambia							
Ghana							
Guinea							
Guinea Bissau							
Kenya							
Lesotho							
Liberia							
Madagascar							
Malawi							
Mali							
Mauritanie							
Mauritius							
Mozambique							
Namibia							
Niger							
Nigeria							
Rwanda							
Sao Tome and							
Principe							

State	ENR & ATCSMAC	Charts related to Terminal Areas	AD Charts	Obstacle Charts	WAC	Action Plan	Remarks
1	2	3	4	5	6	7	8
Senegal							
Seychelles							
Sierra Leone							
Somalia							
South Africa							
Swaziland							
Togo							
Uganda							
United Republic							
of Tanzania							
Zambia							
Zimbabwe							

FASID Table AIM-7

PRODUCTION RESPONSIBILITY FOR SHEETS OF THE WORLD AERONAUTICAL CHART - ICAO 1:1 000 000

EXPLANATION OF THE TABLE

Column:

- 1 Name of the State accepting production responsibility.
- World Aeronautical Chart ICAO 1:1 000 000 sheet number(s) for which production responsibility is accepted.
- 3 Remarks.
- Note 1— When Aeronautical Charts ICAO 1:500 000 or Aeronautical Navigation Charts ICAO Small Scale, are made available instead of the 1:1 000 000 chart, this is to be indicated in the Remarks column.
- Note 2— In those instances where the production responsibility for certain sheets has been accepted by more than one State, these States by mutual agreement should define limits of responsibility for those sheets.

FASID Table AIM-7 Production responsibility for sheets of the World Aeronautical Chart - ICAO 1:1 000 000 (WAC)

1	2	3
State	Sheet number(s)	Remarks
Angola		
Benin		
Burkina Faso		
Botswana		
Burundi		
Cape Verde		
Central African Republic		
Chad		
Comoros		
Congo		
Cote d'Ivoire		
Democratic Republic of Congo		
Djibouti		
Equatorial Guinea		
Eritrea		
Ethiopia		
Gabon		
Gambia		
Ghana		
Guinea		
Guinea Bissau		
Kenya		
Lesotho		
Liberia		
Madagascar		
Malawi		
Mali		
Mauritanie		
Mauritius	7	
Mozambique		
Namibia		
Niger		
Nigeria		
Rwanda		
Sao Tome and Principe		
Senegal		
Seychelles		
Sierra Leone		

Somalia	
South Africa	
Swaziland	
Togo	
Uganda	
United Republic of Tanzania	
Zambia	
Zimbabwe	

Table AIM-8

Pre-Flight Information Services

EXPLANATION OF THE TABLE

Column:

- 1 Name of the State or territory.
- 2 Compliance with the requirements for the provision of Pre-Flight Information Bulletins (PIB), shown by:
 - FC Fully compliant, against each type of PIB
 - PC Partially compliant, against each type of PIB
 - NC Not compliant, against each type of PIB
 - Note 1 AD: Aerodrome type bulletins

Area: Area type bulletins (FIR or group of FIRs or States)

FIR route: FIR route specific bulletin

Narrow route: Narrow path route specific bulletin

- 3 Compliance with the requirements for the availability of the elements of the Integrated Aeronautical Information Publications (IAIP), maps and charts to the flight operations personnel, shown by:
 - FC Fully compliant
 - PC Partially compliant
 - NC Not compliant
- 4 Requirement for a common point of access to aeronautical information and meteorological information briefings, shown by:
 - FI Fully Implemented
 - PI Partially Implemented
 - NI Not implemented
- 5 Action Plan short description of the State's Action Plan with regard to Pre-Flight Information Services, including planned date(s) of full compliance, as appropriate.
- Remarks additional information, including detail of "PC", "NC", "PI" and "NI", as appropriate.

FASID TABLE AIM-8 Pre-Flight Information Services

						Aeronautical			
	PIB			Information and					
State	AD	Area	FIR route	Narrow route	IAIP	Meteorological information Integrated Briefing	Action Plan	Remarks	
1			2		3	4	5	6	
Angola									
Benin									
Burkina Faso									
Botswana									
Burundi									
Cape Verde									
Central African Republic									
Chad									
Comoros									
Congo									
Cote d'Ivoire									
Democratic Republic of Congo)			
Djibouti									
Equatorial Guinea									
Eritrea									
Ethiopia									
Gabon									
Gambia									
Ghana									
Guinea									
Guinea Bissau							_		
Kenya									

			PIB			Aeronautical Information and			
State	AD	Area	FIR route	Narrow route	IAIP	Meteorological information Integrated Briefing	Action Plan	Remarks	
1		I.	2		3	4	5	6	
Lesotho									
Liberia									
Madagascar									
Malawi									
Mali									
Mauritanie									
Mauritius									
Mozambique									
Namibia									
Niger									
Nigeria									
Rwanda									
Sao Tome and Principe									
Senegal									
Seychelles									
Sierra Leone									
Somalia									
South Africa									
Swaziland									
Togo									
Uganda									
United Republic of Tanzania									
Zambia									
Zimbabwe									

Table AIM-9

AIM Certification

EXPLANATION OF THE TABLE

Column:

- 1 Name of the State or territory for which implementation of AIM Certification is required.
- 2 Availability of AIM Regulations, shown by:
 - FC Fully compliant
 - PC Partially compliant
 - NC Not compliant
 - Note Please provide in the Remarks column detail of "PC" and "NC".
- Compliance with the requirements for the establishment of a Safety Oversight System for ensuring the effective implementation of safety-related policy and procedures in the area of AIM, shown by:
 - FC Fully compliant
 - PC Partially compliant
 - NC Not compliant
 - Note 1.— Please provide in the Remarks column detail of "PC" and "NC".
 - Note 2. A Safety Oversight System is based on the eight (8) Critical Elements (CEs) as defined in the ICAO Safety Oversight Manual (Doc 9734, Part A).
 - *Note 3. As part of the Safety Oversight System, States should, in particular:*
 - a) establish an entity responsible for the safety oversight of the AIS/AIM service provider(s)(not necessarily limited to the safety oversight of AIM) with clearly defined functions and responsibilities, or delegate this function to a Regional/Sub-Regional Organization;
 - b) ensure the availability of sufficient number of qualified AIM inspectors;
 - c) establish minimum qualifications and experience for the AIM inspectorate staff;
 - d) establish detailed job descriptions reflecting all the regulatory and safety oversight tasks for the AIM inspectorate staff;
 - e) establish the necessary procedures for the AIM inspectorate staff;
 - f) establish and implement a formal surveillance programme for the continuing supervision of the AIS/AIM service provider(s) and ensure that safety oversight is effectively conducted; and
 - g) establish and implement a mechanism/system for the elimination of deficiencies identified by the AIM inspectorate staff.
- 4 Compliance with the requirements for implementation of AIM certification, shown by:
 - FC Fully compliant
 - PC Partially compliant
 - NC Not compliant
 - Note 4. AIM Certification may be performed within the framework of ANS Certification
- Action Plan short description of the State's Action Plan with regard to the implementation of the different requirements of AIM certification, including planned date(s) of full compliance, as appropriate.
- 6 Remarks additional information, including detail of "PC" and "NC", as appropriate.

FASID TABLE AIM-9 AIM Certification

State	AIM Regulations	AIM Safety Oversight	AIM Certification	Action Plan	Remarks
1	2	3	4	5	6
Angola					
Benin					
Burkina Faso					
Botswana					
Burundi					
Cape Verde					
Central African Republic					
Chad					
Comoros					
Congo					
Cote d'Ivoire					
Democratic Republic of Congo					
Djibouti					
Equatorial Guinea					
Eritrea					
Ethiopia					
Gabon					
Gambia					
Ghana					
Guinea					
Guinea Bissau					
Kenya					
Lesotho					
Liberia					
Madagascar					

State	AIM Regulations	AIM Safety Oversight	AIM Certification	Action Plan	Remarks
1	2	3	4	5	6
Malawi					
Mali					
Mauritanie					
Mauritius					
Mozambique					
Namibia					
Niger					
Nigeria					
Rwanda					
Sao Tome and Principe					
Senegal					
Seychelles					
Sierra Leone					
Somalia					
South Africa					
Swaziland					
Togo					
Uganda					
United Republic of Tanzania					
Zambia					
Zimbabwe					

PROPOSAL FOR AMENDMENT TO THE AFI BASIC FASID (DOC 7474 VOL.II) FOR THE INCLUSION OF MATERIALS RELATED TO TRANSITION FROM AIS TO AIM

Amendment of the AIS Parts of the AFI Basic ANP and FASID in order to introduce/develop Planning material related to the transition from AIS to AIM consisting of new AIM Tables. This amendment proposal to Doc. 7474 (Vol. I and II) relates to the requirement for an overview of the Air Navigation Plan and the requirements for FASID tables, along with amendments to text which will be relevant to operations within the AFI Region of responsibility.

AFI ANP, VOLUME II, FASID PART x - AERONAUTICAL INFORMATION MANAGEMENT (AIM)

(Insert the following new Text)

1. INTRODUCTION

- 1.1 The material in this part complements that contained in Part x AIM of the AFI Basic ANP and should be taken into consideration in the overall planning processes for the AFI region.
- 1.2. This part contains the details of the facilities and services to be provided to fulfill the basic requirements of the plan as agreed between the provider and user States concerned. Such agreement indicates a commitment on the part of the State(s) concerned to implement the requirement(s) specified. It provides a structured framework for States to plan and to monitor their progress and supports regional and national plans to implement the transition to AIM. This element of the FASID, in conjunction with the AFI Basic ANP, is kept under constant review by APIRG in accordance with its schedule of management, in consultation with user and provider States and with the assistance of the ICAO AFI Regional Office.
- 1.3. To satisfy new requirements arising from the Global Air Traffic Management Operational Concept, aeronautical information services must transition to a broader concept of aeronautical information management, with a different method of information provision and management given its data-centric nature as opposed to the product-centric nature of AIS. AIM is the dynamic, integrated management of aeronautical information services safely, economically and efficiently through the provision and exchange of quality assured digital aeronautical data in collaboration with all parties.

2. ORGANISATION AND PROVISION OF AIM FACILITIES AND SERVICES

2.1. AIM requires all aeronautical information to be stored as data sets that can be accessed by user applications. The establishment and maintenance of an Integrated Aeronautical

Information Database where data sets are integrated and used to produce current and future AIM products and services is a fundamental step in the transition to AIM. The following AIM FASID tables contain planning criteria and provisions requiring implementation and compliance by States:

- Responsibility for the provision of AIM Services
- Provision of AIM products and services based on the Integrated Aeronautical Information Database (IAID)
- Terrain and Obstacle data sets and Airport Mapping Databases (AMDB)
- Aeronautical Data Quality
- World Geodetic System 1984 (WGS84)
- Aeronautical Charts
- Production Responsibility for sheets of the World Aeronautical Chart ICAO 1:1 000 000
- Pre-Flight Information Services
- AIM Certification
- 2.2. FASID Table AIM-1 sets out the responsibilities for the provision of AIM services in the AFI Region. It takes into account the current situation and new developments specific to the AFI Region where States delegate certain AIS/AIM services to a Regional Agency (e.g. with the establishment of Functional Airspace Blocs (FAB). The responsibilities for the provision of aeronautical data, products and services in such cases need to be clearly assigned.
- 2.3. FASID Table AIM-2 sets out the requirements for the Provision of AIM products and services based on the Integrated Aeronautical Information Database (IAID). It reflects the transition from the current product centric AIS to data centric AIM. For the future digital environment it is important that the -2 authoritative databases are clearly designated and such designation must be published for the users. This is achieved with the concept of the Integrated Aeronautical Information Database (IAID), a single access point for one or more authoritative databases (AIS, Terrain, Obstacles, AMDB, etc) for which the State is responsible.
- 2.4. FASID Table AIM-3 sets out the requirements for the provision of Terrain and Obstacles datasets and Aerodrome Mapping Data Bases (AMDB). The AFI e-TOD implementation Checklist at **Attachment A1** and the AFI e-TOD implementation strategy at **Attachment A2** to Part x AIM of the AFI FASID is developed to assist States in the process of e-TOD implementation.
- 2.5. FASID Table AIM-4 sets out the requirements for aeronautical data quality. **Attachment B** to Part x AIM of the AFI FASID describes the safety and security objectives to be included in the Quality Management System of AIM. **Attachment C** to Part x AIM of the AFI FASID lists the data originators and the type of aeronautical data/information required to be exchanged by direct electronic connection.
- 2.6. FASID Table AIM-5 sets out the requirements for the implementation of the World Geodetic System 1984 (WGS-84). The requirement to use a common geodetic system remains essential to facilitate the exchange of data between different systems. The expression of all coordinates in the AIP and charts using WGS-84 is an important first step for the transition to AIM.

- 2.7. FASID Table AIM-6 sets out the requirements for the production of aeronautical charts. The provision of digital mapping data bases e.g. AMDB, allows for the provision and use of electronic aeronautical charts. Annex 4 SARPs include the requirement for an Electronic Aerodrome Terrain and Obstacle Chart.
- 2.8. FASID Table AIM-7 sets out the responsibilities for the production of the sheets of the World Aeronautical Chart 1: 1 000 000 (WAC). The assignment of the WAC sheets is determined by regional agreement, based on the delineation of areas specified in Appendix 5 to Annex 4 and taking into consideration the cross-border issues.

Note.- The World Aeronautical Chart 1: 1 000 000 provides information to satisfy the requirements of visual air navigation.

- 2.9. FASID Table AIM-8 sets out the requirements for the provision of pre-flight information services.
- 2.10. FASID Table AIM-9 sets out the requirements for AIM Certification.

AFI REGION QUESTIONNAIRE FOR STATE'S TRANSITION FROM AIS TO AIM National Plan for the transition from AIS to AIM

	a) Have you developed a National Plan for the transition from AIS to AIM? If Yes, is it based on the ICAO Roadmap (Phases 1, 2 and 3)?	YES	NO
Sample	No formal plan has been developed for the whole transition but a set of initiatives for several steps of the Roadmap. Phase 1 is fully covered by our initiatives / Phases 2 and 3 are partly covered by our initiatives.		X
STATE			

1. Phase 1 – Consolidation (2009)

a) What do you co	a) What do you consider a realistic timeframe for the implementation of Phase 1?						
Sample	2013 – due to the implementation of QMS by the raw data originators Quality measures will be reinforced to ensure the required level of quality of the aeronautical information. Before end of June 2013. Incremental improvements in data quality will be achieved through the implementation of the revised QMS. Data quality is expected to be fully compliant before the end of June 2017.						
a) What do you consider a realistic timeframe for the implementation of Phase 1?							
STATE							

b) What is the status of implementation of the following steps of Phase 1 in your State?			
P-03 — AIRAC adherence monitoring			
	Implemented (specify how)	Planned (specify when/how)	Additional comments/clarification required
Sample	Implemented up to the process step "publication" in the frame of the Quality Management System.		There seems currently no effective means available to monitor the process steps after "publication", (which is beyond our influence and control (mailing).
STATE			
b) What is the status of implementation of the following steps of Phase 1 in your State?			

P-03 — AIRAC adherence monitoring

	Implemented (specify how)	Planned (specify when/how)	Additional comments/clarification required
STATE			

	P-05 — WGS-84 im	plementation	
	Implemented (specify how)	Planned (specify when/how)	Additional comments/clarification required
Sample	Implemented – since 1998		Geoid Undulation not yet implemented
STATE			
b) What is	the status of implementation of the following steps of Phase 1 in your State?		
	P-04 — Monitoring of States' different		
	Implemented (specify how)	Planned (specify when/how)	Additional comments/clarification require
Sample	During preparations for ICAO USOAP all differences to		Dialogs are conducted concerning differences between CAA and

b) What is the status of implementation of the following steps of Phase 1 in your State? P-17 — Quality			
	Implemented (specify how)	Planned (specify when/how)	Additional comments/clarification required
Sample	Partially achieved. Not in place for all data throughout the data management chain. Partly implemented concerning integrity.		Data exchange tool will improve data integrity.
STATE			

Phase 2 - Going Digital (2009 - 2011)

a) What do you consider a realistic timeframe for the implementation of Phase 2?		
Sample	Many steps of Phase 2 are already implemented; however the entire scope of data will be covered by 2015.	
STATE		

b) What is the status of implementation of the following steps of Phase 2 in your State?			
P-01 — Data quality monitoring			
	Implemented (specify how)	Planned (specify when/how)	Additional comments/clarification required
Sample	A structured monitoring system is not implemented. Quality management in the chain is fractured.		State policy under development
STATE			

	P-02 — Data in	tegrity monitoring	
	Implemented (specify how)	Planned (specify when/how)	Additional comments/clarification required
STATE			
\			
a) What is the	status of implementation of the following steps of Phase 2 in your S	State? autical information database	
	Implemented	Planned	Additional
	(specify how)	(specify when/how)	comments/clarification required
Sample	AISP operates a database of static aeronautical data based on AICM/AIXM 4.5 and a separate database for dynamic aeronautical data. The database was converted to the current AIXM 4.5 version with the effective date of 4th of June 2010. Obstacle data database with only one way exchange from (originator) to AISP under test operation.	With the introduction of a system based on AIXM 5.1 an integration of the static and dynamic database is expected. The deadline for the transition to AIXM 5.1 is not specified yet.	
STATE			
a) What is t	the status of implementation of the following steps of Phase 2 in vol	ur State?	
	P-07 — Uni	ique identifiers	
	Implemented (specify how)	Planned (specify when/how)	Additional comments/clarification required
Sample	AISP uses a model of unique feature identification based on natural keys in compliance with AIXM 4.5.	With the introduction of a system based on AIXM 5.1 the universally unique identifier (UUID) model will be implemented. We expect possible difficulties in the transition process to the new unique identifiers.	
STATE			
b) What is the	status of implementation of the following steps of Phase 2 in your S	State?	
		iaue identifiers	
	Implemented	Planned	Additional
	(specify how)	(specify when/how)	comments/clarification required
STATE			

	Implemented (specify how)	Planned (specify when/how)	Additional comments/clarification required
Sample	The data model which is used by AIXM 4.5 is implemented.	With the introduction of a system based on AIXM 5.1 the appropriate data model will be implemented.	
b) What is the st	atus of implementation of the following steps of Phase 2 in you	r State?	
	P-08 — Aeronautical inf	ormation conceptual model	
	Implemented (specify how)	Planned (specify when/how)	Additional comments/clarification required
STATE			
a) What is the st	atus of implementation of the following steps of Phase 2 in you	r State?	
	P-11 — I	Electronic AIP	
	Implemented (specify how)	Planned (specify when/how)	Additional comments/clarification required
STATE			
b) What is the st	atus of implementation of the following steps of Phase 2 in you	r State?	
		Electronic AIP	
	Implemented (specify how)	Planned (specify when/how)	Additional comments/clarification required
Sample	No	Initial eAIP produced May 11. Operational version planned for Sep 11.	AIP available in digital format (PDF) on CD and on the web
STATE			

a) What is the stat	a) What is the status of implementation of the following steps of Phase 2 in your State?		
	P-13 — Terrain		
	Implemented	Planned	Additional
	(specify how)	(specify when/how)	comments/clarification required
Sample		all eTOD requirements. Implementation is planned until mid 2013	Implementation Project is ongoing, charging mechanism under discussion. State policy under development.
STATE			

b) What is the st	atus of implementation of the following steps of Phase 2 in your	State?	
		- Terrain	
	Implemented (specify how)	Planned (specify when/how)	Additional comments/clarification
STATE			
a) What is the st	atus of implementation of the following steps of Phase 2 in your	State?	
	P-14 —	Obstacles	
	Implemented (specify how)	Planned (specify when/how)	Additional comments/clarification
Sample	Partially provided but not compliant with chapter 10 of ICAO Annex 15 Data collected for Area 1	Area 1 planned for 2012 Area 2 and Area 3 planned 2015	State policy under development.
STATE			
b) What is the st	atus of implementation of the following steps of Phase 2 in your	State?	
	P-14 —	Obstacles	
	Implemented (specify how)	Planned (specify when/how)	Additional comments/clarification
STATE			
a) What is the st	atus of implementation of the following steps of Phase 2 in your	State?	
	P-15 — Aero	drome mapping	
	Implemented (specify how)	Planned (specify when/how)	Additional comments/clarification required
Sample	No	No concrete planning available yet, still under review.	
STATE			

3. Phase 3 – Information Management (2011 – 2016)

Sample	We believe that the foreseen implementation time frame of F	We believe that the foreseen implementation time frame of Phase 3 is too ambitious and think that 2013-2018 would be a more realistic time frame.		
STATE	we believe that the foreseen imprementation time frame of r	hase 5 is too amorrous and timik that 2015-2010	would be a more realistic time frame.	
	the status of implementation of the following steps of Phase 3 in you	r State?		
a) What is	the status of implementation of the following steps of Fhase 3 in you	ii State?		
	P-09 — Aerona	autical data exchange		
	Implemented (specify how)	Planned (specify when/how)	Additional comments/clarification required	
Sample	database (refer to P-06) is available.	It is planned to implement the exchange model and mechanisms together with AICM 5.1. This starts in 2013	Not implemented between data providers and AIS	
STATE				
b) What is	the status of implementation of the following steps of Phase 3 in you			
		autical data exchange	A 3.3°4°1	
	Implemented	Planned	Additional	
	(specify how)	(specify when/how)	comments/clarification required	
STATE				
a) What is t	he status of implementation of the following steps of Phase 3 in your	: State?		
	P-10 — Cor	nmunication networks		
	Implemented (specify how)	Planned (specify when/how)	Additional comments/clarification required	
Sample	AISP has been using the Internet for static and dynamic data exchange for some time already. AFTN is also being used, currently in the role of a backup network for dynamic data exchange. Starting August 2010 the AISP is using PENS for dynamic data exchange.	Migration to AMHS completed. For some specific services Internet is being used.	In some specific cases the ANSP is delivering aeronautical data to customers (airlines) through business-to-business (B2B) web services (industry standard). Briefing services (self- and home briefing) are provided by making use of the Internet in line with the ICAO Doc 9855 (requires update	

STATE			
a) What is	the status of implementation of the following steps of Phase 3 in your		
		tical information briefing	
	Implemented (specify how)	Planned (specify when/how)	Additional comments/clarification required
Sample	For many years the ANSP is applying enhanced NOTAM selection criteria for the delivery of NOTAMs to airlines going beyond the ICAO provisions (enhancing the operational relevance for the airline). This procedure is applied in agreement with the Regulator.		Despite the constraints with the current NOTAM selection criteria, the presentation of all required pre-flight information (AIS, FPL and MET) has been improved in an integrated system allowing for custom tailored information.
b) What is	the status of implementation of the following steps of Phase 3 in your	r State?	
	P-12 — Aeronaut	ical information briefing	
	Implemented (specify how)	Planned (specify when/how)	Additional comments/clarification required
STATE			
a) What is	the status of implementation of the following steps of Phase 3 in your	r State?	1
	P-16	— Training	
	Implemented (specify how)	Planned (specify when/how)	Additional comments/clarification required
Sample			Currently it is not clear what is expected under the training header. ICAO training manual has to be developed to reflect the new competencies required by the transition to AIM, before national requirements can be developed.

STATE			
a) What is the	e status of implementation of the following steps of Phase 3 in your		
	P-18 — Agreements	with data originators	
	Implemented (specify how)	Planned (specify when/how)	Additional comments/clarification required
Sample	Partially achieved, some requirements in current CAA publications.	By July 2013 – Implementation of CAA Policy for Agreements with Data Originators.	Under Development. See P-01.
STATE			
a) What is	s the status of implementation of the following steps of Phase 3 in y	our State?	
	P-19 — Interoperability v	vith meteorological products	
	Implemented (specify how)	Planned (specify when/how)	Additional comments/clarification required
Sample	Partially implemented, pre-flight information briefing is provided in harmonized way (one stop shop) in accordance with current ICAO Annex 3 and ICAO Annex 15 requirements.	Next step (fully integrated briefing) will be implemented after the design and implementation of the appropriate data exchange technology is finished (WXXM – Weather Exchange Model).	
STATE			

	P-20 — Electronic aeronautical charts			
	Implemented (specify how)	Planned (specify when/how)	Additional comments/clarification required	
Sample			More detailed specification are required; Annex 4, Chapter 20 Electronic Aeronautical Chart Display is too general.	
a) What is the sta	tus of implementation of the following steps of Phase 3 in your	State?		
	P-20 — Electro	onic aeronautical charts		
	Implemented (specify how)	Planned (specify when/how)	Additional comments/clarification required	
STATE				
a) What is the s	a) What is the status of implementation of the following steps of Phase 3 in your State? P-21 — Digital NOTAM			
	Implemented (specify how)	Planned (specify when/how)	Additional comments/clarification required	
Sample		Plan to provide digital NOTAM by Jul 2017.	AIXM 5.1 will be the enabler to digital NOTAM.	
STATE				

4. Do you expect any specific difficulty which could impede the t	ransition from AIS to AIM?
---	----------------------------

YES NO

Sample	x Potential for the non-participation of key stakeholders providing e-TOD data. x Continuation of downturn in aviation industry causing financial constraints on the State AIS provider and other key stakeholders supplying aeronautical data. x Non-agreement by airports to establishment of SLA with State AIS for provision of data. x Justification to aerodromes for additional costs related to the provision of survey data for digital mapping. x Funding, decision making on all levels, manpower capacity, availability of knowledge, technical infrastructure, acceptance by all stakeholders, timescales unrealistic.	X	
STATE			

5. What kind of assistance/support do you expect from ICAO to expedite the transition from AIS to AIM?

Sample	x Specific guidance material for implementation of each subject. Development of more detailed guidance materials, manuals, best practices examples and other supporting documents. x Expeditious revisions to Annex 15 and 4 when appropriate. x Regional workshops and seminars to ensure consistency in the transition to AIM.
STATE	

6. Do you have any suggestion to update/improve the ICAO Roadmap for the Transition from AIS to AIM?

Sample	x In the first version of the Roadmap document the description of the steps is quite basic and insufficient. Those definitions should be expanded and/or reference to specific standards, manuals and other documents should be provided within it. x Timelines should be permanently monitored and adapted accordingly.
STATE	

7. Any other suggestion on the subject?

Sample	x ICAO Doc 9881 is only a draft, but the content is paramount for the transition to AIM - e.g. the attributes of terrain and obstacle data need clear definitions and explanations – including examples of obstacles together with attributes.
STATE	

STATUS REPORT AGAINST THE 21 STEPS OF THE ICAO ROADMAP FOR THE TRANSITION FROM AIS TO AIM

State AIS AIM Transition Table

Phase 1

- P~03 —AIRAC adherence monitoring
- P-04 —Monitoring of States' differences to Annex 4 and Annex 15
- P~05 —WGS~84 implementation
- P~17 —Quality

Phase 2

- P~01 —Data quality monitoring
- P~02 —Data integrity monitoring
- P~06 —Integrated aeronautical information database
- P~07 —Unique identifiers
- P~08 —Aeronautical information conceptual model
- P~11—Electronic AIP
- P~13 —Terrain
- P~14 —Obstacles
- P~15—Aerodrome mapping

Phase 3

- P~09 —Aeronautical data exchange
- P~10—Communication networks
- P~12 —Aeronautical information briefing
- P~16 —Training
- P~18 —Agreements with data originators
- P~19 —Interoperability with meteorological products
- P~20 —Electronic aeronautical charts
- P~21 —Digital NOTAM

Appendix -H	
 Date Last	

Amended:

1 menacu.	Phase 1 Consolidation			Phase 2 Going Digital							Phase 3 Information Management									
	P~03	P~04	P~05	P~17	P~01	P~02				P~11	P~14	P~15	P~09					P~19		P~21
Angola																				
Benin																				
Burkina Faso																				
Burundi																				
Cape Verde																				
Central African Republic																				
Chad																				
Comoros																				
Congo																				
Cote d'Ivoire																				
Democratic Republic of																				
Djibouti																				
Equatorial Guinea																				
Eritrea																				
Ethiopia																				
Gabon																				
Gambia																				
Ghana																				
Guinea																				
Guinea Bissau																				
Kenya																				
Lesotho																				
Liberia																				

Appendix I to WP/17 on Agenda Item $3.5\,$

Madagascar									
Malawi									
Mali									
Mauritanie									
Mauritius									
Mozambique									
Namibia									
Niger									
Nigeria									
Rwanda									
Sao Tome and Principe									
Senegal									
Seychelles									
Sierra Leone									
Somalia									
South Africa									
Swaziland									
Togo									
Uganda									
United Republic of Tanzania									
Zambia									
Zimbabwe									

X= Implemented N= Non Implemented P= Plan Implementation

NOTAM Templates related to the operational impact and limited access of airspace and routes affected by volcanic ash

NOTAM Templates

General

Structure of NOTAM content

For each operational area, a short description is given for in which situations the examples can be used. It follows by a description of the structure of the NOTAM text, providing the sequence of the free text information to be inserted in item E). The structure of the information is in accordance with a dedicated digital NOTAM event scenario.

Filling instructions and NOTAM codes

The NOTAM examples include some instructions in completion of the qualifier line, the recommended NOTAM code and instruction in how to describe a published airspace in item E).

Navigation warnings

Type of operational impact/event

These templates apply for the issuance of navigation warnings for potential volcanic activity:

- a) pre-eruption notification and outbreak of a volcano including detailed information regarding the activity,
- b) volcano ash contamination areas forecast spread and movement, for which an area restriction has not been established

Structure of information

The examples follow the structure of the digital NOTAM event scenario *Ad-hoc special activity area*:

 $\frac{airspace\ type-activity/reason}{(horizontal/vertical)-note(s);} - \underline{location\ note\ (ex.\ name\ of\ volcano)} - \underline{geometry}$

The structure of the information is illustrated by color coding in the NOTAM example 2.2.3.1 with the following meaning:

Red = airspace type

Blue =activity/reason for the area establishment

Green =location note of the activity

Purple = Geometry

Orange = airspace activity note #1(there may be as many Notes as necessary) Brown = airspace activity note #2 (there may be as many Notes as necessary)

NOTAM examples

Pre-eruptive volcanic alert

(A0777/10 NOTAMN

- Q) BIRD/QWWLW*<mark>/</mark>IV/NBO/W/000/999/6337N01901Wxxx**
- A) BIRD B) 1002260830 C) 1002261100
- E) PRE-ERUPTIVE ACTIVITY ALERT FOR VOLCANIC ACTIVITY, POSSIBLY INDICATING IMMINENT ERUPTION (VOLCANO KATLA 1702-03 ICELAND-S) AS FOLLOWS: CIRCLE WITH CENTRE 6337.5N 01901.5W AND RADIUS OF XXXNM***.

VOLCANIC ASH CLOUD IS EXPECTED TO REACH 50.000 FEET AMSL FEW MINUTES FROM START OF ERUPTION. AIRCRAFT ARE REQUIRED TO FLIGHT PLAN TO REMAIN AT LEAST XXXM CLEAR OF VOLCANO AND MAINTAIN WATCH FOR NOTAM/SIGMET FOR AREA

F) GND G) UNL

- *) Recommended NOTAM code: QWWLW "Significant volcanic activity will take place...(specify)".
- **) A radius shall be included in the qualifier line in a way that encompasses the total area of influence of the NOTAM.
- ***) XXX is a distance established by the Provider State and shall correspond to the radius in the qualifier line.

Reporting on outbreak of volcanic eruption

(A0778/10 NOTAMR A0777/10

- Q) BIRD/QWWLW<mark>/</mark>IV/NBO/W/000/999/6337N01901Wxxx
- A) BIRD B) 1002261000 C) 1002261300
- E) VOLCANIC ERUPTION CONFIRMED IN VOLCANO KATLA 17-2-03 ICELAND-S. CIRCLE WITH CENTRE 6337.5N 01901.5W AND RADIUS OF XXXNM. VOLCANO ASH CLOUD IS EXPECTED TO REACH 50 000 FEET AMSL. AIRCRAFT ARE REQUIRED TO REMAIN AT LEAST XXXNM CLEAR OF VOLCANO AND MAINTAIN WATCH FOR NOTAM/SIGMET FOR BIRD AREA. F) GND G) UNL

Reporting on forecasted volcanic ash area [of Medium or High, High/Medium or High/Medium/Low contamination]

(A0207/10 NOTAMN

- Q) EIAA/QWWLW/IV/NBO/W /000/200/xxxxNxxxxxE (orW)/xxx*)
- A)EIAA B) 1005190700 C) 1005191300
- E) VOLCANIC ASH AREA OF MEDIUM CONTAMINATION FORECAST AS FOLLOWS:

5243N 00853W - 5330N 00618W - 5150N 00829W - 5243N 00853W**) F)SFC G) FL200

- *) The geographical reference (coordinates lat/long) shall represent the approximate centre of a circle whose radius encompasses the whole area of influence. A radius shall be included in a way that encompasses the total area of influence of the NOTAM.
- **) Definition of the area should be done by radius/circle or coordinates only. Definition of airspace by the use of geographical or administrative features such as State borders, rivers, sea shores etc) is not supported by the digital NOTAM event scenario and is therefore not recommended. If operational necessary, this can be defined by providing a simplified polygon larger than the area and excluding a neighbouring FIR, for example.

Coordinates defining the lateral limits of the area (polygon) should be enumerated in clockwise order, each point separated by space-hyphen-space. The last and the first points of the list shall be the same.

Airspace restrictions

Type of operational impact/event

These templates apply for established temporary airspace restrictions for areas affected by volcanic activity:

- a) temporary airspace restriction due to outbreak of volcanic eruption,
- b) temporary airspace restrictions based on forecast ash contamination areas spread and movement

Structure of information

The examples follow the structure of the digital NOTAM event scenario *Ad-hoc special activity area:*

<u>airspace type</u> – <u>activity/reason</u> – <u>location note (ex. name of volcano)</u> – <u>geometry</u> (horizontal/vertical) – note(s);

The structure of the information is illustrated by color coding in the NOTAM example 2.3.3.1 with the following meaning:

Red = airspace type

Blue =activity/reason for the area establishment

Green =location note of the activity

Purple = Geometry

Orange = airspace activity note #1(there may be as many Notes as necessary) Brown = airspace activity note #2 (there may be as many Notes as necessary)

NOTAM examples

Established temporary airspace restriction for confirmed volcanic eruption

(A0255/11 NOTAMN

- Q) BIRD/QRDCA*/IV/NBO/W/000/500/6337N01901Wxxx**
- A) BIRD B) 1103260800 C) 1103261200
- E) TEMPORARY DANGER AREA ESTABLISHED FOR CONFIRMED VOLCANIC ERUPTION VOLCANO KATLA 1702-03 ICELAND-S AS FOLLOWS: CIRCLE WITH CENTRE 6337.5N 01901.5W AND RADIUS OF XXXNM*** VOLCANIC ASH CLOUD REPORTED REACHING FL500. AIRCRAFT ARE REQUIRED TO REMAIN CLEAR OF AREA AND MAINTAIN WATCH FOR NOTAM/SIGMET FOR BIRD AREA.
- F) SFC G) FL500
- *) Recommended NOTAM code: QRTCA "Temporary restricted area activated", QRDCA "Danger area activated" and QRPCA "Prohibited area activated", based on States decision on established restriction.
- **) A radius shall be included in the qualifier line in a way that encompasses the total area of influence of the NOTAM.
- ***) XXX is a distance established by the Provider State and shall correspond to the radius in the qualifier line

Established airspace restriction including volcanic ash area of High [or High/Medium or High/Medium/Low] contamination

(A0503/10 NOTAMN

Q) EGGN/QRTCA/IV/NBO/W/000/350/xxxxNxxxxxW (or E)xxx*
A)EGPX B)1005182300 C)1005190500
E)TEMPORARY RESTRICTED AREA ESTABLISHED FOR VOLCANIC ASH AREA OF HIGH CONTAMINATION AS FOLLOWS: 5812N 00611W - 5718N 00216W - 5552N 00426W - 5629N 00652W - 5812N 00611W**)
F)SFC G) FL350

(A0886/10 NOTAMR A0884/10

- Q) BIRD/QRDCA/IV/NBO/W/000/250/xxxxNxxxxxW(orE)xxx*
- A) BIRD B) 1011301214 C) 1011301814
- E) TEMPORARY DANGER AREA ESTABLISHED FOR VOLCANIC ASH AREA OF MEDIUM AND HIGH CONTAMINATION AS FOLLOWS:

7134N 00843W - 7134N 00801W - 6931N 00508W - 6606N 00732W - 6208N 01334W - 6254N 01419W - 6823N 00925W - 7134N 00843W**) F)SFC G)FL250

- *) The geographical reference (coordinates lat/long) shall represent the approximate centre of a circle whose radius encompasses the whole area of influence. A radius shall be included in a way that encompasses the total area of influence of the NOTAM.
- **) Definition of the area should be done by radius/circle or coordinates only. Definition of airspace by the use of geographical or administrative features such as State borders, rivers, sea shores etc) is not supported by the digital NOTAM event scenario and is therefore not recommended. If operational necessary, this can be defined by providing a simplified polygon larger than the area and excluding a neighboring FIR, for example.

Coordinates defining the lateral limits of the area (polygon) should be enumerated in clockwise order, each point separated by space-hyphen-space. The last and the first points of the list shall be the same.

Aerodrome/heliport closure

Type of operational impact/event

These templates cover the event of a temporary closure of an airport/heliport. The closure can be total (any traffic is forbidden) or partial (with the exception of particular operations, flight or aircraft categories).

Structure of information

The proposed structure of data items in the examples follow the digital NOTAM event scenario *Airport/Heliport closure*:

 $\underline{designator} - \underline{operational\ status} - \underline{forbidden\ operation} - \underline{permitted\ operation} - \underline{reason} - \underline{start}$ $\underline{closure} - \underline{note(s)}$

The structure of the information is illustrated by color coding in the NOTAM example 2.3.3.1, with the following meaning:

Red = designator

Blue =operational status (closure/limitation) Green = forbidden operation (flight/aircraft)

Purple = permitted operation (flight/aircraft) and PPR details

Orange = reason for aerodrome/heliport closed

Indigo = start closure

Pink = end closure, schedule

Brown = further instructions concerning the airport closure Note (there may be as many Notes as necessary)

NOTAM examples

Aerodrome/Heliport closed for all traffic

(A1340/10 NOTAMN

O)EFIN/OFALC/IV/NBO/A/000/999/6455N01252E/010

A)EFOU B) 1012151600 C) 1012151900EST

E) AD*) EFOU CLOSED FOR ALLTRAFFIC DUE TO VOLCANIC ASH AREA OF HIGH CONTAMINATION FORECAST FOR INFO CALL + 35885207700

*) If the designator concerns a heliport, the word "HELIPORT" shall be included.

Aerodrome/Heliport closed for IFR traffic

(A0468/10 NOTAMN

Q)EFIN/QFALT/I/NBO/A/000/999/6455N012521E/010

A)EFOU B) 1003211000 C) 1003211300EST

E) AD EFOU CLOSED FOR IFR TRAFFIC DUE TO VOLCANIC ASH AREA OF MEDIUM CONTAMINATION FOR INFO CALL + 35885207700

Restrictions on route portions/flight levels

Type of operational impact/event

These templates cover the event of a temporary closure of one or more route portions (could be on different routes) due to a common cause, such as the activation of a temporary restricted area.

If more than one route portion is concerned, the eventual vertical layers and schedules specified by the data originator are assumed to apply identically to all route portions (routes); if one route portion has different layers or schedules, it shall be considered a separate event and a separate NOTAM shall be issued.

Structure of information

The proposed structure of data items in the examples follow the digital NOTAM event scenario *Route portion closure*:

<u>route availability</u> - <u>route designator</u> - <u>start point</u> - <u>end point</u> - <u>direction</u> - <u>lower level</u> - <u>upper</u> level - start time - end time - schedule - reason - note(s)

The structure of the information is illustrated by color coding in the NOTAM example 2.5.3.1 with the following meaning:

Red = route availability

Blue =route designator

Green = start point (designator of the significant point, and the type in case of a navaid)

Purple = end point (designator of the significant point and the type in case of a navaid)

Indigo = lower level/upper level

Orange = start time/end time/schedule

Pink = reason (explanation of the situation that triggered the closure of the route)

Brown = further instructions concerning the route portion closure Note (there may be as many Notes as necessary)

•

NOTAM examples

Area Navigation (RNAV) routes portion closure with vertical layer

(A0515/10 NOTAMN

Q) ENOR/QANLC/I/NBO/E/285/400/6230N00300E/085

A)ENOR B) 1004151200 C) 1004151400EST

E) RNAV ROUTE SEGMENTS CLSD

UM 996 ISVIG – VIGRA DVOR/DME (VIG)

UL727 ISVIG – FLORO DVOR/DME (FLO)

UP607 INGAL – FLORO DVOR/DME (FLO)

FROM FL285 TO FL400

DUE TO VOLCANIC ASH AREA OF HIGH CONTAMINATION FORECAST

ATS route *) portion closure with vertical layer

A0515/10 NOTAMN

Q) LFFF/QARLC/IV/NBO/E/200/400/4920N0015E/060

A)LFFF B) 1011030800 C) 1011031000EST

E) ATS ROUTE SEGMENTS CLSD UL612 XAMAB – RESMI FROM FL 200 TO FL 400 03 NOV 2010 08:00 TO 03 NOV 2010 10:00EST DUE TO TEMPORARY ESTABLISHED DANGER AREA FOR VOLCANIC ASH AREA OF MEDIUM AND HIGH CONTAMINATION.

*) The second and third NOTAM code letters AR apply for conventional ATS routes, TACAN routes and routes other than Area Navigation routes.

INTERNATIONAL CIVIL AVIATION ORGANIZATION



AFI MET BULLETINS EXCHANGE (AMBEX) HANDBOOK

Seventh Edition - Amendment 2

July - 2011

Prepared by the ICAO ESAF & WACAF Offices And published under the authority of the Secretary General The designations employed and the presentation of the material in this publication do not imply the expression of any opinion whatsoever on the part of ICAO concerning the legal status of any country, territory, city or area or of its authorities, or concerning the delimitation of its frontiers or boundaries.

Record of amendments

<u>Inscription des amendements</u>

AMBEX HANDBOOK - 7TH EDITION -

MANUEL AMBEX - 7EME EDITION -

Amendment No. Amendement No.	Dated En date du	Date entered Date d'inscription	Entered by Inscrit par
1 2	15/03/2010 01/07/2011	01/04/2010 15/08/2011	RO/MET MET/SG Secretariat

Page

TABLE OF CONTENTS

. IN	TRODUCTION
. AN	MBEX SCHEME - GENERAL
2.1	Objective
2.2	Structure
2.3	Products
2.4	Communications -General
2.4.1	Use of AFS Components
2.4.2	
2.4.3	` 1 ,
2.5	Use of the Internet
2.6	Management
2.7	Documentation
. DF	CFINITIONS AND SYMBOLS1
OI	PMET INFORMATION AND OPMET EXCHANGES 1
4.1	OPMET Data Type
4.2	OPMET Data Type
4.1 4.2 4.3	OPMET Data Type
4.2 4.3 4.3.1	OPMET Data Type
4.2 4.3 4.3.1 4.3.2	OPMET Data Type
4.2 4.3 4.3.2 4.3.2 4.3.3	OPMET Data Type
4.2 4.3 4.3.1 4.3.2	OPMET Data Type
4.2 4.3 4.3.1 4.3.2 4.3.3 4.3.4	OPMET Data Type . OPMET bulletins . Types of OPMET exchange . Regional exchange – AMBEX scheme . Inter-regional OPMET exchange . Exchange of OPMET information through the satellite segment of the AFS . Other OPMET exchanges .
4.2 4.3 4.3.3 4.3.3 4.3.4 CCC	OPMET Data Type
4.2 4.3 4.3.3 4.3.3 4.3.4 CC 5.1	OPMET Data Type . OPMET bulletins . Types of OPMET exchange . Regional exchange – AMBEX scheme . Inter-regional OPMET exchange . Exchange of OPMET information through the satellite segment of the AFS . Other OPMET exchanges .
4.2 4.3 4.3.3 4.3.3 4.3.4 CC 5.1 5.2	OPMET Data Type . OPMET bulletins . Types of OPMET exchange . Regional exchange – AMBEX scheme . Inter-regional OPMET exchange . Exchange of OPMET information through the satellite segment of the AFS . Other OPMET exchanges . OMPOSITION OF AMBEX
4.2 4.3 4.3.3 4.3.4 4.3.4 5.1 5.2 5.3	OPMET Data Type . OPMET bulletins . Types of OPMET exchange . Regional exchange – AMBEX scheme . Inter-regional OPMET exchange . Exchange of OPMET information through the satellite segment of the AFS . Other OPMET exchanges . OMPOSITION OF AMBEX . Components of the AMBEX . Originating Station .
4.2 4.3 4.3.2 4.3.3 4.3.4 5.1 5.2 5.3 5.4	OPMET Data Type . OPMET bulletins . Types of OPMET exchange . Regional exchange – AMBEX scheme . Inter-regional OPMET exchange . Exchange of OPMET information through the satellite segment of the AFS . Other OPMET exchanges . OMPOSITION OF AMBEX . Components of the AMBEX . Originating Station . National OPMET Center (NOC).
4.2 4.3 4.3.2 4.3.2 4.3.4 5.1 5.2 5.3 5.4 5.5	OPMET Data Type OPMET bulletins Types of OPMET exchange Regional exchange – AMBEX scheme Inter-regional OPMET exchange Exchange of OPMET information through the satellite segment of the AFS Other OPMET exchanges OMPOSITION OF AMBEX Components of the AMBEX Originating Station National OPMET Center (NOC). AMBEX Bulletin Compiling Centre (AMBEX BCC or, in brief, AMBEX centre).
4.2 4.3 4.3.2 4.3.3 4.3.4 5.1 5.2 5.3 5.4 5.5	OPMET Data Type OPMET bulletins Types of OPMET exchange Regional exchange – AMBEX scheme Inter-regional OPMET exchange Exchange of OPMET information through the satellite segment of the AFS Other OPMET exchanges OMPOSITION OF AMBEX Components of the AMBEX Originating Station National OPMET Center (NOC). AMBEX Bulletin Compiling Centre (AMBEX BCC or, in brief, AMBEX centre). Regional OPMET Data Banks (RODB)
4.2 4.3 4.3.2 4.3.3 4.3.4 5.1 5.2 5.3 5.4 5.5 5.6	OPMET Data Type OPMET bulletins Types of OPMET exchange Regional exchange – AMBEX scheme Inter-regional OPMET exchange Exchange of OPMET information through the satellite segment of the AFS Other OPMET exchanges OMPOSITION OF AMBEX Components of the AMBEX Originating Station National OPMET Center (NOC). AMBEX Bulletin Compiling Centre (AMBEX BCC or, in brief, AMBEX centre). Regional OPMET Data Banks (RODB)
4.2 4.3 4.3.2 4.3.3 4.3.4 CCC 5.1 5.2 5.3 5.4 5.5 5.6	OPMET Data Type OPMET bulletins Types of OPMET exchange Regional exchange – AMBEX scheme Inter-regional OPMET exchange Exchange of OPMET information through the satellite segment of the AFS Other OPMET exchanges OMPOSITION OF AMBEX Components of the AMBEX Originating Station National OPMET Center (NOC). AMBEX Bulletin Compiling Centre (AMBEX BCC or, in brief, AMBEX centre). Regional OPMET Data Banks (RODB) Inter-regional OPMET Gateways (IROG).
4.2 4.3 4.3.2 4.3.3 4.3.4 5.1 5.2 5.3 5.4 5.5 5.6	OPMET Data Type OPMET bulletins Types of OPMET exchange Regional exchange – AMBEX scheme Inter-regional OPMET exchange Exchange of OPMET information through the satellite segment of the AFS Other OPMET exchanges OMPOSITION OF AMBEX Components of the AMBEX Originating Station National OPMET Center (NOC). AMBEX Bulletin Compiling Centre (AMBEX BCC or, in brief, AMBEX centre). Regional OPMET Data Banks (RODB) Inter-regional OPMET Gateways (IROG). IF EXCHANGE General Responsibilities and procedures to be followed by originating aerodrome meteorological offices (AMOs
4.2 4.3 4.3.2 4.3.3 4.3.4 5.1 5.2 5.3 5.4 5.5 5.6	OPMET Data Type OPMET bulletins Types of OPMET exchange Regional exchange – AMBEX scheme Inter-regional OPMET exchange Exchange of OPMET information through the satellite segment of the AFS Other OPMET exchanges OMPOSITION OF AMBEX Components of the AMBEX Originating Station National OPMET Center (NOC). AMBEX Bulletin Compiling Centre (AMBEX BCC or, in brief, AMBEX centre). Regional OPMET Data Banks (RODB) Inter-regional OPMET Gateways (IROG).

8. M	ETAR/SPECI EXCHANGE	
8.1	General	
8.2	Responsibilities of originating stations and NOCs	
8.3	Responsibilities of AMBEX Centres	
8.4	Format and content of METAR Bulletins	
8.5	Format and content of SPECI Bulletins	26
9. EX	XCHANGE OF SIGMET AND ADVISORIES	27
10. R	EGIONAL OPMET DATA BANKS (RODB)	28
11. IN	TER-REGIONAL OPMET EXCHANGE - IROG FUNCTIONS	29
	ANAGEMENT OF OPMET EXCHANGE UNDER THE AMBEX SCHEME	
12.1 12.2	OPMET Bulletins Update Procedure	
12.2		
12.2	•	
12.2		
12.3	OPMET Monitoring	
12.3		
12.3 12.4	3.2 Monitoring of Non-Scheduled OPMET data	
APPEN	NDIX A	32
APPEN	NDIX B	36
APPEN	NDIX C	40
APPEN	NDIX D	44
APPEN	NDIX E	45
APPEN	NDIX F	50
APPEN	NDIX G	58

ABBREVIATIONS AND ACCRONYMES

ADMIN Administrative

AFI Africa and Indian Ocean region of ICAO

AFMAG AFI MET Advisory Group

AFS Aerodrome flight information service

AFTN Aeronautical fixed telecommunication network

AIREP Air-report

AMBEX AFI MET Bulletins Exchange (System)

AMD Amend/Amended ANP Air Navigation Plan

APIRG AFI Planing and Implementation regional Group

ASIA/PAC Asia and Pacific Region of ICAO BCC Bulletin Compilation Centre

BRDO Banque Régionale des Données OPMET

COM Communications

ESAF East and South African (Office)

EUR Europe region of ICAO

FASID Facilities and Services Implementation Document

ICAO International Civil Aviation Organization

ICD Interface Control Document IROG Inter-regional OPMET gateway

ISCS International Satellite Communication System

MET Meteorology MET/SG MET Sub-group

METAR Aerodrome routine meteorological report

MID Middle East region of ICAO NAM North American region of ICAO

NOC National OPMET Centre

ODREP OPMET Data Regional Exchange Points
OMM Organisation Météorologique Mondiale
OPMET Operational meteorological (information)

RODB Regional OPMET Data Bank

SADIS Satellite Distribution of Aeronautical Information

SAM South African (Office)

SARP Standards and Recommended Practices [ICAO]

SIGMET Information concerning en-route weather phenomena which may affect the safety of

aircraft operation

SPECI Aerodrome special meteorological report (in meteorological code)

TAF Aerodrome forecast

TCA Tropical Cyuclone Advisory

TCAC TCA Centre

VAA Volcanic Ash Advisory

VAAC VAA Centre

WACAF Western and Central African (Office) of ICAO

WMO World Meteorological organization

1. INTRODUCTION

1.1 The Africa- Indian (AFI) Meteorological Bulletin Exchange (AMBEX) scheme was established by the **AF**I Planning and Implementation Regional Group (APIRG) in 1986. The scheme became operational in 1986 and has since then been successfully serving the ICAO AFI Region in the exchange of the required OPMET information.

Note: AFI Meteorological Advisory Group (AFMAG) was created by the LIM AFI (COM/MET/RAC) RAN Meeting in Lome April 1988 and established by APIRG/6 Meeting in November 1989.AFMAG was replaced by AFI Meteorology Sub Group (MET/SG) at APIRG/11 Nairobi 1998. AMBEX was implemented starting on 29 August 1986.

- AMBEX scheme was intended initially only for TAF exchanges. AIREPs and METAR were added to the scheme at a later stage and SIGMET, Volcanic Ash Advisory (VAA) and tropical Cyclone (TCA) has been added in this edition. The operation of the AMBEX scheme included exchange of OPMET bulletins between the originating tributary offices and the bulletin compiling centres, which, according to their functions and responsibilities, were classified as METAR Collection Centres, TAF Collection Centres and AIREP Collection Centre. The operational exchange has been carried out according to agreed transmission schedules; the bulletin contents were specified in the AMBEX Handbook.
- 1.3 The procedures described hereunder are based to a significant degree on corresponding procedures in use in the Regional OPMET Bulletin Exchange (AMBEX) Scheme (AFI). Although uniformity is desired, the AMBEX Scheme is not intended as a rigid scheme for the AFI Region where variations or adaptation of the basic principles appear more efficient. AMBEX centre authorities are strongly requested to suggest to the Secretary of the MET/SG any local changes that are considered desirable for the enhancement of the efficiency of the scheme.
- 1.4 Based on communications (COM) facilities of very limited capacity in the early seventies, the AMBEX scheme was strictly planned to accommodate only those OPMET exchanges considered vital for the flight operations. Over the years, the COM facilities have been improving considerably and the AMBEX scheme has been developed accordingly.
- 1.5 Recently, it has been identified that significant changes in the scheme were needed in order to make it compatible with the existing COM environment and satisfy the evolving user requirements. In view of this, APIRG adopted conclusions that called for further development of the AMBEX scheme according to the new operational requirements.
- 1.6 The AMBEX Handbook is the main guidance material providing detail on the procedures for OPMET exchange under the AMBEX scheme. The Handbook defines the responsibilities of the AMBEX centres and the procedures to be followed. It defines also the content and format of the AMBEX bulletins.
- 1.7 The AMBEX Handbook is published and kept up-to-date by the ICAO ESAF and WACAF Offices.

2. AMBEX SCHEME - GENERAL

2.1 Objective

- 2.1.1 The main purpose of the AFI Meteorological Bulletins Exchange (AMBEX) Scheme is to:
 - ensure the most efficient and economical exchange of operational meteorological (OPMET) information within the AFI Region as well as with the other ICAO regions to meet the requirements of users of OPMET information, and
 - ensure the implementation of the OPMET-related SARPs in Annex 3 and Annex 10, and the relevant provisions of the ICAO Air Navigation Plan (ANP) for the AFI Region in a highly efficient and standardized way.

2.2 Structure

2.2.1 The above objective is achieved by implementing a number of AMBEX collecting and disseminating centres (AMBEX centres), Regional OPMET data banks (RODBs)*, and inter-regional OPMET gateways (IROGs). All these operational units form the **AMBEX scheme.** In order to ensure seamless global exchange of the required OPMET information, the AMBEX Scheme should be developed in compliance with similar structures in the other ICAO regions, as well as with the aeronautical fixed system (AFS) satellite distribution systems used to disseminate OPMET data.

* Note: The AFI OPMET Regional Data BANKS are currently located in Dakar, Senegal and Pretoria, South Africa.

2.3 Products

2.3.1 The AMBEX scheme prepares and delivers to the aviation users the required OPMET information in the form of **bulletins.** The scheme should handle all types of OPMET information in alphanumeric bulletin form and should provide facilities and services for scheduled and non-scheduled delivery of OPMET information to users.

2.4 Communications -General

2.4.1 Use of AFS Components

According to Annex 3, 11.2," telecommunications facilities used for the exchange of operational meteorological information should be the aeronautical fixed service". The use the AFS for the OPMET exchange encompass two components:

- Use of terrestrial AFTN circuits; and
- Use of satellite distribution systems-SADIS.

2.4.2 Use of the AFTN

- 2.4.2.1 In the AMBEX scheme AFTN circuits are used for collection of the OPMET messages by the AMBEX centres and for regional and inter-regional exchanges of OPMET bulletins. The access to the regional OPMET data banks (request-reply service provided by the RODBs) is also provided through the AFTN.
- 2.4.2.2 OPMET bulletins transmitted via the AFTN shall be in encapsulated in the text part of the AFTN message format (Annex 3, Appendix 10, 2.1.4).
- 2.4.2.3 Transit times of the AFTN messages and bulletins containing OPMET information are specified in Annex 3, Appendix 10, 1.1
- 2.4.2.4 OPMET bulletins via AFTN should use the following **priority indicators:**
 - FF: SIGMET, AIREP SPECIAL, VAA,TCA and TAF amend (cf. Annex 10 Vol II, 4.4.1.1.3)
 - GG: TAF, METAR and SPECI (cf. Annex 10 VolI, 4.4.1.1.4)
- 2.4.2.5 **Filing times** of the bulletins should be according to Annex 3, Appendix 10, 2.1.2
- 2.4.3 Use of the Satellite Distribution System for aeronautical information (SADIS-operated by the UK)
- 2.4.3.1 SADIS satellite broadcast is used by the authorized users in the States for receiving global OPMET DATA.
- 2.4.3.2 FASID Table MET 7 of the AFI regional plans contains a list of authorized users for the SADIS broadcast.

2.5 <u>Use of the Internet</u>

- 2.5.1 Internet may be used to the dedicated internationally agreed circuits for exchange of meteorological data. An internet based FTP service to SADIS has been operational since 2002.
- 2.5.2 In future, it is intended that RODBs should also provide internet based facilities for retrieval of OPMET information. RODB Dakar is already using the Internet to provide METARs and TAFs.

2.6 Management

2.6.1 Monitoring of the OPMET exchange under the AMBEX Scheme, planning for improvements and preparation of proposals for any changes that may be necessary, are carried by the APIRG. In order to achieve these tasks, the AMBEX implementation status and planning is part of the agenda of the AFI MET Sub-group MET/SG.

Note: When necessary, contributory bodies may be established by APIRG or the MET Sub-group to deal with OPMET specific issues. The AFI OPMET Management Task Force, established by APIRG/16 is currently tasked to deal with all OPMET related issues in the AFI Region

2.6.2 Any proposals for amendments to the AMBEX Scheme , which States or international organizations concerned consider it necessary, due to changes in operational requirements for OPMET data or to developments of the AFS , should be forwarded for consideration by the ICAO Regional Offices of Dakar, Senegal and Nairobi, Kenya as the case my be.

2.7 **Documentation**

- 2.7.1 The AMBEX Handbook is the main guidance material related to the AMBEX Scheme. It should be kept up-to-date by the ICAO Regional offices referred to above coordinated by the Secretary of the OPMET Task Force in close coordination with the Secretary of the MET Sub-group.
- 2.7.2 The AFI OPMET Data Banks Interface Control Document(ICD) is a supplementary document which provides users with guidance on the interrogation procedures and the content of the RODBs.

3. DEFINITIONS AND SYMBOLS

- 3.1 Within the AMBEX Scheme, the following definitions and symbols are used:
 - i) <u>AMBEX</u>: <u>AFI MET Bulletins Exchange (Scheme)</u>;
 - ii) <u>AMBEX Bulletin</u>: A collection of AMBEX messages originating from MET offices within a collection area, always containing the same type of OPMET data and identified by an appropriate identifier. Bulletins should not exceed 1800 characters in length;
 - iii) <u>National OPMET center (NOC)</u>. Normally, a NOC is associated with the State's national AFTN centre/switch. The role of the NOC is to collect all OPMET messages generated by the originating stations in the State and to send them to the responsible AMBEX bulletin compiling center (AMBEX BCC). Some NOCs serve also as AMBEX BCCs. National regulations should be developed to ensure that NOCs disseminate the international OPMET data within their own State, as necessary.
 - AMBEX Bulletin Compiling Centre (BCC): AMBEX centres (former TCC, MCC or ACC, etc..) are responsible for collection of OPMET messages from the originating stations or NOCs in their area of responsibility and for compiling these messages into AMBEX bulletins. FASID Tables MET 4A and MET 4B determine the areas of responsibility (or, collection areas) of the AMBEX centres for METAR/SPECI, and TAF, respectively.
 - v) <u>OPMET Inter-regional Gateway (IROG)</u> A designated centre charged with the responsibility of exchanging OPMET data between stations within the AFI Region and in adjacent regions, as prescribed in this Handbook. The plan of OPMET data exchange between regions through an IROG is based on pre-determined distributions responsibilities, and/or on a request/reply basis;
 - vi) YPYX: Fifth, sixth, seventh and eighth letter of an addressee indicator to be used:
 - a) with the normal four-letter location indicators, to designate BCCs
 - b) with indicators for pre-determined distribution within a BCC collection area.
 - vii) Regional OPMET Data Bank (RODB): A centre charged with task to collect OPMET bulletins from AMBEX centres, handle all types of OPMET bulletins, provide facilities for "request-reply" service to authorized users, maintain a catalogue of bulletins, quality control the incoming bulletins and inform AMBEX centres on any deficiencies, monitor the OPMET traffic and report to the ICAO Regional Office on the results

Note: The designated RODB and their responsibilities are described in Appendix E

4. OPMET INFORMATION AND OPMET EXCHANGES

4.1 **OPMET Data Type**

4.1.1 The following OPMET data types should be handled by the AMBEX scheme:

Data type	Abbreviated name	WMO data type designator
Aerodrome reports	METAR	SA
	SPECI	SP
Aerodrome forecasts	TAF: 24 and 30 hour	FT
	SIGMET	WS
SIGMET information	SIGMET for TC	WC
	SIGMET for VA	WV
Volcanic ash and tropical	Volcanic Ash Advisory	FV
cyclone advisories	Tropical Cyclone Advisory	FK
Air-reports	AIREP SPECIAL (ARS)	UA
Administrative	ADMIN	NO

4.2 OPMET bulletins

- 4.2.1 The exchange of OPMET data is carried out through bulletins containing one or more meteorological messages (METAR, SPECI, TAF or other OPMET information). An OPMET bulletin contains messages of the same type.
- 4.2.2 The format of OPMET bulletins is determined by:
 - ICAO Annex 10, Aeronautical telecommunications, as regards the AFTN envelope of the bulletin;
 - WMO-No.386, WMO Manual on the Global telecommunication System, as regards the WMO abbreviated heading of the bulletin;
 - *ICAO Annex 3* and WMO-No.306, *Manual on Codes*, as regards the format and coding of the information included in the bulletin.

4.3 Types of OPMET exchange

4.3.1 Regional exchange – AMBEX scheme

- 4.3.1.1 The AMBEX scheme covers the exchange of OPMET information in the AFI region. It includes several types of exchanges as described below.
- 4.3.1.1.1 Regular Exchange under AMBEX. This is a scheduled exchange that encompasses collection of messages from the originating stations, compiling of bulletins and their dissemination according to predetermined distribution schemes. The collection and distribution is carried out at fixed times and the bulletin content is defined in the current Handbook.

- 4.3.1.1.2 *Non-regular exchange.* This includes:
 - a) Exchange on request (request-reply service). The RODBs store OPMET data and make them available on request.
 - b) Exchange of non-routine reports: SPECI; TAF AMD; SIGMET; TCA and VAA; ADMIN messages.;

4.3.2 Inter-regional OPMET exchange

4.3.2.1 Exchange of OPMET data between the AFI and the other ICAO Regions is carried out via designated centres, which serve as Inter-regional OPMET Gateways (IROG). An IROG is set up for sending/receiving specified OPMET data between AFI and every other ICAO region for which AFI OPMET data are required.

Note: The former name of these centres is ODREP.

4.3.2.2 Inter-regional OPMET exchange via IROGs is carried out through the ground segment of the AFS (currently, through the AFTN).

4.3.3 Exchange of OPMET information through the satellite segment of the AFS

- 4.3.3.1 The three satellite broadcasts provided by the United Kingdom (Satellite Distribution System for Aeronautical Information Relating to Air Navigation SADIS) and the United States (International Satellite Communication System ISCS/1 and ISCS/2), form another type of OPMET exchange, which is global in nature and is intended to cover the emerging requirement for global access to all available OPMET data.
- 4.3.3.2 All AFI data handled by the AMBEX scheme should be relayed to the SADIS for global broadcast.

4.3.4 Other OPMET exchanges

4.3.4.1 Where OPMET exchanges described in the above paragraphs are not sufficient, direct AFTN addressing should be utilized by the originating centres.

5 COMPOSITION OF AMBEX

5.1 Components of the AMBEX

- 5.1.1 AMBEX scheme involves a number of aeronautical meteorological stations, aeronautical telecommunication stations, aerodrome meteorological offices and other operational units. The following operational units should be considered as components of the AMBEX scheme:
 - Originating station
 - National OPMET center (NOC)
 - AMBEX bulletin compiling centre (BCC)-AMBEX Centre
 - Regional OPMET Data Banks (RODBs)
 - Interregional OPMET gateway (IROG).

5.2 <u>Originating Station</u>

5.2.1 It is an aeronautical meteorological station or an aerodrome meteorological office, or a forecasting office, or a MWO, or a TCAC, or a VAAC. The duties and responsibilities of these originating stations should be defined by the State's meteorological authority.

5.3 <u>National OPMET Center (NOC)</u>.

- 5.3.1 Normally, a NOC is associated with the State's national AFTN centre/switch. The role of the NOC is to collect all OPMET messages generated by the originating stations in the State and to send them to the responsible AMBEX bulletin compiling center (AMBEX BCC). Some NOCs serve also as AMBEX BCCs. National regulations should be developed to ensure that NOCs disseminate the international OPMET data within their own State, as necessary.
- **5.4** AMBEX Bulletin Compiling Centre (AMBEX BCC or, in brief, AMBEX centre).
- 5.4.1 AMBEX centres are responsible for collection of OPMET messages from the originating stations or NOCs in their area of responsibility and for compiling these messages into AMBEX bulletins. FASID Tables MET 4A and MET 4B determine the areas of responsibility (or, collection areas) of the AMBEX centres for METAR/SPECI and AIREP SPECIAL, and TAF, respectively.
- 5.4.2 The AMBEX centres are responsible for the transmission of the bulletins compiled by them to:
 - other AMBEX centres, according to predefined distribution lists, specific for each bulletin;
 - AFI RODBs (Dakar and Pretoria);
 - NOCs or other COM or MET offices in the States in their area of responsibilities, as agreed between the AMBEX centre and the States' authorities concerned.

Note: The former AMBEX scheme involved separate compiling centres for METAR and TAF (METAR Collection Centres, and TAF Collection Centres. In some cases, METAR from an aerodrome was compiled by one center, and the TAF from another center. The evolution of AMBEX should be towards unified AMBEX centers responsible for collecting/distributing of all OPMET data types within their area of responsibility.

5.5 Regional OPMET Data Banks (RODB)

5.5.1 Two centres have been designated by APIRG (APIRG/13 Conclusion 13/67, 2001), to serve as Regional OPMET Data Banks: Dakar and Pretoria. FASID Table MET 4C reflects the requirements for the operation of the AFI OPMET data banks to support the AMBEX Scheme.

5.5.2 The **main responsibilities** of the RODBs are defined, as follows:

- to support the AMBEX Scheme and to facilitate a regular exchange of OPMET information based on predetermined distribution within the AFI Region;
- to operate as Inter-regional OPMET Gateway (IROG) with responsibility of exchanging OPMET information between AFI Region and the adjacent Regions; and
- to provide facilities for request/response type of access to the stored OPMET data for users to obtain non-regular or occasional information.

Note. — The interrogation procedures applicable to the OPMET data banks and catalogues are provided in the "AFI Regional Interface Control Document (ICD) - OPMET Data Bank Access Procedures", published and maintained by the ICAO Regional Offices in Dakar and Nairobi

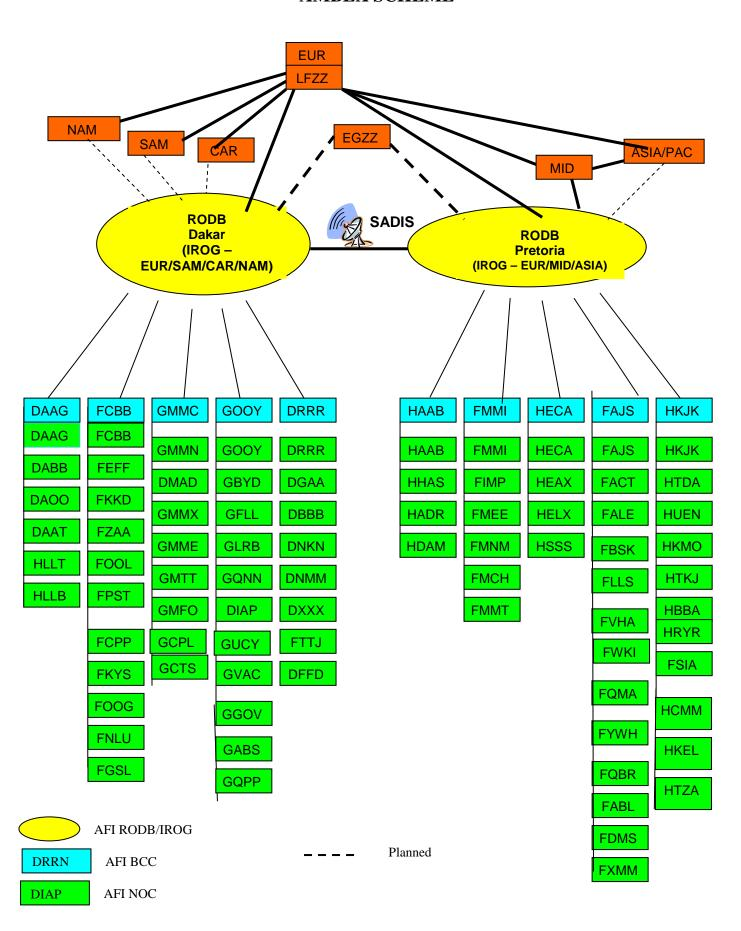
5.6 Inter-regional OPMET Gateways (IROG).

- 5.6.1 The Inter-regional OPMET Gateways in the AFI Region are the designated RODBs. Each RODB is assigned responsibility for exchange of OPMET information with other ICAO Regions. The responsibilities of the IROGs for AFI is shown in para. 11.1 of this Handbook.
- 5.6.2 Support to the SADIS broadcast. The RODBs and IROGs should facilitate the global exchange of OPMET data carried out through the SADIS satellite broadcast. In order to achieve this, close liaison should be maintained between the IROGs and the corresponding SADIS gateways. Availability of AFI data on SADIS should be monitored and any systematic shortfalls of data identified should be reported to the relevant ICAO regional office.

5.7 Structure of the AMBEX Scheme

5.7.1 The overall structure of the AMBEX scheme is presented in the following diagram

AMBEX SCHEME



6. TAF EXCHANGE

6.1 General

- 6.1.1 Aerodrome forecast (TAF) should be prepared by the aerodrome meteorological offices (AMOs) or other meteorological offices, designated for provision of TAF by the State's meteorological authority, for all international aerodromes, for which TAF is required according to FASID Table MET 1A of the AFI ANP.
- 6.1.2 All TAFs required should be included in the regular AMBEX exchange. In addition, TAFs from a number of other, including domestic aerodromes, required by the users, should also be included in the regular AMBEX exchange, if so agreed by the States concerned.

Notes:

- 1) The recent requirement by airlines is that TAF for all international aerodromes listed in AFI FASID Table MET 1A should be available through regular exchange and through the satellite distribution system SADIS..
- 2) SADIS User Guide (SUG) Annex 1 presents the requirements for OPMET data (METAR and TAF) by aviation users. When OPMET data from domestic airports (so called non-AOP airports) is required by users, the corresponding State is consulted on its agreement for providing this additional information. If the information is available and the State agrees to include it in the exchange, the additional airports are included in SUG Annex 1 and the State should provide the additional OPMET information on a continuous basis.
- 6.1.3 TAF exchanges not covered by the AMBEX Scheme, but required operationally, should be met by means of direct addressed AFTN messages.
- 6.1.4 The requirements for the exchange of 24 or 30-hour TAFs (so called "long" TAFs with WMO data designator FT), are set in FASID Table MET 1A of the ANP. "Short" TAFs with 9- or 12-hour period of validity (WMO data designator FC), are no longer issued by States in the AFI region
- 6.1.5 AMBEX messages and bulletins are normally sent via the AFTN. In exceptional circumstances, when the AFTN cannot give adequate support to AMBEX traffic, the temporary use of alternative existing communications systems should as far as possible be coordinated with the ICAO Regional Offices concerned.
- 6.1.6 Each AMBEX message and AMBEX bulletin should conform strictly to the Annex 10 message format.
- 6.1.7 Each AMBEX message and AMBEX bulletin should carry a WMO abbreviated heading (see **Appendix C**).
- 6.1.8 Each AMBEX message or bulletin, should terminate with an equal (=) sign (signal no. 22 of International Telegraph Alphabet no.2 in the figure case).
- 6.1.9 The procedures described in this Handbook are intended for the manual preparation of AMBEX messages and bulletins. It is not intended, however, that the Handbook precludes the use of automated or semi-automated procedures. When required, the procedures described hereunder should be modified and applied in a manner which will fully exploit the capabilities of the equipment available. The

AMBEX messages and bulletins produced by application of such modified procedures should be in a format compatible with the format described in this Handbook.

Responsibilities and procedures to be followed by originating aerodrome meteorological offices (AMOs) and NOCs

- 6.2.1 Originating AMOs (or other designated forecasting offices) should prepare the required TAF messages for the periods of validity indicated in **Appendix B**. TAFs should be sent by the AMOs or NOCs and to the responsible AMBEX center before the cut-off time set up by this centre.
- 6.2.2 Aerodrome meteorological offices in preparing TAF should follow strictly the template for TAF in Annex 3, Appendix 5 and the WMO TAF code form (FM 51-XII TAF, WMO No. 306, *Manual on Codes*, Volume I.1, Part A *Alphanumeric Codes*).
- 6.2.3 TAFs should be monitored by the originating AMOs and amended TAF (TAF AMD) should be issued according to the established criteria. Amended TAFs should be sent by the originating station to the responsible AMBEX centre with no delay. The optional group BBB should be used in the WMO abbreviated heading to indicate amended TAF in accordance with **Appendix C**.
- 6.2.4 TAF messages should be quality controlled by the originating meteorological offices and, when necessary, a corrected TAF (TAF COR) should be sent immediately after an error in an already transmitted message had been identified.
- 6.2.5 Within five minutes of the time of preparation of the TAFs, an AMBEX message should be filed for transmission to the BCC concerned.
- 6.2.6 Not later than five minutes after being filed for transmission, the AMBEX messages should be sent to the BCCs. This means that BCCs should have available AMBEX messages from all stations in their area of responsibility (AOR) within ten minutes of the times shown in column 6 of **Appendix B.**
- 6.2.7 The following is an outline of the procedures to be applied in preparing an AMBEX message at an office other than a BCC:

Parts o	of Message	Resulting Page Copy
a)	Priority Indicator and Address	GG DRRNYPYX
b)	Date and Time of Filing and Originator	281010 DGAAYMYX
c)	WMO Abbreviated Heading (see Appendix C)	FTGH31 DGAA 281000
d)	TAF	TAF DGAA 281030Z 2812/2912 13010KT 9000 BKN020 TEMPO 2816/2820 3000 DZ BKN005 OVC05 FM290430 17010KT 9999 BKN015 BKN100 =

e) Normal Ending.

- 6.2.8 If an amendment to a TAF previously issued becomes necessary, a new AMBEX message should be prepared and sent to the BCC concerned. The WMO abbreviated heading for this message should be the same as for the AMBEX message containing the original TAF, with the addition of the optional groups AAA, AAB, AAC etc. (to indicate the first, second, third etc. amendment to the original TAF). Optional groups are also used for sending delayed TAFs, RRA, RRB, RRC, etc and corrected TAFs CCA, CCB, CCC, etc in accordance with **Appendix C**.
- 6.2.9 TAFs for individual aerodromes in the AMBEX Scheme should not be addressed to aerodromes in those cases where the AMBEX Scheme already caters reliably for their dissemination.
- Requests for missing bulletins should be sent to the BCC responsible for compiling the bulletins and should be in the following format:

<u>Parts</u>	of Message	Resulting Page Copy
a)	Priority Indicator and Address of the BCC concerned	GG HKJKYPYX
b)	Date and Time of filing and Originator	051305 FMMIYMYX
c)	Text	RQM/SAYSSY, YBBN, YMML=
d)	Normal ending	NNNN.

Note: Certain BCCs may require AFTN addresses other than those of the BCCs themselves to be used for request messages. A list of such addresses will be compiled and included in the AMBEX Handbook.

6.2.11 Provisions concerning request messages to the AFI RODBs are given in the ICD of the Dakar and Pretoria RODBs.

Responsibilities and procedures to be followed the AMBEX Centres (BCCs)

- 6.3.1 AMBEX centres should collect TAFs from the AMOs and/or NOCs in their area of responsibility and compile TAF Bulletins according to **Appendix B**. The areas of responsibility, as far as practicable, should group together aerodromes and their alternates. AMBEX centres should ensure that TAFs within their area of responsibility have common periods of validity.
- 6.3.2 AMBEX centres should establish a cut-off time for reception of TAFs from AMOs and/or NOCs in their area of responsibility, e.g., 15 minutes before the filing/transmission times specified in **Appendix B**. At the cut-of time AMBEX centres should compile TAF bulletin(s) containing all prescribed aerodromes, without indicating any missing TAF with "NIL".
- 6.3.3 The filing time for 24- and 30-hour TAF bulletins should be **two hours** before the start of the validity period.
- 6.3.4 AMBEX centres should transmit the compiled TAF bulletins to other AMBEX centres and the RODBs according to the distribution lists as specified for each TAF bulletin in **Appendix B**.

Parts of Bulletin

- 6.3.5 AMBEX centres should transmit the TAF bulletins compiled by them, as well as TAF bulletins received from other AMBEX centres, as necessary, to the NOCs and/or other offices in the States in their area of responsibility, as agreed between the AMBEX centre and the meteorological authorities of the States concerned.
- 6.3.6 A TAF message received by a AMBEX centre after the scheduled transmission of the corresponding bulletin is a delayed TAF. The AMBEX centre should then prepare an AMBEX bulletin of all TAFs received. If a TAF is not available, for any reason, at the cut-off time, the latest **still valid** TAF for the missing station may be included instead.
- 6.3.7 Amended TAF (TAF AMD) received from an AMO or NOC should be distributed with no delay as an amended TAF bulletin to all recipients in the distribution list for the TAF bulletin, to which the originating aerodrome belongs. The optional BBB group should be used in the WMO bulletin heading accordingly.
- 6.3.8 Each BCC should establish a cut-off time for the reception of AMBEX messages from stations within its AOR. The cut-off time should be about **twenty minutes** after the times of preparation of TAFs shown in column 6 of **Appendix B.**
- 6.3.9 A new tape, containing the address, origin and WMO abbreviated heading of the bulletin, is prepared. The bulletin is then assembled by combining this new tape with the text portions of the AMBEX messages received and adding a normal ending. Details of the WMO abbreviated headings that should be used by BCCs in their bulletins are given in **Appendix C**.
- 6.3.10 AMBEX centres should disseminate their own bulletins to the stations listed in column 9 of **Appendix B**. This dissemination should take place some **thirty minutes** after the time for preparation of the TAFs shown in column 6 of **Appendix B**.
- 6.3.11 No addresses other than those listed in column 10 of **Appendix B** should be used except in response to request messages.
- 6.3.12 The following is an outline of the procedures to be followed by AMBEX centres in the preparation of AMBEX bulletins.

Resulting Page Copy

a) Priority Indicator and Address	GG DAZZYPYX FAJSYMYX FCZZXLBX GOOZZSNGX HAZZYPYX HEZZYPYX HKZZYPBX
b) Date and Time of Filing and Originator	281030 DRRNYPYX
c) WMO Abbreviated Heading (see Appendix B)	FTA033 DRRN 281000
d) TAFs received from the stations in the AOR, in order shown in column 2 of Appendix B	TAF DRRN 281010Z 2812/2912 24003KT 8000 BKN020 BECMG 2813/2815 SCT018CB BKN020 TEMPO 2817/2820 VRB03 TSRA SCT015CB BKN020 FM290600 16008KT 9999 BKN020 BKN120 =

TAF DGAA 281020Z 2812/2912 13010KT 9000 BKN020 TEMPO 2816/2820 3000 DZ BKN005 OVC050 FM290400 17010KT 9999 BKN015 BNK100 =

TAF DBBB 281030Z 2812/2912 26008KT 9000 BKN020 PROB30 TEMPO 2815/2818 3000 TSRA BKN005 SCT020CB FM290000 24006KT 9000 BKN010 =

TAF DNKN 281030Z 2812/2912 VRB03KT 9999 BKN015 PROB30 TEMPO 2813/2816 2000 FG BKN003 BKN010 FM282000 24006KT 9000 BKN020 =

TAF DNMM 281028Z 2812/2912 24006KT 9000 BKN020 PROB30 TEMPO 2814/2816 3000 DZ BKN005 BKN010=

TAF DXXX 281030Z 2812/2912 26008KT 9999 BKN015 BECMG 2815/2817 SCT015CB BKN020 TEMPO 2818/2820 22020G35KT 2000 TSRA SCT010CB BKN020 FM282030 26006 9999 BKN020 BKN100 =

TAF FTTJ 281030Z 2812/2912 12006KT CAVOK TEMPO 2818/2820 SCT030 =

TAF DFFD 281030Z 2812/2912 20004KT 9999 BKN020 BECMG 2814/2816 SCT018CB BKN020 TEMPO 2816/2818 24010KT TSRA SCT015CB BKN020 FM290600 22008KT 9999 BKN020 BKN100 =

e) Normal Ending NNNN.

- 6.3.13 TAFs received by an AMBEX Centre after the cut-off time, and which have still at least 6-hour validity left, should be included in one or more bulletins of delayed TAFs. The WMO Abbreviated Heading for such bulletins should be the same as for the bulletin from which the TAFs are missing, with the addition of the optional groups RRA, RRB, RRC etc. (to indicate the first, second, third etc. bulletin of delayed TAFs), in accordance with **Appendix C**, paragraph 4.
- 6.3.14 When an AMBEX centre receives amended TAFs from originating stations or NOCs, it should prepare bulletins of amended TAFs. The WMO abbreviated heading for such bulletins should be the same as for the bulletin containing the original TAF, with the addition of the optional groups AAA, AAB, AAC etc. (to indicate the first, second, third etc. amendment to TAFs in the original bulletin), in accordance with **Appendix C**, paragraph 4.
- 6.3.15 "NIL" to indicate a missing TAF should not be used in AMBEX bulletins.
- 6.3.16 If an AMBEX centre finds it impossible to meet the specified filing times due to systematic late receipt of TAFs from originating stations or NOCs, it should reach an agreement with these stations on another filing time for their AMBEX messages and thereafter propose to the Secretary of the AFI MET/SG that this filing time be incorporated in the Handbook.
- 6.3.17 In addition to its own AMBEX bulletins, each BCC should distribute bulletins received from other BCCs to the MET offices within its originating stations or NOCs.

6.4 Format and content of TAF bulletins

6.4.1 Issuance and period of validity:

6.4.1.1	24- and 30-hour TAFs should be issued at intervals of six hours, with the period of validity
beginning at o	one of the main synoptic hours (00, 06, 12, 18 UTC), as shown in the table below.

Synoptic hours	24-hou	ır TAF	30-hour TAF		
(UTC)	Period of validity	Filing Time	Period of validity	Filing Time	
00	00-24	22 (-1)*	00-06 (+1)	22 (-1)*	
06	06-06	04	06-12 (+1)	04	
12	12-12	10	12-18 (+1)	10	
18	18-18	16	18-24 (+1)	16	

^{*}Note: "-1" indicates the previous day and "+1" indicates the next day

- 6.4.1.2 All TAFs in a AMBEX TAF bulletin should have a common period of validity. It is not allowed to mix "long" and "short" TAFs in one bulletin.
- 6.4.2 Each TAF message in a TAF bulletin should start with the code word TAF followed by the ICAO location indicator (CCCC) of the aerodrome and the date/time group (YYGGggZ), indicating the official time of issuance. Corrected TAF messages, should start with TAF COR. Amended forecasts should start with TAF AMD.
- 6.4.3 The use of the BBB group in the WMO heading for delayed, corrected, or amended TAFs is described in **Appendix C**.
- 6.4.4 The following is an outline of the format to be applied by a AMBEX centre in preparing a TAF bulletin, containing "long" TAFs (24 or 30 hour):

Parts of Message	AMBEX FT Bulletin
AFTN header	
Priority Indicator and Address	GG YBBBYPYX
Date and Time of filing and Originator	271104 ZBBBYPYX
WMO Abbreviated Heading	FTCI31 ZBBB 271100
TAF messages	TAF ZBAA 271000Z 2712/2812=
	TAF ZBTJ 271000Z 2712/2818=
AFTN Normal Ending	NNNN

6.4.5 A missing TAF in a non TAF bulletin should be indicated with "NIL", as shown in the following example:

TAF VTBD 281000Z NIL=

6.4.6 A cancelled TAF in a TAF bulletin should be indicated with "CNL", as shown in the following example:

TAF VTBD 281000Z 2812/2912 CNL=

7. SPECIAL AIREP EXCHANGE

7.1 The meteorological watch offices (MWO) are responsible for collection through their associated ATS units of special air reports (AIREP SPECIAL) received from aircrafts within their FIR or CTA.

Note: – Routine air-reports received by data-link communications should be relayed directly to the WAFCS by the ATS unit.

7.2 MWOs should collect all special air-reports and prepare one-hour collectives in the form of a UA bulletin for transmission to the responsible AMBEX centre at the time specified by the AMBEX centre.

Notes:

- 1) The transmission of air-reports to the WAFCs as required by Annex 3 should be arranged by the meteorological authorities concerned.
- 2) MWOs should follow the special requirements for the dissemination of special airreports as defined by Annex 3,
- 7.3 AFI FASID Table 2B describes the exchange of SIGMET and special AIREP reports procedures.

8. METAR/SPECI EXCHANGE

8.1 General

- 8.1.1 Hourly METAR reports should be prepared by all international aerodromes listed in FASID Table MET 1A. METAR should be issued **on an hour intervals** for those aerodromes, included in the HF VOLMET broadcasts (cf. FASID Table ATS 2 HF Radiotelephony VOLMET Broadcasts), or D-VOLMET.
- 8.1.2 METAR from all international aerodromes listed in Table AOP 1 of the Basic ANP and, in FASID Table MET 1A, should be included in the regular AMBEX exchange. In addition, METAR from a number of domestic aerodromes, required by the users, should also be included in the regular AMBEX exchange in accordance with para. 12.1.3, if so agreed by the States concerned.

Note:

SADIS User Guide (SUG) Annex 1 presents the requirements for OPMET data (METAR and TAF) by aviation users. When OPMET data from domestic airports (so called non-AOP airports) is required by users, the corresponding State is consulted on its agreement for providing this additional information. If the information is available and the State agrees to include it in the exchange, the additional airports are included in SUG Annex 1 and the State should provide the additional OPMET information on a continuous basis.

- 8.1.3 Description of the AFI METAR bulletins included in the regular AMBEX exchange, containing the responsible compiling AMBEX centre, WMO bulletin identification, and the list of aerodromes included in the bulletin, is given in **Appendix A**.
- 8.1.4 The official hour of observation to be included in the METAR bulletin heading is indicated in the table in **Appendix A**.
- 8.1.5 All METAR bulletins should be sent to both RODBs Dakar and Pretoria. AMBEX centres should exchange METAR bulletins according to the distribution lists given in **Appendix A**.
- 7.1.6 SPECI reports should be disseminated in the same way as the METAR reports originated by the same aerodrome.
- 8.1.7 Exchange of METAR/SPECI messages outside AMBEX scheme, if necessary should be carried out by direct AFTN addressed messages.

Responsibilities of originating stations and NOCs

- 8.2.1 The originating stations (aeronautical meteorological stations) and/or NOCs should prepare METAR messages for the observation times indicated in **Appendix A** and send them to their responsible AMBEX center.
- 8.2.2 SPECI should be prepared between the regular observation times, following the requirements set in Annex 3 and sent with no delay to the responsible AMBEX centre.
- 8.2.3 In preparing METAR and SPECI messages the originating stations should follow strictly the specifications for METAR and SPECI in Annex 3 (Chapter 4 and Appendix 3 including the template in Table A3-2) and the WMO METAR and SPECI code forms (FM 15-XII METAR and FM 16-XII SPECI, WMO No. 306, *Manual on Codes*, Volume I.1, Part A *Alphanumeric Codes*).

- 8.2.4 METAR messages should be sent to the responsible AMBEX centre before the cut-off time specified by the AMBEX centre, to allow for timely compilation of the METAR bulletin. If, for some reason, a METAR message has not been sent before the cut-off time, the originating station/NOC should send it as soon as possible after that, as a **delayed message**. The originating stations/NOCs should follow strictly the schedules specified for METAR messages and keep to a minimum the number of delayed messages.
- 8.2.5 METAR and SPECI messages should be quality controlled by the originating stations/NOCs and, when necessary, a corrected message should be sent immediately after an error in an already transmitted message had been identified.

Note: Procedures applying to the corrected and delayed messages are given in **Appendix C**.

Responsibilities of AMBEX Centres

- 8.3.1 AMBEX centres should collect METAR messages from the aerodromes in their area of responsibility and compile METAR bulletins, according to **Appendix A**. The content of bulletins and the order of stations in each bulletin should be kept fixed until a bulletin change is requested and coordinated according to the established procedure.
- 8.3.2 AMBEX centers should determine a cut-off time for the reception of METAR from the stations in their area of responsibility. At the cut-off time, the AMBEX centre should compile METAR bulletin(s) containing all prescribed aerodromes, indicating any missing METAR with "NIL".
- 8.3.3 At scheduled transmission times AMBEX centres should transmit the compiled METAR bulletins to other AMBEX centres and RODBs according to the distribution lists specified for each METAR bulletin in **Appendix A**. METAR bulletins should be filed for transmission not later than 5 minutes after the observation time.
- 8.3.4 AMBEX centres should transmit the METAR bulletins compiled by them, as well as bulletins received from other AMBEX centres, as necessary, to the NOCs and/or other offices in the States in their area of responsibility, as agreed between the AMBEX centre and the meteorological authorities of the States concerned.
- 8.3.5 A SPECI when received by an AMBEX centre should be sent as a SPECI bulletin to the same addresses, to which METAR from the issuing aerodrome are sent. Normally, a SPECI bulletin should contain a single SPECI.
- 8.3.6 The WMO heading of a SPECI bulletin should be constructed in the same way as the WMO heading of the METAR bulletin, which contains the aerodrome, for which the SPECI is issued, by using SP data type designator instead of SA.
- 8.3.7 A METAR message received by the AMBEX centre after the scheduled transmission of the corresponding bulletin is a delayed METAR. The AMBEX centre should send a delayed bulletin as soon as one or more delayed messages are received or at specified times after the scheduled bulletin time (e.g., the first delayed bulletin (RRA) issued 10 minutes after the regular time; the second delayed bulletin (RRB) issued 20 minutes after the regular time, etc.).
- 8.3.8 As soon as a corrected METAR or SPECI message is received from a station the AMBEX centre should transmit it as a corrected bulletin to all recipients.

8.4 Format and content of METAR Bulletins

- 8.4.1 Each METAR message in a METAR bulletin should start with the code word METAR followed by the ICAO location indicator (CCCC) of the aerodrome and the date/time group (YYGGggZ), indicating the official time of observation. Corrected METAR messages, should start with METAR COR.
- 8.4.2 The following is an example of the format to be applied in preparing a METAR bulletin by the AMBEX centre:

Parts of Message	AMBEX SA Bulletin
AFTN header	
Priority Indicator and Address	GG VTBBYPYX
Date and Time of filing and Originator	271304 ZBBBYPYX
WMO Abbreviated Heading	SACI31 ZBBB 271300
METAR messages	METAR ZBAA 271300Z =
S	METAR ZBTJ 271300Z=
AFTN Normal Ending	NNNN

Note: The inclusion of the code name METAR in front of each message in the METAR bulletin is compulsory.

- 8.4.3 The rules related to the use of the BBB group in the WMO abbreviated heading, in regard to delayed or corrected bulletins, are given in **Appendix C**.
- 8.4.4 For METARs, which are not available at the time of compilation of the bulletin, the code word NIL should be inserted following the date/time group indicating the time of the observation.

Example: METAR ZBTJ 271200Z NIL=

8.5 Format and content of SPECI Bulletins

8.5.1 A SPECI message included in a SPECI bulletin should start with the code word SPECI followed by the ICAO location indicator (CCCC) of the aerodrome and a date/time group (YYGGggZ) indicating the time of the observation of the meteorological conditions for which the SPECI is issued. Corrected SPECI messages, should start with SPECI COR. The following is an example of the format to be applied in preparing a SPECI bulletin by the AMBEX centre:

Parts of Message	AMBEX SP Bulletin
AFTN header	
Priority Indicator and Address	GG VTBBYPYX
Date and Time of filing and Originator	081647 ZBBBYPYX
WMO Abbreviated Heading	SPCI31 ZBBB 081645
SPECI message	SPECI ZBAA 081645Z =
AFTN Normal Ending	NNNN

9. EXCHANGE OF SIGMET AND ADVISORIES

- 9.1 SIGMET should be prepared by the meteorological watch offices (MWO) designated by the State's meteorological authority. The MWOs and their areas of responsibility are given in the FASID Table MET 1B of AFI ANP.
- 9.2 SIGMET should be distributed to the two RODBs, either directly or through the responsible AMBEX centre. The RODBs should make SIGMET messages available on request. In order to facilitate that, the originating MWOs, should use fixed WMO headings for their SIGMET bulletins as given in **Appendix E**.
- 9.3 SIGMET messages should be distributed to other ICAO regions and made available for uplink through SADIS. This distribution should be carried out through the relevant Inter-regional OPMET Gateways (IROGs).
- 9.4 Detailed information on the format of the SIGMET messages is provided in the AFI Regional SIGMET Guide, 9th edition, Amendment 2, June 2011, at the Web page

http://www.icao.int/wacaf/edocs/WACAF_Regional_SIGMET_Guide_en.pdf

- 9.5 Tropical Cyclone Advisories (TCAs) and volcanic ash advisories (VAAs) should be issued by the designated tropical cyclone and volcanic ash advisory centres (TCAC and VAAC), as indicated in the FASID Table MET 3A and MET 3B.
- 9.6 The TCACs and VAACs should send the advisories to the RODBs. The RODBs should make TCAs and VAAs messages available as appropriate or on request. In order to facilitate that, the originating TCACs and VAACs should use fixed WMO headings for their TCA and VAA bulletins as given in **Appendix E**
- 9.7 VAA and TCA messages should be distributed to other ICAO regions and made available for uplink through SADIS. This distribution should be carried out either directly by the VAACs and TCACs or through the relevant Inter-regional OPMET Gateway (IROG) such as Toulouse, France.

10. REGIONAL OPMET DATA BANKS (RODB)

10.1 The AFI Regional OPMET Data Banks and the AFTN addresses to be used for direct access to the banks are shown below:

RODB	AFTN ADDRESS	AMBEX CENTRES AND AREA OF RESPONSIBILITY
Dakar	GOOYYZYZ	Alger/DAMM Brazzaville/FCBB Casablanca/GMMC Dakar/GOOO Niamey/DRNN
Pretoria	FAJSYMYX	Addis Ababa/HAAB Antananarivo/FMMI Cairo/HECA Johannesburg/FAJS Nairobi/HKNA

10.2 Responsibilities:

- 10.2.1 Collect OPMET bulletins from the AMBEX centres in the area of responsibility and store them in a data base.
- Handle all type of OPMET bulletins, as described in p. 3.1.1.
- 10.2.3 Provide facilities for "request-reply" service to the authorized users.
- Maintain a catalogue of bulletins and introduce changes to the bulletins when necessary according to the established procedures.
- 10.2.5 Quality control the incoming bulletins and inform the AMBEX centres of any discrepancies or shortfalls.
- 10.2.6 Monitor the OPMET traffic by carrying out regular tests on the availability and timeliness of the bulletins; report to the ICAO Regional Office on the results.
- 10.3 The interrogation procedures applicable to the designated RODBs and the OPMET information stored are presented in the AFI Regional Interface Control Document (ICD) OPMET Data Bank Access Procedures.
- 10.4 Guidance on the management and quality control is provided in chapter 12 of this Handbook.

11. INTER-REGIONAL OPMET EXCHANGE - IROG FUNCTIONS

11.1 Inter-regional OPMET Gateways (IROGs) are designated in the AFI Region for the the purpose of exchanging OPMET data between the AFI and the other ICAO Regions, as shown in the table below.

AMBEX IROG For Exchange of OPMET data between Regions						
Dakar	AFI and EUR; SAM, NAM, CAR; MID, ASIA/PAC as backup to Pretoria					
Pretoria	AFI and MID; ASIA/PAC, EUR; SAM, NAM, CAR as backup to Dakar					

- 11.2 IROGs and their functions are described at **Appendix D.** IROGs arrange for relaying all AMBEX bulletins to a corresponding OPMET Gateway in the other ICAO regions concerned. In particular:
 - Dakar IROG relays all AFI bulletins to ROC Toulouse in the EUR Region, which serves the EUR, SAM, NAM and CAR Regions, and should receive and store all required OPMET bulletins from these Regions;
 - Pretoria IROG relays all AFI bulletins to ROC Toulouse in the EUR Region and IROG Bangkok in the ASI/PAC Regions, and should receive and store all required OPMET bulletins from MID, ASIA/PAC, EUR, SAM Regions;
- 11.3 The following principles are applied to IROGs:
 - a) IROGs should have reliable and efficient AFTN connection to the regions, for which they have exchange responsibilities, with adequate capacity to handle the OPMET data flow between the regions;
 - b) IROGs should be associated with AFTN relay centres capable of handling efficiently the volume of traffic anticipated;
 - c) IROGs should be capable of handling all OPMET data types, as described in para.4.1.1.
- 11.4 In order to avoid duplication of the OPMET traffic and information, all inter-regional OPMET exchange should be directed through the IROGs. Inter-regional exchange via direct AFTN addressing from the originator or AMBEX centre to recipients in the other ICAO Regions should be avoided, except when bilateral or other agreements require such direct exchanges.

12. MANAGEMENT OF OPMET EXCHANGE UNDER THE AMBEX SCHEME

12.1 OPMET Bulletins Update Procedure

12.1.1 Information for changes of AMBEX bulletins should be disseminated to all AMBEX centres and national OPMET centres (NOC) concerned well in advance in order to allow the centres to introduce the necessary changes to their message handling systems. In this regard, a lead time period of two months (*or two AIRAC cycles*) is considered appropriate.

- 12.1.2 The AMBEX centre planning the change, should send a notification by e-mail or fax to the ICAO Office, Dakar or Nairobi with copy to all AMBEX Focal Points. The notification should include detailed information of the changes and the proposed time schedule. The Regional Office should inform all other ICAO Regional Offices of the changes to be introduced and the effective date of implementation.
- 12.1.3 All requests by users for changes to AMBEX bulletins should be addressed to the ICAO Regional Office concerned. The Regional Office should carry out the necessary coordination with the Sates and AMBEX centres concerned. The duration of the coordination process should be minimized so that the period between the user request and the implementation of the change (if agreed) should normally be less than 3 months.

12.2 Quality Management of OPMET Exchange under the AMBEX Scheme

12.2.1 Objectives and Scope

- 12.2.1.1 **Objectives:** Develop a management system that provides general guidance on procedures applied to OPMET exchange, which includes quality control aspects and introduces a non-real-time monitoring for OPMET exchange.
- 12.2.1.2 **Scope:** Management of OPMET data exchange will be organized in the following sections:

Quality Control	Data quality control applies to OPMET validation and correction during data
	processing and during preparation of messages
OPMET	Monitor and evaluate the performance indicators for the scheduled OPMET data
monitoring	

12.2.2 Quality Control – General Requirements

- 12.2.2.1 Quality control (QC) consists of examination of OPMET data at NOCs, AMBEX Centres and RODBs to check the messages for formatting and coding errors, as well as, for time and space consistency.
- 12.2.2.2 OPMET data should be checked in real time or as close to it as possible, at the first point, i.e., the originator, which may be: meteorological station, aerodrome meteorological office or meteorological watch office. Errors may occur during coding or transcription of meteorological messages by the observer or forecaster. The originating office should apply quality control procedures during data processing and preparation of messages, in order to eliminate the main sources of errors.
- 12.2.2.3 The national OPMET centre (NOC) should apply QC procedures on the incoming messages from national sources and on the compiled national bulletins.
- 12.2.2.4 It is also advisable to apply QC checks at the AMBEX Centre, where the AMBEX bulletins are received or compiled. If automation is available it should be used, or partly assisted by computing facilities. The principle is that every message should be checked, preferably at the various points along the data chain.
- 12.2.2.5 The checks that have already been performed by originating offices and AMBEX Centres are usually repeated at the OPMET data banks. Erroneous messages found by the RODB should be either rejected or corrected by reference back to the source or by the data bank itself. Data corrected by the data banks should be flagged in the database for record purpose.

12.2.2.6 As a result of the quality control process described above, OPMET data of established quality will be used in the exchange and stored in the data banks. The RODBs should compile information with regard to errors that were found and compile records, such as the numbers and types of errors detected during quality control. Such non-conformities should be reported to ICAO Regional Office, Dakar or Nairobi for follow-up action.

12.2.3 Quality Control Procedures

12.2.3.1 General guidance on the quality control procedures for each type of OPMET is outlined in **Appendix F.**

12.3 **OPMET Monitoring**

12.3.1 Monitoring of Scheduled OPMET Data

- 12.3.1.1 The monitoring shall focus on the measurement of three performance indicators (PIs), viz., Compliance, Availability and Regularity indices of the scheduled, routine OPMET data (SA, FT, FC) exchanged in the region. The PIs are described in detail in **Appendix F**.
- 12.3.1.2 Monitoring Reference. The monitoring shall involve the recording and analysis of data provided by the AFTN circuit. The three PIs should be monitored against the respective AMBEX Tables.
- 12.3.1.3 Methodology: Data is monitored with reference to the procedures defined in **AppendixG** the EUR OPMET Data Monitoring Procedures as produced by APIRG MET/SG (Bulletin Management Group).

12.3.2 Monitoring of Non-Scheduled OPMET data

- 12.3.2.1 Monitoring of non-routine OPMET data shall be executed for FK, FV, WC, WS, and WV.
- 12.3.2.2 Monitoring of SIGMET, VAA and TCA should be performed during the scheduled regional SIGMET tests in accordance with the procedures published by the Regional Offices, Dakar and Nairobi.
- 12.3.2.3 The monitoring results shall be presented in bulletin-oriented format, one line per bulletin indicating the abbreviated header (TTAAii CCCC YGGgg), the FIR/UIR where applicable, receipt time and originator.

12.4 AMBEX Focal Points

12.4.1 In order to facilitate exchange of information between the AMBEX centres a system of AMBEX focal points have been developed. Contact details of the persons designated as AMBEX focal points by the relevant State's authorities is provided in **Appendix I**.

APPENDIX A

AMBEX COLLECTION AND DISSEMINATION OF METAR (SA) BULLETINS

Table A: METAR

Explanation of Table

Column

- 1: Name of the AMBEX Centre (BCC) compiling the bulletin.
- 2. ICAO location indicator of the AMBEX Centre compiling the bulletin.
- 3. Bulletin identifier- The identifier to be used in the WMO abbreviated heading of AMBEX METAR bulletins prepared by the BCC in Column 1.
- 4. ICAO location indicator of the aerodrome forming part of the collection area of the BCC in Column 1.
- 5. Name of the aerodrome forming part of the collection area of the BCC in Column 1.
- 6. Preparation Times at which BCC in column 1 should prepare METAR bulletins for further dissemination.
- 7. Distribution of the bulletin to other AMBEX centres and RODBs Name of the AMBEX/RODB Centre
- 8. Distribution of the bulletin to other AMBEX centres and RODBs AFTN address of the AMBEX/RODB Centre.

Note: The RODB responsible for storing the bulletin is in bold

Notes:

- Aerodromes with shaded text are included in the HF VOLMET Broadcast
- 2 The RODB responsible for storing the bulletin is in bold
- 3 Non-AOP aerodeomes indicated in *italics*

AMBEX C	ENTRE		METAI	R BULLETIN		DISSEMINA	TION TO
Name CCCC		Bul. Id.	CCCC	Aerodrome	drome Prepar.	RODB/AMBEX	AFTN Adress
Name	ccc	Dui. Iu.	ccc	Acrourome	i i cpai.	Centre	
1	2	3	4	5	6	7	8
			HAAB	Addis Ababa		Addis Ababa	HAABYMYX
			HAAY	Asmara	H+10	Nairobi	HKZZYPBX
ADDIS	HAAB	SAEA3	HADR	Dire Dawa	11-10	Dakar	GOZZSNGX
ABABA		1	HDAM	Djibouti		Brazzaville	FCZZXLBX
						Niamey	DRZZNAZX
						Antananarivo	FMZZYPYY
						Cairo	HEZZYPYX
						Johannesburg	FAJSYMYX
			DAMM	Alger		Cairo	HEZZYPYX
			DABB	Annaba		Casablanca	GMZZYPYX
ALGER	DAMM	SAAF31	DAOO	Oran	H+10	Dakar	GOOYYZYZ
			DAAT	Tamanrasset		Niamey	DRZZNAZX
			DTTA	Tunis		•	
			HLLT	Tripoli			
			HLLB	Benghazi			
			FMMI	Antananarivo		Nairobi	HKZZYPBX
ANTANA	FMMI	SAI031	FMNM	M ahajanga	TT 10	Addis Ababa	HAZZYPYX
NARIVO			FIMP	Mauritius	H+10	Johannesburg	FAJSYMYX
			FMCH	Moroni		Nairobi	HKZZYPBX
			FMEE	Saint-Denis			
			FMMT	Toamasina			
			FCBB	Brazzaville		Dakar	GOOYYZYZ
			FCPP	Pointe Noire		Niamey	DRZZNAZX
			FEFF	Bangui		Addis Ababa	HAZZYPYX
	EGDD	G A A 3 601	FKKD	Douala	H+10	Johannesburg	FAJSYMYX
BRAZZA	FCBB	SAAM31		Yaounde		Nairobi	HKZZYPBX
VILLE				Kinshasa			
			FOOL	Libreville			
			FOOG	Port Gentil			
			FNLU	Luanda			
			FGSL	Malabo			
			FPST	Sao Tome			
			HECA	Cairo		Addis Ababa	HAZZYPYX
CAIRO	HEC 4	SAAF32	HEAX	Alexandria	U - 10	Nairobi	HKZZYPBX
CAIKU	HECA		HELX	Luxor	H+10	Antananarivo	FMZZYPYX
			HSSS	Khartoum		Niamey	DRZZNAZX
						Johannesburg	FAJSYMYX

AMBEX CENTRE			METAI	R BULLETIN	DISSEMINATION TO		
Name	CCCC	Bul. Id.	CCCC	Aerodrome	Prepar.	RODB/AMBEX Centre	AFTN Adress
1	2	3	4	5	6	7	8
CASA BLANCA	GMMC	SAMC31	GMMC GMAA GMMX GMME GMTT GCLP	Casablanca Agadir Marrakech Rabat Tanger Las Palmas	H+10	Alger Dakar Cairo	DAZZYPYP GOOYYZYZ HEZZYPYX
DAKAR	GOOY	SAA032	DIAP GBYD GABS GUCY GFLL GLRB	Tenerife Sur Dakar Abidjan Banjul Bamako Conakry Freetown Monrovia Nouadhibou Nouakchott Sal	H+10	Casablanca Alger Niamey Johannesburg Brazzaville Nairobi Addis Ababa Toulouse Dakar Rio de Janeiro	GMMCYPYX DAZZYPYP DRZZNAZX FAJSYMYX FCZZXLBX HKZZYPBX HAZZYPYX LFZZMAFI GOOYYZYZ SBGLYMYX
JOHANNE SBURG	FAJS	SAAP32	GGOV FAJS FABL FACT FALE FBSK FVHA FWKI FLLS FDMS FQBR FQMA FXMM FYWH	Bissau Johannesburg Bloemfontein Cape Town King Shaka Gaborone Harare Lilongwe Lusaka Manzini Beira Maputo Maseru Windhoek	H+10	Addis Ababa Antananarivo Brazzaville Cairo Dar Es Salaam Dakar Nairobi Toulouse Johannesburg Rio de Janeiro Bangkok Jeddah	HAZZYPYX FMZZYPYX FMZZYPYX FCZZXLBX HFZZYPYX HTDAYMYX GOOYYZYZ HKZZYPBX LFZZMAFI FAJSYMYX SBGLYMYX VTBDYMYX OEJDYPYX

AMBEX CENTRE			METAI	R BULLETIN	DISSEMINATION TO		
Name	CCCC	Bul. Id.	CCCC	Aerodrome	Prepar.	RODB/AMBEX Centre	AFTN Adress
1	2	3	4	5	6	7	8
NAIROBI	НКЈК	SAEA32	HKJK HKMO HTDA HTKJ HBBA HUEN HRYR FSIA	Nairobi Mombasa Dar-Es-Salaam Kilimanjaro Bujumbura Entebbe Kigali Mahe		Addis Ababa Antananarivo Johannesburg Brazzaville Dakar Cairo Niamey	HAABYPYX FMZZYPYX FAJSYMYX FCZZXLBX GOZZSNGX HEZZYPYX DRZZNAZX
NIAMEY	DRRN	SAAO33	HCMM DRRN DGAA DBBB DNKN DNMM DXXX FTTJ DFFDY	Mogadishu Niamey Accra Cotonou Kano Lagos Lome N'djamena Ouagadougou	H+10	Addis Ababa Alger Cairo Brazzaville Dakar Johannesburg Nairobi	HAZZYPYX DAZZYPYP HEZZYPYX FCZZXLBX GOOYYZYZ FAJSYMYX HKZZYPBX

APPENDIX B

AMBEX COLLECTION AND DISSEMINATION OF LONG TAF (FT) BULLETINS

Table B: FT TAF

Explanation of the Table

Column

- 1: Name of the AMBEX Centre (BCC) compiling the bulletin.
- 2. ICAO location indicator of the AMBEX Centre compiling the bulletin.
- 3. Bulletin identifier- The identifier to be used in the WMO abbreviated heading of AMBEX TAF (FT) bulletins prepared by the BCC in Column 1.
- 4. ICAO location indicator of the aerodrome forming part of the collection area of the BCC in Column 1.
- 5. Name of the aerodrome forming part of the collection area of the BCC in Column 1.
- 6. Bulletin Filing Time The latest filing times for AMBEX bulletins containing TAFs with the validities listed in Column 8.
- 7. Start of validity period
- 8. TAF validity
- 9. Distribution of the bulletin to other AMBEX centres and RODBs Name of the AMBEX/RODB Centre
- 10. Distribution of the bulletin to other AMBEX centres and RODBs AFTN address of the AMBEX/RODB Centre

Notes: 1 The RODB responsible for storing the bulletin is in bold

AMBEX CENTRE			TAF BULLETIN						DISSEMINATION TO	
Name	CCCC	Bul. Id.	CCCC	Aerodrome	Filing Tiùme	Start of validity		RODB/ AMBEX Centre	AFTN Adress	
1	2	3	4	5	6	7	8	9	10	
ADDIS	HAAB	FTEA31	НААВ	Addis Ababa	0400 1000 1600 2200	0600 1200 1800 0000	30h	Addis Ababa Nairobi Dakar Brazzaville	HAABYMYX HKZZYPBX GOZZSNGX FCZZXLBX	
ADADA	ABABA	FTEA39	HAAY HADR HDAM	Asmara Dire Dawa Djibouti	0400 1000 1600 2200	0600 1200 1800 0000	24h	Niamey Antananarivo Cairo Johannesburg	DRZZNAZX FMZZYPYY HEZZYPYX FAJSYMYX	
ALGER	DAMM	FTAF39	DAMM DABB DAOO DAAT DTTA HLLT HLLB	Alger Annaba Oran Tamanrasset Tunis Tripoli Benghazi	0400 1000 1600 2200	0600 1200 1800 0000	24h	Cairo Casablanca Dakar Niamey	HEZZYPYX GMZZYPYX GOOYYZYZ DRZZNAZX	
ANTANA NARIVO	FMMI	FTI031	FMMI FIMP FMEE FMCH	Antananarivo Mauritius Saint-Denis Moroni	0400 1000 1600 2200	0600 1200 1800 0000	30h	Nairobi Addis Ababa Johannesburg	HKZZYPBX HAZZYPYX FAJSYMYX HKZZYPBX	
			FMNM FMMT	Mahajanga Toamasina	0400 1000 1600 2200	0600 1200 1800 0000	24h	Nairobi		
BRAZZA VILLE	FCBB	FTAM31	FZAA FOOL FPST FGSL	Brazzaville Bangui Douala Kinshasa Libreville Sao Tome Malabo	0400 1000 1600 2200	0600 1200 1800 0000	30h	Dakar Niamey Addis Ababa Johannesburg	GOOYYZYZ DRZZNAZX HAZZYPYX FAJSYMYX	
		FTAM39	FCPP FKYS FOOG FNLU	Pointe Noire Yaounde Port Gentil Luanda	0400 1000 1600 2200	0600 1200 1800 0000	24h	Nairobi	HKZZYPBX	

AMBEX C	ENTRE	TAF BULLETIN						DISSEMINATION TO		
Name	cccc	Bul. Id.	CCCC	Aerodrome	Filing Tiùme	Start of validity		RODB/ AMBEX Centre	AFTN Adress	
1	2	3	4	5	6	7	8	9	10	
CAIRO	НЕСА		HECA HEAX HELX HSSS	Cairo Alexandria Luxor Khartoum	0400 1000 1600 2200	0600 1200 1800 0000	24h	Nairobi Antananarivo	HAZZYPYX HKZZYPBX FMZZYPYX DRZZNAZX FAJSYMYX	
CASA BLANCA	GMMC	FTMC31	GMMC GMAA GMMX GMME GMTT	Casablanca Agadir Marrakech Rabat Tanger	0400 1000 1600 2200	0600 1200 1800 0000	30h	Alger Dakar	DAZZYPYP GOOYYZYZ HEZZYPYX	
		FTMC39	GCLP GCTS	Las Palmas Tenerife Sur	1000 1600 2200	1200 1800 0000	24h	Cuiro	IIIZZ II IX	
DAKAR	GOOY	FTA032	GOOY GBYD GABS GFLL GLRB GQNN DIAP	Dakar Banjul Bamako Freetown Monrovia Nouakchott Abidjan	0400 1000 1600 2200	0600 1200 1800 0000	30h	Casablanca Alger Niamey Johannesburg Brazzaville	GMMCYPYX DAZZYPYP DRZZNAZX FAJSYMYX FCZZXLBX	
		FTA039	GUCY GQPP GVAC GGOV	Conakry Nouadhibou Sal Bissau	0400 1000 1600 2200	0600 1200 1800 0000	24h	Nairobi Addis Ababa Toulouse Dakar	HKZZYPBX HAZZYPYX LFZZMAFI GOOYYZYZ	
JOHANNE SBURG	FAJS	FTAP32	FAJS FACT FALE FBSK FVHA FWKI FLLS FQMA	Johannesburg Cape Town King Shaka Gaborone Harare Lilongwe Lusaka Maputo	0400 1000 1600 2200	0600 1200 1800 0000	30h	Addis Ababa Antananarivo Brazzaville Cairo Dar Es Salaam Dakar Nairobi	HAZZYPYX FMZZYPYX FCZZXLBX HFZZYPYX HTDAYMYX GOOYYZYZ HKZZYPBX	
			FQBR FABL FDMS FXMM FYWH	Beira Bloemfontein Manzini Maseru Windhoek	0400 1000 1600 2200	0600 1200 1800 0000	24h	Toulouse Johannesburg Rio de Janeiro Bangkok Jeddah	LFZZMAFI FAJSYMYX SBGLYMYX VTBDYMYX OEJDYPYX	

AMBEX C	ENTRE		TAF BULLETIN					DISSEMIN	ATION TO
Name	CCCC	Bul. Id.	CCC C	Aerodrome	Filing Tiùme	vəlidity		RODB/ AMBEX Centre	AFTN Adress
1	2	3	4	5	6	7	8	9	10
NA IDODI	IIVIV	FTEA32	HKJK HTDA HUEN	Nairobi Dar-Es-Salaam Entebbe	0400 1000 1600 2200	0600 1200 1800 0000		Antananarivo	HAABYPYX FMZZYPYX FAJSYMYX
NAIROBI	HKJK HKMO Mombasa FTEA39 HTKJ Kilimanjaro 0400 060 HBBA Bujumbura 1000 120 HRYR Kigali 1600 180	0600 1200 1800 0000	24h	Brazzaville Dakar Cairo	FCZZXLBX GOZZSNGX HEZZYPYX DRZZNAZX				
NIAMEY	DRRR		DRNN DGAA DBBB DNKN DNMM DXXX FTTJ	Niamey Accra Cotonou Kano	0400 1000 1600 2200	0600 1200 1800 0000	30h	Alger Cairo Brazzaville Dakar Johannesburg	HAZZYPYX DAZZYPYP HEZZYPYX FCZZXLBX GOOYYZYZ FAJSYMYX HKZZYPBX

APPENDIX C

WMO ABBREVIATED HEADINGS

(for use in AMBEX messages and bulletins)

1. Each AMBEX bulletin should have a WMO abbreviated heading in accordance with WMO No. 386, Manual on the Global Telecommunication System, Part II – Operational Procedures for the GTS. The symbolic form of the WMO abbreviated heading is as follows:

TTAAii CCCC YYGGgg (BBB)

- 2. Explanation of symbols
- 2.1. <u>TTAAii</u> TT This group is used in accordance with WMO No. 386, Manual on the Global Telecommunication System, Part II Operational Procedures for the GTS, Attachment II-5.
- 2.1.1 **TT** Data type designator, used for OPMET data as follows:

Data Type	Abbreviated Name	WMO data type designator TT
Aerodrome reports	METAR	SA
-	SPECI	SP
Aerodrome forecasts	TAF: 24 and 30 hour	FT
	9 and 12 hour	FC
SIGMET information	SIGMET	WS
	SIGMET for TC	WC
	SIGMET for VA	WV
Volcanic ash and	VAA	FV
tropical cyclone advisories	TCA	FK
Air-reports	AIREP	UA
Administrative	ADMIN	NO

- 2.1.2 **AA** Geographical designator, composed of two letters. according to WMO No. 386, Manual on the Global Telecommunication System, Part II Operational Procedures for the GTS, Attachment II-5, Table C1. The following principles shall apply:
 - a) For AMBEX bulletins containing OPMET data from a single State or territory, the AA designator should be chosen from Table C1, Part I Country or territory designators;
 - b) For AMBEX bulletins containing OPMET data from more than one State or territory, a suitable AA designator should be chosen from Table C1, Part II Area Designators;
 - c) The part of the Table C1, Part II Area Designators, which is relevant to the AMBEX scheme is reproduced bellow.
- 2.1.3 In AMBEX messages prepared by offices other than BCCs for transmission to BCCs, the following geographical designators should be used:

NOC	AA	NOC	AA
Abidjan	IV	Casablanca	MC
Accra	GH	Conakry	GN
Addis Ababa	ET	Cotonou	BJ
Aden	DY	Dakar	SG
Agadir	MC	Dar-es-Salaam	TN
Alger	AL	Djibouti	DJ
Alexandria	EG	Douala	CM
Annaba	AL	Durban	ZA
Antananarivo	MG	Entebbe	UG
Asmara	ET	Freetown	SL
Bamako	MI	Gaborone	BC
Bangui	CE	Harare	ZW
Banjul	GB	Jeddah	SD
Beira	MZ	Johannesburg	ZA
Beirut	LB	Kano	NI
Benghazi	LY	Khartoum	SU
Bissau	GW	Kigali	RW
Bloemfontein	ZA	Kilimanjaro	TN
Brazzaville	CG	Kinshasa	ZR
Bujumbura	BI	Lagos	NI
Cairo	EG	Las Palmas	CR
Cape Town	ZA	Libreville	GO
Lilongwe	MW	Niamey	NR
Lomé	TG	Nouadhibou	MT
Luanda	AN	Nouakchott	MT
Lusaka	ZB	Oran	AL
Luxor	EG	Ouagadougou	HV
Madinah	SD	Pointe Noire	CG
Mahajanga	MG	Port Gentil	GO
Mahé	SC	Rabat	MC
Malabo	GQ	Riyadh	SD
Manzini	SV	Saint-Denis	RE
Maputo	MZ	Sal	CV
Marrakech	MC	Sao Tomé	TP
Maseru	LS	Tamanrasset	AL
Mauritius	MA	Tanger	MC
Mogadishu	SI	Tenerife	CR
Mombasa	KN	Toamasina	MG
Monrovia	LI	Tunis	TS
Moroni	IC	Tripoli	LY
Nairobi	KN	Windhoek	NM
N'Djamena	CD	Yaounde	CM

2.1.4 In bulletins prepared by BCCs, the following geographical designators should be used:

BCC	AA	BCC	AA
Addis Ababa	EA	Casablanca	MC
Alger	AF	Dakar	AO
Antananarivo	IO	Johannesburg	AP
Brazzaville	AM	Nairobi	EA
Cairo	AF	Niamey	AO

- 2.1.5 **ii** Number used to differentiate two or more bulletins which contain data in the same code and which originate from the same geographical area and from the same originating centre. It shall be a number with a maximum of two digits. The IROGs may use numbers 36 to 38. The numbers 31 to 35, 39 shall be used in AMBEX bulletins for purposes other than those of IROG functions.
- 2.2 <u>CCCC</u>: ICAO location indicator of location preparing the AMBEX bulletin (BCCs) or AMBEX messages (offices other than BCCs).
- 2.3. **YYGGgg**: Date-time group. To be used as follows:
- 2.3.1 YY Day of the month
- 2.3.2 GGgg hours and minutes.
 - For METAR bulletins/messages: the standard time of observation in UTC.
 - For TAF bulletins: the full hour in UTC (the last two digits shall be 00) preceding the transmission time.
 - For all other bulletin/messages the time of compilation in UTC.
- 2.4. <u>BBB</u> Optional group indicating an amended, corrected or delayed bulletin.
- 2.4.1 An abbreviated heading defined by TTAAii CCCC YYGGgg shall be used only once. Consequently, if this abbreviated heading has to be used again for an addition, a correction or an amendment, it shall be mandatory to add an appropriate BBB indicator, which shall be added after the date-time group. The indicator BBB shall be used as defined below:
 - RRx for delayed routine meteorological messages/bulletins;
 - CCx for corrections to previously relayed messages/bulletins;
 - AAx for amendments to TAF messages/bulletins;
 - Pxx for segmenting a large set of information into several bulletins.
 - Note 1: The "x" above is an alphabetic character of A through X, indicating the sequential number of the irregular bulletin of certain type. For instance, for amended TAFs, AAA is used for the first amendment, AAB for the second, AAC for the third, etc; for delayed METARs or TAFs, RRA is used for the first delayed message, RRB for the second, etc.; and, for corrections to any OPMET bulletin, CCA is used for the first correction, CCB for the second, etc.
 - Note 2: The use of the third letter A, B, C, etc. permits differentiation between bulletins/messages

with the same type of information of the original bulletin/message. For example, assuming that a certain bulletin had the following abbreviated heading: "FTA031 DIAP 281000", a delayed bulletin containing TAF(s) which are missing from the original bulletin will bear the heading: "FTA033 DRRN 281000 RRA"; and a second delayed bulletin, containing additional missing TAF(s) will bear the heading: "FTA031 DIAP 281000 RRB".

Note 3: The following data designators should be used by BCCs:

	TAF	METAR
Addis Ababa	FTEA31 HAAB	SAEA 31
Audis Ababa	FTEA39 HAAB	SAEA 31
Alger	FTAF31 DAMM	SAAF 31
Antananarivo	FTIO31 FMMI	SAIO 31
Alitalialialivo	FTIO39 FMMI	SAIO 31
Brazzaville	FTAM31 FCBB	SAAM 31
Diazzaville	FTAM39 FCBB	SAAWI 31
Cairo	FTAF32 HECA	SAAF 32
Casablanca	FTMC31 GMMC	SAMC 31
Casabianca	FTMC39 GMMC	SAMC 31
Dakar	FTAO32 GOOY	SAAO 32
Dakai	FTAO39 GOOY	SAAO 32
Johannesburg	FTAP32 FAJS	SAAP 32
Jonannesburg	FTAP39 FAJS	
Nairobi	FTEA32 HKJK	SAEA 32
INAITOUI	FTEA39 HKJK	SAEA 32
Niamey	FTAO33 DRRN	SAAO 33
•		

APPENDIX D

EXCHANGE OF OPMET DATA BETWEEN THE AFI, EUR, MID AND ASIA REGION

IROGsRESPONSIBILITIES

1. DAKAR IROG

1.1. Outgoing responsibilities

1.1.1 The whole set of METAR, TAF, AIREP SPECIAL and SIGMET bulletins, as described in appendices A, B, C and D of this Handbook, received by RODB DAKAR shall be distributed to Rio de Janeiro and ROC Toulouse, which shall send them to the EUR ROCs deserving other adjacent regions and to the SADIS.

1.2. **Incoming responsibilities**

- 1.2.1 The bulletins containing the required international OPMET data as indicated in the FASID Table MET 1A (or 2A) shall be sent by Rio de Janeiro, Jedda and ROC Toulouse to IROG DAKAR, that shall send the bulletins following the States requirements.
- 1.2.2 Regular contacts with the adjacent IROG (s) shall insure the efficiency of the data exchange. A list of exchanged bulletins should be agreed and updated, as necessary.

2. PRETORIA IROG

2.1. **Outgoing responsibilities**

2.1.1 The whole set of METAR, TAF, AIREP SPECIAL and SIGMET bulletins, as described in appendices A, B, C and D of this Handbook received by RODB Pretoria shall be distributed to Rio de Janeiro, Jeddah, Bangkok and ROC Toulouse, that shall send to the EUR ROCs deserving other adjacent regions and to the SADIS

2.2. **Incoming responsibilities**

- 2.2.1 The bulletins containing the required international OPMET data as indicated in the FASID table MET 1A (or 2A) shall be sent by Rio de Janeiro, Jedda, Bangkok and ROC Toulouse to IROG PRETORIA, that shall send the bulletins following the States requirements.
- 2.2.2 Regular contacts with the adjacent IROG(s) should insure the efficiency of the data exchange. A list of exchanged bulletins should be agreed and updated, as necessary

APPENDIX E

AFI REGIONAL OPMET DATA BANKS AND SIGMET REQUIREMENTS

The AFI Regional OPMET Data Banks (RODBs) and the AFTN address to be used for direct access to the banks are shown below:

RODB	AFTN Address	AMBEX Centres of Responsibility
Dakar	GOOYYZYZ	Alger/DAMM,
		Brazzaville/FCBB
		Casablanca/GMMC
		Dakar/GOOO
		Niamey/DRNN
Pretoria	FAJSYMYX	Addis Ababa/HAAB,
		Antananarivo/FMMI
		Cairo/HECA
		Johannesburg/ (FAJS)**
		Nairobi/HKNA
		** BCC located at South African Weather Service HQ.

Responsibilities:

- 1. Collect OPMET bulletins from AMBEX centres in the area of responsibility and store them in the data base;
- 2. Handle all types of OPMET bulletins;
- 3. Provide facilities for "request-reply" service to authorized users;
- 4. Maintain a catalogue of bulletins and introduce changes to the bulletins when necessary according to established procedures;
- 5. Quality control the incoming bulletings and inform AMBEX centres on any deficiencies;
- 6. Monitor the OPMET traffic by carrying on regular test on the availability and timeliness of the bulletins; report to the ICAO Regional Office on the results.

APPENDIX E-1

WMO HEADINGS FOR SIGMET BULLETINS USED BY AFI METEOROLOGICAL WATCH OFFICES (MWOs)

EXPLANATION OF THE TABLE

- Col 1: State and name of the MWO
- Col 2: ICAO location indicator of the MWO
- Col 3: T₁T₂A₁A₂ii group of the WMO heading for the WS SIGMET bulletin
- Col 4: T₁T₂A₁A₂ii group of the WMO heading for the WC SIGMET bulletin (tropical cyclone)
- Col 5: T₁T₂A₁A₂ii group of the WMO heading for the WV SIGMET bulletin (volcanic ash)
- Col 6: ICAO location indicator of the FIR/CTA served by the MWO
- Col 7: Remarks

WMO HEADINGS FOR SIGMET BULLETINS USED BY AFI METEOROLOGICAL WATCH OFFICES

MWO Location	ICAO location	WMO S	IGMET Hea	adings	FIR/ACC	Remarks
				served		
	indicator	WS	WC	WV	ICAO	
		,			location	
					indicator	
1	2	3	4	5	6	7
ALGERIA	DAAL	WSAL31		WVAL31	DAAA	
ALGER/Baraki						
ANGOLA	FNLU	WSAN31		WVAN31	FNAN	
LUANDA/4 de Fevereiro						
BOTSWANA	FBSK	WSBC31	WCBC31	WVBC31	FBGR	
GABORONE/Sir Seretse						
Khama						
BURUNDI	HBBA	WSBI31		WVB131	HBBA	
BUJUMBURA/Bujumbura						
CANARY ISLANDS (Spain)	GCLP	WSCR31		WVCR31	GCCC	
GRAN CANARIA/Gran						
Canary, Canary I						
CAPE VERDE	GVAC	WSCV31		WVCV31	GVSC	
SAL I/Amilcar Cabral						
CHAD	FTTJ	WSCD31		WVCD31	FTTT	
N'DJAMENA/N'djamena						
CONGO	FCBB	WSCG31		WVCG31	FCCC	
BRAZZAVILLE/Maya-Maya						
D.R. CONGO	FZAA	WSZR31	WCZR31	WVZR31	FZAA	
KINSHASA/N'Djili						
EGYPT	HECA	WSEG31	WCEG31	WVEG31	HECC	
CAIRO/Cairo						
International						
ETHIOPIA	HAAB	WSET31		WVET20	HAAA	
ADDIS ABABA/Bole Intl						
ERITREA	HHAS	WSEI31		WVEI31	HHAA	
ASMARA						
GHANA	DGAA	WSGH31		WVGH31	DGAC	
ACCRA/Kotoka Int'l						
KENYA	НКЈК	WSKN31	WCKN31	WVKN31	HKNA	
KENYA/Jomo Kenyatta						
Int'l						
LIBERIA	GLRB	WSLI31		WVSL31	GLRB	
MONROVIA/Roberts Int'l						
LIBYAN ARAB JAMAHIRIYA	HLLT	WSLY31		WVLY31	HLLL	
TRIPOLI/Tripoli Int'l	TIMBAT	MOMO 2.1	T-T-CIM-CO-O	TATE TIME OF O	TENANANA	
MADAGASCAR	FMMI	WSMG31	WCMG20	WVMG20	FMMM	
ANTANANARIVO/Ivato	THE	ETGNETTO 1	T.T.C.D. 47.7.2.1	T.TT 73 /7 7 3 3	TOTAL T	
MALAWI	FWKI	WSMW31	WCMW31	WVMW31	FWLL	
LILONGWE/Lilongwe						
Int'l						

MWO Location	ICAO location indicator	WMO SI	GMET He	adings	FIR/ACC served	Remarks
		WS	WC	WV	ICAO location indicator	
1	2	3	4	5	6	7
MAURITIUS	FIMP	WSMA31		WVMA31	FIMM	
MAURITIUS/Sir Seewoosagur						
Ramgoolam Int'l						
MOROCCO	GMMC	WSMC31		WVMC31	GMMM	
CASABLANCA/Anfa						
MOZAMBIQUE	FQMA	WSMZ31	WCMZ20	WVMZ31	FQBE	
MAPUTO/Maputo Int'l						
NAMIBIA	FYWH	WSNM31		WVNM31	FYWH	
WINDHOEK/Hosea Kutako	DDDM	TAGNED 2.1		turnin 0.1	2222	
NIGER NIAMEY/Diori Hmani Int'l	DRRN	WSNR31		WVNR31	DRRR	
NIGERIA	DNKN	WSNI31		WVNI31	DNKK	
KANO/Mallam Aminu Kano	DINKIN	MSNI3I		MANT2T	DINKK	
Int'l						
RWANDA	HRYR	WSRW31		WVRW31	HRYR	
KIGALI/Gregoire Kayibanda	IIICIC	MOKMOT		MAKMOT	IIICIK	
SENEGAL	GOOY	WSSG31		WVSG31	G000	
Leopold Sedar Senghor	0001	MODGOT				
SEYCHELLES	FSIA	WSSC31	WCSC20	WVSC31	FSSS	
MAYE/Seychelles Int'l						
SOMALIA	HCMM	WSSI31		WVSI31	HCSM	
MOGADISHU/Mogadishu						
SOUTH AFRICA	FAJS	WSZA31	WCZA31	WVZA31	FACA	
JOHANNESBURG/Johannesburg					FAJA	
					FAJO	
SUDAN	HSSS	WSSU31		WVSU31	HSSS	
KHARTOUM/Khartoum						
TUNISIA	DTTA	WSTS31		WVTS31	DTTC	
TUNIS/Carthage						
UGANDA	HUEN	WSUG31		WVUG31	HUEC	
ENTEBBE/Entebbe Int'l						
UNITED REPUBLIC OF	HTDA	WSTN31	WCTN31	WVTN31	HTDC	
TANZANIA						
DAR-ES-SALAAM/Dar-es-						
Salaam	ET I C	MOGDO1		LITTED 2 1	DI DI	
ZAMBIA	FLLS	WSZB31		WVZB31	FLFI	
LUSAKA/Lusaka Int'l	1277117	MC 7142 1	WCZW31	WVZW31	E2117	
ZIMBABWE HARARE/Harare	FVHA	WSZW31	WC7M2T	W V Z W 3 I	FVHA	
UAVAVE\USTSTE						1

APPENDIX F

OPMET Quality Control and Monitoring Procedures

(To be developed and confirmed by the QC team of the OPMET Management Task Force)

1 Quality Control Procedures

1.1 OPMET Data Validation

1.1.1 The AMBEX Centres and RODBs should not modify the content of the meteorological data, e.g. visibility, QNH etc., but only items contained in the WMO bulletin headings, such as, location indicators or observation times.

1.1.2 WMO Abbreviated Heading (TTAAii CCCC YYGGgg BBB) Validation

TT	Message Type, shall comprise two alphabetical characters
AA	Location Indicator, shall comprise two alphabetical characters
ii	comprise two digits, from 01 to 99
CCCC	A 4-letter ICAO location indicator shall comprise 4 alphabetical characters
YYGGgg	The date time group of the bulletin, shall be configured to validate it with the current
	time
BBB	BBB is an optional group. The use of BBB group shall comply with the rules in the
	WMO abbreviated heading, in regard to delayed, corrected and amended bulletins.

Examples	After QC check
METAR with incorrect YYGGgg:	
	CADMO1 1/1/1/10 100020
SABM31 VYMD 100830 UTC	SABM31 VYMD 100830
VYMD 100830Z 18005KT 8000	VYMD 100830Z 18005KT 8000
FEW025 31/18 Q1000 =	FEW025 31/18 Q1000 =
The Property of the Property o	
TAF without AHL:	
112324 WIDDYMYX	FTID31 WIDD 112300
TAF WIDD 112324Z 1200/1224	TAF WIDD 112324Z 1200/1224
00000KT 4000 RA BKNT017	00000KT 4000 RA BKNT017
BECMG 1203/1205 20010KT	BECMG 1203/1205 20010KT
9000 SCT017=	9000 SCT017=
7000 SC1017=	7000 SC1017=
TAF with invalid BBB:	
FTBN31 OBBI 030525 AMD	FTBN31 OBBI 030525 AAA
TAF AMD OBBI 030525Z 0306/0406	TAF AMD OBBI 030525Z
16010KT CAVOK BECMG 0308/0312	0306/0406 16010KT CAVOK BECMG
33017KT 5000 PROB30 TEMPO	0308/0312 33017KT 5000 PROB30
0308/0314 0800 DU=	TEMPO 0308/0314 0800 DU=

1.1.3 METAR/SPECI Validation

For each individual METAR or SPECI within a bulletin the following additional fields shall be validated:

	METAR	SA
Prefix checks	METAR COR	SA
	SPECI	SP
	SPECI COR	SP
	The report shall have a valid date and time of observation,	
Observation Time YYGGggZ	including the character 'Z'. In a S	PECI bulletin, this group will be
	same as (or very close to) the YY	GGgg, part of the abbreviated
	bulletin heading.	
End-of-message format "="	Each METAR or SPECI report shall be terminated by the	
	"=" character.	

Examples	After QC check
METAR with Observation Time error:	
SAPK31 OPKC 030159 RRA	SAPK31 OPKC 030200 RRA
OPKC 030200 26004 8000 BKN020	OPKC 030200 26004 8000
27/23 Q1007 NOSIG=	BKN020 27/23 Q1007 NOSIG=
METAR with mistyped observation time:	
GA TO 21 WA DD 100100	GAYWAA WAADD 440400
SAID31 WADD 120100	SAXX31 WADD 120100
METAR WADD 121000Z 17004KT	METAR WADD 120100Z 17004KT
9999 FEW018CB SCT120 BKN300	9999 FEW018CB SCT120
28/26 Q1005=	BKN300 28/26 Q1005=
SPECI with incorrect Message Type, TT:	
SANZ31 NZKL 040000	SPNZ31 NZKL 040000 AAA
SPECI NZWP 040000Z 17005KT	SPECI NZWP 040000Z 17005KT
010V240 25KM FEW020 FEW020CB	010V240 25KM FEW020
SCT035 BKN050 18/15 Q1018	FEW020CB SCT035 BKN050
NOSIG=	
NOSIU-	18/15 Q1018 NOSIG=

1.1.4 TAF Validation

For each individual TAF within a bulletin, the following additional items shall be validated:

	TAF	FT or FC
Prefix checks	TAF COR	FT or FC
	TAF AMD	FT or FC
Issue Time YYGGggZ	If the field is included, it shall have a valid date and time of origin	
	of forecast including 'Z'.	
	Some TAFs are still produced with a 4-digit validity period. These	
Validity	shall be corrected by inserting a d	ate consistent with the current
$Y_1Y_1G_1G_1/Y_2Y_2G_2G_2$	date and the date time group of the bulletin header. If a TAF is	
	received without a validity period it shall be discarded.	
End-of-Message	Each forecast shall be terminated by the "=" character.:	
format "="		

Examples	After QC check
TAF with issue time error (wrong date):	
FCID31 WIII 181630	FCID31 WIII 181630
TAF WIII 041630Z 0418/0503	TAF WIII 181630Z 0418/0503
00000KT 9000 FEW025 BECMG	00000KT 9000 FEW025 BECMG
0422/0424 16005KT=	0422/0424 16005KT=
TAF with mistyped Validity Period:	
FTPH31 RPLL 132200	FTPH31 RPLL 132200
TAF RPLC 132200Z 1400/1428	TAF RPLC 132200Z 1400/1424
04006KT 9999 SCT036 BKN300	04006KT 9999 SCT036 BKN300
TEMPO 1400/1406 02010KT 5000	TEMPO 1400/1406 02010KT
-SHRA FEW020 BKN270	5000 –SHRA FEW020 BKN270
TX32/1405Z TN22/1421Z=	TX32/1405Z TN22/1421Z=
TAF with Validity error (wrong date):	
FCMS33 WMKK 170748	FCMS33 WMKK 170748
TAF	TAF
WMKK 170700Z 3009/3018	WMKK 170700Z 1709/1718
30005KT 9999 FEW017CB SCT140	30005KT 9999 FEW017CB
BKN270=	SCT140 BKN270=
TAF with 4-digit Validity period:	
FTXX31 WIDD 170121	FTXX31 WIDD 170121
TAF WIDD 0618 06010G20KT 9999	TAF WIDD 1706/1718 06010G20KT 9999
SCT018 BECMG 1712/1714	SCT018 BECMG 1712/1714 00000KT 7000
00000KT 7000=	

1.1.5 SIGMET Validation

CCCC on the AHL	A valid 4-letter ICAO location indicator indicating		
	the FIR for which the SIGMET	the FIR for which the SIGMET was	
	SIGMET for TS, CB,	WS	
Prefix checks	TURB, ICE, MTW, DS and		
	SS		
	SIGMET for VA	WV	
	SIGMET for TC	WC	
Validity Period	Shall have a valid period of val	Shall have a valid period of validity.	
DDHHMM/DDHHMM	Validity periods may be correct	Validity periods may be corrected if:	
	 Missing VALID string 	Missing VALID string	
	• Incorrect SIGMET number to	Incorrect SIGMET number format	
	Incorrectly formatted validity period		
]	. 1	
Note: For SICMET validation places refer to the formest described in the AEI (WACAE or ESAE)			

Note: For SIGMET validation, please refer to the format described in the AFI (WACAF or ESAF) Regional SIGMET Guide

Examples	After QC check
SIGMET without TTAAii:	
SIGMET OYSN 121525Z	WSXX31 OYSN 121525Z
OYSC SIGMET 1 VALID	OYSC SIGMET 1 VALID
121530/122130 OYSNSANAA	121530/122130 OYSNSANAA
FIR EMBD TS OBS/FCST	FIR EMBD TS OBS/FCST
OVER WESTERN AND SOUTHWESTERN	OVER WESTERN AND
MOUNTAINS AND COASTAL AREAS	SOUTHWESTERN
CB TOPS FL36 NC=	MOUNTAINS AND COASTAL
	AREAS CB TOPS FL36 NC=
SIGMET with incorrect number format	
WCPH30 RPLL 210445	WCPH30 RPLL 210445
SIGMET NO 01 VALID	SIGMET 01 VALID
210000/210600 RPLL TC OBS	210000/210600 RPLL TC OBS
N0830 E12900=	N0830 E12900 =
SIGMET with incorrect formatted validity period:	
WSIN90 VIDP 181800	WSIN90 VIDP 181800
VIDP SIGMET 06 VALID 18/1600	VIDP SIGMET 06 VALID
TO 18/2000 UTC VIDPDELHI	181600/182000 VIDPDELHI
FIR ISOL TS =	FIR ISOL TS =
WSSD20 OEJD 220503	WSSD20 OEJD 220503
OEJD SIGMET 01 VALID 220500	OEJD SIGMET 01 VALID
TO 220900 OEJN- JEDDAH FIR=	220500/220900 OEJN-JEDDAH FIR

1.2 Quality Control Methods

OPMET Data	Elements Defining	Control Methods
METAR	• AHL	Software verification
METAR COR	• Code name	
SPECI	Observation date/time	Manual validate
(SA,SP)		Periodic Quality Control & PI Monitoring
TAF	• AHL	Software verification
TAF AMD	Code name	
TAF COR	• Originating station ICAO location indicator	Manual validate
(FT,FC)	Date/time of issue	Periodic Quality Control & PI
	Date, time of starting, time of end of the period the forecast refers to	Monitoring
SIGMET	• AHL	Software verification
(WS, WC, WV)	SIGMET Sequence No	
	Date/time groups indicating the period of validity	Manual validate
	or variatty	Periodic SIGMET Quality
	Additional Checks (recommended):	Control Monitoring
	Name of the FIR or the CTA the	
	message is issued for	
	Location indicator of the MWO	
77.1 . 4.1	originating the message	
Volcanic Ash	Type of message	Software verification
Advisory FV	Issue date and time	Manual validate
ГУ	Addistrict Charles (management of the	Manual Vandate
	Additional Checks (recommended):	Periodic VA Quality Control
	Location indicator or name of the	Monitoring
	VAAC centre originating the message	_
Tropical Cyclone	Type of message	Software verification
Advisory	• Issue date and time	
FK	Additional Checks (recommended):	Manual validate
	 Location indicator or name of the 	
	TCAC centre originating the message	Periodic TC Quality Control Monitoring

2 OPMET Monitoring

2.1 Monitoring of Scheduled OPMET data

2.1.1 Performance Indicators (PIs). The indices to be used by the RODBs are based on those developed by the European BMG for monitoring the SADIS distribution (ref. SADISOPSG/8, IP/5 – *SADIS OPMET Performance Indices*).

(i) Compliance Index

The AMBEX Compliance index can be calculated from:

 $V_{\it bul\ compliance\ =\ }$

No of reports received for a bulletin

No of reports required for the bulletin

The Compliance Index is to assess the level of compliance to the AMBEX scheme. The determination of the compliance index is performed as follows:

- Total number of reports received for AMBEX bulletin during the monitoring period, include reports in the retard bulletins.
- Weed out correction and amendment bulletins, as these are re-transmitted messages, can be disregarded.

(ii) Availability Index

The availability index measures the current coverage of the OPMET distribution against the AMBEX exchange requirements. The determination of the availability index is performed on a daily basis from the data captured during the monitoring period. If at least one non-NIL report is received from the aerodrome during the 24-hour period, that aerodrome is considered to have been available. The daily availability index of a particular bulletin can be calculated as:

 $V_{\it bul\ availability\ =}$

No of aerodromes for which one or more non-NIL data type are received

No of aerodromes required in the bulletins

(iii) Regularity Index

The regularity index measures the consistency in the number of reports provided by an aerodrome. The computation of Regularity Index assumes that the number of report follows a normal distribution and attempts to ascertain the distribution characteristics (mean and standard deviation) from a set of data. These

characteristics are used to determine if subsequent number of reports from an aerodrome is "regular".

Denoting mean and standard deviation by μ and σ , a threshold report numbers (τ) can be established as:

$$\tau = \mu - \sigma$$

The threshold is a reporting characteristic of an aerodrome. If the subsequent daily number of reports meets or exceeds the threshold, it is considered "regular". The daily regularity index for a bulletin can be expressed as:

 $V_{\it bul\ regularity}$ =

No of aerodromes for which the number of reports equals or exceeds the threshold

No of aerodromes required in the bulletin

2.2 Monitoring of non-scheduled OPMET data

- 2.2.1 Monitoring of non-scheduled OPMET data should be executed for FK, FV, WC, WS, and WV types of bulletins.
- 2.2.2 The monitoring results should be presented in bulletin-oriented format, one line per bulletin indicating the abbreviated header (TTAAii CCCC YGGgg), the FIR/UIR where applicable, receipt time and originator.
- 2.2.3 Example non-routine OPMET monitoring result file formats:

TT	AAii	CCCC	YYGGgg	FIR/UIR Rx	Time	Origin
WS	PF21	NTAA	271004	NTTT	271004	NTAAYMYX
WS	IN90	VIDP	271000	VIDP	271007	VECCYMYX
WS	BW20	VGZR	271100	VGZR	271030	VGZRYMYX
WS	CI31	RCTP	271150	RCTP	271150	RCTPYMYX
WS	MS31	WMKK	272013	WBFC	272013	WMKKYMYX
WS	CI35	ZGGG	272225	ZGZU	272228	ZGGGYZYX
FV	AU01	ADRM	270323		270330	YMMCYMYX
FK	PQ30	RJTD	270500		270504	RJTDYMYX

Explanations to the table:

- TT: Type of bulletin FK, FV, WC, WS, WV

- AAii: Bulletin ID

- CCCC: Compiling Station

- YYGGgg: Standard time of report

- FIR/UIR: ICAO Location indicator of the FIR/UIR or blank (4 spaces) as applicable

- RxTime: Time of receipt - Origin: Originator address.

2.2.4 Analysis of Monitoring Results:

2.2.4.1 Each RODB collects and analyses the relevant result in order to determine the effectiveness and suitability of the quality management system and to highlight any possible improvement to ICAO Regional Offices, Dakar and Pretoria.

2.3 Examples of Monitoring Results – PI Measurements

The following tables show values of Compliance, Availability and Regularity Index for ASIA/PAC OPMET bulletins compiled by Singapore RODB in March 05:

TABLE A	ROBEX Compliance Index						
TABLE A	SA	FT	FC				
AE31 VECC	0.81						
AS31 VABB		0.99					
AS31 VTBB	0.96	0.99					
SA32 VABB		0.98					
AS32 VTBB		0.85					
AU31 YBBN	1.00	0.99	0.97				

Note: Entry dashed out (--) means no reports of this type (SA or FT) are required

TABLE B	Availability Index				
TABLE	SA	FT	FC		
AE31 VECC	0.98				
AS31 VABB		1.00			
AS31 VTBB	0.99	1.00			
SA32 VABB		0.99			
AS32 VTBB		0.96			
AU31 YBBN	1.00	1.00	1.00		
•	•	•	•		
•	•		•		

TABLE C		Regularity Index	
TABLE	SA	FT	FC
AE31 VECC	0.86		
AS31 VABB		0.96	
AS31 VTBB	0.93	0.96	
SA32 VABB		0.96	
AS32 VTBB		0.96	
AU31 YBBN	0.90	0.90	0.96
•	•	•	•
•	•	•	•

APPENDIX G

AMBEX FOCAL POINTS (December 2009....)

	State/Etat/ Organisation	Name/Nom et Prénom	Address/Adresse	E-mail	Fax	Telephone
1	Algeria					
2	Cameroon	ABONDO Cyrille	Chef de Service de la Météorologie Aéronautique	abondocyrille@yahoo.com	+237 22 30 33 62	+ 237 22 30 30 90
3	Congo	OLEMBE Alexis Laurence	B.P. 218 Brazzaville Aéroport CONGO	aolembe@yahoo.fr	+242 282 00 51	+242 972 16 77 / +242 411 48 95
4	Egypt					
5	Ethiopia					
6	Kenya					
7	France					
8	Madagascar	RAKOTONDRIANA Jérôme RABENASOLO	Direction Générale de la Météo, BP 1254 Antananarivo B.P. 46 Ivato Aéroport	madagascarmto@asecna.or g; jerome@asecna.mg mamyalain6@yahoo.fr	+261 202 258 115 +261 20 22 581 15	+ 261 33 12 108 05 +261 3410 034 54
		Mamitiana Alain	MADAGASCAR			
9	Morocco					
10	Niger	YERIMA Ladan	B.P. 1096 Niamey Aéroport NIGER	E-mail: yeriladan@yahoo.fr	+227 20 73 55 12	+227 94 85 22 27
11	Nigeria	IKEKHUA O. Felix Mrs. M. O. Iso	NIMET	felix ikekhua@yahoo.com maryottuiso@yahoo.com	+234 9 4130710 +234 9 4130711	+234 1 477 16 62 +234 9 4130709 + 234 9 4130710
12	Senegal (Rapporteur)	DIEME Saïdou	ASECNA Sénégal	saidoudieme@yahoo.fr	+221 33 820 06 00 +221 33 820 02 72/	+221 33 869 22 03

				saidoudieme@yahoo.fr	+221 33 820 06 00	: +221 77 652 53 87
			B.P. 8132 Dakar Aéroport Yoff			
			SENEGAL			
13	South Africa					
14	United Kingdom					
	(RU)					
15	ASECNA	NGOUAKA	ASECNA DG	ngouakadie@asecna.org	+221 33 8234654	+221 33 8695714
		Dieudonné	BP 3144 Dakar, Sénégal			
16	IATA	ZOO-MINTO'O	Adjoint au Directeur régional	ZooMintooP@iata.org	+2711 523 2702	+2711 523 27 00
		Prosper	de l'IATA			
17	WMO/OMM					
18	EUR BMG					
19	IROG Toulouse					
20	ASIA/PAC/M TSF					

To be updated by Dakar and Pretoria RODB Managers

IMPLEMENTATION OF AFI OPMET DATA CATALOGUE

Catalogue Section 1:

METAR/SPECI, FT TAF and FC TAF

Structure of the tables:

- ICAO region
- State
- name of the airport
- CCCC ICAO location indicator
- IATA code (when available, XXX if not)
- the required types of reports (Y when available, N if not).

The tables are sorted by ICAO regions:

- ° AFI
- ° ASIA/PAC
- ° CAR/SAM
- ° EUR
- ° MID
- ° NAM
- ° NAT

then by State and by CCCC location indicator for each State.

A	N	IN	EX	1	_	A	\mathbf{FI}

Adrar/Touat-Cheikh Sidi Mohamed Belkebir DAUA AZR Y Y N N									
Name of Aerodrome	CCCC	IATA	AOP	SA	SP	FC	FT		
Adrar/Touat-Cheikh Sidi Mohamed Belkebir	DAUA	AZR	Y	Y	Y	N	N		
Alger/Houari Boumediene	DAAG	ALG	Y	Y	Y	N	Y		
Annaba/Rabah Bitat	DABB	AAE	Y	Y	Y	N	Y		
Bechar/Boudghene Ben Ali Lotfi	DAOR	CBH		Y	Y	Y	N		
Bejaia/Soummam-Abane Ramdane	DAAE	BJA		Y	Y	Y	N		
Biskra	DAUB	BSK		Y	Y	Y	N		
Bou Saada	DAAD	BUJ		Y	Y	N	N		
Constantine/Med Boudiaf	DABC	CZL	Y	Y	Y	N	Y		
Djanet/Tiska	DAAJ	DJG		Y	Y	Y	N		
El Golea	DAUE	ELG		Y	Y	N	N		
El Oued/Guemar	DAUO	ELU		Y	Y	Y	N		
Ghardaia/Noumerat-Moufdi Zakaria	DAUG	GHA	Y	Y	Y	N	N		
Ghriss	DAOV			Y	Y	Y	N		
Hassi Messaoud/Oued Irara-Krim Belkacem	DAUH	HME	Y	Y	Y	N	N		
Illizi/Takhamalt	DAAP	WZ		Y	Y	Y	N		
In Guezzam	DATG	INF		Y	Y	Y	N		
In Salah	DAUI	INZ	Y	Y	Y	N	N		
Jijel/Ferhat Abbas	DAAV	GJL		Y	Y	Y	N		
Oran/Es Senia Y T	DAOO	ORN	Y	Y	Y	N	Y		
Tamanrasset/Aguenar	DAAT	TMR	Y	Y	Y	N	Y		
Tebessa/Cheikh Larbi Tebessi	DABS	TEE	Y	Y	Y	N	N		
Tiaret Abdelhafid Boussouf Ain Bou Chekif	DAOB	TID		Y	Y	Y	N		
Timimoun	DAUT	TMX		Y	Y	Y	N		
Tlemcen/Zenata-Messali El Hadj	DAON	TUM	Y	Y	Y	N	Y		
Touggourt/Sidi Mahdi	DAUK	TGR		Y	Y	Y	N		
Zarzaitine/In Amenas	DAUZ	IAM		Y	Y	N	N		
Al	FI - ANG	OLA							
Cabinda	FNCA	CAB		Y	Y	N	Y		
Huambo	FNHU	NOV	Y	Y	Y	N	N		
Luanda/4 De Fevereiro	FNLU	LAD	Y	Y	Y	N	Y		
AFI - ASCEN	ISION I. (United Ki	ngdom)						
ASCENTION I	FHAW	ASC		N	N	N	Y		
A	FI - BE	NIN							
Cotonou/Cadjehoun	DBBB	COO	Y	Y	Y	N	Y		
AFI	- BOST	WANA							
Francistown	FBFT	FRW	Y	Y	Y	N	N		
Gaborone/Sir Seretse Khama Int'l Y X F	FBSK	GBE	Y	Y	Y	N	Y		
Ghanzi	FBGZ			Y	Y	N	N		
Kasane	FBKE	BBK	Y	Y	Y	N	N		
Maun	FBMN	MUB	Y	Y	Y	N	N		
Selibe-Phikwe	FBSP		Y	Y	Y	N	N		

AFI - BRITISH INDIAN	OCEAN TI	ERRITORY	Y (United	Kingdo	om)		
Name of Aerodrome	CCCC	IATA	AOP	SA	SP	FC	FT
Diego Garcia (See/Voir/Ves "Kjdg")	FJDG			Y	Y	N	Y
AFI	- BURKIN	IA FASO					
Bobo Dioulasso	DFOO	BOY	Y	Y	Y	N	N
Ouagadougou/Aeroport	DFFD	OUA	Y	Y	Y	N	Y
A	FI - BUR	UNDI					
Bujumbura	HBBA	BJM	Y	Y	Y	N	Y
AF	I - CAME	ROON					
Douala/Aeroport	FKKD	DLA	Y	Y	Y	N	Y
Garoua	FKKR	GOU	Y	Y	Y	N	N
Maroua/Salak	FKKL	MVR	Y	Y	Y	N	N
N'gaoundere	FKKN	NGE	Y	Y	Y	N	N
Yaounde/Nsimalen	FKYS	NSI	Y	Y	Y	N	Y
AFI - CA	NARY ISL	ANDS (Spa	ain)				
Fuerteventura Y	GCFV		Y	Y	Y	N	Y
Gran Canaria Y	GCLP		Y	Y	Y	N	Y
Hierro	GCHI		Y	Y	Y	N	N
La Palma	GCLA		Y	Y	Y	N	N
Lanzarote	GCRR		Y	Y	Y	N	Y
Tenerife Norte (Ad Civil)	GCXO		Y	Y	Y	N	Y
Tenerife Sur/Reina Sofia	GCTS		Y	Y	Y	N	Y
AFI	- CAPE	VERDE					
Amilcar Cabral/Sal Island	GVAC	SID	Y	Y	Y	N	Y
Praia	GVNP		Y	Y	Y	N	N
Sao Pedro/Sao Vicente Island	GVSV		N	Y	Y	N	Y
AFI - CENT	RAL AFRI	CAN REP	UBLIC				
Bangassou	FEFG	BGU	N	Y	Y	N	N
Bangui/M'poko	FEFF	BGF	Y	Y	Y	N	Y
Berberati Y F	FEFT	BBT	Y	Y	Y	N	N
	AFI - CH	AD					
Moundou	FTTD	MQQ	N	Y	Y	N	N
N'djamena/Hassan Djamous	FTTJ	NDJ	Y	Y	Y	N	Y
Sarh	FTTA	SRH	N	Y	Y	N	N
Al	FI - COM	OROS					
Dzaoudzi Pamandzi	FMCZ		Y	Y	Y	N	N
Moroni/Ihahaia	FMCH	HAH	Y	Y	Y	N	Y
	AFI - CON	NGO					
Brazzaville/Maya-Maya	FCBB	BZV	Y	Y	Y	N	Y
Dolisie	FCPD		N	Y	Y	N	N
Impfondo	FCOI		N	Y	Y	N	N
Ouesso	FCOU		N	Y	Y	N	N
Pointe Noire	FCPP	PNR	Y	Y	Y	N	Y
AFI	- COTE D	'IVOIRE					
Abidjan/Felix Houphouet Boigny	DIAP	ABJ	Y	Y	Y	N	Y
Bouake	DIBK	BYK	Y	Y	Y	N	N
Korhogo	DIKO	HGO	N	Y	Y	N	N
Man	DIMN	MJC	N	Y	Y	N	N
San Pedro	DISP	SPY	N	Y	Y	N	N
Yamoussoukro	DIYO	ASK	N	Y	Y	N	Y

AFI - DEMOCRA	TIC REPU	BLIC OF T	HE CON	[GO			
Name of Aerodrome	CCCC	IATA	AOP	SA	SP	FC	FT
Goma	FZNA	GOM	Y	Y	Y	N	N
Kalemie	FZRF	FMI	N	Y	Y	N	N
Kamina-Base	FZSA	KMN	N	Y	Y	N	Y
Kasese	FZOS		N	Y	Y	N	Y
Kindu	FZOA	KND	N	Y	Y	N	Y
Kinshasa/N'djili	FZAA	FIH	Y	Y	Y	N	Y
Kinshasa/N'dolo	FZAB	NLO	N	Y	Y	N	Y
Kisangani-Bangoka	FZIC	FKI	Y	Y	Y	N	N
Lubumbashi-Luano	FZQA	FBM	Y	Y	Y	N	N
Malebo	FZBN		N	Y	Y	N	Y
Mbandaka	FZEA	MDK	N	Y	Y	N	Y
Mbuji-Mayi	FZWA		N	Y	Y	N	N
A	FI - DJIB	OUTI					
Djibouti/Ambouli	HDAM	JIB	Y	Y	Y	N	Y
	AFI - EGY	YPT					
Abu Simbel	HEBL	ABS	N	Y	Y	N	Y
Alexandria / Intl	HEAX	ALY	Y	Y	Y	N	Y
Almaza Afb / Militar	HEAZ		Y	Y	Y	N	N
Aswan / Intl	HESN	ASW	Y	Y	Y	N	Y
Asyut / Intl	HEAT		Y	Y	Y	N	N
Borg El Arab / Intl	HEBA		N	Y	Y	N	Y
Cairo/Intl	HECA	CAI	Y	Y	Y	N	Y
El Arish / Intl	HEAR		N	Y	Y	N	Y
Hurghada / Intl	HEGN	HRG	Y	Y	Y	N	Y
Luxor / Intl	HELX	LXR	Y	Y	Y	N	Y
Marsa Alam / Intl	HEMA		N	Y	Y	N	N
Mersa Matruh	HEMM	MUH	N	Y	Y	N	Y
Port Said/ Intl	HEPS		N	Y	Y	N	Y
Shark El Oweinat / Intl	HEOW		Y	Y	Y	N	N
Sharm El Sheikh / Intl	HESH		Y	Y	Y	N	Y
St.Catherine / Intl	HESC		Y	Y	Y	N	Y
Taba / Intl	HETB	TCP	Y	Y	Y	N	Y
AFI - F	QUATORI	AL GUINE	1	•	_		
Bata	FGBT		N	Y	Y	N	N
Malabo	FGSL	SSG	Y	Y	Y	N	Y
	AFI - ERIT						
Asmara Ais/App/Com/Met/Twr	HHAS	ASM	Y	Y	Y	N	Y
Assab	HHSB		N	Y	Y	N	N
	FI - ETHI						
Addis Ababa/Bole Com/Met/Nof	HAAB	ADD	Y	Y	Y	N	Y
Dire Dawa	HADR	DIR	N	Y	Y	N	N
	AFI - GAI	1					
Franceville/Mvengue	FOON	HVB	Y	Y	Y	N	N
Libreville/Leon M'ba	FOOL	LBV	Y	Y	Y	N	Y
Moanda	FOOD	MFF	N	Y	Y	N	N
Port-Gentil	FOOG	POG	Y	Y	Y	N	N
	AFI - GAN			ı			
Banjul International	GBYD	BJL	Y	Y	Y	N	Y

A	FI - GHA	ANA					
Name of Aerodrome	CCCC	IATA	AOP	SA	SP	FC	FT
Accra/Kotoka International	DGAA	ACC	Y	Y	Y	N	Y
Kumasi	DGSI	KMS	Y	Y	Y	N	N
Tamale	DGLE		Y	Y	Y	N	N
A	FI - GUI	NEA					
Boke/Baralande	GUOK		N	Y	Y	N	Y
Conakry/Gbessia	GUCY	CKY	Y	Y	Y	N	Y
Faranah/Badala	GUFH	FAA	N	Y	Y	N	N
Kankan/Kankan	GUXN		Y	Y	Y	N	N
Labe/Tata	GULB		Y	Y	Y	N	N
N'zerekore/Konia	GUNZ		Y	Y	Y	N	N
AFI -	GUINEA	-BISSAU					
Bissau/Oswaldo Vieira Intl	GGOV	BXO	Y	Y	Y	N	Y
A	FI - KEN	NYA					
Eldoret/Intl	HKEL		Y	Y	Y	N	Y
Kisumu	HKKI	KIS	N	Y	Y	N	Y
Malindi	HKML	MYD	N	Y	Y	N	Y
Mombasa/Moi Intl.	HKMO	MBA	Y	Y	Y	N	Y
Nairobi/Jomo Kenyatta Airport	HKJK	NBO	Y	Y	Y	N	Y
Nairobi/Wilson	HKNW	WIL	N	Y	Y	N	Y
AF	I - LESC	ТНО					
Maseru Moshoeshoe	FXMM	MSU	Y	Y	Y	N	Y
Al	FI - LIBI	ERIA					
Monrovia/Roberts Intl	GLRB	ROB	Y	Y	Y	N	Y
Monrovia/Spriggs Payne	GLMR	MLW	N	Y	Y	N	Y
AFI - LIBYA	AN ARAB	JAMAHI	RIYA				
Benghazi/Benina	HLLB		Y	Y	Y	N	Y
Ghadames	HLTD		N	Y	Y	N	Y
Kufra	HLKF		N	Y	Y	N	N
Sebha	HLLS		Y	Y	Y	N	N
Tripoli/International	HLLT		Y	Y	Y	N	Y
AFI -	MADAG	SASCAR					
Antananarivo/Ivato	FMMI	TNR	Y	Y	Y	N	Y
Antsiranana/Arrachart	FMNA		Y	Y	Y	N	N
Mahajanga/Ph. Tsiranana	FMNM	MJN	Y	Y	Y	N	Y
Nosy-Be	FMNN	NOS	Y	Y	Y	N	N
Sainte-Marie	FMMS		Y	Y	Y	N	N
Toamasina	FMMT		Y	Y	Y	N	Y
Tolagnaro	FMSD		Y	Y	Y	N	N
AI	I - MAL	AWI					
Blantyre/Chileka	FWCL	BLZ	Y	Y	Y	N	N
Lilongwe/Kamuzu International	FWKI		Y	Y	Y	N	Y

	AFI - MA	LI					
Name of Aerodrome	CCCC	IATA	AOP	SA	SP	FC	FT
Bamako/Senou	GABS	BKO	Y	Y	Y	N	Y
Gao	GAGO	GAQ	Y	Y	Y	N	N
Kayes	GAKD	KLB	Y	Y	Y	N	N
Kidal	GAKL		Y	Y	Y	N	N
Mopti/Ambodedjo	GAMB	MZI	Y	Y	Y	N	N
Nioro	GANR	NIX	Y	Y	Y	N	N
Tombouctou	GATB	TOM	Y	Y	Y	N	N
AF	I - MAUR	ITANIA	•		•		
Atar	GQPA	ATR	Y	Y	Y	N	N
Kaedi	GQNK	KED	N	Y	Y	N	N
Nema	GQNI	EMN	Y	Y	Y	N	N
Nouadhibou	GQPP	NDB	Y	Y	Y	N	Y
Nouakchott/Aeroport	GQNN	NKC	Y	Y	Y	N	Y
Zoueratt/Tazadit	GQPZ		Y	Y	Y	N	N
Al	FI - MAUF	RITIUS	•	·	•	•	
Rodrigues/Plaine Corail Airport	FIMR	RRG	N	Y	Y	N	N
Sir Seewoosagur Ramgoolam Intl Airport	FIMP	MRU	Y	Y	Y	N	Y
A	FI - MOR	OCCO		·	•	•	
Agadir/Al Massira	GMAD	AGA	Y	Y	Y	N	Y
Al Hoceima/Cherif El Idrissi	GMTA		Y	Y	Y	N	N
Casablanca/Mohammed	GMMN	CMN	Y	Y	Y	N	Y
Errachidia/Moulay Ali Cherif	GMFK		Y	Y	Y	N	Y
Fes/Saiss	GMFF	FEZ	Y	Y	Y	N	Y
Laayoune/Hassan	GMML	EUN	N	Y	Y	N	Y
Marrakech/Menara	GMMX	RAK	Y	Y	Y	N	Y
Nador/El Aroui	GMMW	NDR	N	Y	Y	N	N
Ouarzazate	GMMZ	OZZ	Y	Y	Y	N	Y
Oujda/Angads	GMFO	OUD	Y	Y	Y	N	Y
Rabat/Sale	GMME	RBA	Y	Y	Y	N	Y
Tanger/Ibn Batouta	GMTT	TNG	Y	Y	Y	N	Y
Tan-Tan/Plage Blanche	GMAT		Y	Y	Y	N	N
Tetouan/Saniat R'mel	GMTN	TTU	Y	Y	Y	N	N
AFI	- MOZAN	IBIQUE	•	·	•	•	
Beira	FQBR	BEW	Y	Y	Y	N	Y
Maputo	FQMA	MPM	Y	Y	Y	N	Y
Nampula	FQNP	APL	N	Y	Y	N	Y
Quelimane	FQQL	UEL	N	Y	Y	N	Y
Tete/Chingodzi	FQTT	TET	N	Y	Y	N	Y
	FI - NAM	IBIA	•	•	•	•	
Hosea Kutako Intl Airport	FYWH	WDH	N	Y	Y	N	Y
Keetmanshoop	FYKT	KMP	Y	Y	Y	N	N
Walvis Bay	FYWB		Y	Y	Y	N	N

	AFI - NIC	GER										
Agades Sud	DRZA	AJY	Y	Y	Y	N	N					
Niamey	DRRN	NIM	Y	Y	Y	N	Y					
Zinder	DRZR	ZND	Y	Y	Y	N	N					
AFI - NIGERIA												
Name of Aerodrome	CCCC	IATA	AOP	SA	SP	FC	FT					
Abuja	DNAA	ABV	Y	Y	Y	N	Y					
Benin	DNBE	BNI	N	Y	Y	N	Y					
Calabar	DNCA	CBQ	Y	Y	Y	N	N					
Enugu	DNEN	ENU	N	Y	Y	N	Y					
Ibadan (New)	DNIB	IBA	N	Y	Y	N	Y					
Ilorin	DNIL	ILR	Y	Y	Y	N	N					
Jos	DNJO	JOS	N	Y	Y	N	Y					
Kaduna (New)	DNKA	KAD	Y	Y	Y	N	N					
Kano/Mallam Aminu Kano	DNKN	KAN	Y	Y	Y	N	Y					
Lagos/Murtala Muhammed	DNMM	LOS	Y	Y	Y	N	Y					
Maiduguri	DNMA	MIV	Y	Y	Y	N	N					
Port Harcourt	DNPO	PHC	Y	Y	Y	N	Y					
Sokoto	DNSO	SKO	Y	Y	Y	N	N					
AFI - REUNION (FRANCE)												
Saint Denis Gillo	FMEE	RUN	Y	Y	Y	N	Y					
A	AFI - RWA	NDA										
Kigali/Gregoire Kayibanda	HRYR	KGL	Y	Y	Y	N	Y					
AFI - SA	O TOME A	ND PRIN	CIPE									
Sao Tome/International,Sao Tome Island	FPST	TMS	Y	Y	Y	N	Y					
A	FI - SENI	EGAL										
Cap Skiring	GOGS	CSK	Y	Y	Y	N	N					
Dakar/Yoff	GOOY	DKR	Y	Y	Y	N	Y					
Saint Louis	GOSS	XLS	Y	Y	Y	N	N					
Tambacounda	GOTT	TUD	Y	Y	Y	N	N					
Ziguinchor	GOGG	ZIG	Y	Y	Y	N	N					
AF	I - SEYCH	IELLES										
Seychelles International	FSIA	SEZ	Y	Y	Y	N	Y					
AFI	- SIERRA	LEONE										
Freetown/Lungi	GFLL	FNA	Y	Y	Y	N	Y					
A	FI - SOM	ALIA		1		,						
Berbera	HCMI	BBO	Y	Y	Y	N	N					
Burao	HCMV		Y	Y	Y	N	N					
Egal International Airport	HCMH	HGA	Y	Y	Y	N	N					
Kisimayu	HCMK	KMU	Y	Y	Y	N	Y					
Mogadishu	HCMM	MGQ										

AFI	- SOUTH	AFRICA					
Name of Aerodrome	CCCC	IATA	AOP	SA	SP	FC	FT
Alexander Bay	FAAB	ALJ	N	Y	Y	N	N
Bloemfontein (Bloemfontein Airport)	FABL	BFN	Y	Y	Y	N	Y
Cape Town (Cape Town Internl Airport)	FACT	CPT	Y	Y	Y	N	Y
Durban (Durban International Airport)	FADN	DUR	Y	Y	Y	N	Y
East London	FAEL	ELS	N	Y	Y	N	N
George (George Airport)	FAGG	GJR	N	Y	Y	N	N
Kimberley (Kimberley Airport)	FAKM	KIM	N	Y	Y	N	N
Lanseria	FALA	HLA	Y	Y	Y	N	N
Mafikeng Intl. Ad	FAMM	MBD	Y	Y	Y	N	N
		MDD	Y	Y	Y	N	N
Nelspruit	FANS	INID	Y	Y	Y		Y
O.R Tambo International Airport	FAJS FAPI	JNB	Y	Y	Y	N N	N
Pietersburg (Civil) Port Elizabeth (Port Elizabeth Airport)	FAPE	PLZ	Y	Y	Y	N	N N
Rand	FAGM	1 12	Y	Y	Y	N	N
Upington	FAUP	UTN	Y	Y	Y	N	N
Waterkloof (Saaf)	FAWK	CIII	N	Y	Y	N	N
······································	AFI - SP.	AIN	1 11			1 11	11
Melilla	GEML		N	Y	Y	N	N
	AFI - SUI	DAN					
Dongola/Dongola	HSDN	DOG	N	Y	Y	N	Y
El Obeid/El Obeid International	HSOB	EBD	N	Y	Y	N	Y
Juba/Juba	HSSJ	JUB	Y	Y	Y	N	N
Kassala/Kassala	HSKA	KSL	Y	Y	Y	N	N
Khartoum/Khartoum (Civil Aviation Dept.)	HSSS	KRT	Y	Y	Y	N	Y
Port Sudan/Port Sudan	HSPN	PZU	Y	Y	Y	N	N
	FI - SWAZ	ILAND					
Manzini/Matsapha	FDMS	MTS	Y	Y	Y	N	Y
	AFI - TO		1			1	
Aeroport International Gnassingbe Eyadema	DXXX	LFW	Y	Y	Y	N	Y
Niamtougou	DXNG	LRL	Y	Y	Y	N	N
Sokode	DXSK	*****	N	Y	Y	N	N
D: 1 /7	AFI - TUN		*7	X 7	***	N T	*7
Djerba/Zarzis	DTTJ	DJE	Y	Y	Y	N	Y
Gabes Gafsa/Ksar	DTTG DTTF		N N	Y	Y Y	Y	Y
	DTMB	MIR	Y	Y	Y		Y
Monastir/Habib Bourguiba Sfax/Thyna	DTMB	SFA	Y	Y	Y	N N	N N
Tabarka/7 Novembre	DTKA	SIA	Y	Y	Y	N	N
Tozeur/Nefta	DTTZ	TOE	Y	Y	Y	N	Y
Tunis/Carthage	DTTA	TUN	Y	Y	Y	N	Y
- January Children	AFI - UGA					1 11	
Entebbe (Intl)	HUEN	EBB	Y	Y	Y	N	Y
AFI - UNITI				<u> </u>	1	1	<u> </u>
Dar Es Salaam	HTDA	DAR	Y	Y	Y	N	Y
Kilimanjaro	HTKJ	JRO	Y	Y	Y	N	Y
Mwanza	HTMW	MWZ	N	Y	Y	N	Y
Tanga	HTTG	TGT	N	Y	Y	N	Y
Zanzibar – Kisauni	HTZA	ZNZ	Y	Y	Y	N	Y

AFI -	WESTERN	AFI - WESTERN SAHARA											
El Aaiun	GSAI		Y	Y	Y	N	N						
Villacisneros	GSVO		Y	Y	Y	N	N						
AFI - ZAMBIA													
Livingstone	FLLI	LVI	Y	Y	Y	N	N						
Lusaka/Intl	FLLS	LUN	Y	Y	Y	N	Y						
Mfuwe	FLMF	NFU	Y	Y	Y	N	N						
Ndola	FLND	NLA	Y	Y	Y	N	N						
AFI - ZIMBABWE													
Harare International	FVHA	HRE	Y	Y	Y	N	Y						
J.M. Nkomo	FVBU	BUQ	Y	Y	Y	N	N						
Victoria Falls	FVFA	VFA	Y	Y	Y	N	N						

ANNEX 1 – ASIA/PAC

ASIA/PAC - AMERICAN SAMOA (UNITED STATES)											
Name of Aerodrome	CCCC	IATA	AOP	SA	SP	FC	FT				
Pago Pago International, Tutuila I.	NSTU	PPG	Y	Y	Y	N	Y				
ASIA	/PAC - AU	STRALIA									
Adelaide/Adelaide Intl	YPAD	ADL	Y	Y	Y	N	Y				
Alice Springs	YBAS	ASP	Y	Y	Y	N	Y				
Avalon	YMAV		N	Y	Y	N	Y				
Brisbane/Brisbane Intl	YBBN	BNE	Y	Y	Y	N	Y				
Broome/Broome Intl	YBRM	BME	N	Y	Y	N	Y				
Cairns/Cairns Intl	YBCS	CNS	Y	Y	Y	N	Y				
Canberra	YSCB	CBR	N	Y	Y	N	Y				
Christmas Island	YPXM		Y	Y	Y	N	Y				
Cocos (Keeling) Island Intl	YPCC	CCK	Y	Y	Y	N	Y				
Darwin/Darwin Intl	YPDN	DRW	Y	Y	Y	N	Y				
Dubbo	YSDU		N	Y	Y	N	Y				
Gold Coast	YBCG	OOL	N	Y	Y	N	Y				
Gove	YPGV		N	Y	Y	N	Y				
Hamilton Island	YBHM	HTI	N	Y	Y	N	Y				
Hobart	YMHB	HBA	Y	Y	Y	N	Y				
Kalgoorlie-Boulder	YPKG	KGI	N	Y	Y	N	Y				
Kununurra	YPKU	KNX	N	Y	Y	N	Y				
Learmonth	YPLM	LEA	N	Y	Y	N	Y				
Melbourne/Melbourne Intl	YMML	MLB	Y	Y	Y	N	Y				
Mount Isa	YBMA	ISA	N	Y	Y	N	Y				
Norfolk Island Intl	YSNF	NLK	Y	Y	Y	N	Y				
Pearce	YPEA		N	Y	Y	N	Y				
Perth/Perth Intl	YPPH	PER	Y	Y	Y	N	Y				
Port Hedland	YPPD	PHE	Y	Y	Y	N	Y				
Richmond, Nsw	YSRI	RCM	N	Y	Y	N	Y				
Rockhampton	YBRK	ROK	Y	Y	Y	N	Y				
Sydney/Sydney (Kingsford Smith) Intl	YSSY	SYD	Y	Y	Y	N	Y				
Tindal	YPTN		Y	Y	Y	N	Y				
Townsville/Townsville Intl	YBTL	TSV	Y	Y	Y	N	Y				
ASIA/I	PAC - BAN	IGLADES	H								
M.A. Hannan Intl. Chittagong	VGEG	CGP	Y	Y	Y	N	Y				
Zia Intl.Airport,Dhaka	VGZR	DAC	Y	Y	Y	N	Y				
ASI	A/PAC - B	HUTAN									
Paro/Intl	VQPR	PBH	Y	Y	Y	N	N				
ASIA/PAC	- BRUNEI	DARUSS	ALAM								
Brunei/Intl	WBSB	BWN	Y	Y	Y	N	Y				
ASIA	/PAC - CA	MBODIA									
Phnom Penh	VDPP	PNH	Y	Y	Y	N	Y				
Siem Reap	VDSR		Y	Y	Y	N	N				
•	SIA/PAC -	CHILE									
Isla De Pascua/Ad Mataveri	SCIP	IPC	Y	Y	Y	N	Y				

	ASIA/PAC -	CHINA					
Name of Aerodrome	CCCC	IATA	AOP	SA	SP	FC	FT
Beijing/Capital	ZBAA	NAY	Y	Y	Y	N	Y
Changchun/Longjia	ZYCC		N	Y	Y	N	Y
Changsha/Huanghua	ZGHA		Y	Y	Y	N	Y
Chengdu/Shuangliu	ZUUU	CTU	Y	Y	Y	N	Y
Chongqing/Jiangbei	ZUCK		Y	Y	Y	N	Y
Dalian/Zhoushuizi	ZYTL	DLC	Y	Y	Y	N	Y
Fuzhou/Changle	ZSFZ		Y	Y	Y	N	Y
Gaoxiong	RCKH	KHH	Y	Y	Y	N	Y
Guangzhou/Baiyun	ZGGG	CAN	Y	Y	Y	N	Y
Guilin/Lianjiang	ZGKL	KWL	Y	Y	Y	N	Y
Haikou/Meilan	ZJHK	HAK	N	Y	Y	N	Y
Hangzhou/Xiaoshan	ZSHC	HGH	Y	Y	Y	N	Y
Harbin/Taiping	ZYHB	HRB	Y	Y	Y	N	Y
Hefei/Luogang	ZSOF	HFE	Y	Y	Y	N	Y
Huhhot/Baita	ZBHH		Y	Y	Y	N	Y
Jinan/Yaoqiang	ZSJN		Y	Y	Y	N	Y
Kashi/Kashi	ZWSH		Y	Y	Y	N	Y
Kunming/Wujiaba	ZPPP	KMG	Y	Y	Y	N	Y
Lanzhou/Zhongchuan	ZLLL	ZGC	Y	Y	Y	N	Y
Nanjing/Lukou	ZSNJ	NKG	Y	Y	Y	N	Y
Nanning/Wuxu	ZGNN	NNG	Y	Y	Y	N	Y
Qingdao/Liuting	ZSQD	TAO	Y	Y	Y	N	Y
Sanya/Phoenix	ZJSY		Y	N	N	N	N
Shanghai/Hongqiao	ZSSS	SHA	Y	Y	Y	N	Y
Shanghai/Pudong	ZSPD	PVG	Y	Y	Y	N	Y
Shantou/Waisha	ZGOW	SWA	N	Y	Y	N	Y
Shenyang/Taoxian	ZYTX	SHE	Y	Y	Y	N	Y
Shenzhen/Baoan	ZGSZ	SZX	Y	Y	Y	N	Y
Taibei City/Taibei Intl Ap	RCTP	TPE	Y	Y	Y	N	Y
Taibei/Songshan	RCSS	TSA	Y	Y	Y	N	Y
Taiyuan/Wusu	ZBYN	TYN	Y	Y	Y	N	Y
Tianjin/Binhai	ZBTJ	TSN	Y	Y	Y	N	Y
Urumqi/Diwopu	ZWWW	URC	Y	Y	Y	N	Y
Wuhan/Tianhe	ZHHH	WUH	Y	Y	Y	N	Y
Xiamen/Gaoqi	ZSAM	XMN	Y	Y	Y	N	Y
Xi'an/Xianyang	ZLXY	XIY	Y	Y	Y	N	N
Xichang/Quingshan	ZUXC		Y	Y	Y	N	N
	A/PAC - COO	K ISLAN	L			1 .	
Rarotonga Intl. Y T F	NCRG	RAR	Y	Y	Y	N	Y
ASIA/PAC - DEMO					l	- 1	
Sunan	ZKPY	FNJ	Y	Y	Y	N	Y
Suituii	ASIA/PAC	l .	1 1		1 1	11	
Nadi/Intl	NFFN	NAN	Y	Y	Y	N	Y
		INAIN	Y	Y	Y	N N	N N
Nausori/Intl	NFNA EDENCII DO	T VNITTOT A			ľ	IN	
	FRENCH PO	LYNESIA T	`		*7	N.T.) NT
Nengo-Nengo	NTGG		Y	Y	Y	N	N
Tahiti Faaa	NTAA		Y	Y	Y	N	Y

ASIA/PAC - HO	ONG KON	G, CHINA	(CHIN	A)			
Name of Aerodrome	CCCC	IATA	AOP	SA	SP	FC	FT
Hong Kong/International	VHHH	HKG	Y	Y	Y	N	Y
AS	IA/PAC -	INDIA					
Ahmedabad	VAAH	AMD	Y	Y	Y	N	Y
Amritsar	VIAR	ATQ	Y	Y	Y	N	Y
Bangalore (Military)	VOBG	BLR	N	Y	Y	N	Y
Bhubaneshwar	VEBS	BBI	N	Y	Y	N	Y
Calicut	VOCL	CCJ	Y	Y	Y	N	Y
Chennai	VOMM	MAA	Y	Y	Y	N	Y
Cochin International Airport	VOCI		N	Y	Y	N	Y
Delhi/Indira Gandhi Intl	VIDP	DEL	Y	Y	Y	N	Y
Hyderabad	VOHY	HYD	N	Y	Y	N	Y
Jaipur	VIJP	JAI	N	Y	Y	N	Y
Lucknow	VILK	LKO	N	Y	Y	N	Y
Mumbai/Chhatrapati Shivaji Intl.	VABB	BOM	Y	Y	Y	N	Y
Nagpur	VANP	NAG	Y	Y	Y	N	Y
Netaji Subhash Chandra Bose Intl Airpt, Kolkata	VECC	CCU	Y	Y	Y	N	Y
Pathankot (Iaf)	VIPK		N	Y	Y	N	Y
Patna	VEPT	PAT	Y	Y	Y	N	Y
Tiruchchirappalli	VOTR		Y	Y	Y	N	Y
Trivandrum	VOTV	TRV	Y	Y	Y	N	Y
Varanasi	VIBN	VNS	Y	Y	Y	N	Y
ASIA/	PAC - IN	DONESIA	_				
Ambon/Pattimura	WAPP		Y	Y	Y	N	Y
Bali/Ngurah Rai	WADD		Y	Y	Y	N	Y
Balik Papan/Sepinggan	WALL	BPN	Y	Y	Y	N	Y
Banjarmasin/Syamsudin Noor	WAOO		Y	Y	Y	N	N
Batam/Hang Nadim	WIDD	BTH	Y	Y	Y	N	N
Biak/Frans Kaisiepo	WABB		Y	Y	Y	N	Y
Jakarta/Halimperdana Kusuma	WIHH		Y	Y	Y	N	Y
Jakarta/Soekarno Hatta	WIII	CGK	Y	Y	Y	N	N
Jayapura/Sentani	WAJJ	DJJ	Y	Y	Y	N	N
Jogyakarta/Adisucipto	WARJ		N	Y	Y	N	Y
Kupang/El Tari	WATT		Y	Y	Y	N	N
Manado/Sam Ratulangi	WAMM	MDC	Y	Y	Y	N	Y
Mataram/Selaparang	WADA	AMI	N	Y	Y	N	Y
Medan/Polonia	WIMM	MES	Y	Y	Y	N	Y
Merauke/Mopah	WAKK	KOE	Y	Y	Y	N	N
Padang/Tabing	WIMG	PDG	Y	Y	Y	N	N
Palembang/Sultan Mahmud Badaruddin Ii	WIPP	PLM	Y	Y	Y	N	N
Pekanbaru/Sultan Syarif Kasim Ii	WIBB		Y	Y	Y	N	N
Pontianak/Supadio	WIOO	PNK	Y	Y	Y	N	N
Solo/Adi Sumarmo	WARQ	SOL	N	Y	Y	N	Y
Sorong/Jefman	WASS	SOQ	N	Y	Y	N	Y
Surabaya/Juanda	WARR	SUB	Y	Y	Y	N	N
Tanjung Pinang/Kijang	WIDN		Y	Y	Y	N	N
Tarakan/Juwata	WALR		Y	Y	Y	N	N
Timika/Moses Kilangin	WABP		Y	Y	Y	N	N
Ujung Pandang/Hasanuddin	WAAA	UPG	Y	Y	Y	N	Y

Chubu Centrair Intl	Name of Aerodrome	CCCC	IATA	AOP	SA	SP	FC	FT
Fukuoka			171171					
Hakodate			FUK					
Hiroshima								
Ragoshima			THE					
Kansai Intl			KOI					
RJFT KMJ Y Y N Y Nagasaki RJFU NGS Y Y N Y Nagasaki RJFU NGS Y Y Y N Y Naha ROAH NAH Y Y Y N Y Narita Intl RJAA NRT Y Y Y N Y Nigata RJSN KIJ Y Y Y N Y Nigata RJSN KIJ Y Y Y N Y N Y Nigata RJSN KIJ Y Y Y N Y N Y Nagasama RJFO Y Y Y N Y Y N Y Nagasama RJOB Y Y Y N Y N Y Nagasama RJOO ITM Y Y Y N Y N Y Nagasama RJOO ITM Y Y Y N Y N Y Nagasama RJSN SDJ Y Y Y N								
Nagasaki		_						
Naha								
Narita Intl	•	_	<u> </u>					
Niigata								
Oita RJFO Y Y Y N Y Okayama RJOB Y Y Y N Y Osaka Intl RJOB Y Y Y N Y Sapporo/New Chitose RJCC CTS Y Y Y N Y Sendai RJSS SDJ Y Y Y N Y Takamatsu RJOT Y Y Y N Y Tokyo Intl RJTT TYO Y Y Y N Y ASIA/PAC - JOHNSTON ISLAND (UNITED STATES) Johnston I./Johnston Atoll PJON PON Y Y N N								
Okayama			1110					
Naka Intl								
Sapporo/New Chitose			ITM					
RJSS SDJ Y Y Y N Y Takamatsu								
Takamatsu	**							
Tokyo Intl			~~*					
ASIA/PAC - JOHNSTON ISLAND (UNITED STATES) Johnston I./Johnston Atoll			TYO					
Johnston L/Johnston Atoll	J						1 1	
Christmas island		_	, ,			N	N	N
christmas island PLCH Y Y Y N Y tarawa/bonriki intl NGTA TRW Y Y Y N Y ASIA/PAC - LAO PEOPLE'S DEMOCRATIC REPUBLIC Vientiane(Wattay) VLVT VTE Y Y N Y ASIA/PAC - MACAO, CHINA (CHINA) Macaou/Intl Airport VMMC QMP Y Y Y N Y ASIA/PAC - MACAO, CHINA (CHINA) Macaou/Intl Airport ASIA/PAC - MACAO, CHINA (CHINA) MACAO, CHINA (CHINA) ASIA/PAC - MACAO, CHINA (CHINA) Macaou/Intl Airport VMMC ANA AOR N Y Y N Y ASIA/PAC - MACAO, CHINA (CHINA) ASIA/PAC - MACAO, CHINA (CHINA) V Y Y N Y ASIA/PAC - MACAO, CHINA (CHINA) ASIA/PAC - MACAO, CHINA (CHINA) ASIA/PAC - MACAO, CHINA (CHINA) ASIA/PAC - MACAO, CHINA (CHINA)				- 1	1 - 1	1 - 1	1 2 1	1 1 1
tarawa/bonriki intl NGTA TRW Y Y Y Y ASIA/PAC - LAO PEOPLE'S DEMOCRATIC REPUBLIC Vientiane(Wattay) VLVT VTE Y Y N Y ASIA/PAC - MACAO, CHINA (CHINA) Macaou/Intl Airport VMMC QMP Y Y Y N Y ASIA/PAC - MALAYSIA Alor Star/Sultan Abdul Halim WMKA AOR N Y Y N Y Bintulu WBGB BTU N Y Y N Y Ipoh/Sultan Azlan Shah WMKI IPH N Y Y N Y Johor Bahru/Sultan Ismail WMKJ JHB Y Y Y N Y Kota Bharu/Sultan Ismail Petra WMKC KBR N Y Y N Y Kuala Terengganu/Sultan Mahmud WMKN TGG N Y Y N N Y Y N N				Y	Y	Y	N	Y
Name			TRW					
Vientiane(Wattay) VLVT VTE Y Y Y N Y ASIA/PAC - MACAO, CHINA (CHINA) Macaou/Intl Airport VMMC QMP Y Y Y N Y ASIA/PAC - MALAYSIA Alor Star/Sultan Abdul Halim WMKA AOR N Y Y N Y Bintulu WBGB BTU N Y Y Y N Y Ipoh/Sultan Azlan Shah WMKI IPH N Y Y N Y Y N Y Y N Y Y N Y Y N Y Y N Y Y N Y Y N Y Y N Y Y N Y Y N Y Y N Y Y N Y Y N Y Y N Y Y N Y Y N Y								-
Macaou/Intl Airport VMMC QMP Y Y Y N Y		_				Y	N	Y
ASIA/PAC - MALAYSIA Alor Star/Sultan Abdul Halim WMKA AOR N Y Y N Y Bintulu WBGB BTU N Y Y Y N Ipoh/Sultan Azlan Shah WMKI IPH N Y Y N Y Johor Bahru/Sultan Ismail WMKJ JHB Y Y Y N Y Kota Bharu/Sultan Ismail Petra WMKC KBR N Y Y N N Kota Kinabalu/Intl WBKK BKI Y Y Y N Y Kuala Terengganu/Sultan Mahmud WMKN TGG N Y Y N Y Kuantan (Rmaf) WMKD KUA Y Y Y N N Kuda WBGG KCH Y Y Y N N	• • • • • • • • • • • • • • • • • • • •	- MACAO,	CHINA (CI	HINA)			1	
Alor Star/Sultan Abdul Halim WMKA AOR N Y Y N Y Bintulu WBGB BTU N Y Y Y N Y Y N Y Y N Y Y N Y Y N Y Y N Y Y N Y Y N Y Y N Y Y N Y Y N Y N N Y Y N N Y N N Y N N N Y N <td>Macaou/Intl Airport</td> <td>VMMC</td> <td>QMP</td> <td>Y</td> <td>Y</td> <td>Y</td> <td>N</td> <td>Y</td>	Macaou/Intl Airport	VMMC	QMP	Y	Y	Y	N	Y
Bintulu WBGB BTU N Y Y Y N IN	ASIA	/PAC - MA	LAYSIA					
Ipoh/Sultan Azlan ShahWMKIIPHNYYNYJohor Bahru/Sultan IsmailWMKJJHBYYYNYKota Bharu/Sultan Ismail PetraWMKCKBRNYYNNKota Kinabalu/IntlWBKKBKIYYYYNYKuala Terengganu/Sultan MahmudWMKNTGGNYYNYKuantan (Rmaf)WMKDKUAYYYNNKuching/IntlWBGGKCHYYYNNKudaWBKTNYYNN	Alor Star/Sultan Abdul Halim	WMKA	AOR	N	Y	Y	N	Y
Johor Bahru/Sultan Ismail WMKJ JHB Y Y Y N Y Kota Bharu/Sultan Ismail Petra WMKC KBR N Y Y N N Kota Kinabalu/Intl WBKK BKI Y Y Y N Y Kuala Terengganu/Sultan Mahmud WMKN TGG N Y Y N Y Kuantan (Rmaf) WMKD KUA Y Y Y N N Kuching/Intl WBGG KCH Y Y Y N Y Kuda WBKT N Y Y N N	Bintulu	WBGB	BTU	N	Y	Y	Y	N
Kota Bharu/Sultan Ismail Petra WMKC KBR N Y Y N N Kota Kinabalu/Intl WBKK BKI Y Y Y N Y Kuala Terengganu/Sultan Mahmud WMKN TGG N Y Y N Y Kuantan (Rmaf) WMKD KUA Y Y Y N N Kuching/Intl WBGG KCH Y Y Y N Y Kuda WBKT N Y Y N N	Ipoh/Sultan Azlan Shah	WMKI	IPH	N	Y	Y	N	Y
Kota Kinabalu/Intl WBKK BKI Y Y Y N Y Kuala Terengganu/Sultan Mahmud WMKN TGG N Y Y N Y Kuantan (Rmaf) WMKD KUA Y Y Y N N Kuching/Intl WBGG KCH Y Y Y N Y Kuda WBKT N Y Y N N	Johor Bahru/Sultan Ismail	WMKJ	JHB	Y	Y	Y	N	Y
Kuala Terengganu/Sultan Mahmud WMKN TGG N Y Y N Y Kuantan (Rmaf) WMKD KUA Y Y Y N N Kuching/Intl WBGG KCH Y Y Y N Y Kuda WBKT N Y Y N N	Kota Bharu/Sultan Ismail Petra	WMKC	KBR	N	Y	Y	N	N
Kuantan (Rmaf) WMKD KUA Y Y N N Kuching/Intl WBGG KCH Y Y Y N Y Kuda WBKT N Y Y N N		WBKK	BKI	Y	Y		N	Y
Kuching/Intl WBGG KCH Y Y Y N Y Kuda WBKT N Y Y N N	Kuala Terengganu/Sultan Mahmud	WMKN	TGG	N	Y	Y	N	Y
Kuda WBKT N Y Y N N	Kuantan (Rmaf)	WMKD	KUA	Y	Y	Y	N	N
	Kuching/Intl	WBGG	KCH	Y	Y	Y	N	Y
Labuan (Rmaf) WBKL LBU Y Y N Y				N	Y	Y		N
<u> </u>	Labuan (Rmaf)	WBKL	LBU	Y	Y	Y	N	Y
Malacca WMKM MKZ Y Y N N	Malacca	WMKM	MKZ	Y	Y	Y	N	N
Mersing WMAU N Y N N	Mersing	WMAU		N	Y	Y	N	N
Miri Y WBGR MYY Y Y N Y	Miri Y	WBGR	MYY	Y	Y	Y	N	Y
Penang/Intl WMKP PEN Y Y N Y	Penang/Intl	WMKP	PEN	Y	Y	Y	N	Y
Pulau Langkawi/Intl WMKL LGK Y Y N Y	<u> </u>	WMKL	LGK	Y	Y	Y	N	Y
Sandakan WBKS SDK N Y Y N Y	Sandakan	WBKS	SDK	N	Y	Y	N	Y
Sepang/Kl International Airport WMKK KUL Y Y N Y	Sepang/Kl International Airport	WMKK	KUL	Y	Y	Y	N	Y
Sibu WBGS SBW Y Y N Y		WBGS	SBW	Y	Y	Y	N	Y
Sitiawan WMBA N Y Y N N				N	Y	Y	N	N
Subang/Sultan Abdul Aziz Shah WMSA SZB Y Y Y N Y	Sitiawan		+			1	1	
Tawau WBKW TWU Y Y N Y		WMSA	SZB	Y	Y	Y	N	Y

ASIA/PAC - MALDIVES

Name of Aerodrome	CCCC	IATA	AOP	SA	SP	FC	FT
Gan	VRMG	GAN	Y	Y	Y	N	Y
Male/Intl	VRMM	MLE	Y	Y	Y	N	Y
ASIA/PAC	- MARSH	ALL ISLA	ANDS				
Kwajalein Atoll/Bucholz Aaf, Kiribati	PKWA	KWA	Y	Y	Y	N	Y
Marshall Islands/Intl Majuro Atoll	PKMJ	MAJ	Y	Y	Y	N	Y
ASIA/PAC - MICRO	NESIA (FI	EDERATE	ED STAT	ES OF	<u>(</u>)		
Kosrae, Kosrae Island	PTSA	KSA	N	Y	Y	N	Y
Pohnpei Intl,Pohnpei Island	PTPN	PNI	Y	Y	Y	N	Y
Weno Island ,Fm Chuuk Intl.	PTKK	TKK	Y	Y	Y	N	N
Yap Intl, Yap Island	PTYA	YAP	Y	Y	Y	N	N
ASIA/PAC - N					T	ı	
Midway Naf (Henderson Field) ,Sand Island	PMDY	MDY	Y	Y	Y	N	Y
	PAC - MO				T	ı	
Ulaanbaatar	ZMUB	ULN	Y	Y	Y	N	Y
	/PAC - MY	YANMAR			T	ı	
Mandalay International	VYMD	1107	N	Y	Y	N	Y
Sittwe	VYSW	AKY	N	Y	Y	N	Y
Yangon International	VYYY	RGN	Y	Y	Y	N	Y
	IA/PAC - N	NAURU	1		1	Г	
Nauru I.	AUUU		Y	Y	Y	N	Y
	IA/PAC - 1		T		1	Г	
Kathmandu	VNKT	KTM	Y	Y	Y	N	Y
ASIA/PAC - N			1		1	Г	
Noumea La Tontouta	NWWW	NOU	Y	Y	Y	N	Y
	PAC - Ne				T	I I	
Auckland Intl	NZAA	AKL	Y	Y	Y	N	Y
Christchurch Intl	NZCH		Y	Y	Y	N	Y
Wellington Intl	NZWN	WLG	Y	Y	Y	N	Y
ASIA/PAC	`						
Niue Intl	NIUE	IUE	Y	Y	Y	N	Y
ASIA/PAC - NORTHERN		<u>ISLAND</u>	_ `				
	PGUA		Y	Y	Y	N	N
Francisco C. Ada/Saipan International, Obyan	PGSN	SPN	Y	Y	Y	N	Y
Guam International, Guam Island	PGUM		Y	Y	Y	N	Y Y
Rota/Intl,Rota I.	PGRO	TZTOTEANI	Y	Y	Y	N	Y
	/PAC - PA		N	37	3 7	N	V
Faisalabad	OPFA OPGD	LYP	N	Y	Y	N	Y Y
Gwadar		GWD	N			N	Y
Islamabad/Chaklala	OPRN	ISB	Y	Y	Y	N	
Karachi/Jinnah Int'l Lahore/Allama Iqbal Int'l	OPKC OPLA	KHI LHE	Y	Y	Y	N N	Y Y
Multan	OPLA	MUX	N	Y	Y	N	Y
Nawabshah	OPMT	WNS	Y	Y	Y	N N	<u>Y</u> Y
Pasni	OPNH	PSI	Y	Y	Y	N	Y
Peshawar	OPPS	PEW	Y	Y	Y	N	Y
Quetta Y	OPQT	UET	N	Y	Y	N	Y
Quena I	UFQI	UEI	1N	1	I	1.4	1

ASIA/P	AC - PA	LAU										
Babelthuap/Koror, Babelthuap Island PTI	RO I	ROR	Y	Y	Y	N	Y					
ASIA/PAC - PA	APUA N	EW GUIN	NEA .									
Name of Aerodrome	CCCC	IATA	AOP	SA	SP	FC	FT					
Daru	AYDU		N	Y	Y	Y	N					
Goroka	AYGA		N	Y	Y	Y	N					
Madang	AYMD		N	Y	Y	Y	N					
Momote	AYMO		N	Y	Y	Y	N					
Mount Hagen	AYMH		N	Y	Y	Y	N					
Nadzab	AYNZ		N	Y	Y	Y	N					
Port Moresby Intl	AYPY	POM	Y	Y	Y	N	Y					
Vanimo	AYVN		Y	Y	Y	N	N					
Wewak	AYWK		Y	Y	Y	N	N					
ASIA/PAC	- PHIL	IPPINES		·								
Clark Ab, Pampanga	RPLC		N	N	Y	N	Y					
Davao/Francisco Bangoy Intl, Davao Del Sur	RPMD	DVO	Y	Y	Y	N	N					
General Santos/Buayan,South Cotabato	RPMB		N	N	Y	N	N					
Laoag, Laoag Intl, Ilocos Norte	RPLI	LAO	Y	Y	Y	N	N					
Lapu-Lapu/Mactan, Cebu	RPVM	MBT	Y	Y	Y	N	Y					
Manila/Ninoy Aquino Intl, Pasay City, Metro Manila	RPLL	MNL	Y	Y	Y	N	Y					
Puerto Princesa, Palawan	RPVP	PPS	N	Y	Y	N	Y					
Subic Bay, Subic Bay Intl, Olongapo City, Zambales	RPLB		Y	Y	Y	N	N					
Zamboanga, Zamboanga Intl, Zamboanga Del Norte	RPMZ	ZAM	Y	Y	Y	N	N					
ASIA/PAC - REPUBLIC OF KOREA												
Cheongju	RKTU		Y	Y	Y	N	Y					
Daegu	RKTN	TAE	Y	Y	Y	N	Y					
Gimhae	RKPK	PUS	Y	Y	Y	N	Y					
Gimpo	RKSS	SEL	Y	Y	Y	N	Y					
Gunsan	RKJK	KUV	N	Y	Y	N	Y					
Gwangju	RKJJ	KWJ	N	Y	Y	N	Y					
Incheon	RKSI		Y	Y	Y	N	Y					
Jeju	RKPC		Y	Y	Y	N	Y					
Muan	RKJB		Y	Y	Y	N	N					
Osan	RKSO	OSN	N	Y	Y	N	Y					
Yangyang	RKNY		Y	Y	Y	N	Y					
ASIA/PA	AC - SA	MOA										
Apia	NSAP	APW	Y	Y	Y	N	Y					
ASIA/PAC	- SING	APORE	•									
Paya Lebar (Rsaf)	WSAP	QPG	Y	Y	Y	N	Y					
Seletar	WSSL	XSP	Y	Y	Y	N	Y					
Singapore/Changi	WSSS	SIN	Y	Y	Y	N	Y					
ASIA/PAC - S	OLOMO	N ISLAN	IDS			'						
Honiara (Henderson)	AGGH		Y	Y	Y	N	Y					
ASIA/PAC		LANKA	<u> </u>									
Bandaranaike International Airport Colombo	VCBI	RML	Y	Y	Y	N	Y					
Higurakgoda/Mineriya	VCCH		Y	Y	Y	N	N					
Kankesanturai/Jaffna	VCCJ	JAF	N	Y	Y	N	Y					
Ratmalana/Colombo	VCCC	CMB	N	Y	Y	N	Y					

	<u>PAC - THAI</u>			T		1	
Name of Aerodrome	CCCC	IATA	AOP	SA	SP	FC	FT
Bangkok/Don Mueang Intl Airport	VTBD	BKK	Y	Y	Y	N	Y
Bangkok/Suvarnabhumi Intl Airport	VTBS		Y	Y	Y	N	Y
Buri Ram	VTUO		N	Y	Y	N	Y
Chiang Mai/Chiang Mai Intl. Airport	VTCC	CNX	Y	Y	Y	N	Y
Chiang Rai/Chiang Rai Intl Airport	VTCT	CEI	Y	Y	Y	N	Y
Chumphon/Tab Gai	VTSE		N	Y	Y	N	Y
Khon Kaen	VTUK	KKL	Y	Y	Y	N	Y
Krabi	VTSG		Y	Y	Y	N	Y
Lampang	VTCL		N	Y	Y	N	Y
Loei	VTUL	LOE	N	Y	Y	N	Y
Mae Hong Son	VTCH	HGN	N	Y	Y	N	Y
Nakhon Phanom	VTUW	KOP	N	Y	Y	N	Y
Nakhon Ratchasima	VTUQ	NAK	N	Y	Y	N	Y
Nakhon Si Thammarat	VTSF		N	Y	Y	N	Y
Nan	VTCN	NNT	N	Y	Y	N	Y
Narathiwat	VTSC	NAW	N	Y	Y	N	Y
Pattani	VTSK		N	Y	Y	N	Y
Phetchabun	VTPB		N	Y	Y	N	Y
Phitsanulok	VTPP	PHS	Y	Y	Y	N	Y
Phrae	VTCP	PRH	N	Y	Y	N	Y
Phuket/Phuket Intl Airport	VTSP	HKT	Y	Y	Y	N	Y
Prachuap Khiri Khan/Hua Hin	VTPH		N	Y	Y	N	Y
Ranong	VTSR		N	Y	Y	N	Y
Rayong/U-Taphao Intl Airport	VTBU		Y	Y	Y	N	Y
Roi Et	VTUV		N	Y	Y	N	Y
Sakon Nakhon/Ban Khai	VTUI	SNO	N	Y	Y	N	Y
Songkhla/Hat Yai Intl Airport	VTSS	HDY	Y	Y	Y	N	Y
1	PAC - THAI						
Sura Tahni/Samui	VTSM		N	Y	Y	N	Y
Surat Thani	VTSB	URT	Y	Y	Y	N	Y
Tak/Mae Sot	VTPM	Oiti	N	Y	Y	N	Y
Trang	VTST	TST	N	Y	Y	N	Y
Ubon Ratchathani	VTUU	UBP	Y	Y	Y	N	Y
Udon Thani	VTUD	UTH	N	Y	Y	N	Y
	A/PAC - TO	l .	11	1	1	11	1
Fua'amotu Intl	NFTF	NGA	Y	Y	Y	NI	Y
			Y	Y	Y	N N	<u>Y</u>
Vava'u	NFTV	7 A T T T	Y	Y	Y	IN	Y
	A/PAC - TUV	ALU	T 7	3.7	X 7	N.T.	7.7
Funafuti/Intl	NGFU		Y	Y	Y	N	Y
	C - UNITED	STATE		_		1 _	
Adak Island/Adak Naf,Ak.	PADK		N	Y	Y	N	Y
Anchorage/Elmendorf Afb,Ak.	PAED		Y	Y	Y	N	Y
Annette Island,Ak.	PANT		N	Y	Y	N	Y
Barrow/Wiley Post-Will Rogers Mem,Ak.	PABR		N	Y	Y	N	Y
Barter Island Lrrs,Ak.	PABA		N	Y	Y	N	Y
Bethel,Ak.	PABE		N	Y	Y	N	Y
Bettles,Ak.	PABT		N	Y	Y	N	Y

ASIA/P	PAC - UNITED	STATE	S				
Name of Aerodrome	CCCC	IATA	AOP	SA	SP	FC	FT
Cape Lisburne Lrrs, Ak.	PALU		N	Y	Y	N	Y
Cape Newenham Lrrs,Ak	PAEH		N	Y	Y	N	Y
Cape Romanzof Lrrs,Ak.	PACZ		N	Y	Y	N	Y
Cold Bay,Ak.	PACD		Y	Y	Y	N	Y
Cordova/Merle K (Mudhole) Smith,Ak.	PACV		N	Y	Y	N	Y
Deadhorse,Ak	PASC		N	Y	Y	N	Y
Delta Junction/Allen Aaf,Ak.	PABI		N	Y	Y	N	Y
Dillingham Aprt,Ak.	PADL		N	Y	Y	N	Y
Fairbanks International, Ak.	PAFA		Y	Y	Y	N	Y
Fairbanks/Eielson Afb,Ak	PAEI		Y	Y	Y	N	Y
Fairbanks/Ft Wainwright	PAFB		N	Y	Y	N	Y
Galena,Ak.	PAGA		N	Y	Y	N	Y
Gulkana,Ak	PAGK		N	Y	Y	N	Y
Hilo International, Hilo Hi.	PHTO		Y	Y	Y	N	N
Homer, Ak.	РАНО		N	Y	Y	N	Y
Honolulu International, Oahu, Hi.	PHNL		Y	Y	Y	N	Y
Iliamna, Ak.	PAIL		N	Y	Y	N	Y
Juneau International, Ak.	PAJN		N	Y	Y	N	Y
Kahului, Hi.	PHOG		Y	Y	Y	N	Y
Kenai/Muni,Ak.	PAEN		N	Y	Y	N	Y
Ketchikan Intl,Ak.	PAKT		N	Y	Y	N	Y
King Salmon,Ak.	PAKN		Y	Y	Y	N	Y
Kodiak,Ak.	PADQ		N	Y	Y	N	Y
Kona/Keahole Kailua,Hi.	PHKO		N	Y	Y	N	Y
Kotzebue/Ralph Wien Memorial Ak.	PAOT		N	Y	Y	N	Y
Lahaina/Kapalua-West Maui, Hi.	РНЈН		N	Y	Y	N	Y
Lanai City, Lanai, Hi.	PHNY		N	Y	Y	N	Y
Lihue, Kauai,Hi.	PHLI		N	Y	Y	N	Y
Mcgrath,Ak.	PAMC		N	Y	Y	N	Y
Molokai, Kaunakakai,Hi.	PHMK		N	Y	Y	N	Y
Nome, Ak.	PAOM		N	Y	Y	N	Y
Northway, Ak.	PAOR		N	Y	Y	N	Y
Sitka,Ak.	PASI		N	Y	Y	N	Y
Skagway,Ak.	PAGY		N	Y	Y	N	Y
St. Paul Island, Ak.	PASN		N	Y	Y	N	Y
Talkeetna, Ak	PATK		N	Y	Y	N	Y
Tanana/Ralph Calhoun Mem,Ak.	PATA		N	Y	Y	N	Y
Ted Stevens Anchorage International, Ak.	PANC		Y	Y	Y	N	Y
Tin City Lrrs, Ak.	PATC		N	Y	Y	N	Y
Unalakleet,Ak.	PAIC		N	Y	Y	N	Y
Unalaska,Ak.	PADU	1	N	Y	Y	N	Y
Valdez,Ak.	PAVD	1	N	Y	Y	N	Y
						1	
Yakutat,Ak.	PAYA (A/PAC - VAN	 	N	Y	Y	N	Y
Port Vila/Bauerfield	NVVV	UAIU	Y	Y	Y	N	Y
		1				N	
Santo/Pekoa	NVSS		Y	Y	Y	N	Y

ASIA/PAC - VIET NAM											
Name of Aerodrome	CCCC	IATA	AOP	SA	SP	FC	FT				
Da Lat/Lien Khuong Y C P	VVDL		N	Y	Y	Y	N				
Da Nang Y T F	VVDN		Y	Y	Y	N	Y				
Dien Bien Phu Y C P	VVDB		N	Y	Y	Y	N				
Ha Noi/Noi Bai	VVNB		Y	Y	Y	N	Y				
Ho Chi Minh/Tan Son Nhat	VVTS		Y	Y	Y	N	Y				
Hue/Phu Bai	VVPB		Y	Y	Y	N	Y				
Nha Trang	VVNT		N	Y	Y	Y	N				
ASIA/PAC - WAKE ISLAND (UNITED STATES)											
Wake Island Airfield, Wake I.	PWAK		N	Y	Y	N	Y				
ASIA/PAC - WALLIS AN	D FUTUN	A ISLA	NDS (FR	RANC	E)						
Wallis Hihifo	NLWW		Y	Y	Y	N	N				
Da Lat/Lien Khuong	VVDL		N	Y	Y	Y	N				
Da Nang	VVDN		Y	Y	Y	N	Y				
Dien Bien Phu	VVDB		N	Y	Y	Y	N				
Ha Noi/Noi Bai	VVNB		Y	Y	Y	N	Y				
Ho Chi Minh/Tan Son Nhat	VVTS		Y	Y	Y	N	Y				
Hue/Phu Bai	VVPB		N	Y	Y	Y	N				
Nha Trang	VVNT		N	Y	Y	Y	N				

ANNEX 1 – CAR/SAM

CAR/SAM - ANGU	JILLA (UN	ITED KI	NGDON	<u>M)</u>			
Name of Aerodrome	CCCC	IATA	AOP	SA	SP	FC	FT
Wallblake, Anguilla	TQPF	AXA	Y	Y	Y	N	Y
CAR/SAM - Al	NTIGUA A	ND BAR	BUDA				
V.C.Bird,Antigua	TAPA		Y	Y	Y	N	Y
CAR/SA	M - ARGE	NTINA					
Aeroparque J. Newbery, Caba	SABE	AEP	Y	Y	Y	N	Y
Comodoro Rivadavia/Gral Mosconi,Cht	SAVC		Y	Y	Y	N	Y
Cordoba/Ing. A.L.V. Taravella Cba	SACO	COR	Y	Y	Y	N	Y
Ezeiza Ministro Pistarini, Ba	SAEZ	EZE	Y	Y	Y	N	Y
Formosa,F	SARF	FMA	N	Y	Y	N	Y
Iguazu/Cataratas Del Iguazu, Ms	SARI	IGR	Y	Y	Y	N	Y
Jujuy,J.	SASJ	JUJ	Y	Y	Y	N	Y
Mar Del Plata,Ba	SAZM	MDX	Y	Y	Y	N	Y
Mendoza/El Plumerillo,Mza	SAME	MDZ	Y	Y	Y	N	Y
Neuquen,N	SAZN		Y	Y	Y	N	Y
Posadas, Ms	SARP		N	Y	Y	N	Y
Resistencia,Cho	SARE	RES	Y	Y	Y	N	Y
Rio Gallegos/Brig. Gral. D.A. Parodi (Sc)	SAWG	RGL	Y	Y	Y	N	Y
Rosario,Sf	SAAR	RSJ	Y	Y	Y	N	Y
Salta,S.	SASA		Y	Y	Y	N	Y
San Carlos De Bariloche,Rn	SAZS		Y	Y	Y	N	Y
San Fernando,Ba	SADF		Y	Y	Y	N	Y
Tucuman/Ten. Benjamin Matienzo,T	SANT		N	Y	Y	N	Y
Ushuaia/Malvinas Argentinas (Tais)	SAWH		N	Y	Y	N	Y
CAR/SAM - A		THERLA	NDS)				
Oranjestad/Beatrix	TNCA	AUA	Y	Y	Y	N	Y
·	M - BAH	AMAS	L				
George Town	MYEG		Y	Y	Y	N	Y
Governor's Harbour	MYEM		Y	Y	Y	N	Y
Grand Bahama International	MYGF	FPO	Y	Y	Y	N	Y
Marsh Harbour	MYAM		Y	Y	Y	N	Y
Nassau International	MYNN	NAS	Y	Y	Y	N	Y
North Eleuthera	MYEH	- 11 - 12	Y	Y	Y	N	Y
Rock Sound	MYER	RSD	N	Y	Y	N	Y
San Salvador International	MYSM		Y	Y	Y	N	Y
South Bimini	MYBS		Y	Y	Y	N	Y
Stella Maris	MYLS		Y	Y	Y	N	Y
Treasure Cay	MYAT		Y	Y	Y	N	Y
,	M - BARE	BADOS	<u> </u>			- '	*
Grantley Adams, Barbados	TBPB	BGI	Y	Y	Y	N	Y
	SAM - BEI	1	1	1	1	1	
philip s.w. goldson international	MZBZ	BZE	Y	Y	Y	N	Y

CAR/SA	M - BOI	IVIA								
Name of Aerodrome	CCCC	IATA	AOP	SA	SP	FC	FT			
Cobija	SLCO	CIJ	N	Y	Y	N	Y			
Cochabamba	SLCB	CBB	Y	Y	Y	N	Y			
El Trompillo	SLET		N	Y	Y	N	Y			
La Paz Y	SLLP	LPB	Y	Y	Y	N	Y			
Potosi	SLPO	POI	N	Y	Y	N	Y			
Puerto Suarez	SLPS	PSZ	N	Y	Y	N	Y			
Sucre	SLSU	SRE	N	Y	Y	N	Y			
Tarija	SLTJ		Y	Y	Y	N	Y			
Trinidad	SLTR	TOO	Y	Y	Y	N	Y			
Viru Viru	SLVR	VVI	Y	Y	Y	N	Y			
CAR/SA	M - BR	AZIL				•				
Belem/Val De Cans, Pa	SBBE	BEL	Y	Y	Y	N	Y			
Belo Horizonte/Tancredo Neves,Mg	SBCF	CNF	Y	Y	Y	N	Y			
Boa Vista/Boa Vista, Rr	SBBV	BVB	Y	Y	Y	N	Y			
Brasilia/Pres. Juscelino Kubitschek, Df	SBBR	BSB	Y	Y	Y	N	Y			
Campinas/Viracopos,Sp	SBKP	CPQ	Y	Y	Y	N	Y			
Campo Grande/Campo Grande, Ms	SBCG	CGR	Y	Y	Y	N	Y			
Corumba/Corumba, Ms	SBCR		Y	Y	Y	N	Y			
Cruzeiro Do Sul/Cruzeiro Do Sul, Ac	SBCZ		Y	Y	Y	N	Y			
Cuiaba/Marechal Rondon, Mt	SBCY		Y	Y	Y	N	Y			
Curitiba/Afonso Pena, Pr	SBCT	CWB	Y	Y	Y	N	Y			
Florianopolis/Hercilio Luz,Sc	SBFL	FLN	Y	Y	Y	N	Y			
Fortaleza/ Pinto Martins, Ce	SBFZ	FOR	Y	Y	Y	N	Y			
Foz Do Iguacu/Cataratas, Pr	SBFI	IGU	Y	Y	Y	N	Y			
Macapa/Macapa, Ap	SBMQ	MCP	Y	Y	Y	N	Y			
Maceio/Zumbi Dos Palmares, Al	SBMO	MCZ	Y	Y	Y	N	Y			
Manaus/Eduardo Gomes, Am	SBEG	MAO	Y	Y	Y	N	Y			
Natal/Augusto Severo, Rn	SBNT	NAT	Y	Y	Y	N	Y			
Ponta Pora/Ponta Pora, Ms	SBPP		Y	Y	Y	N	Y			
Porto Alegre/Salgado Filho, Rs	SBPA	PGP	Y	Y	Y	N	Y			
Recife/Guararapes - Gilberto Freyre, Pe	SBRF	REC	Y	Y	Y	N	Y			
Rio De Janeiro/Galeao-Antonio Carlos Jobim, Rj	SBGL	GIG	Y	Y	Y	N	Y			
Salvador/Deputado Luis Eduardo Magalhaes, Ba	SBSV	SSA	Y	Y	Y	N	Y			
Santarem/Santarem,Pa	SBSN		Y	Y	Y	N	Y			
Sao Luis/Marechal Cunha Machado, Ma	SBSL	SLZ	Y	Y	Y	N	N			
Sao Paulo/Guarulhos, Governador A. F. Montoro, Sp	SBGR	GRU	Y	Y	Y	N	N			
Tabatinga/Tabatinga, Am	SBTT	TBT	Y	Y	Y	N	N			
Uruguaiana/Rubem Berta, Rs	SBUG		Y	Y	Y	N	N			
CAR/SAM - BRITISH VIRG	IN ISLAN	N ISLANDS (UNITED KINGDOM)								
Terrance B. Lettsome, Tortola	TUPJ		Y	Y	Y	N	Y			
Virgin Gorda,B.V.	TUPW		Y	Y	Y	N	Y			
CAR/SAM - CAYMAN I	SLANDS	(UNITE	D KING	$\overline{\text{DOM}}$)					
Gerrard Smith Intl/Cayman Brac	MWCB	CYB	Y	Y	Y	N	Y			
Owen Roberts Intl/Grand Cayman	MWCR	GCM	Y	Y	Y	N	Y			

CAR	/SAM - CH	ILE					
Name of Aerodrome	CCCC	IATA	AOP	SA	SP	FC	FT
Antofagasta/Ad Cerro Moreno	SCFA	ANF	Y	Y	Y	N	Y
Arica/Ap Chacalluta	SCAR	ARI	Y	Y	Y	N	Y
Balmaceda/Ad Balmaceda	SCBA		N	Y	Y	N	Y
Calama/Ad El Loa	SCCF		N	Y	Y	N	Y
Concepcion/Ad Carriel Sur	SCIE	CCP	Y	Y	Y	N	Y
Copiapo/Ad Desierto De Atacama	SCAT		N	Y	Y	N	Y
Iquique/Ad Diego Aracena	SCDA	IQQ	Y	Y	Y	N	Y
La Serena/Ad La Florida	SCSE		N	Y	Y	N	Y
Osorno/Ad Canal Bajo-Carlos Hott Siebert	SCJO		N	Y	Y	N	Y
Pto. Natales/Ad Teniente Julio Gallardo	SCNT		N	Y	Y	N	Y
Puerto Montt/Ad El Tepual	SCTE	PMC	Y	Y	Y	N	Y
Punta Arenas/Ad Pdte. Carlos Ibanez	SCCI	PUQ	Y	Y	Y	N	Y
Santiago/Ap Arturo Merino B. Y T F	SCEL	SCL	Y	Y	Y	N	Y
Temuco/Ad Maquehue Y T F	SCTC		N	Y	Y	N	Y
*	M - COLO	MBIA	· · · · · · · · · · · · · · · · · · ·	<u> </u>			
Barranquilla/Atlantico	SKBQ	BAQ	Y	Y	Y	N	Y
Bucaramanga/Santander	SKBG	BGA	N	Y	Y	N	Y
Cali/Valle	SKCL	CLO	Y	Y	Y	N	Y
Cartagena/Bolivar	SKCG	CTG	Y	Y	Y	N	Y
Cucuta/N.S/Der	SKCC		Y	Y	Y	N	Y
Leticia/Amazonas	SKLT	LET	Y	Y	Y	N	Y
Pereira/Risaralda	SKPE	PEI	N	Y	Y	N	Y
Rionegro/Antioquia	SKRG	MDE	Y	Y	Y	N	Y
S/Fe De Bogota/C/Marca	SKBO	BOG	Y	Y	Y	N	Y
San Andres/Ilsa	SKSP	ADZ	Y	Y	Y	N	Y
	M - COSTA			<u> </u>			
Alajuela/Juan Santamaria Intl.	MROC	SJO	Y	Y	Y	N	Y
Liberia/Daniel Oduber Quiros Intl.	MRLB	LIR	Y	Y	Y	N	Y
Limon/Intl.	MRLM	LIO	Y	Y	Y	N	Y
Pavas/Tobias Bolanos Intl.	MRPV		Y	Y	Y	N	Y
CAI	R/SAM - Cu	ıba		1		I	
Camaguey/Ignacio Agramonte Intl	MUCM	CMW	Y	Y	Y	N	Y
Cayo Coco/Jardines Del Rey	MUCC		N	Y	Y	N	Y
Cayo Largo Del Sur/Vilo Acuna Intl.	MUCL		Y	Y	Y	N	Y
Ciego De Avila/Maximo Gomez	MUCA		Y	Y	Y	N	Y
Habana/Jose Marti Intl.	MUHA	HAV	Y	Y	Y	N	Y
Holguin/Frank Pais Intl Civ/Mil	MUHG	HOG	Y	Y	Y	N	Y
Santiago De Cuba/Antonio Maceo Intl	MUCU	SCU	Y	Y	Y	N	Y
Varadero/Juan G. Gomez Intl	MUVR	VRA	Y	Y	Y	N	Y
	AM - DOM						
Melville Hall,Dominica	TDPD	DOM	Y	Y	Y	N	Y
Roseau, Dominica	TDPR		Y	Y	Y	N	Y
CAR/SAM - I		N REPUB	LIC				
Barahona	MDBH		Y	Y	Y	N	Y
La Romana/Intl	MDLR	LRM	Y	Y	Y	N	Y
Puerto Plata	MDPP	POP	Y	Y	Y	N	Y
Punta Cana	MDPC	PUJ	Y	Y	Y	N	Y
Santiago/Cibao	MDST	STI	Y	Y	Y	N	Y
Santo Domingo/Herrera	MDHE		Y	Y	Y	N	Y
Santo Domingo/Jose Francisco Pena Gomez	MDSD	SDX	Y	Y	Y	N	Y

CAR/SAN	1 - ECU	ADOR					
Name of Aerodrome	CCCC	IATA	AOP	SA	SP	FC	FT
Guayaquil	SEGU	GYE	Y	Y	Y	N	Y
Latacunga	SELT	_	Y	Y	Y	N	Y
Manta	SEMT	MEC	Y	Y	Y	N	Y
Quito	SEQU	UIO	Y	Y	Y	N	Y
CAR/SAM ·		VADOR					
Aeropuerto Internacional De Ilopango	MSSS		Y	Y	Y	N	Y
Aeropuerto Internacional El Savador	MSLP	SAL	Y	Y	Y	N	Y
CAR/SAM - FRENC	CH ANTI	LLES (F	RANCE	()			
Fort-De-France-Le Lamentin	TFFF	FDF	Y	Y	Y	N	Y
Pointe-A-Pitre-Le Raizet	TFFR	PTP	Y	Y	Y	N	Y
Saint-Barthelemy	TFFJ		Y	Y	Y	N	Y
Saint-Martin-Grand Case	TFFG		Y	Y	Y	N	Y
CAR/SAM - FREN	CH GUL	ANA (FR	ANCE)				
Cayenne-Rochambeau	SOCA	CAY	Y	Y	Y	N	Y
CAR/SAN	I - GRE	NADA					
Lauriston, Carriacou, Grenada, Grenadines	TGPZ		Y	Y	Y	N	Y
Point Salines, Grenada	TGPY		Y	Y	Y	N	Y
CAR/SAM	- GUAT	EMALA					
La Aurora	MGGT	GUA	Y	Y	Y	N	Y
Puerto Barrios	MGPB	PBR	Y	Y	Y	N	Y
Puerto De San Jose	MGSJ	SJS	Y	Y	Y	N	Y
Tikal	MGTK	TKM	Y	Y	Y	N	Y
CAR/SA	M - GUY	ANA					
Cheddi Jagan International	SYCJ	GEO	Y	Y	Y	N	Y
	AM - HA	ITI					
Cap Haitien	MTCH		Y	Y	Y	N	Y
Port-Au-Prince/Intl	MTPP	PAP	Y	Y	Y	N	Y
CAR/SAM	- HONI	DURAS					
La Ceiba/Goloson Intl	MHLC	LCE	Y	Y	Y	N	Y
Roatan Intl.	MHRO		Y	Y	Y	N	Y
San Pedro Sula/La Mesa	MHLM	SAP	Y	Y	Y	N	Y
Tegucigalpa/Toncontin	MHTG	TGU	Y	Y	Y	N	Y
CAR/SAN	M - JAM	AICA					
Kingston/Norman Manley	MKJP	KIN	Y	Y	Y	N	Y
Montego Bay/Sangster	MKJS	MBJ	Y	Y	Y	N	Y
	M - MEX	XICO					
Acapulco	MMAA	ACA	Y	Y	Y	N	Y
Aeropuerto Del Norte	MMAN	NTR	Y	Y	Y	N	Y
Aguascalientes	MMAS	AGU	N	Y	Y	N	Y
Bahias De Huatulco	MMBT	HUX	Y	Y	Y	N	Y
Campeche	MMCP		Y	Y	Y	N	Y
Cancun	MMUN	CUN	Y	Y	Y	N	Y
Cd. Juarez	MMCS	CJS	Y	Y	Y	N	Y
Cd. Victoria	MMCV	CVM	Y	Y	Y	N	Y
Chetumal	MMCM	CTM	Y	Y	Y	N	Y
Chihuahua	MMCU	CUU	Y	Y	Y	N	Y

CA	AR/SAM - ME	XICO					
Name of Aerodrome	CCCC	IATA	AOP	SA	SP	FC	FT
Ciudad Acuna	MMCC		Y	Y	Y	N	Y
Ciudad Del Carmen	MMCE	CME	N	Y	Y	N	Y
Ciudad Obregon	MMCN	CEN	N	Y	Y	N	Y
Colima	MMIA		N	Y	Y	N	Y
Cozumel	MMCZ		N	Y	Y	N	Y
Cuernavaca	MMCB		N	Y	Y	N	Y
Culiacan	MMCL		Y	Y	Y	N	Y
Durango	MMDO		Y	Y	Y	N	Y
Guadalajara	MMGL	GDL	Y	Y	Y	N	Y
Guaymas	MMGM	GYM	Y	Y	Y	N	Y
Hermosillo	ММНО	HMO	Y	Y	Y	N	Y
Ixtapa-Zihuatanejo	MMZH		Y	Y	Y	N	Y
La Paz	MMLP	LAP	Y	Y	Y	N	Y
Leon	MMLO		Y	Y	Y	N	Y
Loreto	MMLT	LTO	Y	Y	Y	N	Y
Los Mochis	MMLM		N	Y	Y	N	Y
Manzanillo	MMZO	ZLO	Y	Y	Y	N	Y
Matamoros	MMMA	MAM	Y	Y	Y	N	Y
Mazatlan	MMMZ		Y	Y	Y	N	Y
Merida	MMMD	MID	Y	Y	Y	N	Y
Mexicali	MMML	MXL	Y	Y	Y	N	Y
Mexico	MMMX	MEX	Y	Y	Y	N	Y
Minatitlan	MMMT		N	Y	Y	N	Y
Monterrey	MMMY	MTY	Y	Y	Y	N	Y
Morelia	MMMM		Y	Y	Y	N	Y
Nogales	MMNG		Y	Y	Y	N	Y
Nuevo Laredo	MMNL	NLD	Y	Y	Y	N	Y
Oaxaca	MMOX	OAX	N	Y	Y	N	Y
Piedras Negras	MMPG		Y	Y	Y	N	Y
Poza Rica	MMPA		N	Y	Y	N	Y
Puebla	MMPB		N	Y	Y	N	Y
Puerto Escondido	MMPS	PXM	N	Y	Y	N	Y
Puerto Vallarta	MMPR	PVR	Y	Y	Y	N	Y
Queretaro	MMQT		Y	Y	Y	N	Y
Reynosa	MMRX	REX	Y	Y	Y	N	Y
Saltillo	MMIO		N	Y	Y	N	Y
San Felipe	MMSF		Y	Y	Y	N	Y
San Jose Del Cabo	MMSD	SJD	Y	Y	Y	N	Y
San Luis Potosi	MMSP	SLP	N	Y	Y	N	Y
Tampico	MMTM	TAM	Y	Y	Y	N	Y
Tapachula	MMTP	TAP	Y	Y	Y	N	Y
Tepic	MMEP		N	Y	Y	N	Y
Tijuana	MMTJ	TIJ	Y	Y	Y	N	Y
Toluca	MMTO	TLC	Y	Y	Y	N	Y

CAR/SA	M - ME	XICO					
Name of Aerodrome	CCCC	IATA	AOP	SA	SP	FC	FT
Torreon	MMTC	TRC	Y	Y	Y	N	Y
Tuxtla Gutierrez (Civ)	MMTG		N	Y	Y	N	Y
Uruapan	MMPN		N	Y	Y	N	Y
Veracruz	MMVR	VER	Y	Y	Y	N	Y
Villahermosa	MMVA	VSA	Y	Y	Y	N	Y
Zacatecas	MMZC		Y	Y	Y	N	Y
CAR/SAM - MONTSE	RRAT (U	NITED	KINGD	OM)			
Gerald's Airport, Montserrat Trpg	TRPG	MNI	Y	Y	Y	N	Y
CAR/SAM - NETHERLAN	DS ANTI	LLES (N	ETHER	LAN	DS)		
Bonaire/Flamingo	TNCB	BON	Y	Y	Y	N	Y
Curacao/Aeropuerto Hato	TNCC	CUR	Y	Y	Y	N	Y
St. Eustatius/F.D Roosevelt	TNCE		Y	Y	Y	N	Y
St. Maarten/Princess Juliana	TNCM	SXM	Y	Y	Y	N	Y
CAR/SAM			I.	1	I.	<u> </u>	
Managua//Managua	MNMG	MGA	Y	Y	Y	N	Y
Puerto Cabezas/Zelaya	MNPC	PUZ	Y	Y	Y	N	Y
	M - PAN	l .	<u> </u>			'	
Bocas Del Toro/Bocas Del Toro	MPBO		Y	Y	Y	N	Y
Changuinola/Manuel Nino	MPCH		Y	Y	Y	N	Y
David/Enrique Malek	MPDA		Y	Y	Y	N	Y
Panama/Marcos A. Gelabert	MPMG		Y	Y	Y	N	Y
Panama/Tocumen	MPTO	PTY	Y	Y	Y	N	Y
CAR/SAM	1	1		1		11	
Asuncion/S.Pettirossi	SGAS	ASU	Y	Y	Y	N	Y
Ciudad Del Este/Guarani	SGES	AGT	Y	Y	Y	N	Y
	AM - PE					11	
Andahuaylas	SPHY		N	Y	Y	N	Y
Arequipa/Rodriguez Ballon	SPQU	AQP	Y	Y	Y	N	Y
Ayacucho/Coronel Fap Alfredo Mendivil Duarte	SPHO	MQI	N	Y	Y	N	Y
Cajamarca/Mayor General Fap Armando Revoredo I.	SPJR		N	Y	Y	N	Y
Chiclayo/Cap. Jose Abelardo Quinones Gonzalez	SPHI	CIX	Y	Y	Y	N	Y
Cusco/Velazco Astete	SPZO	CUZ	Y	Y	Y	N	Y
Ilo	SPLO	COL	N	Y	Y	N	Y
Iquitos/Coronel Fap Francisco Secada Vignetta	SPQT	IQT	Y	Y	Y	N	Y
Juanjui	SPJI	101	N	Y	Y	N	Y
Juliaca	SPJL	JUL	N	Y	Y	N	Y
Lima-Callao/Intl Jorge Chavez	SPIM	LIM	Y	Y	Y	N	Y
Pisco	SPSO	PIO	Y	Y	Y	N	Y
Pto. Maldonado/Padre Aldamiz	SPTU		N	Y	Y	N	Y
Pucallpa/David Abensur R.	SPCL		N	Y	Y	N	Y
Tacna/Coronel Fap Carlos Ciriani Santa Rosa	SPTN		Y	Y	Y	N	Y
Talara/Capitan Montes	SPYL	TYL	N	Y	Y	N	Y
Tarapoto/Cdte. Guillermo Del Castillo Paredes	SPST		N	Y	Y	N	Y
Tingo Maria	SPGM		N	Y	Y	N	Y
Trujillo/Capitan Carlos Martinez De Pinillos	SPRU	TRU	Y	Y	Y	N	Y
Tumbes/Pedro Canga	SPME	1110	N	Y	Y	N	Y
Yurimaguas/Moises Benzaquen Rengifo	SPMS		N	Y	Y	N	Y
		I					

CAR/SAM - PUERT	O RICO (U	NITED ST	TATES)				
Name of Aerodrome	CCCC	IATA	AOP	SA	SP	FC	FT

Aguadilla/Raphael Hernandez Pr	TJBQ	BQN	Y	Y	Y	N	Y
Fajardo/Diego Jimenez Torres Pr.	TJFA		Y	Y	Y	N	Y
Mayaguez/Eugenio Maria De Hostos, Pr.	TJMZ	MAZ	N	Y	Y	N	Y
Ponce/Mercedita,Pr.	TJPS	PSE	Y	Y	Y	N	Y
Roosevelt Roads Nas,Pr.	TJNR	NRR	N	Y	Y	N	Y
San Juan/Luis Munoz Marin International, Pr	TJSJ	SJU	Y	Y	Y	N	Y
Vieques,Isla De Viques,Pr. Y T	TJVQ		Y	Y	Y	N	Y
CAR/SAM - SA	ANT KITTS	S AND NE	VIS				
Robert L. Bradshaw, St. Christopher And Nevis	TKPK	SKB	Y	Y	Y	N	Y
Vance Winkworth Amory, St. Christopher And Nevis	TKPN		Y	Y	Y	N	Y
CAR/SAM	I - SAINT	LUCIA					
George Charles, Saint Lucia	TLPC	SLU	Y	Y	Y	N	Y
Hewanorra Saint Lucia	TLPL	UVF	Y	Y	Y	N	Y
CAR/SAM - SAINT VIN	ICENT AN	D THE GR	ENADIN	ES			
Canouan,St.Vincent And The Grenadines	TVSC		Y	Y	Y	N	Y
E.T.Joshua, St. Vincent, And The Grenadines	TVSV	SVD	Y	Y	Y	N	Y
J.F. Mitchell,Bequia St.Vincent And The Grenadines	TVSB		Y	Y	Y	N	N
Mustique,St.Vincent And The Grenadines	TVSM		Y	Y	Y	N	Y
Union Island, St. Vincent And The Grenadines	TVSU		Y	Y	Y	N	Y
*	M - SURIN	NAME	1		ı	ı	
J.A. Pengel Intl.Airp	SMJP	PBM	Y	Y	Y	N	Y
Nickerie/Maj. Fernandes	SMNI		Y	Y	Y	N	Y
Zorg En Hoop	SMZO		Y	Y	Y	N	Y
CAR/SAM - TI		ND TOBA	GO		I	ı	
Crown Point, Togago	TTCP		Y	Y	Y	N	Y
Piarco, Trinidad	TTPP	POS	Y	Y	Y	N	Y
CAR/SAM - TURKS AND CA	ICOS ISLA	NDS (UNI	TED KIN	GDOM	()	ı	
Grand Turk	MBGT		Y	Y	Y	N	Y
Providenciales	MBPV		Y	Y	Y	N	Y
South Caicos	MBSC	XSC	Y	Y	Y	N	Y
CAR/SAM -	UNITED K	INGDOM	[ı	ı	
Mount Pleasant	EGYP		N	Y	Y	Y	N
	M - URU(GUAY	1	1	I	I	
Colonia/Intl "Laguna De Los Patos"	SUCA	CYR	Y	Y	Y	N	Y
Durazno/Santa Bernardina Intl. De Alternativa	SUDU		N	Y	Y	N	Y
Maldonado/ Intl C/C Carlos A.Curbelo "Lag. D. S."	SULS		Y	Y	Y	N	Y
Montevideo/Ad Angel S. Adami	SUAA		Y	Y	Y	N	Y
Montevideo/Intl.Carrasco "Gral. Cesareo L. Berisso"	SUMU	MVD	Y	Y	Y	N	Y
Rivera/Intl. P. G. (Pil. A.M.) Don Oscar D. Gestido	SURV		Y	Y	Y	N	Y
Salto/Intl.Nueva Hesperides	SUSO		Y	Y	Y	N	Y
•	I - VENEZ	ZUELA	1 -	1 -		'	-
Acarigua, Portuguesa	SVAC	AGV	N	Y	Y	N	Y
B.A. Generalisimo Francisco De M., Caracas, M.	SVFM	110,	N	Y	Y	N	Y
Barcelona, Anzoategui	SVBC	BLA		Y	Y	N	Y
Barinas, Barinas	SVBI	BNS		Y	Y	N	Y
Barquisimeto, Lara	SVBM	BRM	N	Y	Y	N	Y
Calabozo, Guarico	SVCL	CLZ	N	Y	Y	N	Y
Ciudad Bolivar, Bolivar	SVCB	CBL	N	Y	Y	N	Y
Coro, Falcon	SVCB	CZE	N	Y	Y	N	Y
COTO, I alcoli	BYCK	CZE	14	1	1	1.1	1

CAR/SAM	- VENE	ZUELA					
Name of Aerodrome	CCCC	IATA	AOP	SA	SP	FC	FT
Cumana, Sucre	SVCU		N	Y	Y	N	Y
Guanare, Portuguesa	SVGU	GUQ	N	Y	Y	N	Y
Guiria, Sucre	SVGI		N	Y	Y	N	Y
Maiquetia, Internacional Simon Bolivar, M., Vargas	SVMI		N	Y	Y	N	Y
Maracaibo, Zulia	SVMC	MAR		Y	Y	N	Y
Margarita, Nueva Esparta	SVMG	MRX		Y	Y	N	Y
Maturin, Monagas	SVMT	MUN	N	Y	Y	N	Y
Merida, Merida	SVMD	MRD	N	Y	Y	N	Y
Paraguana, Josefa Camejo, Falcon	SVJC			Y	Y	N	Y
Puerto Ayacucho, Amazonas	SVPA		N	Y	Y	N	Y
San Antonio Del Tachira, Tachira	SVSA			Y	Y	N	Y
San Fernando De Apure, Apure	SVSR	SFD	N	Y	Y	N	Y
San Juan De Los Morros, Guarico	SVJM		N	Y	Y	N	Y
Santo Domingo, B.A.M. Buenaventura Vivas, Tachira	SVSO	STD	N	Y	Y	N	Y
Tumeremo, Bolivar	SVTM		N	Y	Y	N	Y
Valencia, Carabobo	SVVA	VLN	N	Y	Y	N	Y
Valle De La Pascua, Guarico	SVVP		N	Y	Y	N	Y
CAR/SAM - VIRGIN I	SLANDS	(UNITE	D STAT	ES)			
Charlotte Amalie St. Thomas/Cyril E. King, Vi.	TIST		Y	Y	Y	N	Y
Henry.E.Rohlsen	TISX	STX	Y	Y	Y	N	Y

ANNEX 1 – EUR

EUR	- ALBAN	IA					
Name of Aerodrome	CCCC	IATA	AOP	SA	SP	FC	FT
Tirana	LATI	TIA	Y	Y	Y	N	Y
EUR -	- ARMEN	NIA					
Gyumri	UDSG		Y	Y	Y	N	Y
Stepanavan	UDLS		Y	Y	Y	N	Y
Yerevan	UDYZ	EVN	Y	Y	Y	N	Y
EUR	- AUSTR						
Graz	LOWG	GRZ	Y	Y	Y	Y	N
Hohenems-Dornbirn	LOIH	НОН	Y	Y	Y	Y	N
Innsbruck	LOWI		Y	Y	Y	N	Y
Klagenfurt	LOWK	KLU	Y	Y	Y	N	Y
Linz	LOWL	LNZ	Y	Y	Y	N	Y
Salzburg	LOWS	SZG	Y	Y	Y	N	Y
St. Johann/Tirol	LOIJ		Y	N	N	N	N
Voslau	LOAV		Y	Y	Y	Y	N
Wels	LOLW		Y	N	N	N	N
Wien-Schwechat	LOWW	VIE	Y	Y	Y	N	Y
Wr. Neustadt/Ost	LOAN		N	Y	Y	Y	N
Zell Am See	LOWZ		Y	Y	Y	N	N
Zeltweg Mil	LOXZ		N	Y	Y	N	N
	AZERBA	<u>IJAN</u>	•	1			•
Ganja	UBBG		Y	Y	Y	Y	N
Heydar Aliyev International Airport	UBBB	BAK	Y	Y	Y	N	Y
Nakhchivan	UBBN		Y	Y	Y	Y	N
EUR	- BELAR	US					
Brest	UMBB	BQT	Y	Y	Y	Y	N
Gomel	UMGG	GME	Y	Y	Y	Y	N
Grodno	UMMG	GNA	Y	Y	Y	Y	N
Lipki	UMMI		N	Y	Y	Y	N
Minsk-1	UMMM	MSQ	Y	Y	Y	Y	N
Minsk-2	UMMS		Y	Y	Y	Y	N
Mogilev	UMOO		Y	N	N	N	N
Vitebsk	UMII		Y	N	N	N	N
EUR	- BELGIU	U M					
Antwerpen/Deurne	EBAW	ANR	Y	Y	Y	Y	N
Balen/Keiheuvel	EBKH		Y	N	N	N	N
Brussels/Brussels-National	EBBR	BRU	Y	Y	Y	N	Y
Charleroi/Brussels South	EBCI	CRL	Y	Y	Y	Y	N
Genk/Zwartberg	EBZW		Y	N	N	N	N
Grimbergen/Lint	EBGB		Y	N	N	N	N
Kortrijk/Wevelgem	EBKT		Y	N	N	N	N
Liege/Liege (Civ)	EBLG	LGG	Y	Y	Y	Y	N
Oostende-Brugge/Oostende	EBOS	OST	Y	Y	Y	N	Y
Saint-Hubert/Saint-Hubert	EBSH		Y	N	N	N	N
Spa/La Sauveniere	EBSP		Y	N	N	N	N
Tournai/Maubray	EBTY		Y	N	N	N	N

EUR - BOSNIA	EUR - BOSNIA AND HERZEGOVINA										
Name of Aerodrome	CCCC	IATA	AOP	SA	SP	FC	FT				
Banja Luka	LQBK		Y	Y	Y	Y	N				
Mostar	LQMO		Y	Y	Y	N	N				
Sarajevo	LQSA	SJJ	Y	Y	Y	Y	N				
Tuzla	LQTZ		Y	Y	Y	N	N				
EUR -	BULGA	RIA									
Burgas	LBBG	BOJ	Y	Y	Y	Y	N				
Gorna Oryahovitsa	LBGO		N	Y	Y	Y	N				
Plovdiv	LBPD	PDV	N	Y	Y	Y	N				
Sofia	LBSF	SOF	Y	Y	Y	N	Y				
Varna	LBWN	VAR	Y	Y	Y	N	Y				
EUR	- CROAT	ΓIA									
Brac/Brac I	LDSB		Y	Y	Y	N	N				
Dubrovnik/Cilipi	LDDU	DBV	Y	Y	Y	N	Y				
Losinj/Losinj I.	LDLO										
Osijek/Klisa	LDOS		Y	Y	Y	Y	N				
Pula/Pula	LDPL	PUY	Y	Y	Y	N	Y				
Rijeka/Krk I.	LDRI	RJK	Y	Y	Y	Y	N				
Split/Kastela	LDSP	SPU	Y	Y	Y	N	Y				
Vrsar/Crljenka	LDPV		Y	N	N	N	N				
Zadar/Zemunik	LDZD	ZAD	Y	Y	Y	Y	N				
Zagreb/Pleso	LDZA	ZAG	Y	Y	Y	N	Y				
	- CYPRI	1		1			T				
Larnaka/Intl	LCLK	LCA	Y	Y	Y	N	Y				
Nicosia/Intl (Dca)	LCNC		Y	Y	Y	N	Y				
Pafos/Intl	LCPH	PFO	Y	Y	Y	N	Y				
EUR - CZ		1									
Brno/Turany	LKTB	BRQ	Y	Y	Y	N	Y				
Holesov	LKHO	GTW	N	Y	Y	N	N				
Karlovy Vary	LKKV	KLV	Y	Y	Y	Y	N				
Kunovice	LKKU	OGD	N	Y	Y	Y	N				
Ostrava/Mosnov	LKMT	OSR	Y	Y	Y	N	Y				
Pardubice	LKPD		Y	Y	Y	N N	N Y				
Praha/Ruzyne	LKPR - DENM A	DV	1	I	1	IN	I				
	EKYT		V	V	V	NT	Y				
Aalborg (Civ/Mil)	1	AAL	Y	Y	Y	N					
Aarhus	EKAH	AAR	Y	Y	Y	Y	N				
Billund	EKBI	D	Y	Y	Y	N	Y				
Bornholm/Ronne	EKRN	RNN	Y	Y	Y	Y	N				
Esbjerg	EKEB	EBJ	Y	Y	Y	Y	N				
Karup (Mil)	EKKA		Y	Y	Y	Y	N				
Kobenhavn/Kastrup	EKCH	СРН	Y	Y	Y	N	Y				
Kobenhavn/Roskilde	EKRK	RKE	Y	Y	Y	Y	N				
Kolding/Vamdrup	EKVD		Y	Y	Y	Y	N				
Lolland Falster/Maribo	EKMB	MRW	Y	Y	Y	Y	N				
Odense	EKOD	ODE	Y	Y	Y	Y	N				
Sindal	EKSN	CNL	Y	Y	Y	Y	N				
Skive	EKSV	CITE	Y	Y	Y	Y	N				
	+	SCD									
Sonderborg	EKSB	SGD	Y	Y	Y	Y	N				

EUR	- DENMA	RK					
Name of Aerodrome	CCCC	IATA	AOP	SA	SP	FC	FT
Stauning	EKVJ	STA	Y	Y	Y	Y	N
Thisted	EKTS	TED	Y	Y	Y	Y	N
Vojens/Skrydstrup (Mil)	EKSP		Y	Y	Y	Y	N
EUR	- ESTON	IA					
Kardla	EEKA		Y	Y	Y	N	N
Kuressaare	EEKE		Y	Y	Y	N	N
Parnu	EEPU		Y	Y	Y	N	N
Tallinn	EETN	TLL	Y	Y	Y	Y	N
Tartu/Ulenurme	EETU	TAY	Y	Y	Y	N	N
EUR	- FINLA	ND	l .				
Enontekio	EFET	ENF	N	Y	Y	Y	N
Halli Y	EFHA	KEV	N	Y	Y	Y	N
Helsinki-Malmi	EFHF	HEM	Y	Y	Y	N	N
Helsinki-Vantaa (Finavia)	EFHK	HEL	Y	Y	Y	N	Y
Ivalo	EFIV	IVL	Y	Y	Y	Y	N
Joensuu	EFJO	JOE	N	Y	Y	Y	N
Jyvaskyla	EFJY	JYV	N	Y	Y	Y	N
Kajaani	EFKI	KAJ	N	Y	Y	Y	N
Kauhava	EFKA	KAU	N	Y	Y	Y	N
Kemi-Tornio	EFKE	KEM	N	Y	Y	Y	N
Kittila	EFKT	KTT	N	Y	Y	Y	N
Kruunupyy	EFKK	KOK	N	Y	Y	Y	N
Kuopio	EFKU	KUO	N	Y	Y	N	Y
Kuusamo	EFKS	KAO	N	Y	Y	Y	N
Lappeenranta	EFLP	LPP	Y	Y	Y	Y	N
Mariehamn	EFMA	MHQ	Y	Y	Y	Y	N
Mikkeli	EFMI	MIK	N	Y	Y	Y	N
Oulu	EFOU	OUL	Y	Y	Y	Y	N
Pori	EFPO	POR	N	Y	Y	Y	N
Rovaniemi	EFRO	RVN	Y	Y	Y	Y	N
Savonlinna	EFSA	SVL	N	Y	Y	Y	N
Seinajoki	EFSI	SJY	N	Y	Y	Y	N
Tampere-Pirkkala	EFTP	TMP	Y	Y	Y	N	Y
Turku	EFTU	TKU	Y	Y	Y	N	Y
Utti	EFUT	UTI	N	Y	Y	Y	N
Vaasa	EFVA	VAA	Y	Y	Y	Y	N
Varkaus	EFVR	VRK	N	Y	Y	Y	N
	R - FRANC	CE					
Agen-La Garenne	LFBA		N	Y	Y	Y	N
Aix-Les-Milles	LFMA		N	Y	Y	N	N
Ajaccio-Campo Dell'oro	LFKJ		Y	Y	Y	Y	N
Annecy-Meythet	LFLP		N	Y	Y	Y	N
Bale-Mulhouse	LFSB		N	Y	Y	N	Y
Bastia-Poretta	LFKB		Y	Y	Y	N	Y

	EUR - FRANC	E					
Name of Aerodrome	CCCC	IATA	AOP	SA	SP	FC	FT
Beauvais-Tille	LFOB		Y	Y	Y	Y	N
Bergerac-Roumaniere	LFBE		N	Y	Y	Y	N
Beziers-Vias	LFMU		N	Y	Y	Y	N
Biarritz-Bayonne-Anglet	LFBZ		Y	Y	Y	Y	N
Bordeaux-Merignac	LFBD		Y	Y	Y	N	Y
Bourges	LFLD		N	Y	Y	Y	N
Brest-Guipavas	LFRB	BES	Y	Y	Y	N	Y
Caen-Carpiquet	LFRK	CFR	Y	Y	Y	Y	N
Calais-Dunkerque	LFAC		N	N	N	N	N
Calvi-Sainte-Catherine	LFKC	CLY	Y	Y	Y	N	Y
Cannes-Mandelieu	LFMD	CEQ	Y	Y	Y	Y	N
Carcassonne-Salvaza	LFMK	CCF	N	Y	Y	Y	N
Castelnaudary-Villeneuve	LFMW	001	N	Y	Y	Y	N
Chalons-Vatry	LFOK		N	Y	Y	N	Y
Chambery-Aix-Les-Bains	LFLB	CMF	Y	Y	Y	Y	N
Cherbourg-Maupertus	LFRC	CER	Y	Y	Y	Y	N
Clermont-Ferrand-Auvergne Clermont Ccer	LFLC	CFE	Y	Y	Y	Y	N
Cognac-Chateaubernard	LFBG	CIL	N	Y	Y	Y	N
Deauville-Saint-Gatien	LFRG		Y	Y	Y	Y	N
Dijon-Longvic	LFSD		N	Y	Y	Y	N
Dinard-Pleurtuit-St-Malo	LFRD	DNR	Y	Y	Y	N	Y
Dole-Tavaux	LFGJ	DLE	Y	Y	Y	Y	N
Evreux-Fauville	LFOE	DLL	N	Y	Y	Y	N
Figari-Sud-Corse	LFKF		N	Y	Y	Y	N
Grenoble-Saint-Geoirs	LFLS	GNB	Y	Y	Y	N	Y
Hyeres-Le Palyvestre	LFTH	XHE	Y	Y	Y	Y	N
Istres-Le Tube ; Istres Ccer	LFMI	AHE	N	Y	Y	Y	N
La Rochelle-Ile De Re	LFBH		Y	Y	Y	Y	N
Lannion	LFRO	LAI	Y	Y	Y	Y	N
Le Havre-Octeville	LFOH	LAI	Y	Y	Y	Y	N
Le Mans-Arnage	LFRM	1	N	Y	Y	N	Y
Le Touquet-Paris-Plage	LFAT	1	Y	N	N	N	N
Lille-Lesquin	LFQQ	LIL	Y	Y	Y	N	Y
Limoges-Bellegarde	LFBL	LIL	N	Y	Y	Y	N
Lorient-Lann-Bihoue	LFRH	1	N	Y	Y	Y	
Lyon Saint-Exupery	LFLL	LYS	Y	Y	Y	N	N Y
Lyon-Bron	LFLY	LYN	Y	Y	Y	Y	N
Marseille-Provence	LFML	MRS	Y	Y	Y	N	Y
Melun-Villaroche	LFPM	MIKS	N	Y	Y	Y	N
	LFJL		N	Y	Y	Y	N
Metz Nancy-Lorraine		MDI		Y	Y		
Montpellier-Mediterrannee	LFMT	MPL	Y Y	Y	Y	Y	N Y
Nantes Atlantique	LFRS	NTE	Y	Y	Y	N	Y
Nice-Cote D'azur	LFMN	NCE				N	
Nimes-Garons	LFTW	FNI	Y	Y	Y	Y	N
Paris-Charles De Gaulle	LFPG	CDG	Y	Y	Y	N	Y
Paris-Le Bourget	LFPB	LBG	Y	Y	Y	N	Y
Paris-Orly	LFPO	ORY	Y	Y	Y	N	Y
Pau-Pyrenees	LFBP	PUF	Y	Y	Y	Y	N
Perpignan-Rivesaltes	LFMP	PGF	Y	Y	Y	Y	N
Poitiers-Biard	LFBI	PIS	Y	Y	Y	N	Y

	EUR - FRANC	CE					
Name of Aerodrome	CCCC	IATA	AOP	SA	SP	FC	FT
Quimper-Pluguffan	LFRQ	UIP	Y	Y	Y	Y	N
Reims-Champagne	LFSR	RHE	Y	Y	Y	Y	N
Rennes-St-Jacques	LFRN	RNS	Y	Y	Y	Y	N
Rodez-Marcillac	LFCR		N	Y	Y	Y	N
Rouen-Vallee De Seine	LFOP		N	Y	Y	Y	N
Saint-Brieuc-Armor	LFRT	SBK	Y	Y	Y	Y	N
Saint-Etienne-Boutheon	LFMH	EBU	Y	Y	Y	Y	N
Saint-Nazaire-Montoir	LFRZ	SNR	Y	Y	Y	Y	N
Strasbourg-Entzheim	LFST	SXB	Y	Y	Y	Y	N
Tarbes Lourdes Pyrenees	LFBT	XTB	Y	Y	Y	Y	N
Toulouse-Blagnac ; Toulouse/Ccer	LFBO	TLS	Y	Y	Y	N	Y
Tours Val De Loire	LFOT	TUF	Y	Y	Y	N	Y
Toussus-Le-Noble	LFPN	TNF	Y	Y	Y	Y	N
Troyes-Barberey	LFQB		N	Y	Y	Y	N
Vichy-Charmeil	LFLV		N	Y	Y	Y	N
	EUR - GEORG	FIA	I.				
Kutaisi/Kopitnari	UGKO		Y	Y	Y	N	N
Tbilisi/Tbilisi	UGTB	TBS	Y	Y	Y	N	Y
	- GERMANY	120					
Altenburg-Nobitz	EDAC	AOC	Y	Y	Y	Y	N
Augsburg	EDMA	AGB	Y	Y	Y	Y	N
Barth	EDBH	AGD	Y	Y	Y	Y	N
Bautzen	EDAB		Y	N	N	N	N
Bayreuth Y	EDAB	BYU	Y	Y	Y	Y	N
Berlin-Schonefeld	EDQB	SXF	Y	Y	Y	N	Y
Berlin-Tegel	EDDT	TXL	Y	Y	Y	N	Y
Berlin-Tegel Berlin-Tempelhof	EDDI	THF	Y	Y	Y	N	Y
Bielefeld	EDLI	1111	Y	Y	Y	Y	N
Bonn-Hangelar	EDKB		Y	N	N	N	N
Braunschweig-Wolfsburg	EDVE	BWE	Y	Y	Y	Y	N
Bremen	EDDW	BRE	Y	Y	Y	Y	N
Bremerhaven	EDWB	DKL	Y	N	N	N	N
Coburg-Brandensteinsebene	EDWB		Y	N	N	N	N
Cottbus-Drewitz	EDCD		Y	N	N	N	N
Donaueschingen-Villingen	EDTD		Y	Y	Y	Y	N
Dortmund-Wickede	EDLW	DTM	Y	Y	Y	Y	N
Dresden	EDDC	DRS	Y	Y	Y	Y	N
Dusseldorf	EDDL	QDU	Y	Y	Y	N	Y
Eggenfelden	EDME	QDU	Y	N	N	N	N
Emden	EDME		Y	Y	Y	Y	N
Erfurt	EDWE	ERF	Y	Y	Y	N	Y
Essen/Mulheim	EDLE	LKF	Y	N	N N	N	N
			Y	Y	Y	Y	N
Flensburg-Schaferhaus Frankfurt/Main	EDXF	ED A	Y	Y	<u>Y</u> Y		Y
	EDDF	FRA	Y	_		N	
Frankfurt-Egelsbach	EDFE	TITINT		N	N	N	N Y
Frankfurt-Hah	EDFH	HHN	Y	Y	Y	N	
Freiburg Im Breisgau	EDTF		Y	N	N	N	N

EUR - GERMANY							
Name of Aerodrome	CCCC	IATA	AOP	SA	SP	FC	FT
Friedrichshafen	EDNY	FDH	Y	Y	Y	Y	N
Hamburg	EDDH	HAM	Y	Y	Y	N	Y
Hamburg-Finkenwerder	EDHI	XFW	Y	Y	Y	Y	N
Hannover	EDDV	HAJ	Y	Y	Y	N	Y
Heringsdorf	EDAH		Y	Y	Y	Y	N
Hof-Plauen	EDQM	HOQ	Y	Y	Y	Y	N
Ingolstadt/Manching	ETSI		Y	Y	Y	Y	N
Karlsruhe/Baden-Baden	EDSB	FKB	Y	Y	Y	Y	N
Kassel-Calden	EDVK	KSF	Y	Y	Y	Y	N
Kiel-Holtenau	EDHK	KEL	Y	Y	Y	Y	N
Koln/Bonn	EDDK	CGN	Y	Y	Y	N	Y
Konstanz	EDTZ		Y	N	N	N	N
Laage	ETNL		Y	Y	Y	Y	N
Lahr	EDTL	LHA	Y	Y	Y	Y	N
Landshut	EDML		Y	Y	Y	Y	N
Leipzig/Halle	EDDP	LEJ	Y	Y	Y	N	Y
Lemwerder	EDWD	XLW	Y	N	N	N	N
Lubeck-Blankensee	EDHL	LBC	Y	Y	Y	Y	N
Magdeburg Magdeburg	EDBM	ZMG	Y	Y	Y	Y	N
Mannheim City	EDFM	MHG	Y	Y	Y	Y	N
Monchengladbach	EDLN	MGL	Y	Y	Y	N	Y
Munchen	EDDM	MUC	Y	Y	Y	N	Y
Munster/Osnabruck	EDDG	FMO	Y	Y	Y	Y	N
Neubrandenburg	ETNU	TIVIO	Y	Y	Y	Y	N
Niederrhein	EDLV		Y	Y	Y	Y	N
Nurnberg	EDDN	NUE	Y	Y	Y	N	Y
Oberpfaffenhofen	EDMO	OBF	Y	Y	Y	Y	N
Offenburg	EDTO	ODI	Y	N	N	N	N
Paderborn/Lippstad	EDLP	PAD	Y	Y	Y	Y	N
Saarbrucken	EDDR	SCN	Y	Y	Y	N	Y
Schwabish Hall-Hessental Nc	EDTY	DC11	Y	N	N	N	N
Schwerin-Parchim	EDOP		Y	Y	Y	Y	N
Siegerland	EDGS		Y	Y	Y	Y	N
Stadtlohn-Vreden	EDUS		Y	N	N	N	N
Straubing-Wallmuhle	EDMS		Y	Y	Y	Y	N
Stuttgart Stuttgart	EDDS	STR	Y	Y	Y	N	Y
Trier-Fohren	EDRT	SIK	Y	N	N	N	N
Westerland/Sylt	EDXY	GWT	Y	Y	Y	Y	N
Worms	EDAW	OWI	Y	N	N	N	N
Zweibrucken	EDFV		Y	Y	Y	Y	N
Gibraltar (United Kingdom)	EDKZ		I	1	1	1	1/
• • •	ALTAR (UNIT	ED KIN	CDOM)	1			
Gibraltar (North Front)	LXGB	GIB	Y	Y	Y	Y	N
Giorana (Norm Piont)	EUR - GREE		1	1 1	1	1	1.4
Alexandroupolis/Dimokritos	LGAL	AXD	Y	Y	Y	N	Y
Almiros/Nea Anchialos (Mil)	LGBL	71710	Y	N	N	N	N
Andravida (Mil)	LGAD	PYR	Y	Y	Y	N	Y
Araxos (Mil)	LGAD	GPA	Y	N	N	N	N
ATAXUS (IVIII)	LUKA	GPA	ĭ	1/	1/	1/	IN

I	EUR - GREE(CE					
Name of Aerodrome	CCCC	IATA	AOP	SA	SP	FC	FT
Athinai/Eleftherios Venizelos	LGAV		Y	Y	Y	N	Y
Chania/Ioannis Daskalogiannis (Mil)	LGSA	CHQ	Y	N	N	N	N
Chios/Omiros	LGHI	JKH	Y	N	N	N	N
Elefsis (Mil)	LGEL		Y	Y	Y	N	Y
Ioannina/King Pyrros	LGIO						
Iraklion/Nikos Kazantzakis	LGIR	HER	Y	Y	Y	N	Y
Kalamata (Mil)	LGKL	KLX	Y	Y	Y	N	Y
Karpathos	LGKP	AOK	Y	N	N	N	N
Kavala/Megas Alexandros	LGKV	KVA	Y	Y	Y	Y	N
Kefallinia	LGKF	EFL	Y	Y	Y	N	Y
Kerkira/Ioannis Kapodistrias	LGKR	CFU	Y	Y	Y	N	Y
Kithira	LGKC	KIT	N	Y	Y	Y	N
Kos/Ippokratis	LGKO	KGS	Y	Y	Y	N	Y
Limnos/Ifaistos	LGLM	LXS	Y	Y	Y	Y	N
Mikonos	LGMK	JMK	Y	N	N	N	N
Mitilini/Odysseas Elytis	LGMT	MJT	Y	Y	Y	Y	N
Preveza/Aktion (Mil)	LGPZ	PVK	Y	N	N	N	N
Rodos/Diagoras	LGRP	RHO	Y	Y	Y	N	Y
Samos/Aristarchos Of Samos	LGSM	SMI	Y	Y	Y	Y	N
Santorini	LGSR	JTR	Y	Y	Y	N	Y
Skiathos/Alexandros Papadiamandis	LGSK	JSI	Y	N	N	N	N
Thessaloniki/Makedonia	LGTS	SKG	Y	Y	Y	N	Y
Zakinthos/Dionisios Solomos	LGZA	ZTH	Y	Y	Y	Y	Y
	UR - HUNGA	1	•	•			
Budapest/Ferihegy	LHBP	BUD	Y	Y	Y	N	Y
Debrecen Y	LHDC	DEB	N	Y	Y	Y	N
Pecs/Pogany	LHPP	QPJ	N	Y	Y	N	N
Szeged Y	LHUD	QZD	N	Y	Y	N	N
Szeged 1	LHSY	-,	N	Y	Y	N	N
· · · · · · · · · · · · · · · · · · ·	CUR - IRELA	ND	11		-	11	11
Connaught	EIKN	עו	Y	Y	Y	Y	N
Cork	EICK	ORK	Y	Y	Y	Y	N
Dublin	EIDW	DUB	Y	Y	Y	N	Y
Kerry (Farranfore)	EIKY	202	Y	N	N	N	N
Shannon	EINN	SNN	Y	Y	Y	N	Y
Sitamon	EUR - ITAL		1	1	1	11	1
Albanga	LIMG		Y	V	Y	Y	NI
Alchera (Fortilia	LING	ALL	Y	Y	Y	Y	N N
Alghero/Fertilia		AHO	N Y	Y	Y	Y	N N
Amendola (Mil)	LIBA LIPY	AOI	Y	Y	Y		
Ancona/Falconara	LIMW	AOI	Y	+	N N	Y	N N
Aosta Aviano (Mil)			N N	N Y	Y	N Y	N N
Aviano (MII) Bari/Palese	LIPA LIBD	BRI	Y	Y	Y	Y	N N
			Y	Y	Y	1	
Bergamo/Orio Al Serio	LIME	BGY				Y	N
Bologna/Borgo Panigale	LIPE	BLQ	Y	Y	Y	Y	N
Bolzano Deiradia://Capala	LIPB	BZO	Y	Y		N	N
Brindisi/Casale	LIBR	BDS	Y	Y	Y	N	Y
Cagliari/Elmas (Mil)	LIEE	CAG	Y	Y	Y	Y	N

	EUR - ITAL	Y					
Name of Aerodrome	CCCC	IATA	AOP	SA	SP	FC	FT
Cameri (Mil)	LIMN		N	Y	Y	Y	N
Catania/Fontanarossa	LICC	CTA	Y	Y	Y	Y	N
Cervia (Mil)	LIPC		N	Y	Y	Y	N
Como (Idroscalo)	LILY		Y	Y	Y	N	N
Crotone	LIBC	CRV	N	Y	Y	Y	N
Cuneo/Levaldigi	LIMZ	CUF	Y	Y	Y	Y	N
Decimomannu (Mil)	LIED	DCI	N	Y	Y	Y	N
Dobbiaco Y F	LIVD		N	Y	Y	Y	N
Ferrara Y C F	LIPF		N	Y	Y	Y	N
Firenze/Peretola	LIRQ	FLR	Y	Y	Y	Y	N
Foggia/Gino Lisa	LIBF	FOG	N	Y	Y	Y	N
Forli'	LIPK	FRL	Y	Y	Y	Y	N
Frontone	LIVF		N	Y	Y	Y	N
Frosinone (Mil)	LIRH		N	Y	Y	Y	N
Genova/Sestri	LIMJ	GOA	Y	Y	Y	N	Y
Ghedi (Mil)	LIPL	QBS	N	Y	Y	Y	N
Gioia Del Colle (Mil)	LIBV		N	Y	Y	Y	N
Grazzanise (Mil)	LIRM		N	Y	Y	Y	N
Grosseto (Mil)	LIRS	GRS	N	Y	Y	Y	N
Guidonia (Mil)	LIRG		N	Y	Y	Y	N
Lamezia/Terme	LICA	SUF	Y	Y	Y	Y	N
Lampedusa	LICD	LMP	N	Y	Y	Y	N
Latina (Mil)	LIRL	QLT	N	Y	Y	Y	N
Lecce/Galatina (Mil)	LIBN	LCC	N	Y	Y	Y	N
Marina Di Campo	LIRJ	EBA	N	N	N	N	N
Marina Di Ravenna	LIVM		N	Y	Y	N	N
Milano/Bresso	LIMB		N	Y	Y	Y	N
Milano/Linate	LIML	LIN	Y	Y	Y	N	Y
Milano/Malpensa	LIMC	MXP	Y	Y	Y	N	Y
Napoli/Capodichino	LIRN	NAP	Y	Y	Y	N	Y
Novi Ligure	LIMR		N	Y	Y	Y	N
Olbia/Costa Smeralda	LIEO	OLB	Y	Y	Y	Y	N
Padova	LIPU	QPA	Y	N	N	N	N
Palermo/Punta Raisi	LICJ	PMO	Y	Y	Y	N	Y
Pantelleria	LICG	PNL	Y	Y	Y	Y	N
Parma	LIMP	PMF	Y	Y	Y	N	N
Perugia/S. Egidio	LIRZ	PEG	Y	Y	Y	N	N
Pescara	LIBP	PSR	Y	Y	Y	Y	N
Piacenza/S.Damiano (Mil)	LIMS	QPZ	N	Y	Y	Y	N
Pisa/S. Giusto (Mil)	LIRP	PSA	Y	Y	Y	N	Y
Pratica Di Mare (Mil)	LIRE		N	Y	Y	Y	N
Reggio Calabria	LICR	REG	Y	Y	Y	Y	N
Rieti	LIQN		Y	Y	Y	Y	N
Rimini/Miramare (Mil.)	LIPR	RMI	Y	Y	Y	Y	N
Rivolto (Mil)	LIPI		N	Y	Y	Y	N

EU	R - ITAL	Y					
Name of Aerodrome	CCCC	IATA	AOP	SA	SP	FC	FT
Roma/Ciampino (Mil.)	LIRA	CIA	Y	Y	Y	N	Y
Roma/Fiumicino	LIRF	FCO	Y	Y	Y	N	Y
Roma/Urbe	LIRU		Y	Y	Y	N	N
Sarzana/Luni (Mil.)	LIQW		N	Y	Y	Y	N
Taranto/Grottaglie	LIBG	TAR	N	Y	Y	Y	N
Torino/Caselle	LIMF	TRN	Y	Y	Y	N	Y
Trapani/Birgi (Mil)	LICT	TPS	Y	Y	Y	Y	N
Trevico	LIRT		N	Y	Y	N	N
Treviso/S.Angelo (Mil)	LIPH	TSF	Y	Y	Y	Y	N
Trieste/Ronchi Dei Legionari	LIPQ	TRS	Y	Y	Y	Y	N
Venezia/S. Nicolo	LIPV		Y	N	N	N	N
Venezia/Tessera	LIPZ	VCE	Y	Y	Y	N	Y
Verona/Villafranca (Mil.)	LIPX	VRN	Y	Y	Y	Y	N
Vicenza (Mil.)	LIPT	VIC	N	N	N	N	N
Viterbo (Mil)	LIRV		N	Y	Y	Y	N
EUR -	KAZAKH	STAN					
Aktau	UATE]	Y	Y	Y	Y	N
Aktyubinsk	UATT	AKX	Y	Y	Y	N	Y
Almaty	UAAA	ALA	Y	Y	Y	N	Y
Astana	UACC	TSE	Y	Y	Y	N	Y
Atyrau	UATG	GUW	Y	Y	Y	Y	N
Karaganda	UAKK	KGF	Y	Y	Y	Y	N
Kokshetau	UACK		Y	Y	Y	Y	N
Kostanay	UAUU	KSN	Y	Y	Y	Y	N
Kyzylorda	UAOO		Y	Y	Y	Y	N
Pavlodar	UASP	PWQ	Y	Y	Y	Y	N
Petropavlovsk	UACP	PPK	N	Y	Y	Y	N
Semipalatinsk	UASS	PLX	Y	Y	Y	Y	N
Shymkent	UAII		Y	Y	Y	Y	N
Taraz	UADD	ļ	Y	Y	Y	Y	N
Uralsk	UARR	URA	N	Y	Y	Y	N
Ust-Kamenogorsk	UASK		Y	Y	Y	Y	N
Zhezkazgan Y	UAKD	NOTA NY	Y	Y	Y	Y	N
	KYRGYZS		* 7	***	X 7	N.T.	***
BISHKEK/MANAS	UAFM	FRU	Y	Y	Y	N	Y
OSH	UAFO	OSS	Y	Y	Y	N	N
	R - LATV	<u>IA</u>					
Daugavpils	EVDA	1	Y	N	N	N	N
Jekabpils	EVKA		Y	N	N	N	N
Jelgava	EVEA		Y	N	N	N	N
Liepaja Y	EVLA	LPX	Y	Y	Y	Y	N
Riga (Airport)	EVRA	RIX	Y	Y	Y	N	Y
Ventspils	EVVA	<u> </u>	N	Y	Y	N	N
	- LITHUA	1					
Kaunas Intl	EYKA	KUN	Y	Y	Y	Y	N
Palanga Intl	EYPA	PLQ	Y	Y	Y	Y	N
Siauliai Intl/Civ/Mil	EYSA	SQQ	Y	Y	Y	N	N
Vilnius Intl	EYVI	VNO	Y	Y	Y	Y	N

Name of Aerodrome	EUR	- LUXEMB(OURG					
Name of Aerodrome	Name of Aerodrome	CCCC	IATA	AOP	SA	SP	FC	FT
Name of Aerodrome	Luxembourg/Luxembourg	ELLX	LUX	Y	Y	Y	N	Y
LMML MLA Y Y Y N Y W N Y EUR - MONACO	E	CUR - MALT	A					
EUR - MONACO	Name of Aerodrome	CCCC	IATA	AOP	SA	SP	FC	FT
Nonaco	Luqa Airport	LMML	MLA	Y	Y	Y	N	Y
Podgorica/Cemovsko Polje	EU	UR - MONA	СО					
Dodgorica/Cemovsko Polje	Monaco	LNMC		Y	Y	Y	N	N
Tivat	EUR	- MONTENI	EGRO					
BUR - NETHERLANDS	Podgorica/Cemovsko Polje							
Amsterdam/Schiphol				Y	Y	Y	N	Y
Den Helder/De Kooy								
Deventer/Teuge		EHAM	AMS					
EHEH EIN	•		DHR					
Enschede/Twenthe Y								
Croningen/Eelde Y								
Hilversum/Hilversum								
Hoogeveen/Hoogeveen			GRQ					
Leiden/Valkenburg								
EHLE			LID					
Maastricht/Maastricht Aachen EHBK MST Y Y Y N Middelburg/Midden – Zeeland EHMZ Y N N N N Rotterdam/Rotterdam EHRD RTM Y Y Y N N Y Texel/Texel EHTX Y N	o contract of the contract of		LID					
Middelburg/Midden – Zeeland EHMZ Y N N N Rotterdam/Rotterdam EHRD RTM Y Y Y N Y Texel/Texel EHTX Y N N N N N Weert/Budel EHBD Y N			MST					
Rotterdam/Rotterdam EHRD RTM Y Y Y N Y Texel/Texel EHTX Y N Y N N N Y N N Y N N Y N N Y N N Y N N Y N N Y N N Y N N Y N N Y N N Y N N Y N N Y N N Y N N N Y N N			WIST					
Texel/Texel EHTX Y N N N Weert/Budel EHBD Y N N N EUR - NORWAY Alesund/Vigra ENAL AES Y Y Y Y N N N N N N N N N N N N Y Y N N Y N N Y N N Y N N Y N N Y N N Y N N Y N N Y N N Y N N Y N N Y N N Y N			RTM					
Weert/Budel EHBD Y N N N EUR - NORWAY Alesund/Vigra ENAL AES Y Y Y Y N N N A N A Y Y Y Y N N Y Y Y N Y Y N Y Y N Y Y N Y Y N Y Y N Y Y N Y Y N Y Y N Y Y N Y Y N Y Y N Y Y N Y Y N N Y Y N N Y Y N N Y Y N N Y Y N N Y Y N N Y Y N N Y N N N N N N N			KINI					
EUR - NORWAY Alesund/Vigra ENAL AES Y Y Y Y N Alta ENAT ALF Y Y Y Y N Y Y N Y Y N Y Y N Y Y N Y Y N Y Y N Y Y N Y Y N Y Y N Y Y N Y Y N Y Y N Y Y N Y Y N Y Y N N Y Y N N Y Y N N Y Y N N Y Y N N Y Y N N Y Y N N Y Y N N Y Y N N Y Y N N N Y Y <td< td=""><td></td><td></td><td></td><td></td><td></td><td>-</td><td></td><td></td></td<>						-		
Alesund/Vigra ENAL AES Y Y Y Y N Alta ENAT ALF Y Y Y Y N Y Y N Y Y N Y Y N Y Y N Y Y N Y Y N Y Y N Y Y N Y Y N Y Y N Y Y N Y Y N Y Y N Y Y N Y Y N Y Y N N Y Y N N Y Y N N Y Y N N Y Y N N Y Y N N Y Y N N Y Y N N Y Y N N Y Y N N N Y Y N </td <td></td> <td></td> <td>AY</td> <td></td> <td></td> <td></td> <td></td> <td></td>			AY					
Alta ENAT ALF Y Y Y N Andenes/Andoya ENAN N Y Y N Y Bardufoss ENDU N Y Y Y N Bergen/Flesland ENBR Y Y Y N Y Berlevag ENBR N Y Y N Y Bodo ENBO BOO Y Y Y N Y Bronnoysund/Bronnoy ENBN BNN N Y Y Y N Y Y N Y Y N Y Y N N Y Y N N Y Y N N Y Y N N Y Y N N Y Y N N Y Y N N Y Y N N Y Y N N N Y Y			1	Y	Y	Y	Y	N
Bardufoss ENDU N Y Y Y N Y Y N Y Y N Y N Y N Y N Y N Y N Y N N Y N N Y N N N Y Y N N Y Y N N Y Y N N Y Y N N Y Y N N N N Y Y Y N N N N Y Y N N N N N Y Y N <t< td=""><td></td><td></td><td></td><td></td><td></td><td></td><td></td><td></td></t<>								
Bergen/Flesland ENBR Y Y Y N Y Berlevag ENBV N Y Y N N Bodo ENBO BOO Y Y Y N Y Bronnoysund/Bronnoy ENBN BNN N Y Y Y N Ekofisk ENEK N Y Y Y N N Y Y N N N Y Y N N N Y Y N N N Y Y N N N N N Y Y N N N N N Y Y N <td< td=""><td>Andenes/Andoya</td><td>ENAN</td><td></td><td>N</td><td>Y</td><td>Y</td><td>N</td><td>Y</td></td<>	Andenes/Andoya	ENAN		N	Y	Y	N	Y
Berlevag ENBV N Y Y N N Bodo ENBO BOO Y Y Y N Y Bronnoysund/Bronnoy ENBN BNN N Y Y Y N Ekofisk ENEK N Y Y Y N Fagernes/Leirin ENFG VDB N Y Y Y N Farsund/Lista ENLI N Y Y Y N N Y Y N N Y Y N N Y Y N N Y Y N N Y Y N N Y N N Y Y N N Y Y N N Y Y N N Y Y N N Y Y N N Y Y N N N N N Y Y	Bardufoss	ENDU		N	Y	Y	Y	N
Bodo ENBO BOO Y Y Y N Y Bronnoysund/Bronnoy ENBN BNN N Y Y Y N N Y Y Y N N Y Y N N Y Y N N Y Y N N Y Y Y N N Y Y Y N N Y Y Y N N Y Y N N Y Y N N Y Y N N N Y Y N N N Y Y N N N N Y Y N N N N N Y Y N N N N Y Y N N N N Y Y N N N N Y Y N N N N <	Bergen/Flesland	ENBR					N	Y
Bronnoysund/Bronnoy ENBN BNN N Y Y Y N Ekofisk ENEK N Y Y Y N Fagernes/Leirin ENFG VDB N Y Y Y N Farsund/Lista ENLI N Y Y Y N Floro ENFL FRO N Y Y Y N Geilo/Dagali ENDI DLD N Y Y Y N Hammerfest ENHF HFT N Y Y Y N Harstad/Narvik/Evenes ENEV EVE Y Y Y N Haugesund/Karmoy ENHD HAU N Y Y Y N Kirkenes/Hoybuktmoen ENKR KKN Y Y Y N		ENBV						
Ekofisk ENEK N Y Y Y N N Y Y N N N Y Y N N Y Y N N Y Y N N Y Y N N Y Y N N N Y Y N N N Y Y N N N Y Y N N N Y Y N N N N Y Y N N N N N Y Y N			BOO					
Fagernes/Leirin ENFG VDB N Y Y Y N Farsund/Lista ENLI N Y Y Y N Floro ENFL FRO N Y Y Y N Geilo/Dagali ENDI DLD N Y Y Y N Hammerfest ENHF HFT N Y Y Y N Harstad/Narvik/Evenes ENEV EVE Y Y Y Y N Haugesund/Karmoy ENHD HAU N Y Y Y N Kirkenes/Hoybuktmoen ENKR KKN Y Y Y N N	,		BNN					
Farsund/Lista ENLI N Y Y Y N Floro ENFL FRO N Y Y Y N Geilo/Dagali ENDI DLD N Y Y Y N Hammerfest ENHF HFT N Y Y Y N Harstad/Narvik/Evenes ENEV EVE Y Y Y Y N Haugesund/Karmoy ENHD HAU N Y Y Y N Kirkenes/Hoybuktmoen ENKR KKN Y Y Y Y N								
Floro ENFL FRO N Y Y Y N Geilo/Dagali ENDI DLD N Y Y Y N Hammerfest ENHF HFT N Y Y Y N Harstad/Narvik/Evenes ENEV EVE Y Y Y Y N Haugesund/Karmoy ENHD HAU N Y Y Y N Kirkenes/Hoybuktmoen ENKR KKN Y Y Y N			VDB					
Geilo/DagaliENDIDLDNYYYNHammerfestENHFHFTNYYYNHarstad/Narvik/EvenesENEVEVEYYYYNHaugesund/KarmoyENHDHAUNYYYNKirkenes/HoybuktmoenENKRKKNYYYYN			EDC					
HammerfestENHFHFTNYYYNHarstad/Narvik/EvenesENEVEVEYYYYNHaugesund/KarmoyENHDHAUNYYYNKirkenes/HoybuktmoenENKRKKNYYYYN								
Harstad/Narvik/EvenesENEVEVEYYYNHaugesund/KarmoyENHDHAUNYYYNKirkenes/HoybuktmoenENKRKKNYYYYN								
Haugesund/KarmoyENHDHAUNYYYNKirkenes/HoybuktmoenENKRKKNYYYYN								
Kirkenes/Hoybuktmoen ENKR KKN Y Y Y N								
	•							
INTERNATIONAL PROPERTY IN TERMEDIA IN THE PROPERTY IN THE PROP	Kristiansand/Kjevik	ENCN	KRS	Y	Y	Y	Y	N

EU	R - NORW	AY					
Name of Aerodrome	CCCC	IATA	AOP	SA	SP	FC	FT
Kristiansund/Kvernberget	ENKB		N	Y	Y	Y	N
Lakselv/Banak	ENNA	LKL	Y	Y	Y	Y	N
Orland	ENOL	OLA	N	Y	Y	Y	N
Oslo/Gardermoen	ENGM		Y	Y	Y	Y	N
Roros	ENRO	RRS	N	Y	Y	Y	N
Rygge	ENRY		N	Y	Y	Y	N
Sandefjord/Torp	ENTO	TRF	Y	Y	Y	Y	N
Stavanger/Sola	ENZV	SVG	Y	Y	Y	N	Y
Svalbard/Longyear	ENSB	LYR	Y	Y	Y	N	Y
Svolvaer/Helle	ENSH	SVJ	N	Y	Y	Y	N
Tromso/Langnes	ENTC	TOS	Y	Y	Y	Y	N
Trondheim/Vaernes	ENVA	TRD	Y	Y	Y	N	Y
EU	R - POLAN	ND	I.	ı	I.		
Bydgoszcz/Szweredowo	EPBY		Y	Y	Y	N	Y
Gdansk/Lech Walesa	EPGD	GDN	Y	Y	Y	N	Y
Katowice/Pyrzowice	EPKT	KTW	Y	Y	Y	Y	N
Krakow/Balice	EPKK	KRK	Y	Y	Y	N	Y
Lodz/Lublinek	EPLL		Y	Y	Y	Y	N
Poznan/Lawica	EPPO	POZ	Y	Y	Y	Y	N
Rzeszow/Jasionka	EPRZ	RZE	Y	Y	Y	Y	N
Szczecin/Goleniow	EPSC	SZZ	Y	Y	Y	Y	N
Szczytno/Szymany	EPSY		Y	N	N	N	N
Warszawa/Okecie	EPWA	WAW	Y	Y	Y	N	Y
Wroclaw/Strachowice	EPWR	WRO	Y	Y	Y	Y	N
Zielona Gora/Babimost	EPZG		Y	Y	Y	Y	N
EU	JR - Portug	al	·		·	•	
Madeira and Azores) (Portugal) FARO	LPFR	FAO	Y	Y	Y	N	Y
FLORES	LPFL		N	Y	Y	Y	N
HORTA	LPHR		N	Y	Y	N	Y
LAJES	LPLA		N	Y	Y	N	Y
LISBOA	LPPT	LIS	Y	Y	Y	N	Y
MADEIRA	LPMA		Y	Y	Y	N	Y
PORTO	LPPR	OPO	Y	Y	Y	N	Y
PORTO SANTO	LPPS	PXO	Y	Y	Y	N	Y
EUR - REP			l		I		
Balti/International	LUBL		Y	Y	Y	Y	N
Cahul/International	LUCH		Y	Y	Y	Y	N
Chisinau/International	LUKK	KIV	Y	Y	Y	N	Y
	R - ROMAN		<u> </u>		ı -	- 1	
Arad/Arad	LRAR	ARW	Y	Y	Y	Y	N
Bacau/Bacau	LRBC	BCM	Y	Y	Y	Y	N
Baia Mare/Tautii Magheraus	LRBM	BAY	Y	Y	Y	Y	N
Bucuresti/Baneasa-Aurel Vlaicu	LRBS	BBU	Y	Y	Y	Y	N
Bucuresti/Henri Coanda	LROP	OTP	Y	Y	Y	N	Y
Caransebes/Caransebes	LRCS	CSB	Y	Y	Y	Y	N
Caranseues/ Caranseues	LIVCO	COD	1	1	1	1 1	T.N

EUR	- ROMAN	NIA					
Name of Aerodrome	CCCC	IATA	AOP	SA	SP	FC	FT
Constanta/Constanta	LRCK	CND	Y	Y	Y	Y	N
Craiova/Craiova	LRCV	CRA	Y	Y	Y	Y	N
Iasi/Iasi	LRIA	IAS	Y	Y	Y	Y	N
Oradea/Oradea	LROD	OMR	Y	Y	Y	Y	N
Satu Mare/Satu Mare	LRSM	SUJ	Y	Y	Y	Y	N
Sibiu/Sibiu	LRSB	SBZ	Y	Y	Y	Y	N
Suceava/Stefan Cel Mare-Suceava	LRSV	SCV	Y	Y	Y	Y	N
Targu Mures/Vidrasau	LRTM	TGM	Y	Y	Y	Y	N
Timisoara/Traian Vuia	LRTR	TSR	Y	Y	Y	N	Y
Tulcea/Cataloi	LRTC	TCE	Y	Y	Y	N	N
EUR - RUS	SIAN FED	ERATIC	N				
Name of Aerodrome	CCCC	IATA	AOP	SA	SP	FC	FT
Abakan	UNAA	HTA	Y	Y	Y	Y	N
Anadyr/Ugolny	UHMA	DYR	Y	Y	Y	N	Y
Anapa/Vityazevo	URKA		Y	Y	Y	Y	N
Arkhangelsk/Talagi	ULAA		Y	Y	Y	Y	N
Astrakhan	URWA		Y	Y	Y	Y	N
Barnaul	UNBB	ABA	Y	Y	Y	Y	N
Begishevo	UWKE		Y	Y	Y	Y	N
Belgorod	UUOB		Y	Y	Y	Y	N
Blagoveshchensk/Ignatyevo	UHBB		Y	Y	Y	Y	N
Bratsk	UIBB	BQS	Y	Y	Y	Y	N
Bryansk	UUBP		Y	Y	Y	Y	N
Cheboksary	UWKS		Y	Y	Y	Y	N
Chelyabinsk/Balandino	USCC	CEK	Y	Y	Y	Y	N
Chita/Kadala	UIAA		Y	Y	Y	N	Y
Elista	URWI		Y	Y	Y	N	N
Irkutsk	UIII	IKT	Y	Y	Y	N	Y
Kaliningrad/Khrabrovo	UMKK	KGD	Y	Y	Y	Y	N
Kazan	UWKD	KZN	Y	Y	Y	Y	N
Kemerovo	UNEE		Y	Y	Y	Y	N
Khabarovsk/Novy	UHHH	KHV	Y	Y	Y	N	Y
Kogalym	USRK		Y	Y	Y	Y	N
Krasnodar/Pashkovskiy	URKK	KRR	Y	Y	Y	Y	N
Krasnoyarsk/Yemelyanovo	UNKL	KJA	Y	Y	Y	Y	N
Kursk/Vostochny	UUOK		Y	Y	Y	Y	N
Magadan/Sokol	UHMM	GDX	Y	Y	Y	N	Y
Magnitogorsk	USCM		Y	Y	Y	N	Y
Makhachkala/Uytash	URML	MCX	Y	Y	Y	Y	N
Maykop	URKM		Y	Y	Y	Y	N
Mineralnyye Vody	URMM	MRV	Y	Y	Y	N	Y
Mirny	UERR		N	Y	Y	N	Y
Moscow/Domodedovo	UUDD	DME	Y	Y	Y	N	Y
Moscow/Sheremetyevo	UUEE	SVO	Y	Y	Y	N	Y
Moscow/Vnukovo	UUWW	VKO	Y	Y	Y	N	Y
Murmansk	ULMM	MMK	Y	Y	Y	Y	N
Nadym	USMM		N	Y	Y	N	Y

EUR -	RUSSIAN FED	ERATIO	N				
Name of Aerodrome	CCCC	IATA	AOP	SA	SP	FC	FT
Nalchik	URMN		Y	Y	Y	Y	N
Naryan-Mar	ULAM		N	Y	Y	N	Y
Nerungri/Chulma	UELL		N	Y	Y	N	Y
Nikolaevsk-Na-Amure	UHNN		N	Y	Y	N	Y
Nizhnevartovsk	USNN		N	Y	Y	N	Y
Nizhny Novgorod/Strigino	UWGG	GOJ	Y	Y	Y	Y	N
Novokuznetsk/Spichenkovo	UNWW	NOZ	N	Y	Y	N	Y
Novosibirsk/Tolmachevo	UNNT	OVB	Y	Y	Y	N	Y
Omsk/Tsentralny	UNOO	OMS	Y	Y	Y	Y	N
Orenburg	UWOO	REN	Y	Y	Y	Y	N
Orsk	UWOR		Y	Y	Y	Y	N
Pechora	UUYP		N	Y	Y	N	Y
Perm/Bolshoe Savino	USPP	PEE	Y	Y	Y	Y	N
Petropavlovsk-Kamchatsky/Yelizovo	UHPP	PKC	Y	Y	Y	N	Y
Petrozavodsk/Besovets	ULPB		Y	Y	Y	Y	N
Pevek	UHMP		N	Y	Y	N	Y
Poliarny	UERP		N	Y	Y	N	Y
Provideniya Bay	UHMD		Y	Y	Y	N	Y
Pskov	ULOO		Y	Y	Y	N	Y
Raduzhny	USNR		Y	Y	Y	Y	N
Rostov-Na-Donu	URRR		Y	Y	Y	Y	N
Salekhard	USDD		N	Y	Y	N	Y
Samara/Kurumoch	UWWW	KUF	Y	Y	Y	Y	N
Sankt-Peterburg/Pulkovo	ULLI	LED	Y	Y	Y	Y	N
Saratov/Tsentralny	UWSS	RTW	Y	Y	Y	Y	N
Sochi	URSS	AER	Y	Y	Y	Y	N
Stavropol/Shpakovskoye	URMT	STW	Y	Y	Y	Y	N
Surgut	USRR	SGC	Y	Y	Y	Y	N
Syktyvkar	UUYY	SCW	Y	Y	Y	Y	N
Tiksi	UEST		N	Y	Y	N	N
Tura	UNIT		N	Y	Y	N	Y
Tver/Migalovo	UUEM		Y	Y	Y Y	Y	N
Tyumen/Roschino	USTR	TIEA					N
Ufa Ulan-Ude/Mukhino	UWUU	UFA	Y	Y	Y	Y	N Y
	UIUU	UUD	Y	Y		N	
Ulyanovsk/Vostochny Vlodikovkog/Rodon	UWLW		Y	Y	Y	N N	Y
Vladiyastak/Krayishi	URMO	VVO	Y		Y		Y
Valacional (Cumark	UHWW	VVO		Y		N	
Volgograd/Gumrak Vorkuta	URWW UUYW	VOG VKT	Y N	Y	Y	N N	Y
		VIL		Y	Y		Y
Voronezh/Chertovitskoye Yakutsk	UUOO UEEE	YKS	Y Y	Y	Y	N N	Y
Yaroslavl/Tunoshna		1 1/2	Y	Y	Y	N	Y
Yekaterinburg/Koltsovo	UUDL USSS	SVX	Y	Y	Y	N	Y
Yuzhno-Sakhalinsk/Khomutovo		SVA	Y	Y	Y		Y
i uznno-Saknannsk/Knomutovo	UHSS	1	Y	Y	Y	N	Y

	EUR - SERB	[A					
Name of Aerodrome	CCCC	IATA	AOP	SA	SP	FC	FT
Beograd/Nikola Tesla	LYBE		Y	Y	Y	N	Y
Nis	LYNI		N	Y	Y	N	Y
Pristina	LYPR		N	Y	Y	Y	N
]	EUR - SLOVA	KIA	•				
Bratislava/M.R.Stefanik	LZIB	BTS	Y	Y	Y	N	Y
Kosice	LZKZ	KSC	Y	Y	Y	Y	N
Nitra	LZNI		N	Y	Y	N	N
Piestany	LZPP	PZY	Y	Y	Y	Y	N
Poprad-Tatry	LZTT	TAT	Y	Y	Y	Y	N
Prievidza	LZPE		N	Y	Y	Y	N
Sliac	LZSL	SLD	Y	Y	Y	Y	N
Zilina	LZZI	ILZ	Y	Y	Y	Y	N
	EUR - SPAI	N					
A Coruna	LECO	LCG	Y	Y	Y	Y	N
Alicante	LEAL	ALC	Y	Y	Y	N	Y
Almeria	LEAM	LEI	Y	Y	Y	Y	N
Asturias	LEAS	OVD	Y	Y	Y	Y	N
Badajoz	LEBZ		N	Y	Y	Y	N
Barcelona	LEBL	BCN	Y	Y	Y	N	Y
Bilbao	LEBB	BIO	Y	Y	Y	Y	N
Cordoba	LEBA		N	Y	Y	Y	N
Girona	LEGE	GRO	Y	Y	Y	N	Y
Granada/Federico Lorca Granada-Jaen	LEGR	GRX	Y	Y	Y	Y	N
Ibiza	LEIB	IBZ	Y	Y	Y	N	Y
Jerez	LEJR	XRY	Y	Y	Y	Y	N
Leon	LELN		Y	Y	Y	N	N
Madrid/Barajas	LEMD	MAD	Y	Y	Y	N	Y
Madrid/Cuatro Vientos (Civ)	LECU		Y	Y	Y	Y	N
Madrid/Cuatro Vientos (Mil)	LEVS		N	Y	Y	Y	N
Madrid/Torrejon	LETO		N	Y	Y	Y	N
Malaga	LEMG	AGP	Y	Y	Y	N	Y
Menorca	LEMH	MAH	Y	Y	Y	Y	N
Murcia/San Javier	LELC	MJV	Y	Y	Y	Y	N
Palma De Mallorca	LEPA	PMI	Y	Y	Y	N	Y
Pamplona	LEPP		N	Y	Y	Y	N
Reus	LERS	REU	Y	Y	Y	Y	N
Sabadell	LELL	QSA	Y	Y	Y	N	Y
Salamanca	LESA		Y	Y	Y	Y	N
San Sebastian	LESO	EAS	Y	Y	Y	Y	N
Santander	LEXJ	SDR	Y	Y	Y	Y	N
Santiago	LEST	SCQ	Y	Y	Y	N	Y
Sevilla	LEZL	SVQ	Y	Y	Y	N	Y
Valencia	LEVC	VLC	Y	Y	Y	N	Y
Valladolid	LEVD	VLL	Y	Y	Y	Y	N
Vigo	LEVX	VGO	Y	Y	Y	Y	N
Vitoria	LEVT	VIT	Y	Y	Y	N	Y
Zaragoza	LEZG	ZAZ	Y	Y	Y	N	Y

	EUR - SWED	EN					
Name of Aerodrome	CCCC	IATA	AOP	SA	SP	FC	FT
Angelholm	ESTA		Y	Y	Y	Y	N
Are Ostersund	ESNZ		Y	N	N	N	N
Arvidsjaur	ESNX		Y	N	N	N	N
Borlange	ESSD	BLE	Y	Y	Y	Y	N
Gallivare	ESNG		N	Y	Y	Y	N
Goteborg/Landvetter	ESGG	GOT	Y	Y	Y	N	Y
Goteborg/Save	ESGP	GSE	Y	Y	Y	Y	N
Halmstad	ESMT	HAD	N	Y	Y	Y	N
Jonkoping	ESGJ	JKG	Y	Y	Y	Y	N
Kalmar	ESMQ	KLR	Y	Y	Y	Y	N
Karlstad	ESOK		Y	Y	Y	Y	N
Kiruna	ESNQ	KRN	Y	Y	Y	Y	N
Kramfors-Solleftea	ESNK	KRF	N	Y	Y	Y	N
Kristianstad	ESMK	KID	Y	Y	Y	Y	N
Linkoping/Saab	ESSL	LPI	Y	Y	Y	Y	N
Ljungbyhed	ESTL		N	Y	Y	Y	N
Lulea/Kallax	ESPA	LLA	Y	Y	Y	Y	N
Lycksele	ESNL	LYL	N	Y	Y	N	N
Malmo/Sturup	ESMS	MMX	Y	Y	Y	N	Y
Norrkoping/KungsangenP	ESSP	NRK	Y	Y	Y	Y	N
Orebro	ESOE	ORB	Y	Y	Y	Y	N
Ornskoldsvik Y C P	ESNO	OER	N	Y	Y	Y	N
Ronneby	ESDF	RNB	Y	Y	Y	Y	N
Skelleftea	ESNS	SFT	Y	Y	Y	Y	N
Stockholm/Arlanda	ESSA	ARN	Y	Y	Y	N	Y
Stockholm/Bromma	ESSB	BMA	Y	Y	Y	Y	N
Stockholm/Skavsta	ESKN	NYO	Y	Y	Y	N	Y
Stockholm/Vasteras	ESOW	VST	Y	Y	Y	Y	N
Storumam	ESUD		N	Y	Y	N	N
Sundsvall-Harnosand	ESNN	SDL	Y	Y	Y	Y	N
Trollhattan-Vanersborg	ESGT	THN	Y	Y	Y	Y	N
Umea	ESNU	UME	Y	Y	Y	Y	N
Vaxjo/Kronoberg	ESMX	VXO	Y	Y	Y	Y	N
Visby	ESSV	VBY	Y	Y	Y	Y	N
E	UR - SWITZER	LAND					
Bern-Belp	LSZB	BRN	Y	Y	Y	Y	N
Buochs	LSZC		Y	Y	Y	Y	N
Geneve	LSGG	GVA	Y	Y	Y	N	Y
Grenchen	LSZG	ZHI	Y	Y	Y	N	Y
Lausanne-La Blecherette	LSGL		N	Y	Y	N	N
Les Eplatures	LSGC		Y	Y	Y	N	N
Locarno	LSZL	ZJI	Y	Y	Y	N	N
Lugano	LSZA	LUG	Y	Y	Y	Y	N
Samedan	LSZS	SMV	Y	Y	Y	Y	N
Sion	LSGS	SIR	Y	Y	Y	N	Y
St. Gallen-Altenrhein	LSZR	QGL	Y	Y	Y	N	Y
Zurich Flughafen	LSZH	ZRH	Y	Y	Y	N	Y

EUR	- TAJIKIS	TAN					
Name of Aerodrome	CCCC	IATA	AOP	SA	SP	FC	FT
Dushanbe	UTDD	DYU	Y	Y	Y	N	Y
Khudzhand	UTDL		N	Y	Y	Y	N
EUR - THE FORMER YUG	OSLAV RI	EPUBLIC	OF MA	CED	ONIA		
Ohrid	LWOH		Y	Y	Y	Y	N
Skopje	LWSK		Y	Y	Y	Y	N
	R - TURK	EY	l .			•	
Adana	LTAF	ADA	Y	Y	Y	N	Y
Ankara/Esenboga	LTAC	ESB	Y	Y	Y	N	Y
Antalya (Civ/Mil)	LTAI	AYT	Y	Y	Y	N	Y
Batman (Mil-Civ)	LTCJ		N	Y	Y	N	Y
Bursa/Yenisehir (Mil-Civ)	LTBR		Y	Y	Y	N	Y
Elazig (Mil-Civ)	LTCA		N	Y	Y	N	Y
Erzurum (Civ/Mil)	LTCE	ERZ	Y	Y	Y	N	Y
Gaziantep	LTAJ	GZT	Y	Y	Y	N	Y
Isparta/S.Demirel	LTFC		Y	Y	Y	N	Y
Istanbul/Ataturk	LTBA	IST	Y	Y	Y	N	Y
Istanbul/Sabiha Gokcen	LTFJ		Y	Y	Y	N	Y
Izmir/Adnan Menderes	LTBJ	ADB	Y	Y	Y	N	Y
EU	R - TURK	EY	I.			1	
Kars	LTCF		Y	Y	Y	N	N
Kayseri/Erkilet (Mil-Civ)	LTAU		Y	Y	Y	N	Y
Konya (Mil-Civ)	LTAN	KYA	Y	Y	Y	N	Y
Mugla/Dalaman (Mil.Civ.)	LTBS	DLM	Y	Y	Y	N	Y
Mugla/Milas-Bodrum	LTFE		Y	Y	Y	N	Y
Nevsehir/Kapadokya	LTAZ		Y	Y	Y	N	Y
Samsun/Carsamba	LTFH		Y	Y	Y	N	Y
Tekirdag/Corlu (Mil)	LTBU		Y	Y	Y	N	Y
Trabzon	LTCG	TZX	Y	Y	Y	N	Y
Van/ Ferit Melen	LTCI	VAN	Y	Y	Y	N	Y
EUR -	TURKMEN	ISTAN				•	
Ashgabat	UTAA	ASB	Y	Y	Y	N	Y
Dashoguz	UTAT		Y	Y	Y	Y	N
Turkmenabat	UTAV	CRZ	N	Y	Y	Y	N
Turkmenbashi	UTAK		Y	Y	Y	Y	N
EUI	R - UKRAI	NE					
Cherkasy	UKKE		Y	Y	Y	Y	N
Chernivtsi	UKLN		Y	Y	Y	N	Y
Dnipropetrovs'k	UKDD	DNK	Y	Y	Y	N	Y
Donets'k	UKCC		Y	Y	Y	N	Y
Hostomel	UKKM		Y	Y	Y	N	Y
Ivano-Frankivs'k	UKLI	IFO	Y	Y	Y	N	Y
Kharkiv	UKHH		Y	Y	Y	N	Y
Kryvyi Rih	UKDR	KWG	Y	Y	Y	N	Y
Kyiv/Boryspil	UKBB	KBP	Y	Y	Y	N	Y
Kyiv/Zhulyany	UKKK	IEV	Y	Y	Y	N	Y

EU	JR - UKRAI	NE					
Name of Aerodrome	CCCC	IATA	AOP	SA	SP	FC	FT
Luhans'k	UKCW		Y	Y	Y	N	Y
L'viv	UKLL	LWO	Y	Y	Y	N	Y
Mykolaiv	UKON		Y	Y	Y	N	Y
Odesa	UKOO	ODS	Y	Y	Y	N	Y
Rivne	UKLR	RWN	Y	Y	Y	N	Y
Simferopol	UKFF	SIP	Y	Y	Y	N	Y
Uzhhorod	UKLU	UDL	Y	Y	Y	Y	N
Zaporizhzhia	UKDE		Y	Y	Y	Y	N
	UNITED KI	NGDOM		·		1	
Aberdeen	EGPD	ABZ	Y	Y	Y	N	Y
Alderney	EGJA	ACI	N	Y	Y	Y	N
Belfast/Aldergrove	EGAA	BFS	Y	Y	Y	N	Y
Belfast/City	EGAC	BHD	Y	Y	Y	N	Y
Benbecula	EGPL	BEB	N	Y	Y	Y	N
Biggin Hill	EGKB	BHQ	Y	Y	Y	Y	N
Birmingham	EGBB	BHX	Y	Y	Y	Y	N
Blackpool	EGNH	BLK	Y	Y	Y	Y	N
Bournemouth	EGHH	ВОН	Y	Y	Y	Y	N
Bristol	EGGD	BRS	Y	Y	Y	Y	N
Bristol Filton	EGTG	FZO	N	Y	Y	Y	N
Brize Norton	EGVN	BZZ	Y	Y	Y	N	Y
Cambridge	EGSC	CBG	N	Y	Y	Y	N
Campbeltown	EGEC		N	Y	Y	Y	N
Cardiff	EGFF	CWL	Y	Y	Y	N	Y
Carlisle	EGNC	CAX	Y	Y	Y	Y	N
Coventry	EGBE	CVT	N	Y	Y	N	Y
Cranfield	EGTC		Y	Y	Y	Y	N
Doncaster Sheffield	EGCN		N	Y	Y	Y	N
Dundee	EGPN	PND	N	Y	Y	Y	N
Durham Tees Valley	EGNV		Y	Y	Y	Y	N
Edinburgh	EGPH	EDI	Y	Y	Y	N	Y
Exeter	EGTE	EXT	Y	N	N	N	N
Farnborough	EGLF	FAB	N	Y	Y	Y	N
Glasgow	EGPF	GLA	Y	Y	Y	N	Y
Glasgow Prestwick	EGPK	PIK	Y	Y	Y	N	Y
Gloucestershire	EGBJ	GLO	Y	Y	Y	Y	N
Guernsey	EGJB	GCI	Y	Y	Y	Y	N
Hawarden	EGNR		Y	Y	Y	Y	N
Humberside	EGNJ	HUY	Y	Y	Y	Y	N
Inverness	EGPE	ZIV	N	Y	Y	Y	N
Islay	EGPI		N	Y	Y	Y	N
Isle Of Man	EGNS	IOM	Y	Y	Y	N	N
Jersey	EGJJ	JER	Y	Y	Y	Y	N
Kirkwall	EGPA	KOI	Y	Y	Y	Y	N
Leeds Bradford	EGNM	LBA	Y	Y	Y	N	Y
Liverpool	EGGP	LPL	Y	Y	Y	N	Y
London Gatwick	EGKK	LGW	Y	Y	Y	N	Y

EUR - U	NITED KI	NGDOM					
Name of Aerodrome	CCCC	IATA	AOP	SA	SP	FC	FT
London Heathrow	EGLL	LHR	Y	Y	Y	N	Y
London Luton	EGGW	LTN	Y	Y	Y	N	Y
London Stansted	EGSS	STN	Y	Y	Y	N	Y
London/City	EGLC	LCY	Y	Y	Y	Y	N
Londonderry/Eglinton	EGAE	LDY	N	Y	Y	N	N
Lydd	EGMD	LYX	Y	Y	Y	Y	N
Lyneham	EGDL	LYE	N	Y	Y	N	Y
Manchester	EGCC	MAN	Y	Y	Y	Y	N
Manston	EGMH	MSE	N	Y	Y	Y	N
Mildenhall	EGUN		N	Y	Y	N	N
Newcastle	EGNT	NCL	Y	Y	Y	N	Y
Northolt	EGWU	NHT	N	Y	Y	N	Y
Norwich	EGSH	NWI	Y	Y	Y	Y	N
Nottingham East Midlands	EGNX	EMA	Y	Y	Y	N	Y
Penzance Heliport	EGHK		Y	Y	Y	N	N
Plymouth	EGHD	PLH	Y	Y	Y	Y	N
Scatsta	EGPM	SCS	N	Y	Y	Y	N
Scilly Isles/St Mary's	EGHE	ISC	Y	Y	Y	Y	N
Shoreham	EGKA	ESH	Y	Y	Y	Y	N
Southampton	EGHI	SOU	Y	Y	Y	Y	N
Southend	EGMC	SEN	Y	Y	Y	Y	N
St. Mawgan	EGDG		N	Y	Y	N	Y
Stornoway	EGPO	SYY	N	Y	Y	N	Y
Sumburgh	EGPB	LSI	Y	Y	Y	Y	N
Tiree	EGPU	TRE	N	Y	Y	Y	N
Wick	EGPC	WIC	N	Y	Y	Y	N
Wickenby	EGNW		N	Y	Y	N	Y
EUR -	UZBEKIS	STAN					
Bukhara	UTSB		Y	Y	Y	N	Y
Fergana	UTFF		N	Y	Y	N	Y
Karshi	UTSK		N	Y	Y	N	Y
Nukus	UTNN	NCU	N	Y	Y	N	Y
Samarkand	UTSS	SKD	Y	Y	Y	N	Y
Tashkent/Yuzhny	UTTT	TAS	Y	Y	Y	N	Y
Termez	UTST		Y	Y	Y	N	Y
Urgench	UTNU	UGC	Y	Y	Y	N	Y

ANNEX 1 – MID

NT 64 3	MID - AFGHANISTAN											
Name of Aerodrome	CCCC	IATA	AOP	SA	SP	FC	FT					
Kabul International Airport	OAKB	KBL	Y	Y	Y	N	Y					
Kandahar	OAKN	KDH	Y	Y	Y	N	Y					
MID	- BAHRA	IN										
Bahrain International	OBBI	BAH	Y	Y	Y	N	Y					
MID - IRAN (IS	LAMIC R	EPUBLI	C OF)									
Abadan	OIAA	ABD	N	Y	Y	N	Y					
Bandar Abbass/Intl	OIKB	BND	Y	Y	Y	N	Y					
Esfahan / Shahid Beheshti Intl	OIFM	EFN	Y	Y	Y	N	Y					
Mashhad/Shahid Hashemi Nejad Intl	OIMM	MHD	Y	Y	Y	N	Y					
Shiraz/Shahid Dastghaib Intl	OISS	SYZ	Y	Y	Y	N	Y					
Tabriz/Intl	OITT	TBZ	Y	Y	Y	N	Y					
Tehran/Imam Khomaini Intl	OIIE		Y	Y	Y	N	Y					
Tehran/Mehrabad Intl	OIII	THR	Y	Y	Y	N	Y					
Uromiyeh	OITR		N	Y	Y	N	Y					
Zahedan/Intl	OIZH	ZAH	Y	Y	Y	N	Y					
MI	D - IRAQ											
Baghdad International Airport	ORBI	SDA	Y	Y	Y	N	Y					
Basrah Intl Airport	ORMM	BSR	Y	Y	Y	N	Y					
Erbil Intl Airport	ORER		Y	Y	Y	N	Y					
Sulaymaniyah International Airport	ORSU		Y	Y	Y	N	Y					
MID	- ISRAE	L										
Beer-Sheba/Teyman Airstrip	LLBS	BEV	N	Y	Y	Y	N					
Eilat/J. Hozman Airport	LLET	ETH	Y	Y	Y	Y	N					
Haifa/U. Michaeli Airport	LLHA		Y	Y	Y	N	Y					
Ovda Airport	LLOV	VDA	Y	Y	Y	Y	N					
Tel-Aviv/Ben Gurion Airport	LLBG	TLV	Y	Y	Y	N	Y					
Tel-Aviv/Sde-Dov Airport	LLSD											
MID	- JORDA	N										
Amman/Marka	OJAM	ADJ	Y	Y	Y	N	Y					
Amman/Queen Alia	OJAI	AMM	Y	Y	Y	N	Y					
Aqaba/King Hussein International Airport	OJAQ	AQJ	Y	Y	Y	N	N					
Jerusalem/Jerusalem	OJJR		Y	N	N	N	N					
MID	- KUWA	IT										
Kuwait/Intl Airport	OKBK	KWI	Y	Y	Y	N	Y					
MID	- LEBAN	ON										
Beirut/Beirut Intl	OLBA	BEY	Y	Y	Y	N	Y					
MII	D - OMA	V				•						
Masirah Y	OOMA	MSH	N	Y	Y	N	Y					
Muscat/Seeb Intl	OOMS	MCT	Y	Y	Y	N	Y					
Salalah	OOSA	SLL										
	O - QATA				<u> </u>							
Doha Internationa	OTBD	DOH	Y	Y	Y	N	Y					
	SAUDI AR			1		<u> </u>						
Abha	OEAB	AHB	N	Y	Y	N	Y					
Al-Baha	OEBA	ABT	N	Y	Y	N	Y					
Al-Jouf	OESK	AJF	N	Y	Y	N	Y					
Arar	OERR	RAE	N	Y	Y	N	Y					

MID -	SAUDI AF	RABIA					
Name of Aerodrome	CCCC	IATA	AOP	SA	SP	FC	FT
Bisha	OEBH	BHH	N	Y	Y	N	Y
Dammam/King Fahd International	OEDF		Y	Y	Y	N	Y
Gassim	OEGS	ELQ	N	Y	Y	N	Y
Guriat	OEGT		N	Y	Y	N	Y
Hail	OEHL	HAS	N	Y	Y	N	Y
Jazan/King Abdullah Bin Abdulaziz	OEGN		N	Y	Y	N	Y
Jeddah/King Abdulaziz Intl	OEJN	JED	Y	Y	Y	N	Y
Jubail	OEJB	QJB	N	Y	Y	N	Y
Madinah/Prince Mohammad Bin Abdulaziz Intl	OEMA	MED	Y	Y	Y	N	Y
Nejran	OENG		N	Y	Y	N	Y
Qaisumah/Hafr Al-Batin	OEPA		N	Y	Y	N	Y
Rafha	OERF		N	Y	Y	N	Y
Riyadh/King Khaled Intl	OERK	RUH	Y	Y	Y	N	Y
Sharurah	OESH	SHW	N	Y	Y	N	Y
Tabuk	OETB		N	Y	Y	N	Y
Taif	OETF	TIF	N	Y	Y	N	Y
Turaif	OETR		N	Y	Y	N	Y
Wadi Al-Dawasir	OEWD		N	Y	Y	N	Y
Wejh	OEWJ		N	Y	Y	N	Y
Yenbo	OEYN		N	Y	Y	N	Y
MID - SYR	IAN ARAB	REPUBI	LIC				
Aleppo/Intl	OSAP	ALP	Y	Y	Y	N	Y
Bassel Al-Assad/Intl. Lattakia	OSLK	LTK	Y	Y	Y	N	Y
Damascus/Intl	OSDI	DAM	Y	Y	Y	N	Y
MID - UNIT	TED ARAB	EMIRA	ΓES				
Abu Dhabi International	OMAA	AUH	Y	Y	Y	N	Y
Al Ain	OMAL	AAN	Y	Y	Y	N	Y
Dubai International	OMDB	DXB	Y	Y	Y	N	Y
Fujairah International	OMFJ		Y	Y	Y	N	Y
Jebel Ali International	OMJA		Y	N	N	N	N
Ras Al Khaimah International	OMRK	RKT	Y	Y	Y	N	Y
Sharjah International	OMSJ	SHJ	Y	Y	Y	N	Y
M	ID - YEME	EN					
Aden/Intl	OYAA	ADE	Y	Y	Y	N	Y
Hodeidah	OYHD	HOD	Y	Y	Y	N	Y
Mukalla/Intl	OYRN		Y	Y	Y	N	Y
Sanaa/Intl	OYSN	SAH	N	Y	Y	N	Y
Sayun/Intl	OYSY		N	Y	Y	N	Y
Taiz/Intl	OYTZ	TAI	Y	Y	Y	N	Y

ANNEX 1 – NAM

	NAM - CANA	DA					
Name of Aerodrome	CCCC	IATA	AOP	SA	SP	FC	FT
Abbotsford, B.C.	CYXX	YXX	Y	Y	Y	N	Y
Alert, N.W.T.	CYLT	YLT	N	Y	Y	N	Y
Arviat, N.W.T.	CYEK	YEK	N	Y	Y	N	Y
Aupaluk, Que.	CYLA	YLA	N	Y	Y	N	Y
Bagotville, Que.	CYBG	YBG	N	Y	Y	N	Y
Baie Comeau, Que.	CYBC	YBC	N	Y	Y	N	Y
Baker Lake, N.W.T.	CYBK	YBK	N	Y	Y	N	Y
Bella Coola, B.C.	CYBD	YBD	N	Y	Y	N	Y
Berens River, Man.	CYBV	YBV	N	Y	Y	N	Y
Big Trout Lake, Ont.	CYTL	YTL	N	Y	Y	N	Y
Brandon, Man.	CYBR	YBR	N	Y	Y	N	Y
Broughton Island, N.W.T.	CYVM	YVM	N	Y	Y	N	Y
Buffalo Narrows, Sask.	CYVT	YVT	N	Y	Y	N	Y
Burwash, Y.T.	CYDB	YDB	N	Y	Y	N	Y
Calgary Intl, Alta.	CYYC	YYC	Y	Y	Y	N	Y
Calgary/Springbank, Alta.	CYBW	YBW	N	Y	Y	N	Y
Cambridge Bay, N.W.T	CYCB	YCB	N	Y	Y	N	Y
Campbell River, B.C.	CYBL	YBL	N	Y	Y	N	Y
Cape Dorset, N.W.T.	CYTE	YTE	N	Y	Y	N	Y
Castlegar, B.C.	CYCG	YCG	N	Y	Y	N	Y
Charlo, N.B.	CYCL	YCL	N	Y	Y	N	Y
Charlottetown, P.E.I.	CYYG	YYG	N	Y	Y	N	Y
Chibougamou/Chapais, Que.	CYMT	YMT	N	Y	Y	N	Y
Churchill, Man.	CYYQ	YYQ	N	Y	Y	N	Y
Clyde River, N.W.T.	CYCY	YCY	N	Y	Y	N	Y
Cold Lake, Alta	CYOD	YOD	N	Y	Y	N	Y
Comox, B.C.	CYQQ	YQQ	Y	Y	Y	N	Y
Coral Harbour, N.W.T.	CYZS	YZS	N	Y	Y	N	Y
Cranbrook, B.C.	CYXC	YXC	N	Y	Y	N	Y
Dauphin, Man.	CYDN	YDN	N	Y	Y	N	Y
Dawson Creek, B.C.	CYDQ	YDQ	N	Y	Y	N	Y
Dawson, Y.T.	CYDA	YDA	N	Y	Y	N	Y
Deer Lake, Nfld.	CYDF	YDF	N	Y	Y	N	Y
Dryden Regional, Ont.	CYHD	YHD	N	Y	Y	N	Y
Edmonton Intl, Alta.	CYEG	YEG	Y	Y	Y	N	Y
Edmonton Muni, Alta.	CYXD	YXD	N	Y	Y	N	Y
Elliot Lake Muni, Ont.	CYEL	YEL	N	Y	Y	N	Y
Eureka, N.W.T.	CYEU	YEU	N	Y	Y	N	Y
Flin Flon, Man.	CYFO	YFO	N	Y	Y	N	Y
Fort Chipewyan, Alta.	CYPY	YPY	N	Y	Y	N	Y
Fort Mcmurray, Alta.	CYMM	YMM	N	Y	Y	N	Y
Fort Nelson, B.C.	CYYE	YYE	N	Y	Y	N	Y

	NAM - CANA	DA					
Name of Aerodrome	CCCC	IATA	AOP	SA	SP	FC	FT
Fort Simpsion, N.W.T.	CYFS	YFS	N	Y	Y	N	Y
Fort Smith, N.W.T.	CYSM	YSM	N	Y	Y	N	Y
Fort St John, B.C.	CYXJ	YXJ	N	Y	Y	N	Y
Fredericton, N.B.	CYFC	YFC	N	Y	Y	N	Y
Gander Intl, Nfld.	CYQX	YQX	Y	Y	Y	N	Y
Gaspe, Que.	CYGP	YGP	N	Y	Y	N	Y
Geraldton, Ont.	CYGQ	YGQ	N	Y	Y	N	Y
Gillam, Man.	CYGX	YGX	N	Y	Y	N	Y
Gjoa Haven, N.W.T.	CYHK	YHK	N	Y	Y	N	Y
Goose Bay/Goose, Nfld.	CYYR	YYR	Y	Y	Y	N	Y
Gore Bay-Manitoulin, Ont.	CYZE	YZE	N	Y	Y	N	Y
Grande Prairie, Alta.	CYQU	YQU	N	Y	Y	N	Y
Greenwood, N.S.	CYZX	YZX	N	Y	Y	N	Y
Halifax Intl, N.S.	CYHZ	YHZ	Y	Y	Y	N	Y
Halifax/Shearwater, N.S.	CYAW	YAW	N	Y	Y	N	Y
Hall Beach, N.W.T.	CYUX	YUX	N	Y	Y	N	Y
Hamilton, Ont.	CYHM	YHM	N	Y	Y	N	Y
Havre St-Pierre, Que.	CYGV	YGV	N	Y	Y	N	Y
Hay River, Y.T.	CYHY	YHY	N	Y	Y	N	Y
High Level, Alta.	CYOJ	YOJ	N	Y	Y	N	Y
Holman, N.W.T.	CYHI	YHI	N	Y	Y	N	Y
Hope, B.C.	CYHE	YHE	N	Y	Y	N	Y
Igloolik, N.W.T.	CYGT	YGT	N	Y	Y	N	Y
Iles-De-La-Madeleine, Que.	CYGR	YGR	N	Y	Y	N	Y
Inuvik (Mike Zubko) N.W.T.	CYEV	YEV	N	Y	Y	N	Y
Iqaluit, N.W.T.	CYFB	YFB	Y	Y	Y	N	Y
Island Lake, Man.	CYIV	YIV	N	Y	Y	N	Y
Kamloops, B.C.	CYKA	YKA	N	Y	Y	N	Y
Kangirsuk, Que.	CYAS	YAS	N	Y	Y	N	Y
Kapuskasing, Ont.	CYYU	YYU	N	Y	Y	N	Y
Kelowna, B.C.	CYLW	YLW	N	Y	Y	N	Y
Kenora, Ont.	CYQK	YQK	N	Y	Y	N	Y
Kitchener/Waterloo Regional, Ont.	CYKF	YKF	N	Y	Y	N	Y
Koala Nwt	CYOA	YOA	N	Y	Y	N	Y
Kugluktuk, N.W.T.	CYCO	YCO	N	Y	Y	N	Y
Kuujjuaq, Que.	CYVP	YVP	N	Y	Y	N	Y
Kuujjuarapik, Que.	CYGW	YGW	N	Y	Y	N	Y
La Grande Riviere, Que.	CYGL	YGL	N	Y	Y	N	Y
La Grande-3, Que.	CYAD	YAD	N	Y	Y	N	Y
La Grande-4, Que.	CYAH	YAH	N	Y	Y	N	Y
La Ronge, Sask.	CYVC	YVC	N	Y	Y	N	Y
Lethbridge, Alta.	CYQL	YQL	N	Y	Y	N	Y
Lloydminster, Alta.	CYLL	YLL	N	Y	Y	N	Y
London, Ont.	CYXU	YXU	N	Y	Y	N	Y

NAM	I - CANA	DA					
Name of Aerodrome	CCCC	IATA	AOP	SA	SP	FC	FT
Lourdes-De-Blanc-Sablon, Que	CYBX	YBX	N	Y	Y	N	Y
Lupin, N.W.T.	CYWO	YWO	N	Y	Y	N	Y
Lynn Lake, Man.	CYYL	YYL	N	Y	Y	N	Y
Mackenzie, B.C.	CYZY	YZY	N	Y	Y	N	Y
Matagami, Que.	CYNM	YNM	N	Y	Y	N	Y
Meadow Lake, Sask.	CYLJ	YLJ	N	Y	Y	N	Y
Medicine Hat, Alta.	CYXH	YXH	N	Y	Y	N	Y
Miramichi Airport	CYCH	YCH	N	Y	Y	N	Y
Moncton, N.B.	CYQM	YQM	N	Y	Y	N	Y
Mont-Joli, Que.	CYYY	YYY	N	Y	Y	N	Y
Montreal Intl (Mirabel), Que.	CYMX	YMX	Y	Y	Y	N	Y
Montreal/Pierre Elliot Trudeau International Airport	CYUL	YUL	Y	Y	Y	N	Y
Montreal/St-Hubert, Que	CYHU	YHU	N	Y	Y	N	Y
Moose Jaw, Sask.	CYMJ	YMJ	N	Y	Y	N	Y
Moosonee, Ont.	CYMO	YMO	N	Y	Y	N	Y
Muskoka, Ont.	CYQA	YQA	N	Y	Y	N	Y
Nanaimo, B.C.	CYCD	YCD	N	Y	Y	N	Y
Nanisivik, N.W.T.	CYSR	YSR	N	Y	Y	N	Y
Natashquan, Que.	CYNA	YNA	N	Y	Y	N	Y
Norman Wells, N.W.T.	CYVQ	YVQ	N	Y	Y	N	Y
North Battleford(Cameron Mcintosh),Sask.	CYQW	YQW	N	Y	Y	N	Y
North Bay, Ont.	CYYB	YYB	N	Y	Y	N	Y
Norway House, Man.	CYNE	YNE	N	Y	Y	N	Y
Ottawa/Gatineau, Que.	CYND	YND	N	Y	Y	N	Y
Ottawa/Macdonald-Cartier Intl, Ont.	CYOW	YOW	Y	Y	Y	N	Y
Paulatuk, N.W.T.	CYPC	YPC	N	Y	Y	N	Y
Peace River, Alta.	CYPE	YPE	N	Y	Y	N	Y
Pelly Bay (Town Site), N.W.T.	CYBB	YBB	N	Y	Y	N	Y
Penticton, B.C.	CYYF	YYF	N	Y	Y	N	Y
Peterborough, Ont.	CYPQ	YPQ	N	Y	Y	N	Y
Pickle Lake, Ont.	CYPL	YPL	N	Y	Y	N	Y
Pond Inlet, N.W.T.	CYIO	YIO	N	Y	Y	N	Y
Port Hardy, B.C.	CYZT	YZT	N	Y	Y	N	Y
Portage La Prairie/Southport, Man.	CYPG	YPG	N	Y	Y	N	Y
Powell River, B.C.	CYPW	YPW	N	Y	Y	N	Y
Prince Albert, Sask.	CYPA	YPA	N	Y	Y	N	Y
Prince George, B.C.	CYXS	YXS	N	Y	Y	N	Y
Prince Rupert, B.C.	CYPR	YPR	N	Y	Y	N	Y
Puvirnituq, Que.	CYPX	YPX	N	Y	Y	N	Y
Quebec/Jean Lesage Intl, Que.	CYQB	YQB	N	Y	Y	N	Y
Riviere-Du-Loup, Que.	CYRI	YRI	N	Y	Y	N	Y
Saint John, N.B.	CYSJ	YSJ	N	Y	Y	N	Y
Saskatoon/John G. Diefenbaker, Sask.	CYXE	YXE	N	Y	Y	N	Y

NAM	M - CANA	DA					
Name of Aerodrome	CCCC	IATA	AOP	SA	SP	FC	FT
Schefferville, Que.	CYKL	YKL	N	Y	Y	N	Y
Sept-Iles, Que.	CYZV	YZV	N	Y	Y	N	Y
St. John's Intl, Nfld.	CYYT	YYT	Y	Y	Y	N	Y
Stephenville, Nfld.	CYJT	YJT	N	Y	Y	N	Y
Sydney, N.S.	CYQY	YQY	N	Y	Y	N	Y
Thunder Bay, Ont.	CYQT	YQT	N	Y	Y	N	Y
Toronto/Lester B. Pearson Intl, Ont.	CYYZ	YYZ	Y	Y	Y	N	Y
Trenton, Ns	CYTN	YTN	N	Y	Y	N	Y
Val-D'or, Que.	CYVO	YVO	N	Y	Y	N	Y
Vancouver Intl, B.C.	CYVR	YVR	Y	Y	Y	N	Y
Victoria Intl, B.C.	CYYJ	YYJ	Y	Y	Y	N	Y
Wabush, Nfld.	CYWK	YWK	N	Y	Y	N	Y
Whitehorse,	CYXY	YXY	N	Y	Y	N	Y
Windsor, Ont.	CYQG	YQG	Y	Y	Y	N	Y
Winnipeg Intl, Man.	CYWG	YWG	Y	Y	Y	N	Y
Yellowknife, N.W.T.	CYZF	YZF	N	Y	Y	N	Y
	M - FRAN	CE	I	1		I I	
Saint Pierre	LFVP		N	Y	Y	Y	N
NAM - NORTHERN MAR		ANDS (I				-	
West Tinian, Tinian Island	PGWT		N	Y	Y	N	Y
	UNITED S	TATES	11		1	11	
Aberdeen Regional,Sd.	KABR	ABR	N	Y	Y	N	Y
Aberdeen/Phillips Aaf Proving Ground,Md.	KAPG	APG	N	Y	Y	N	Y
Abilene/Regional, Tx.	KABI	ABI	N	Y	Y	N	Y
Akron, Oh.	KAKR	AKR	N	Y	Y	N	Y
Akron-Canton Regional,Oh.	KCAK	CAK	N	Y	Y	N	Y
Albany Country, Ny.	KALB	ALB	N	Y	Y	N	Y
Albuquerque/Intl, Nm.	KABQ	ABQ	N	Y	Y	N	Y
Alexandria/Chandler Field, Mn.	KAXN	AXN	N	Y	Y	N	Y
Alexandria/England Afb, La	KAEX	AEX	N	Y	Y	N	Y
Alexandria/Esler Regional La	KESF	ESF	N	Y	Y	N	Y
Alice/Intl, Tx.	KALI	ALI	N	Y	Y	N	Y
Allentown-Bethlehem-Easton, Pa.	KABE	ABE	N	Y	Y	N	Y
Alpena County Regional, Mi.	KAPN	APN	N	Y	Y	N	Y
Alton/St Louis Regional,II.	KALN	ALN	N	Y	Y	N	Y
Altoona-Blair County,Pa.	KAOO	AOO	N	Y	Y	N	Y
Amarillo Intl,Tx.	KAMA	AMA	N	Y	Y	N	Y
Anderson County,Sc.	KAND	AND	N	Y	Y	N	Y
Anniston Metropolitain, Al.	KANB	ANB	N	Y	Y	N	Y
Arcata/Eureka,Ca.	KACV	ACV	N	Y	Y	N	Y
Asheville Regional,Nc.	KAVL	AVL	N	Y	Y	N	Y
Aspen-Pitkin Co/Sardy Field, Co.	KASE	ASE	N	Y	Y	N	Y
Athens/Ben Epps, Ga.	KAHN	AHN	N	Y	Y	N	Y
Atlanta/De Kalb-Peachtree, Ga.	KPDK	PDK	N	Y	Y	N	N
Atlanta/Fulton County-Brown, Ga.	KFTY	FTY	N	Y	Y	N	Y
Atlantic City/Intl, Nj.	KACY	ACY	N	Y	Y	N	Y
Augusta/Bush Field, Ga.	KAGS	AGS	N	Y	Y	N	Y

NAM -	UNITED S	TATES					
Name of Aerodrome	CCCC	IATA	AOP	SA	SP	FC	FT
Austin/Robert Mueller Municipal,Tx.	KAUS	BSM	N	Y	Y	N	Y
Baker/Muni,Or.	KBKE	BKE	N	Y	Y	N	Y
Bakersfield/Meadows Field, Ca.	KBFL	BFL	N	Y	Y	N	Y
Baltimore/Martin State,Md.	KMTN	MTN	N	Y	Y	N	Y
Baltimore-Washington I. Thurgood Marshall, Md.	KBWI	BWI	Y	Y	Y	N	Y
Bangor International, Me.	KBGR	BGR	Y	Y	Y	N	Y
Baton Rouge Metropolitan/Ryan Field,La.	KBTR	BTR	N	Y	Y	N	Y
Battle Creek/W.K.Kellogg,Mi.	KBTL	BTL	N	Y	Y	N	Y
Baudette Intl, Mn.	KBDE	BDE	N				
Beaumont Port-Arthur/Jefferson County, Tx.	KBPT	BPT	N	Y	Y	N	Y
Beckley/Raleigh County Memorial, Wv.	KBKW	BKW	N	Y	Y	N	Y
Bedford/Laurence G.Hanscom Field,Ma.	KBED	BED	N	Y	Y	N	Y
Bellingham/Intl, Wa.	KBLI	BLI	N	Y	Y	N	Y
Beverly/Muni,Ma.	KBVY	BVY	N	Y	Y	N	Y
Billings Logan Intl,Mt.	KBIL	BIL	N	Y	Y	N	Y
Binghamton Regional/Edwin A Linkfield,Ny.	KBGM	BGM	N	Y	Y	N	Y
Birmingham, Al.	KBHM	BHM	N	Y	Y	N	Y
Bismarck Muni,Nd.	KBIS	BIS	N	Y	Y	N	Y
Boise Air Terminal/Gowen Fld ,Id.	KBOI	BOI	N	Y	Y	N	Y
Boston/General Edward Lawrence Logan Intl, Ma.	KBOS	BOS	Y	Y	Y	N	Y
Bozeman Mt.Gallatin Fld.	KBZN	BZN	N	Y	Y	N	Y
Bradford Regional,Pa.	KBFD	BFD	N	Y	Y	N	Y
Bradley International, Ct.	KBDL	BDL	Y	Y	<u>Y</u>	N	Y
Bridgeport/Igor I Sikorsky Memorial,Ct.	KBDR	BDR	N	Y	Y	N	Y
Bristol-Kingsport-Johnson City/Tri City Rgnal,Tn.	KTRI	TRI	N	Y	Y	N	<u>Y</u>
Brownsville/South Padre Is. Intl, Tx.	KBRO	BRO	Y	Y	Y	N	Y
·	KBQK	+	N	Y	Y	N	<u>Y</u>
Brunswick/Glynco Jetport,Ga. Brunswick/Malcom-Mckinnon,Mo	KSSI	BQK SSI	N	Y	Y	N	Y
	KBUF	BUF	N	Y	Y	N	Y
Buffalo/Greater Buffalo Intl, Ny.			N	Y	Y		Y
Burbank/Glendale-Passadena, Ca.	KBUR KBYI	BUR	N	Y	Y	N N	Y
Burley Muni,Id.		BYI					
Burlington Muni,Ia.	KBRL	BRL	N	Y	Y Y	N N	Y Y
Burlington/Intl, Vt.	KBTV	BTV	N				
Butte/Bert Mooney,Mt.	KBTM	BTM	N Y	Y	Y Y	N	Y Y
Calexico/Intl, Ca.	KCXL	CXL		Y		N	
Cape Girardeau Muni, Mo.	KCGI	CGI	N	Y	Y	N	Y
Caribou Muni, Me.	KCAR	CAR	N	Y	Y	N	Y
Carlsbad/Cavern City Air Terminal,Nm.	KCNM	CNM	N	Y	Y	N	Y
Casper/Natrona County Intl, Wy.	KCPR	CPR	N	Y	Y	N	Y
Cedar City Muni,Ut.	KCDC	CDC	N	Y	Y	N	Y
Cedar Rapids Muni,Ia.	KCID	CID	N	Y	Y	N	Y
Champaign-Urbana/University Of II.Willard,II.	KCMI	CMI	N	Y	Y	N	Y
Chandler/Williams Afb,Az.	KIWA	IWA	N	Y	Y	N	Y
Charleston/Afb Intl,Sc.	KCHS	CHS	N	Y	Y	N	Y
Charleston/Yeager,Wv.	KCRW	CRW	N	Y	Y	N	Y
Charlotte/Douglas International, Nc.	KCLT	CLT	N	Y	Y	N	Y
Charlottesville-Albemarle, Va	KCHO	СНО	N	Y	Y	N	Y
Chattanooga/Lovell, Tn.	KCHA	CHA	N	Y	Y	N	Y
Cherry Point Mcas/Cunningham Field,Nc.	KNKT	NKT	N	Y	Y	N	Y

NAM -	UNITED S	TATES					
Name of Aerodrome	CCCC	IATA	AOP	SA	SP	FC	FT
Cheyenne/Cheyenne, Wy.	KCYS	CYS	N	Y	Y	N	Y
Chicago - O'hare International, Il.	KORD	ORD	Y	Y	Y	N	Y
Chicago/Chicago Midway,II.	KMDW	MDW	Y	Y	Y	N	Y
Cincinnati/Muni Lunken Field Oh.	KLUK	LUK	N	Y	Y	N	Y
Clarksburg/Benedum,Wv.	KCKB	CKB	N	Y	Y	N	Y
Cleveland/Burke Lakefront, Oh.	KBKL	BKL	N	Y	Y	N	Y
Cleveland-Hopkins International, Oh.	KCLE	CLE		Y	Y	N	Y
College Station/ Easterwood Field, Tx.	KCLL	CLL	N	Y	Y	N	Y
Colorado Springs Municipal	KCOS	COS	N	Y	Y	N	Y
Columbia Mtropolitan,Sc.	KCAE	CAE	N	Y	Y	N	Y
Columbia Regional.Mo.	KCOU	COU	N	Y	Y	N	Y
Columbus Metropolitan,Ga.	KCSG	CSG	N	Y	Y	N	Y
Columbus/Port Columbus International, Oh.	KCMH	CMH	N	Y	Y	N	Y
Columbus/Rickenbacker,Oh.	KLCK	LCK	N	Y	Y	N	Y
Corpus Christi/Corpus Christi Nas	KNGP	NGP	N	Y	Y	N	Y
Corpus Christi/Lorpus Christi Nas	KCRP	CRP	Y	Y	Y	N	Y
Covington-Cincinnati/Northern Kentucky Intl, Ky.	KCKP	CKF	N	Y	Y	N	Y
		_	N	Y	Y		Y
Crescent City/Jack Mcnamara Field Arpt,Ca.	KCEC	CEC	N	Y	Y	N	Y
Crestview/Bob Sikes, Fl.	KCEW	CEW			Y	N	Y
Crossville Memorial,Tn.	KCSV	CSV	N	Y		N	
Cut Bank Muni, Mt.	KCTB	CTB	N	Y	Y	N	Y
Dallas/Dallas-Love Field,Tx.	KDAL	DAL	N	Y	Y	N	Y
Dallas-Fort Worth International, Tx.	KDFW	DFW	Y	Y	Y	N	Y
Danville Regional, Va.	KDAN	DAN	N	Y	Y	N	Y
Dayton/James M. Cox Dayton Intl, Oh.	KDAY	DAY	N	Y	Y	N	Y
Daytona Beach Regional,Fl.	KDAB	DAB	N	Y	Y	N	Y
Decatur/Decatur,II.	KDEC	DEC	N	Y	Y	N	Y
Del Rio/Laughlin Afb, Tx.	KDLF	DLF	Y	Y	Y	N	Y
Deming Muni,Nm.	KDMN	DMN	N	Y	Y	N	Y
Denver International	KDEN	DEN	Y	Y	Y	N	Y
Denver Jeffco Airpor	KBJC	BJC	N	Y	Y	N	Y
Des Moines Intl,Ia.	KDSM	DSM	N	Y	Y	N	Y
Detroit Metropolitan Wayne County, Mi.	KDTW	DTW	Y	Y	Y	N	Y
Detroit/Detroit City, Mi.	KDET	DET	N	Y	Y	N	Y
Detroit/Willow Run, Mi.	KYIP	YIP	N	Y	Y	N	Y
Dodge City Regional, Ks.	KDDC	DDC	N	Y	Y	N	Y
Dothan, Al.	KDHN	DHN	N	Y	Y	N	Y
Du Bois/Jefferson County,Pa.	KDUJ	DUJ	N	Y	Y	N	Y
Duluth/Intl, Mn.	KDLH	DLH	N	Y	Y	N	Y
Eagle County,Co.	KEGE	EGE	N	Y	Y	N	Y
Eau Claire County, Wi.	KEAU	EAU	N	Y	Y	N	Y
El Paso International, Tx.	KELP	ELP	N	Y	Y	N	Y
Elizabeth City Coast Guard, Nc.	KECG	ECG	N	Y	Y	N	Y
Elkins/Jennings Randolph Fld ,Wv.	KEKN	EKN	N	Y	Y	N	Y
Elko Muni-J.C. Harris Field, Nv	KEKO	EKO	N	Y	Y	N	Y
Elmira/Corning Regional,Ny.	KELM	ELM	N	Y	Y	N	Y
Ely/Muni,Mn.	KELO	ELO	N	Y	Y	N	Y
Erie Intl,Pa.	KERI	ERI	N	Y	Y	N	Y

NAM	- UNITED S	TATES					
Name of Aerodrome	CCCC	IATA	AOP	SA	SP	FC	FT
Eugene/Mahlon Sweet Field,Or	KEUG	EUG	N	Y	Y	N	Y
Evansville Regional,In.	KEVV	EVV	N	Y	Y	N	Y
Everett/Snohomish County (Paine Field), Wa.	KPAE	PAE	Y	Y	Y	N	Y
Fargo/Hector Intl,Nd.	KFAR	FAR	N	Y	Y	N	Y
Farmingdale/Republic, Ny.	KFRG	FRG	N	Y	Y	N	Y
Fayetteville/Regional Grannis Field,Nc.	KFAY	FAY	N	Y	Y	N	Y
Flagstaff/Pulliam,Az.	KFLG	FLG	N	Y	Y	N	Y
Flint/Bishop Intl,Mi.	KFNT	FNT	N	Y	Y	N	Y
Florence Regional, Sc.	KFLO	FLO	N	Y	Y	N	Y
Fort Lauderdale/Hollywood International, Fl.	KFLL	FLL	Y	Y	Y	N	Y
Fort Myers/Southwest Florida International,	KRSW	RSW	N	Y	Y	N	Y
Fort Smith/Regional,Ar.	KFSM	FSM	N	Y	Y	N	Y
Fort Wayne International,In.	KFWA	FWA	N	Y	Y	N	Y
Fort Worth Alliance, Tx.	KAFW	AFW	N	Y	Y	N	Y
Fort Worth/Meacham,	KFTW	FTW	N	Y	Y	N	Y
Frenchville/Northern Aroostook Rgnl,Me.	KFVE	FVE	N	Y	Y	N	Y
Fresno Yosemite International, Ca.	KFAT	FAT	N	Y	Y	N	Y
Gainesville Regional, Fl.	KGNV	GNV	N	Y	Y	N	Y
Gallup,Nm.	KGUP	GUP	N	Y	Y	N	Y
Galveston, Tx, Scholes Fld.	KGLS	GLS	N	Y	Y	N	Y
Galveston/Walker Field,Co,	KGJT	GJT	N	Y	Y	N	Y
Garden City, Ks.	KGCK	GCK	N	Y	Y	N	Y
Gary,In.	KGYY	GYY	N	Y	Y	N	Y
George Bush Intercontinental/Houston,	KIAH	IAH	Y	Y	Y	N	Y
Glasgow/Intl,Mt.	KGGW	GGW	N	Y	Y	N	Y
Glens Falls/Warren County, Ny.	KGFL	GFL	N	Y	Y	N	Y
Grand Canyon/National Park, Az.	KGCN	GCN	N	Y	Y	N	Y
Grand Forks/Intl, Nd.	KGFK	GFK	N	Y	Y	N	Y
Grand Rapids/Kent County Intl,Mi.	KGRR	GRR	N	Y	Y	N	Y
Grande Island/Central Nebraska Regional, Ne.	KGRI	GRI	N	Y	Y	N	Y
Grande Island/Central Iveolaska Regional, Ive. Great Falls/Intl, Mt.	KGTF	GTF	N	Y	Y	N	Y
Greenbay/Austin Straubel,Wi.	KGTF	GRB	N	Y	Y	N	Y
Greensboro, N.C, Piedmont Triad Intl.	KGSO	GSO	N	Y	Y	N	Y
Greenwood/Le Flore Arpt,Ms.	KGWO	GWO	N	Y	Y	N	Y
Greer/Greenville-Spartanburg ,Sc.	KGWO	GSP	N	Y	Y	N	Y
Groton-New London,Ct.	KGSI	GON	N	1	1	11	1
Gulfport/Biloxi Regional,Ms	KGON	GPT	N	Y	Y	N	Y
Gwinn/K.I. Sawyer Afb,Mi.	KSAW	SAW	N	Y	Y	N	Y
Hancock, Mi Houghton County Memorial	KCMX	CMX	N	Y	Y	N	Y
	KHRL	HRL	Y	Y	Y	N	<u>Y</u>
Harlingen/Rio Grande Valley Intl,Tx.					Y		Y
Harrisburg/Intl,Pa.	KMDT	DT	N N	Y	Y	N	Y
Harrison/Boone County, Ar.	KHRO	HRO				N	
Hartford/Brainard ,Ct.	KHFD	HFD	N N	Y	Y	N	Y Y
Hartsfield - Jackson Atlanta International, Ga.	KATL	ATL				N	
Helena Regional,Mt.	KHLN	HLN	N	Y	Y	N	Y Y
Hibbing/Chisholm-Hibbing, Mn.	KHIB	HIB	N	Y		N	
Hickory/Regional, Nc	KHKY	HKY	N	Y	Y	N	Y
Hoqiam/Bowerman Fld,Wa.	KHQM	HQM	N	Y	Y	N	Y
Hot Springs/Memorial Field, Ar.	KHOT	HOT	N	Y	Y	N	Y

NAM -	UNITED S	TATES					
Name of Aerodrome	CCCC	IATA	AOP	SA	SP	FC	FT
Houston/William P. Hobby,Tx.	KHOU	HOU	N	Y	Y	N	Y
Huntington/Tri-State Milton J.Ferguson Field,W	KHTS	HTS	N	Y	Y	N	Y
Huntsville/Intl Carl T.Jones Field, Al.	KHSV	HSV	N	Y	Y	N	Y
Huron Regional,Sd.	KHON	HON	N	Y	Y	N	Y
Hutchinson, Ks.	KHUT	HUT	N	Y	Y	N	Y
Hyannis/Barnstable Muni-Boardman P. Field, Ma.	KHYA	HYA	N	Y	Y	N	Y
Idaho Falls/Fanning Field,Id.	KIDA	IDA	N	Y	Y	N	Y
Indianapolis International,	KIND	IND	Y	Y	Y	N	Y
International Falls, Mn Y	KINL	INL	N	Y	Y	N	Y
Islip/Long Island Macarthur, Ny.	KISP	ISP	N	Y	Y	N	Y
Jackson County/Reynolds Field,Mi.	KJXN	JXN	N	Y	Y	N	Y
Jackson Hole, Wy	KJAC	JAC	N	Y	Y	N	Y
Jackson/Intl ,Ms.	KJAN	JAN	N	Y	Y	N	Y
Jackson/Mc Kellar-Sipes Regional,Tn.	KMKL	MKL	N	Y	Y	N	Y
Jacksonville/Intl, Fl	KJAX	JAX	N	Y	Y	N	Y
Jamestown Muni, Nd.	KJMS	JMS	N	Y	Y	N	Y
Johnstown-Cambria County,Pa.	KJST	JST	N	Y	Y	N	Y
Jonesboro Muni, Ar.	KJBR	JBR	N	Y	Y	N	Y
Joplin Regional, Mo.	KJLN	JLN	N	Y	Y	N	Y
Kalamazoo/Battle Creek Intl, Mi.	KAZO	AZO	N	Y	Y	N	Y
Kankakee/Greater,II.	KIKK	IKK	N	Y	Y	N	Y
Kansas City International, Mo.	KMCI	MCI	N	Y	Y	N	Y
Kansas City/Kansas City Downtown, Mo.	KMKC	MKC	N	Y	Y	N	Y
Key West/Key West Intl, Fl.	KEYW	EYW	N	Y	Y	N	Y
Kirksville/ Regional, Mo.	KIRK	IRK	N	Y	Y	N	Y
Klamath Falls Intl,Or.	KLMT	LMT	N	Y	Y	N	Y
Knoxville/Mcgee Tyson,Tn.	KTYS	TYS	N	Y	Y	N	Y
La Crosse Muni, Wi.	KLSE	LSE	N	Y	Y	N	Y
Lafayette/Regional, La.	KLFT	LFT	N	Y	Y	N	Y
Lake Charles/Regional,La.	KLCH	LCH	N	Y	Y	N	Y
Lansing/Capital City,Mi.	KLAN	LAN	N	Y	Y	N	Y
Laramie/General Brees Field Wy.	KLAR	LAR	N	Y	Y	N	Y
Laredo International, Tx.	KLRD	LRD	Y	Y	Y	N	Y
Las Cruces/Intl,Nm.	KLRU	LRU	N	Y	Y	N	Y
Las Vegas/Mccarran International, Nv.	KLAS	LAS	Y	Y	Y	N	Y
Latrobe/Westmorland County, Pa.	KLBE	LBE	N	Y	Y	N	Y
Lawrence/Muni,Ma.	KLWM	LWM	N	Y	Y	N	Y
Lebanon Muni,Nh.	KLEB	LEB	N	Y	Y	N	Y
Lexington/Blue Grass,Ky.	KLEX	LEX	N	Y	Y	N	Y
Liberal Muni,Ks.	KLBL	LBL	N	Y	Y	N	Y
Lincoln/Municipal, Ne.	KLNK	LNK	N	Y	Y	N	Y
Little Rock/Adams Field,Ar.	KLIT	LIT	N	Y	Y	N	Y
Livingston/Mission Field,Mt.	KLII	LVM	N	Y	Y	N	Y
London-Corbin/Mage Field,Ky.	KLVM	LOZ	N	Y	Y	N	Y
Long Beach/Daugherty Field, Ca.	KLGZ	LGB	N	Y	Y	N	Y
Longview/Gregg County, Tx.	KGGG	GGG	N	Y	Y	N	Y
Los Angeles International, Ca.	KLAX	LAX	N	Y	Y	N	Y
Louisville/Bowman Field,Ky.	KLAA	LOU	N	Y	Y	N	Y
·	KSDF	SDF	N	Y	Y	N	Y
Louisville/Standiford,Ky.	NSDL	SDL	IN	ľ	Y	IN	ĭ

NAM -	UNITED S	TATES					
Name of Aerodrome	CCCC	IATA	AOP	SA	SP	FC	FT
Lubbock/Intl, Tx.	KLBB	LBB	N	Y	Y	N	Y
Lynchburg/Regional Preston Glenn Field, Va.	KLYH	LYH	N	Y	Y	N	Y
Macon/Middle Georgia Regional,Ga.	KMCN	MCN	N	Y	Y	N	Y
Madison/Dane County Regional Truax Field,Wi.	KMSN	MSN	N	Y	Y	N	Y
Manchester/Manchester,Nh.	KMHT	MHT	N	Y	Y	N	Y
Manhattan/Muni,Ks.	KMHK	MHK	N	Y	Y	N	Y
Mansfield/Lahm Muni,Oh.	KMFD	MFD	N	Y	Y	N	Y
Martinsburg/Eastern Wv. Regl-Shepherd Field, Wv.	KMRB	MRB	N	Y	Y	N	Y
Marysville/Yuba County Aprt, Ca.	KMYV	MYV	N	Y	Y	N	Y
Massena/Intl Richards Field, Ny	KMSS	MSS	N	Y	Y	N	Y
Mcalester/Regional,Ok.	KMLC	MLC	N	Y	Y	N	Y
Mcallen/Miller Intl, Tx.	KMFE	MFE	N	Y	Y	N	Y
Medford-Jackson County, Or.	KMFR	MFR	N	Y	Y	N	Y
Melbourne/Regional,Fl.	KMLB	MLB	N	Y	Y	N	Y
Memphis International, Tenn.	KMEM	MEM	N	Y	Y	N	Y
Meridian/Key Field,Ms.	KMEI	MEI	N	Y	Y	N	Y
Metropolitan Oakland International, Ca.	KOAK	OAK	N	Y	Y	N	Y
Miami International, Fl.	KMIA	MIA	Y	Y	Y	N	Y
Midland/Intl,Tx.	KMAF	MAF	N	Y	Y	N	Y
Miles City/Frank Wiley Field Mt.	KMLS	MLS	N	Y	Y	N	Y
Millville/Muni, Nj.	KMIV	MIV	N	Y	Y	N	Y
Milwaukee/General Mitchell International, Wi.	KMKE	MKE	Y	Y	Y	N	Y
Minneapolis-St. Paul Intl (Wold Chamberlain), Mn.	KMSP	MSP	Y	Y	Y	N	Y
Minot/Intl, Nd.	KMOT	MOT	N	Y	Y	N	Y
Missoula/Intl,Mt.	KMSO	MSO	N	Y	Y	N	Y
Mobile Downtown, Al	KBFM	BFM	N	Y	Y	N	Y
Mobile/Regional, Al.	KMOB	MOB	N	Y	Y	N	Y
Moline/Quad-City,II.	KMLI	MLI	N	Y	Y	N	Y
Monroe/Monroe Regional,La.	KMLU	MLU	N	Y	Y	N	Y
Monterey/Peninsula,Ca.	KMRY	MRY	N	Y	Y	N	Y
Montgomery/Dannelly Field,Al	KMGM	MGM	N	Y	Y	N	Y
Morgantown/Muni-Walter L. Bill Hart Fld,Wv.	KMGW	MGW	N	Y	Y	N	Y
Morristown/Muni,Nj.	KMMU	MMU	N	Y	Y	N	Y
Muscle Shoals/Regional, Ms.	KMSL	MSL	N	Y	Y	N	Y
Muskegon/County,Mi.	KMKG	MKG	N	Y	Y	N	Y
Myrtle Beach/Myrtle Beach Afb, Sc.	KMYR	MYR	N	Y	Y	N	Y
Nantucket Memorial, Ma.	KACK	ACK	N	Y	Y	N	Y
Naples-Muni,Fl.	KAPF	APF	N	Y	Y	N	Y
Nashville International, Tn.	KBNA	BNA	N	Y	Y	N	Y
New Bedford/Muni,Ma.	KEWB	EWB	N	Y	Y	N	Y
New Bern/Craven County Regional,Nc.	KEWB	EWN	N	Y	Y	N	Y
New Haven/Tweed,Ct.	KHVN	HVN	N	Y	Y	N	Y
New Orleans/Lakefront,La.	KNEW	NEW	N	Y	Y	N	Y
New Orleans/Louis Armstrong New Orleans Intl,	KMSY	MSY	N	Y	Y	N	Y
New York/John F. Kennedy International, Ny.	KJFK	JFK	Y	Y	Y	N	Y
New York/La Guardia, Ny.	KLGA	LGA	N	Y	Y	N	Y
Newark Liberty International, Nj.	KEWR	EWR	Y	Y	Y	N	Y
Newburgh/Stewart Intl,Ny.	KSWF	SWF	N	Y	Y	N	Y
newourgh/siewart IIII, my.	LNCV	DWL	IN	1	I	IN	1

NAM - UNITED STATES											
Name of Aerodrome	CCCC	IATA	AOP	SA	SP	FC	FT				
Newport News/Williamsburg Intl,Va.	KPHF	PHF	N	Y	Y	N	Y				
Niagara Falls International, Ny.	KIAG	IAG	N	Y	Y	N	Y				
Norfolk/Intl,Va.	KORF	ORF	N	Y	Y	N	Y				
North Bend Muni,Or.	KOTH	OTH	N	Y	Y	N	Y				
North Kingstown/Quonset State,Ri.	KOQU	OQU	N	Y	Y	N	Y				
North Platte/Regional,Ne.	KLBF	LBF	N	Y	Y	N	Y				
Ogden/Hinckley,Ut.	KOGD	OGD	N	Y	Y	N	Y				
Oklahoma City/Will Roger World, Ok.	KOKC	OKC	N	Y	Y	N	Y				
Olympia,Wa.	KOLM	OLM	N	Y	Y	N	Y				
Omaha/Eppley Air Field,Ne.	KOMA	OMA	N	Y	Y	N	Y				
Omaha/Offut Afb,Ne.	KOFF	OFF	N	Y	Y	N	Y				
Ontario International, Ca.	KONT	ONT	Y	Y	Y	N	Y				
Orlando International, Fl.	KMCO	MCO	N	Y	Y	N	Y				
Orlando/Central Florida Regional,Fl.	KSFB	SFB	N	Y	Y	N	Y				
Oshkosh/Wittman Regional,Wi.	KOSH	OSH	N	Y	Y	N	Y				
Ottumwa/Industrial.Ia.	KOTM	OTM	N	Y	Y	N	Y				
Owensboro-Davies County, Ky.	KOWB	OWB	N	Y	Y	N	Y				
Paducah/Barkley Regional, Ky.	KPAH	PAH	N	Y	Y	N	Y				
Palm Beach International, Fl.	KPBI	PBI	Y	Y	Y	N	Y				
Palm Springs/Regional,Ca	KPSP	PSP	N	Y	Y	N	Y				
Palmdale Production Flight/Test Intl Af Plant Ca.	KPMD	PMD	Y	Y	Y	N	Y				
Panama City/Bay County,Fl.	KPFN	PFN	N	Y	Y	N	Y				
Parkeresburg/Wood County-Gil Robb Wilson Arpt	KPKB	PKB	N	Y	Y	N	Y				
Paso Robles/Muni,Ca.	KPRB	PRB	N	Y	Y	N	Y				
Pellston/Regional Airport Of Emmet County,Mi.	KPLN	PLN	N	Y	Y	N	Y				
Pensacola/Regional, Fl.	KPNS	PNS	N	Y	Y	N	Y				
Peoria/Greaterpreoria Regional,II.	KPIA	PIA	N	Y	Y	N	Y				
Philadelphia International, Pa.	KPHL	PHL	N	Y	Y	N	Y				
Phoenix Sky Harbor International, Az.	KPHX	PHX	N	Y	Y	N	Y				
Pierre/Muni,Sd.	KPIR	PIR	N	Y	Y	N	Y				
Pittsburgh/Allegheny County, Pa.	KAGC	AGC	N	Y	Y	N	<u>Y</u>				
Pittsburgh/Pittsburgh International, Pa.	KPIT	PIT	Y	Y	Y	N	Y				
Plattsburgh/Clinton Co,Ny.	KPLB	PLB	N	Y	Y	N	<u>Y</u>				
Pocatello/Regional,Id.	KPIH	PIH	N	Y	Y	N	Y				
Point Mugu/Point Mugu Nas, Ca.,U.S	KNTD	NTD	N	Y	Y	N	Y				
Pontiac-Oakland,Mi.		+	N	Y	Y		Y				
Port Angeles/William R. Fairchild Intl, Wa.	KPTK KCLM	PTK CLM	N	Y	Y	N N	Y				
		+	Y		Y		Y				
Portland International, Or.	KPDX	PDX		Y		N					
Portland/Intl Jetport,Me.	KPWM	PWM	N	Y	Y	N	Y Y				
Portsmouth/Pease Intl Tradeport,Nh.	KPSM	PSM	N	Y		N					
Poughkeepsie/Dutchess County Ny.	KPOU	POU	N	Y	Y	N	Y				
Prescott/Ernest A, Love Field, Az.	KPRC	PRC	N	Y	Y	N	Y				
Presque Is/Northern Maine Regional Arpt,Me.	KPQI	PQI	N	Y	Y	N	Y				
Providence/Theodore Francis Greene State,Ri.	KPVD	PVD	N	Y	Y	N	Y				
Pueblo Memorial, Co.	KPUB	PUB	Y	Y	Y	N	Y				
Quincy/Muni Baldwin Field, II.	KUIN	UIN	N	Y	Y	N	Y				
Raleigh-Durham International, Nc.	KRDU	RDU	N	Y	Y	N	Y				
Rapid City/Regional,Sd.	KRAP	RAP	N	Y	Y	N	Y				
Reading/Regional Carl A. Spaatz Field,Pa.	KRDG	RDG	N	Y	Y	N	Y				

NAM - UNITED STATES							
Name of Aerodrome	CCCC	IATA	AOP	SA	SP	FC	FT
Red Bluff/Muni,Ca.	KRBL	RBL	N	Y	Y	N	Y
Redding/Muni,Ca.	KRDD	RDD	N	Y	Y	N	Y
Redmond/Roberts Field,Or.	KRDM	RDM	N	Y	Y	N	Y
Reno/Tahoe International, Nv.	KRNO	RNO	N	Y	Y	N	Y
Renton/Muni,Wa.	KRNT	RNT	N	Y	Y	N	Y
Richmond/Intl (Byrd Field), Va.	KRIC	RIC	N	Y	Y	N	Y
Roanoke/Regional Woodrum Field, Va.	KROA	ROA	N	Y	Y	N	Y
Rochester/Greater Rochester Intl,Ny.	KROC	ROC	N	Y	Y	N	Y
Rochester/Muni,Mn.	KRST	RST	N	Y	Y	N	Y
Rockford/Greater Rockford,Il	KRFD	RFD	N	Y	Y	N	Y
Rocksprings/Swetwater County Wy.	KRKS	RKS	N	Y	Y	N	Y
Rocky-Mount/Wilson,Nc.	KRWI	RWI	N	Y	Y	N	Y
Roswell/Industrial Air Center, Nm.	KROW	ROW	N	Y	Y	N	Y
Sacramento International, Ca.	KSMF	SMF	N	Y	Y	N	Y
Sacramento/Executive, Ca.	KSAC	SAC	N	Y	Y	N	Y
Saginaw/Tri City Intl,Mi.	KMBS	MBS	N	Y	Y	N	Y
Salina/Muni,Ks.	KSLN	SLN	N	Y	Y	N	Y
Salinas/Muni,Ca.	KSNS	SNS	N	Y	Y	N	Y
Salisbury/Wicomico County Regional,Md.	KSBY	SBY	N	Y	Y	N	Y
Salt Lake City International, Ut.	KSLC	SLC	N	Y	Y	N	Y
San Angelo/Mathis Field,Tx.	KSJT	SJT	N	Y	Y	N	Y
San Antonio International, Tx.	KSAT	SAT	Y	Y	Y	N	Y
San Bernardino/Norton Afb, Ca.	KSBD	SBD	N	Y	Y	N	Y
San Diego International, Ca.	KSAN	SAN	Y	Y	Y	N	Y
San Diego/Brown Fld Muni,Ca.	KSDM	SDM	N	Y	Y	N	Y
San Francisco/Intl,Ca.	KSFO	SFO	Y	Y	Y	N	Y
San Jose Norman Y. Mineta International, Ca.	KSJC	SJC	Y	Y	Y	N	Y
San Lui Obispo/County Mc Chesney Field, Ca.	KSBP	SBP	N	Y	Y	N	Y
Santa Ana/John Wayne Arpt Orange County,Ca	KSNA	SNA	N	Y	Y	N	Y
Santa Barbara/Muni,Ca.	KSBA	SBA	N	Y	Y	N	Y
Santa Maria/Publiv,Ca.	KSMX	SMX	N	Y	Y	N	Y
Saranac Lake/Adirondack,Ny.	KSLK	SLK	N	Y	Y	N	Y
Sarasota/Bradenton,Fl.	KSRQ	SRQ	N	Y	Y	N	Y
Sault Ste Marie/Chippewa County Intl,Mi.	KCIU	CIU	N	Y	Y	N	Y
Savannah/Intl, Ga.	KSAV	SAV	N	Y	Y	N	Y
Schenectady, Ny.	KSCH	SCH	N	Y	Y	N	Y
Scottsbluff/William B.Heilig Field,Ne.	KBFF	BFF	N	Y	Y	N	Y
Scranton/Wilkes-Barre Intl, Pa.	KAVP	AVP	N	Y	Y	N	Y
Seattle Boeing Field/King Country Intl, Wa.	KBFI	BFI	N	Y	Y	N	Y
Seattle/Seattle-Tacoma International, Wa.	KSEA	SEA	Y	Y	Y	N	Y
Sheridan/County, Wy	KSHR	SHR	N	Y	Y	N	Y
Shreveport/Regional,La.	KSHV	SHV	N	Y	Y	N	Y
Sioux City/Gateway,Ia.	KSUX	SUX	N	Y	Y	N	Y
Sioux Falls/Joe Foss Field, Sd.	KFSD	FSD	N	Y	Y	N	Y
South Bend/Michiana Rgnal, In.	KSBN	SBN	N	Y	Y	N	Y
South Lake Tahoe/Lake Tahoe, Ca.	KTVL	TVL	N	Y	Y	N	<u>Y</u>
South Lake Tanoe, Ca. Southwest Georgia Regional, Albany, Ga.	KABY	ABY	N	Y	Y	N	Y
Spokane International, Wa.	KGEG	GEG	Y	Y	Y	N	Y
•				Y	Y		Y
Spokane/Felts Field,Wa.	KSFF	SFF	N	Y	Y	N	Y

NAM - UNITED STATES							
Name of Aerodrome	CCCC	IATA	AOP	SA	SP	FC	FT
Springfield/Capital,Il.	KSPI	SPI	N	Y	Y	N	Y
Springfield/Regional,Mo.	KSGF	SGF	N	Y	Y	N	Y
Springfield-Chicope/Westover Afb Metropolit	KCEF	CEF	N	Y	Y	N	Y
St Cloud/Muni,Mn.	KSTC	STC	N	Y	Y	N	Y
St Joseph/Rosecrans Memorial Mo.	KSTJ	STJ	N	Y	Y	N	Y
St Paul/Downtown Holman Fld, Mn.	KSTP	STP	N	Y	Y	N	Y
St. Louis, Mo.Spirit Of St Louis	KSUS	SUS	N	Y	Y	N	Y
St. Louis/Lambert-St. Louis International, Mo.	KSTL	STL	Y	Y	Y	N	Y
St. Petersburg/Clearwater Intl, Fl.	KPIE	PIE	N	Y	Y	N	Y
Stockton Metropolitan, Ca.	KSCK	SCK	Y	Y	Y	N	Y
Syracuse Hancock International, Ny.	KSYR	SYR	Y	Y	Y	N	Y
Tacoma/Tacoma Narrows,Wa.	KTIW	TIW	N	Y	Y	N	Y
Tallahassee/Regional,Fl.	KTLH	TLH	N	Y	Y	N	Y
Tampa International, Fl.	KTPA	TPA	Y	Y	Y	N	Y
Terre Haute/Hulman Regional, In.	KHUF	HUF	N	Y	Y	N	Y
Teterboro, Nj.	KTEB	TEB	N	Y	Y	N	Y
Texarkana/Regional-Webb Fld Tx.	KTXK	TXK	N	Y	Y	N	Y
Toledo/Express,Oh.	KTOL	TOL	N	Y	Y	N	Y
Trenton/Mercer County,Nj.	KTTN	TTN	N	Y	Y	N	Y
Treverse City/Cherry Capital Mi.	KTVC	TVC	N	Y	Y	N	Y
Truth Or Consequences/ Municipal, Nm.	KTCS	TCS	N	Y	Y	N	Y
Tucson International, Az.	KTUS	TUS	Y	Y	Y	N	Y
Tucumcari/Muni, Nm.			N	Y	Y	N	Y
· · · · · · · · · · · · · · · · · · ·	KTCC	TCC					Y
Tulsa/Intl, Ok.	KTUL	TUL	N	Y	Y	N	Y
Tupelo/Muni-C D Lemons, Ms.	KTUP	TUP	N	Y	Y	N	Y
Tuscaloosa/Muni,Al.	KTCL	TCL	N	Y		N	
Twin Falls/Sun Valley Regnl Joslin Fld,Id.	KTWF	TWF	N	Y	Y	N	Y
Tyler/Pounds Field,Tx.	KTYR	TYR	N	Y	Y	N	Y
Ukiah/Muni,Ca	KUKI	UKI	N	Y	Y	N	Y
Utica/Oneida County,Ny.	KUCA	UCA	N	Y	Y	N	Y
Valdosta/Regional,Ga.	KVLD	VLD	N	Y	Y	N	Y
Vero Beach/Vero Beach Muni, Fl.	KVRB	VRB	N	Y	Y	N	Y
Victoria/Regional,Tx.	KVCT	VCT	N	Y	Y	N	Y
Waco Regional, Tx.	KACT	ACT	N	Y	Y	N	Y
Walla Walla Regional, Wa.	KALW	ALW	N	Y	Y	N	Y
Washington Dulles International, Dc.	KIAD	IAD	Y	Y	Y	N	Y
Washington/National, Dc.	KDCA	DCA	N	Y	Y	N	Y
Waterloo Muni,Ia.	KALO	ALO	N	Y	Y	N	Y
Watertown Muni,Sd.	KATY	ATY	N	Y	Y	N	Y
Watertown/Intl,Ny.	KART	ART	N	Y	Y	N	Y
Westfield/Barnes Muni,Ma.	KBAF	BAF	N	Y	Y	N	Y
White Plains/Westchester County Ny.	KHPN	HPN	N	Y	Y	N	Y
Wichita Mid-Continent, Ks.	KICT	ICT	Y	Y	Y	N	Y
Williamsport/Lycoming County Pa.	KIPT	IPT	N	Y	Y	N	Y
Wilmington/New Castle,De.	KILG	ILG	N	Y	Y	N	Y
Wilmington/New Hannover Intl, Nc.	KILM	ILM	N	Y	Y	N	Y
Wink/Winkler County, Tx.	KINK	INK	N	Y	Y	N	Y
Winston Salem/Smith Reynolds, Nc.	KINT	INT	N	Y	Y	N	Y
Worcester/Muni,Ma.	KORH	ORH	N	Y	Y	N	Y

NAN	M - UNITED ST	FATES					
Name of Aerodrome	CCCC	IATA	AOP	SA	SP	FC	FT
Worland/Muni,Wy.	KWRL	WRL	N	Y	Y	N	Y
Wrightstown/Mcguire Afb,Nj.	KWRI	WRI	N	Y	Y	N	Y
Yakima/Air Terminal,Wa.	KYKM	YKM	N	Y	Y	N	Y
Youngstown/Muni, Oh.	KYNG	YNG	N	Y	Y	N	Y
Yuma/Yuma Mcas. Yuma Intl, Az.	KYUM	YUM	N	Y	Y	N	Y
Zanesville,Oh.	KZZV	ZZV	N	Y	Y	N	Y

NAT - BERMUDA (UNITED KINGDOM)							
Name of Aerodrome	CCCC	IATA	AOP	SA	SP	FC	FT
L.F. Wade International Airport	TXKF	BDA	Y	Y	Y	N	Y
-	NAT - DENMA	RK					
Vagar Y	EKVG		N	Y	Y	Y	N
NAT - (GREENLAND (I	DENMA	RK)				
Ilulissat Y	BGJN		N	Y	Y	Y	N
Kangerlussuaq	BGSF	SFJ	N	Y	Y	N	Y
Kulusuk	BGKK		N	Y	Y	Y	N
Narsarsuaq	BGBW		N	Y	Y	Y	N
Nuuk	BGGH		N	Y	Y	Y	N
Thule Air Base (Mil)	BGTL	THU	N	Y	Y	N	Y
	NAT - ICELA	ND					
Akureyri	BIAR	AEY	Y	Y	Y	N	Y
Egilsstadir	BIEG	EGS	Y	Y	Y	N	Y
Hofn/Hornafjordur	BIHN	HFN	N	Y	Y	Y	N
Isafjordur	BIIS	IFJ	N	Y	Y	Y	N
Keflavik Airport, App/Twr, Ops, Met	BIKF	KEF	Y	Y	Y	N	Y
Reykjavik Airport,Nof,Met	BIRK	REK	Y	Y	Y	N	Y
Saudarkrokur	BIKR	SAK	N	Y	Y	Y	N
Vestmannaeyjar	BIVM	VEY	N	Y	Y	Y	N
NAT - PORTUGAL (MADEIRA AND AZORES) (PORTUGAL)							
Ponta Delgada	LPPD	PDL	Y	Y	Y	N	Y
Santa Maria	LPAZ	SMG	Y	Y	Y	N	Y

AFI OPMET DB Catalogue Section 2:

SIGMET

Structure of the tables :

- State
- FIR name
- CCCC ICAO location indicator of the FIR/UIR

The tables are sorted by ICAO regions:

- ° AFI
- ° ASIA/PAC
- ° CAR/SAM
- ° EUR
- ° MID
- ° NAM
- ° NAT

ANNEX 2 – AFI

State	FIR Name	CCCC
Algeria	Alger FIR/SRR	DAAA
ANGOLA	Luanda FIR/SRR	FNAN
BOTSWANA	Gaborone FIR/SRR	FBGR
BURUNDI	Bujumbura FIR	HBBA
CANARY ISLANDS (Spain)	Canarias FIR and Grando RSS	GCCC
CAPE VERDE	Sal Oceanic FIR/SRR	GVSC
CHAD	N'Djamena FIR/SRR	FTTT
CONGO	Brazzaville FIR/SRR	FCCC
DEMOCRATIC REP. OF THE CONGO	Zaire FIR, Kinshasa SRR	FZAA
EGYPT	Cairo FIR/SRR	HECC
ETHIOPIA	Addis Ababa FIR/SRR	HAAA
ERITREA	Asmara FIR	ННАА
GHANA	Accra FIR/SRR	DGAC
KENYA	Nairobi FIR/SRR	HKNA
LIBERIA	Roberts FIR/SRR	GLRB
LIBYAN ARAB JAMAHIRIYA	Tripoli FIR/SRR	HLLL
MADAGASCAR	Antananarivo FIR/SRR	FMMM
MALAWI	Lilongwe FIR/SRR	FWLL
MAURITIUS	Mauritius FIR/SRR	FIMM
MOROCCO	Casablanca FIR/SRR	GMMM
MOZAMBIQUE	Beira FIR/SRR	FQBE
NAMIBIA	Windhoek FIR/SRR	FYWH
NIGER	Niamey FIR/SRR	DRRR
NIGERIA	Kano FIR/SRR	DNKK
RWANDA	Kigali FIR/SRR	HRYR
SENEGAL	Dakar FIR/SRR	GOOO
SEYCHELLES	Dakar oceanic FIR Seychelles FIR/SRR	FSSS
SOMALIA	Mogadishu FIR/SRR	HCSM
SOUTH AFRICA	Johannesburg FIR/ARCC	FAJS
SUDAN	Khartoum FIR/SRR	HSSS
TUNISIA	Tunis FIR/UIR	DTTC
UGANDA	Entebbe FIR	HUEC
UNITED REPUBLIC OF TANZANIA	Dar-es-Salaam FIR	HTDC
ZAMBIA	Lusaka FIR/SRR	FLFI
ZIMBABWE	Harare FIR/SRR	FVHA

ANNEX 2 – ASIA/PAC

State	FIR Name	CCCC
AUSTRALIA	Melbourne FIR 1)	YMMM
AUSTRALIA	Brisbane FIR 2)	YBBB
BANGLADESH	Dhaka FIR and SRR	VGFR
CAMBODIA	Phnom-Penh FIR and SRR	VDPP
	Beijing FIR and SRR	ZBPE
	Guangzhou FIR and SRR	ZGZU
	Kunming FIR and SRR	ZPKM
	Lanzhou FIR and SRR	ZLHW
	Sanya FIR and SRR	ZJSA
	Shanghai FIR and SRR	ZSHA
CHINA	Shenyang FIR and SRR	ZYSH
	Taibei FIR and SRR	RCAA
	Urumqi FIR and SRR	ZWUQ
	Wuhan FIR and SRR	ZHWH
	Hong Kong FIR and SRR	VHHK
DEMOCRATIC PEOPLE'S REPUBLIC OF KOREA	Pyongyang FIR and SRR	ZKKK
FIJI	Nadi FIR and SRR	NFFF
FRENCH POLYNESIA	Tahiti FIR and SRR	NTTT
	Chennai FIR and SRR	VOMF
TVDI 4	Delhi FIR and SRR	VIDF
INDIA	Kolkata FIR and SRR	VECF
	Mumbai FIR and SRR	VABF
	Jakarta FIR/UIR and SRR	WIIF
INDONESIA	Ujung Pandang FIR/UIR and SRR	WAAF
JAPAN	Fukuoka FIR and Tokyo SRR	RJJJ
LAO PEOPLE'S DEMOCRATIC REPUBLIC	Vientiane FIR and SRR	VLVT
BEAT ANIONA	Kota Kinabalu FIR and SRR	WBFC
MALAYSIA	Kuala Lumpur FIR and SRR	WMFC
MALDIVES	Male FIR and SRR	VRMM
MONGOLIA	Ulan Bator FIR and SRR	ZMUB
MYANMAR	Yangon FIR and SRR	VYYY
NAURU	Nauru FIR and SRR	ANAU
NEPAL	Kathmandu FIR and SRR	VNSM
	Auckland Oceanic FIR and SRR	NZZO
NEW ZEALAND	New Zealand FIR AND SRR	NZZC
DATZICIDANI	Karachi FIR and SRR	OPKR
PAKISTAN	Lahore FIR and SRR	OPLR
PAPUA NEW GUINEA	Port Moresby FIR and SRR	AYPY
PHILIPPINES	Manila FIR and SRR	RPHI
REPUBLIC OF KOREA	Incheon FIR and SRR	RKRR
SINGAPORE	Singapore FIR and SRR	WSJC
SOLOMON ISLANDS	Honiara FIR and SRR	AGGG
SRI LANKA	Colombo FIR and SRR	VCBI
THAILAND	Bangkok FIR and SRR	VTBB
	Anchorage FIR	PAZA
UNITED STATES	Oakland Oceanic and Honolulu SRR.	KZOA
	Oakland Oceanic FIR	KZOA
VIET NAM	Hanoi FIR and SRR	VVNB
· — —	Ho-Chi-Minh FIR and SRR	VVTS

ANNEX 2 – EUR

State	FIR Name	CCCC
ALBANIA	Tirana FIR/RCC	LAAA
ARMENIA	Yerevan FIR/Armenia SRR	UDYZ
AUSTRIA	Wien FIR/RCC	LOVV
AZERBAIJAN	Baku FIR	UBBB
BELARUS	Minsk FIR/Belarus SRR	UMMV
BELGIUM	Brussels FIR/SRR	EBBU
BOSNIA AND HERZEGOVINA	Sarajevo FIR/UIR/SSR	LYBA
BOSNIA AND HERZEGOVINA	Sarajevo FIR/UIR/SSR	LDZB
BULGARIA	Sofia FIR/ SRR	LBSR
DULGARIA	Varna FIR/SRR	LBWR
CROATIA	Zagreb FIR/UIR/SRR	LDZO
CYPRUS	Nicosia FIR	LCCC
CIFRUS	Episkop SRR	LCRO
CZECH REPUBLIC	Praha FIR/SRR	LKAA
DENMARK	København FIR	EKDK
DEMMARK	Karup SRR	EKMC
ESTONIA	Tallinn FIR/UIR	EETT
FINLAND	Tampere FIR/UIR/SRR	EFES
FINLAND	Rovaniemi FIR/UIR/SRR	EFPS
	Marseille FIR/SRR	LFMM
	Bordeaux FIR/SRR	LFBB
FRANCE	Brest FIR/SRR	LFRR
	Reims FIR/SRR	LFEE
	Paris FIR/SRR	LFFF
GEORGIA	Tbilisi FIR/Georgia SRR	UGGZ
	Berlin FIR/ Berlin UIR	EDBB
	Düsseldorf FIR	EDLL
GERMANY	Frankfurt FIR	EDFF
GERWIN 1	Bremen FIR	EDWW
	München FIR	EDM
GREECE	Athinai FIR/UIR/SRR	LGGG
HUNGARY	Budapest FIR/UIR/SRR	LHCC
IRELAND	Shannon FIR/SRR	EISL
IRELAND	Shannon UIR	EISU
	Brindisi FIR	LIBB
ITALY	Milano FIR	LIMM
	Roma FIR	LIRR
	Aktyubinsk FIR	UATT
	Almaty FIR	UAAA
	Zhezkazgan FIR	UAKD
	Atyrau FIR	UATG
	Kostanay FIR	UAUU
KAZAKHSTAN	Kyzylorda FIR	UAOO
KAZAKHSTAN	Semipalatinsk FIR	UASS
	Aktau FIR	UATE
	Astana FIR	UACC
	Shymkent FIR	UAII
	Uralsk FIR	UARR

FIR Name	CCCC
Bishkek FIR	UAFM
	EVRR
Š	EYVL
	LMMM
	EHAA
	ENOR
	ENOB
	EPWW
	LPPC
	LUKK
	LRBB
	ULDD
	UHMA
•	ULAA
	URWA
	UEBB
	USHB
•	UHBB
	UIBB
	UHMG
	UESS
·	UIAA
	UESO
	UELL
	UODD
	UIII
	UMKK
<u> </u>	UWKD
	UHHH
	UHMP
	URRV
	USDD
	UWWW
•	UHMS
*	UHMN
	USRR
<u> </u>	UUYY
<u> </u>	USD
	UEST
	USTT
•	UOTT
	UWUU
	ULOL
	UHWW
	URWW
	ULWW
<u> </u>	UUYW
	UEEE
	USSS
	UNII
•	UHSS
	UEVV
Zyryanka FIR/North-	UESU
	Bishkek FIR Riga FIR/UIR Vilnius FIR/UIR Malta FIR/SRR Amsterdam FIR Norway FIR/UIR Bodø Oceanic FIR Warszawa FIR/SRR Lisboa FIR/UIR/SRR Chisinau FIR/Moldova SRR Bucuresti FIR/SRR Anderma FIR Anadyr FIR Arkhangelsk FIR Astrakhan FIR Batagay FIR/North-East Beryozovo FIR/North Blagoveshchensk FIR/Far East SRR Bratsk FIR/East Siberia SRR Chaybukha FIR Chersky FIR/North-East Siberia SRR Chita FIR/East Siberia SRR Chokurdakh FIR/North-Chulman FIR Dickson FIR Irkutsk FIR/East Siberia SRR Kaliningrad FIR Kazan FIR/Tatarstan SRR Khabarovsk FIR/Far East SRR Pevek FIR Rostov FIR/North Caucasus SRR Salekhard FIR/North Samara FIR/Torth Siberia SRR Syktyvkar FIR/Komi SRR Tarko-Sale FIR Tiksi FIR/North Turukhansk FIR Ufa FIR Velikie Luki FIR Vladivostok FIR/ Volgograd FI Vologda FIR Vorkuta FIR Vorkuta FIR Yakutsk FIR/North-East Yeenseysk FIR Yakutsk FIR/North-East Yeenseysk FIR Vorkuta FIR Vorkuta FIR Vorkuta FIR Yakutsk FIR/North-East Yeenseysk FIR Yurno-Sakhalinsk FIR Zhigansk FIR

State	FIR Name	CCCC
SERBIA & MONTENEGRO	Beograd FIR/UIR/SRR	LYBA
SLOVAKIA	Bratislava FIR/UIR	LZBB
SLOVENIA	Ljubljana FIR/UIR	LJLA
	Barcelona FIR/UIR	LECB
an i vi	Canarias FIR/UIR/SRR	GCCC
SPAIN	Madrid FIR/UIR	LECM
	Baleares SRR	LECP
SWEDEN	Sweden FIR/UIR/SRR	ESAA
SWITZERLAND	Genève FIR/UIR	LSAW
THE FORMER YUGOSLAV REPUBLIC OF	Ohrid FIR	LWOH
MACEDONIA	Skopje FIR/UIR/SRR	LWSS
TAJIKISTAN	Dushanbe FIR/SRR	UTDD
TURKEY	Ankara FIR/SRR	LTAA
TORKET	Istanbul FIR	LTBB
TURKMENISTAN	Askhabad FIR	UTAA
	Kyiv FIR/SRR	UKBV
	Kharkiv FIR/SRR	UKHV
UKRAINE	L'viv FIR/SSR	ULLV
	Odesa FIR/SRR	UKOV
	Simferopol' FIR/SRR	UKFV
	London FIR/UIR	EGTT
UNITED KINGDOM	Shanwick Oceanic Control Area/FIR	EGGX
UNITED KINGDOM	Scottish FIR/UIR	EGPX
	UK Mission Control Centre SRR	EGQP
UZBEKISTAN	Nukus FIR	UTNN
	Samarkand FIR	UTSS
	Tashkent FIR	UTTT

State	FIR Name	CCCC
AFGHANISTAN	KABUL FIR and SRR	OAKX
BAHRAIN	BAHRAIN FIR and SRR	OBBB
EGYPT	CAIRO FIR and SRR	HECC
IRAN (ISLAMIC REPUBLIC OF)	TEHRAN FIR and SRR	OIIX
IRAQ	BAGHDAD FIR and SRR	ORBS
ISRAEL	TEL AVIV FIR and SRR	LLAD
JORDAN	AMMAN FIR and SRR	OJAC
KUWAIT	KUWAIT FIR and SRR	OKAC
LEBANON	BEIRUT FIR and SRR	OLBA
OMAN	MUSCAT FIR and SRR	OOMM
SAUDI ARABIA	JEDDAH FIR and SRR	OEJD
SYRIAN ARAB REPUBLIC	DAMASCUS FIR and SRR	OSDI
UNITED ARAB EMIRATES	EMIRATES FIR and SRR	OMAE
YEMEN	SANAA FIR and SRR	OYSN

ANNEX 2 – CAR/SAM

State	FIR Name	CCCC
	Ezeiza FIR/SRR	SAEF
	Ezeiza ACC/UIR	SAEU
	Comodoro Rivadavia FIR/SRR	SAVF
ARGENTINA	Comodoro Rivadavia ACC/UIR	SAVU
	Córdoba FIR/SRR	SACF
	Córdoba ACC/UIR	SACU
	Mendoza FIR/SRR	SAMF
	Mendoza ACC/UIR	SAMV
	Resistencia FIR/SRR	SARR
	Resistencia ACC/UIR	SARU
BOLIVIA	La Paz FIR/SRR	SLLP
	Brasilia FIR/UIR/SRR	SBBS
BRAZIL	Curitiba FIR/UIR/UTA/SRR	SBCW
	Amazónica FIR/UIR/SRR	SBAZ
	Recife FIR/UIR/SRR	SBRE
	Atlántico FIR/UIR/SRR	SBAO
<u> </u>		

Appendix 3.6B				
	_			

ANNEX 2 – NAM

State	FIR Name	CCCC
	-	
	-	

ANNEX 2 – NAT

State	FIR Name	CCCC
		1

ANNEXE 3

AFI OPMET DB Catalogue Section 3:

Database Bulletins

At this moment, the common database catalogue contains only a limited list of the AFI database bulletins. For the complete lists of available bulletins of the individual database agents, please refer to the national AFI OPMET DB catalogues (for URLs: see section 5 of this document).

Structure of the tables :

- Bulletin type (FC, FT or SA)
- "AAii" bulletin identifier
- CCCC ICAO location indicators.

ANNEXE 3: AFI Bulletin Catalogue

TT	AAii	Aii CCCC of Aerodromes		
		AFI - Addis Ababa		
SA	EA31	1 HAAB HAAY HADR HDAM		
FT	EA31	HAAB HAAY HADR HDAM		
	_	AFI - Alger		
SA	AF31	DAAE DAUB DAAJ DAUO DAOV DAAP DATG DAAV DAUU DAOB DAUT DAUK		
		DAAG DABB DABC DAOO DAON DAAT DTTA HLLT HLLB		
FC	AF31	DAAE DAUB DAAJ DAUO DAOV DAAP DATG DAAV DAUU DAOB DAUT DAUK		
FT	AF31	DAAG DABB DABC DAOO DAON DAAT DTTA HLLT HLLB		
	1	AFI - Antananarivo		
SA	IO31	FMMI FIMP FMEE FMNM FMCH FMMT		
FT	IO31	FMMI FIMP FMEE FMNM FMCH FMMT		
		AFI - Brazzaville		
SA	AM31	FCBB FEFF FKKD FZAA FOOL FPST FCPP FKYS FOOG FGSL FNLU		
FT	AM31	FCBB FEFF FKKD FZAA FOOL FPST FCPP FKYS FOOG FGSL FNLU		
		AFI - Caire		
SA	AF31	HECA HEAX HELX HSSS		
FT				
		AFI - Casablanca		
SA	MC31	GMMC GMAA GMMX GMME GMTT GCLP GCTS		
FT	FT MC31 GMMC GMAA GMMX GMME GMTT GCLP GCTS			
		AFI - Dakar		
SA	AO32	GOOY GBYD GABS GFLL GLRB GQNN DIAP GUCY GQPP GVAC GGOV		
FT	AO32	GOOY GBYD GABS GFLL GLRB GQNN DIAP GUCY GQPP GVAC GGOV		
		AFI - Pretoria (Johannesburg)		
SA	AP32	FAPR FACT FADN FBSK FVHA FWLI FLLS FQMA FQBR FABL FDMS FXMM FYWH		
FT	AP32	FAPR FACT FADN FBSK FVHA FWLI FLLS FQMA FQBR FABL FDMS FXMM FYWH		
		AFI - Nairobi		
SA	AE32	HKJK HTDA HUEN HKMO HTKJ HBBA HRYR FSIA HCMM		
FT	AE32	HKJK HTDA HUEN HKMO HTKJ HBBA HRYR FSIA HCMM		
		AFI - Niamey		
SA	AO33	DRNN DGAA DBBB DNKN DNMM DXXX FTTJ DFFDY		
FT	AO33	DRNN DGAA DBBB DNKN DNMM DXXX FTTJ DFFDY		

INTERNATIONAL CIVIL AVIATION ORGANIZATION



AFRICA AND INDIAN OCEAN (AFI) REGIONAL SIGMET GUIDE

NINTHEDITION — SEPTEMBER 2007

Amendment 2- June 2011

The designations employed and the presentation of the material in this publication do not imply the expression of any opinion whatsoever on the part of ICAO concerning the legal status of any country, territory, city or area or of its authorities, or concerning the delimitation of its frontiers or boundaries.

RECORD OF AMENDMENTS AND CORRIGENDA

	Amendments					
No.	Date of issue	Date entered	Entered by			
1	31/05/2010	07/06/2010	RO/MET			
2	2/06/2011	30/06/2011	ROMET			

	Corrigenda					
No.	Date of issue	Date entered	Entered by			
1	28/10/2008	27/10/2008	RO/MET			

TABLE OF CONTENTS

1.	INTR	ODUCTION	5
2.	RESP	ONSIBILITIES AND COORDINATION	6
2.1		General	6
2.2		Meteorological Watch Office - responsibilities and procedures related t	o SIGMET 6
2.3		Responsibilities of ATS units	8
2.4		Responsibilities of pilots	9
2.5		Coordination between MWOs and the TCACs and VAACs	9
3.	PROC	CEDURES FOR PREPARATION OF SIGMET INFORMATION	10
3.1		General	10
3.2		Types of SIGMET	10
3.3		Structure of the SIGMET message	10
3.4.3 3.4.2 3.4.3 3.4.4 3.4.5 3.4.6	2 3 4 5	Format of SIGMET	1112 henomena other1316
3.5	•	Dissemination	
APPEN	NDIX A:	Meteorological Watch Offices	22
APPEN	NDIX B:	Tropical Cyclone Advisory Centres	26
APPEN	NDIX C:	Volcanic Ash Advisory Centres	28
APPEN	NDIX D:	List of the Abbreviations and Code Words Used in SIGMET	30
APPEN	NDIX E:	Meteorological Phenomena to be Reported by SIGMET	32
APPEN	NDIX F:	Standard for Reporting Geographical Coordinates in SIGMET	33
APPEN	NDIX G:	Examples	34
APPEN	NDIX H:	WMO Headings for SIGMET Bulletins Used by AFI Meteorological W (MWO)	
APPEN	NDIX H1:	OPERATIONAL UNITS	37
APPEN	NDIX I:	WMO Headings for Tropical Cyclone and Volcanic Ash Advisory Bull FV) Used by AFI TCAC And VAAC	
APPEN	NDIX J A	FI SIGMET Test Procedures	43

1. INTRODUCTION

- 1.1 The main purpose of this document is to provide guidance for standardization and harmonization of the procedures and formats related to the aeronautical meteorological warnings for hazardous en-route meteorological phenomena, known as SIGMET information. The guidance is complementary to the Annex 3 standards and recommended practices regarding SIGMET and to the SIGMET related provisions of the AFI Basic ANP and FASID, ICAO **Doc 7474**.
- 1.2 ICAO provisions concerning the issuance and dissemination of SIGMET information are contained in:
 - **Annex 3** *Meteorological Service for International Air Navigation*, Part I, Chapter 3, 3.4 3.7, Chapter 7, 7.1, and Part II, Appendix 6;
 - **AFI Basic ANP**, Part I and VI, and **AFIFASID** Table MET 1B, MET 3A and MET 3B;
 - **Annex 11** Air Traffic Services, Chapter 4, 4.2.1 and Chapter 7, 7.1;
 - PANS Air Traffic Management, **Doc 4444**, Chapter 9, 9.1.3.2;
 - Regional Supplementary Procedures, **Doc 7030**, Part 1, 8.2.

Additional guidance on the SIGMET procedures is contained in the *Manual of Aeronautical Meteorological Practice* (**Doc 8896**), and the *Manual on Coordination between Air Traffic Services*, *Aeronautical Information Services and Aeronautical Meteorological Services* (**Doc 9377**).

- 1.3 The SIGMET Guide is intended mainly to assist the MWOs in the ICAO African and Indian Ocean (AFIAFI) Region in preparing and disseminating SIGMET information. It provides detailed information on the format of SIGMET messages as specified by Annex 3. The explanations of the format are accompanied by examples based on region-specific meteorological phenomena. The guide also provides information regarding the necessary coordination between the MWOs, the ATS units and the pilots, and their respective responsibilities.
- 1.4 This document was prepared by the ICAO AFI and ESAF Regional Offices. It is reviewed and updated regularly in order to be kept in line with the relevant ICAO SARPs and regional procedures. This current version incorporates the changes to SIGMET-related provisions included in Amendment 74 to Annex 3 which was approved by ICAO Council on 21 February 2007.

2. RESPONSIBILITIES AND COORDINATION

2.1 General

- 2.1.1 SIGMET is warning information, hence it is of highest priority among other types of meteorological information provided to the aviation users. The primary purpose of SIGMET is for inflight service, which requires timely transmission of the SIGMET messages to pilots by the ATS units and/or through VOLMET and D-VOLMET.
- 2.1.2 Airlines are the main users of the SIGMET information. They contribute to the effectiveness of the SIGMET service through issuance of special air-reports reported by pilots to the ATS units. Special air-reports are among the most valuable sources of information for the Meteorological Watch Offices (MWO) in the preparation of SIGMET. The ATS units receiving special air-reports should forward them to the associated MWOs without delay.
- 2.1.3 In view of the foregoing, it should be well understood that the effectiveness of the SIGMET service depends strongly on the level of collaboration between the MWOs, ATS units and pilots. That is why, close coordination between these parties, as well as mutual understanding of their needs and responsibilities, are essential for the successful implementation of the SIGMET service.
- 2.1.4 For the special cases of SIGMET for volcanic ash and tropical cyclones, the MWOs are provided with advisories from the volcanic ash advisory centres (VAAC), and tropical cyclone advisory centres (TCAC) designated in the Regional ANP.
- 2.1.5 Another use of SIGMET is for the flight planning. This requires global dissemination of SIGMET through the international OPMET data banks and the satellite broadcasts: ISCS and SADIS. SIGMET should also be distributed to the World Area Forecast Centres (WAFC) London and Washington for use in the preparation of the significant weather (SIGWX) forecasts.
- 2.1.6 In the next paragraphs, the main responsibilities and coordination links, related to the provision of SIGMET information, are described.

2.2 Meteorological Watch Office - responsibilities and procedures related to SIGMET

- 2.2.1 SIGMET information should be issued by the meteorological watch offices (MWO) in order to provide timely warning for occurrence or expected occurrence of specified en-route weather phenomena, affecting the safety of the flight operations in the MWO's area of responsibility (AOR). SIGMET provides information concerning the location, extent, intensity and expected evolution of the specified phenomena.
- 2.2.2 Information about the provision of SIGMET service, including details on the designated MWO(s), should be included in the State's Aeronautical Information Publication (AIP) as specified in Annex 15, Aeronautical Information Service, Appendix 1, GEN 3.5.8.
- 2.2.3 All designated MWOs in the AFI Region are listed in Appendix A to this Guide extracted from the FASID AFI Table MET 1B. The MWOs situated outside of the AFI Region are in italic.
- 2.2.4 If, for some reason, a State is not able to meet its obligations for establishing MWO(s) and for provision of SIGMET for the FIR(s) or control area(s) the State is providing air traffic services, arrangements should be made between the meteorological authorities of the States concerned, that another

MWOtakes over these responsibilities for certain period of time. Such delegation of responsibilities should be notified by a NOTAM and a letter to the ICAO Regional Office.

- 2.2.5 Since the MWO is normally not a separate administrative unit, but part of the functions of an aerodrome meteorological office or other meteorological office, the meteorological authority concerned should ensure that the MWO obligations and responsibilities are clearly defined and assigned to the unit designated to serve as MWO. Corresponding operational procedures should be established and the meteorological staff should be trained accordingly.
- 2.2.6 In preparing SIGMET information MWOs should follow strictly the format determined in Annex 3 (detailed format description is provided in Appendix 6, Table A6-1 of Annex 3). SIGMET should be issued only for those weather phenomena listed in Annex 3 and only when specified criteria for their intensity and spatial extent are met.

Note: MWOs should not issue SIGMET for weather phenomena of lower intensity or such of transient nature or smaller scale, which do not affect significantly the flight safety and their transmission to users may lead to unnecessary precautionary measures.

- 2.2.7 The MWOs should be adequately equipped in order to be able to identify, analyze and forecast (to the extent required) those phenomena for which SIGMET is required. The MWO should make use of all available sources of information, such as special air-reports, information from meteorological satellites and weather radars.
- 2.2.8 On receipt of a special air-report from the associated ACC or FIC, the MWO should:
 - a) issue SIGMET information based on the special-air report; or
 - b) send the special air-report for on-ward transmission in case that the issuance of SIGMET information is not warranted (e.g., the phenomenon concerned is of transient nature).
- 2.2.9 Appropriate telecommunication means should be available at the MWO in order to ensure timely dissemination of SIGMET according to a dissemination scheme, which should include transmission to:
 - Local ATS users;
 - Aeronautical MET offices within its AOR, where SIGMET is required for briefing and/or flight documentation;
 - Other MWOs concerned (it should be ensured that SIGMET is sent to all MWOs whose AORs are, at least partly, within the 1800 km (1000 NM) range from the observed phenomenon);
 - Centres designated for transmission of VOLMET or D-VOLMET where SIGMET is required for those transmissions;
 - Responsible AMBEX centre and Regional OPMET Data Bank (it should be arranged that through the AMBEX scheme SIGMETs are sent to the designated OPMET data banks in the other ICAO regions, to the WAFCs and to the SADIS and ISCS providers);

- Responsible TCAC or VAAC according to FASID Tables MET 3A and MET 3B.
- 2.2.10 In issuing SIGMET for tropical cyclones or volcanic ash, the MWOs should include as appropriate the advisory information received from the responsible TCAC or VAAC. In addition to the information received from the TCAC and VAAC the MWOs may use the available complementary information from other reliable sources. In such a case the responsibility for this additional information would lie completely on the MWO concerned.

2.3 Responsibilities of ATS units

- 2.3.1 Close coordination should be established between the MWO and the corresponding ATS unit (ACC or FIC) and arrangements should be in place to ensure:
 - receipt without delay and display at the relevant ATS units of SIGMET issued by the associated MWO;
 - receipt and display at the ATS unit of SIGMETs issued by MWOs responsible for the adjacent FIRs/ACCs if these SIGMETs are required according to para2.3.4 below, (within 1800 km (1000 NM) range from the observed phenomenon); and
 - transmission without delay by the ATS unit of special air-reports received through voice communication to the associated MWO.
- 2.3.2 SIGMET information should be transmitted to aircraft with the least possible delay on the initiative of the responsible ATS unit, by the preferred method of direct transmission followed by acknowledgement or by a general call when the number of aircraft would render the preferred method impracticable.
- 2.3.3 SIGMET information transmitted to aircraft-in-flight should cover a portion of the route up to two hours flying time ahead of the aircraft. SIGMET should be transmitted only during the time corresponding to their period of validity (p. 3.4.2.3 refers).
- 2.3.4 Air traffic controllers should ascertain whether any of the currently valid SIGMETs may affect any of the aircraft they are controlling, either within or outside the FIR/CTA boundary, up to a distance of 1000 NM (1800 KM), which corresponds to two hours flying time ahead of the current position of the aircraft. If this is the case, the controllers should at their own initiative transmit the SIGMET promptly to the aircraft-in-flight likely to be affected. If necessary, the controller should pass to the aircraft available SIGMETs issued for the adjacent FIR/CTA, which the aircraft will be entering, if relevant to the expected flight route.
- 2.3.5 The ATS units concerned should also transmit to aircraft-in-flight the special air reports received, for which SIGMET has not been issued. Once a SIGMET for the weather phenomenon reported in the special air report is made available this obligation of the ATS unit expires.

2.4 Responsibilities of pilots

- 2.4.1 Timely issuance of SIGMET information is largely dependant on the prompt receipt by MWOs of special air-reports. That is why, it is essential that pilots prepare and transmit such reports to the ATS units whenever any of the specified en-route conditions are encountered or observed.
- 2.4.2 It should be emphasized that, even when automatic dependent surveillance (ADS) is being used for routine air-reports, pilots should continue to make special air-reports.

2.5 Coordination between MWOs and the TCACs and VAACs

- 2.5.1 Amongst the phenomena for which SIGMET information is required, the volcanic ash clouds and tropical cyclones are of particular importance for the planning of long-haul flights.
- 2.5.2 Since the identification, analysis and forecasting of volcanic ash and tropical cyclones requires considerable technical and human resource, normally not available at each MWO, the Volcanic Ash Advisory Centres (VAAC) and Tropical Cyclone Advisory Centres (TCAC) have been designated to provided VA and TC advisories to the users and assist the MWOs in the preparation of the forecast part of the SIGMETs for those phenomena. Close coordination should be established between the MWO and its responsible TCAC and/or VAAC.
- 2.5.3 Information regarding the VAACs and TCACs serving the AFIRegionwith their corresponding areas of responsibility and lists of MWOs and ACCs to which advisories are to be sent is provided in FASID Tables MET 3A and MET 3B of the AFIFASID. These tables are reproduced in Appendix B and Appendix C to this Guide.
- 2.5.4 TC and VA advisories are required for global exchange through the satellite distribution systems, SADIS and ISCS. They are used by the operators during the preflight planning. Nevertheless, it should be emphasized that SIGMET information is still of higher operational status and is required especially for in-flight re-planning. SIGMETs should be transmitted to aircraft-in-flight through voice communication or VOLMET or D-VOLMET thus providing vital information for making in-flight decisions regarding large-scale route deviations due to volcanic ash clouds or tropical cyclones.

3. PROCEDURES FOR PREPARATION OF SIGMET INFORMATION

3.1 General

- 3.1.1 SIGMET information is prepared in abbreviated plain language using approved ICAO abbreviations, a limited number of non-abbreviated words, geographical names and numerical values of self-explanatory nature. All abbreviations and words to be used in SIGMET are given in Appendix D.
- 3.1.2 The increasing use of automated systems for handling the MET information by the aviation users makes it essential that all types of OPMET information, including SIGMET, are prepared and transmitted in the prescribed standardized formats. Therefore, the structure and format of the SIGMET message, as specified in Annex 3, Part II, Appendix 6, which provides detailed information regarding the content and order of elements in the SIGMET message, should be followed strictly by the MWOs.
- 3.1.3 SIGMET is intended for transmission to aircraft in flight either by ATC or by VOLMET or D-VOLMET. Therefore, SIGMET messages should be kept conciseand clear without additional descriptive text other than the prescribed in Annex 3.
- 3.1.4 After the issuance of a SIGMET the MWO should maintain watch over the evolution of the phenomenon for which the SIGMET has been issued and issue updated SIGMET when necessary. The TC and VA SIGMET should be updated at least every 6 hours.
- 3.1.5 SIGMET should be promptly cancelled when the phenomenon is no longer occurring or no longer expected to occur in the MWO's area of responsibility. The SIGMET is understood to cancel itself automatically at the end of its validity period. If the phenomenon persists a new SIGMET message for a further period of validity should be issued.

3.2 Types of SIGMET

- 3.2.1 Although Annex 3 provides one general SIGMET format, which encompasses all weather phenomena, it is convenient when describing the structure and format of the messages to distinguish between three types of SIGMET, as follows:
 - SIGMET for en-route weather phenomena other than VA and TC (this includes: TS, CB, TURB, ICE, MTW, DS and SS); this SIGMET will be referred as WS SIGMET:
 - SIGMET for volcanic ash, which will hereafter be denoted as VA SIGMET or WV SIGMET; and
 - SIGMET for tropical cyclones, which will hereafter be denoted as TC SIGMET or WC SIGMET.
- 3.2.2 The three types of SIGMET can be identified by the data type designator included in the WMO abbreviated heading of the SIGMET message, as explained below.

3.3 Structure of the SIGMET message

- 3.3.1 A SIGMET message consists of:
 - **WMO heading** all SIGMETs are preceded by an appropriate WMO heading;

- *First line*, containing location indicators of the respective ATS unit and MWO, sequential number and period of validity;
- **SIGMET main body**, containing information concerning the observed or forecast weather phenomenon for which the SIGMET is issued together with its expected evolution within the period of validity;
- 3.3.2 The first two parts of the SIGMET message are common for all types of SIGMET. The format and content of the third part is different; that is why, in the following paragraphs the meteorological part of the SIGMET message is described separately for the three types of SIGMET.

3.4 Format of SIGMET

Note: In the following text, square brackets - [] - are used to indicate an optional or conditional element, and angled brackets - <> - for symbolic representation of a variable element, which in a real SIGMET accepts concrete numerical value.

3.4.1 WMO Header

T₁T₂A₁A₂ii CCCC YYGGgg [CCx]

3.4.1.1 The group $T_1T_2A_1A_2ii$ is the bulletin identification for the SIGMET message. It is constructed in the following way:

T_1T_2	Data type designator	WS – for SIGMET for meteorological phenomena other than volcanic ash cloud or tropical cyclone
		WC – for SIGMET for tropical cyclone
		WV – for SIGMET for volcanic ash
A_1A_2	Country or territory	Assigned according to Table C1, Part II of Manual on the Global
	designators	Telecommunication System, Vol I – Global Aspects (WMO - No.
		386)
ii	Bulletin number	Assigned on national level according to p 2.3.2.2, Part II of
		Manual on the Global Telecommunication System, Vol I – Global
		Aspects (WMO - No. 386)

- 3.4.1.2 **CCCC** is the ICAO location indicator of the communication centre disseminating the message (could be the same as the MWO location indicator).
- 3.4.1.3 **YYGGgg** is the date/time group, where YY is the date and GGgg is the time of transmission of the SIGMET in hours and minutes UTC (normally this time is assigned by the disseminating (AFTN) centre).
- 3.4.1.4 The group **CCx** should be used only when issuing a correction to a SIGMET which had already been transmitted. The third letter "x" takes the value A for the first correction, B for the second correction, etc.

Examples:

WSSG31 GOOY121200 WVCV31 GVAC 010230 WCGG31FCBB 100600 CCA

3.4.2 First line of SIGMET

CCCC SIGMET [nn]n VALID YYGGgg/YYGGgg CCCC-

3.4.2.1 The meaning of the groups in the first line of the SIGMET is as follows:

CCCC	ICAO location indicator of the ATS unit serving the FIR or CTA to which the
	SIGMET refers
SIGMET	Message identifier
[nn]n	Daily sequence number (see p.3.4.2.2)
VALID	Period of validity indicator
YYGGgg/YYGGgg	Validity period of the SIGMET given by date/time group of the beginning and
	date/time group of the end of the period (see p.3.4.2.3)
CCCC	ICAO location indicator of the issuing MWO
-	hyphen to separate the preamble from the text

- 3.4.2.2 The numbering of SIGMETs starts every day at 0001 UTC. The sequence number should consist of up to three symbols and may be a combination of letters and numbers, such as:
 - 1, 2, ...
 - 01, 02, ...
 - A01, A02, ...

Examples:

GOOO SIGMET 2 VALID 121100/121700 GOOY-DGACSIGMET A04 VALID 202230/210430 DGAA-

- Note 1: No other combinations should be used, like "CHARLIE 05" or "NR7".
- Note 2: Correct numbering of SIGMET is very important since the number is used for reference in communication between ATC and pilots and in VOLMET and D-VOLMET.
- 3.4.2.3 The following considerations should be taken into account when determining the validity period:
 - The period of validity of a WS SIGMET should not be more than 4 hours;
 - The period of validity of a WC or WV SIGMET should not be more than 6 hours;
 - In case of a SIGMET for an observed phenomenon, the filing time (date/time group in the WMO header) should be the same or very close to the time in the date/time group indicating the start of the SIGMET validity period;
 - When the SIGMET is issued for a forecast phenomenon:
 - o the beginning of validity period should be the time of the expected commencement (occurrence) of the phenomenon in the MWO area of responsibility;
 - o the time of issuance of the SIGMET should not be more than 4 hours before the start of validity period (i.e., expected time of occurrence of the phenomenon); for TC and VA SIGMET the lead time should be up to 12 hours.
- 3.4.2.4 The period of validity is that period during which the SIGMET information is valid for transmission to aircraft in flight.

Examples:

1. SIGMET for an observed phenomenon:

WSNI31 DNKN241120 DNKKSIGMET 3 VALID 241120/241500 DNKN-

2. SIGMET for a forecast phenomenon (expected time of occurrence 1530)

WSCG31 FCBB 311130 FCBBSIGMET 1 VALID 1530/1930 FCCC-

3.4.3 Format of the meteorological part of SIGMET messages for weather phenomena other than TC and VA

3.4.3.1 The meteorological part of a SIGMET for weather phenomena consists of seven elements as shown in the table below.

Start of the second line of the message

1	2	3	4	5
Name of the FIR/UIR or CTA	Description of the phenomenon	Observed or forecast	Location	Level
<cccc><n ame> FIR [CTA]</n </cccc>	<phenomenon></phenomenon>	OBS [AT <gggg>Z] FCST OBS [AT <gggg>Z] AND FCST</gggg></gggg>	Geographical location of the phenomenon given by coordinates, or geographical objects, or location indicators	FL <nnn> or FL<nnn nnn=""> or [TOP [ABV or BLW]] FL<nnn></nnn></nnn></nnn>

6	7
Movement or expected movement	Changes in intensity
MOV <direction, speed>KMH[KT] or STNR</direction, 	INTSF or WKN or NC

3.4.3.1.1 Name of the FIR/UIR or CTA(Column 1)

CCCC <name> FIR[/UIR]

or

CCCC <name> CTA

The ICAO location indicator and the name of the FIR/CTA is given followed by the appropriate abbreviation: FIR, FIR/UIR or CTA.

Examples:

DRRRNIAMEYFIR

3.4.3.1.2 Phenomenon(*Column 2*)

The phenomenon description consists of a qualifier and a phenomenon abbreviation. SIGMET should be issued only for the following phenomena:

at cruising levels (irrespective of altitude):

- thunderstorms (TS) if they are OBSC, EMBD, FRQ or SQL with or without hail:
- turbulence (TURB) only SEV
- icing (ICE) only SEV with or without FZRA
- mountain waves (MTW) only SEV
- dust storm (DS) only HVY
- sand storm (SS) only HVY
- radioactive cloud RDOACT CLD

The appropriate abbreviations and combinations, and their meaning are given in Appendix E.

3.4.3.1.3 <u>Indication whether the phenomenon is observed or forecast</u>(*Column 3*)

OBS [AT <GGgg>Z] or FCST

The indication whether the phenomenon is observed or forecast is given by using the abbreviations OBS or FCST. OBS is followed by anoptionaltime group in the form AT GGggZ, where GGgg is the time of the observation in hours and minutes UTC. If the exact time of the observation is not known the time is not included. When FCST is used, it is assumed that the time of occurrence or commencement of the phenomenon coincides with the beginning of the period of validity included in the first line of the SIGMET.

Examples:

OBS AT 0140Z FCST

3.4.3.1.4 <u>Location of the phenomenon</u>(*Column 4*)

The location of the phenomenon is given with reference to geographical coordinates (latitude and longitude) or with reference to geographical features well known internationally. The MWOs should try to be as specific as possible in reporting the location of the phenomenon and, at the same time, to avoid overwhelming geographical information, which may be difficult to process or perceive.

The following are the most common ways to describe the location of the phenomenon:

- Indication of a part of the FIR with reference to latitude: N OF or S OF <Nnn[nn]> or <Snn[nn]>
- Indication of a part of the FIR with reference to longitude:

E OF or W OF <Ennn[nn]> or <Wnnn[nn]>

- Indication of a part of the FIR with reference to latitude and longitude:
 - any combination of the above two cases;
- with reference to a location with ICAO location abbreviation CCCC (normally, this should be the case of SIGMET based on special air-report in which the reported phenomenon is given with reference to an airport or another object with ICAO location indicator CCCC);
- with reference to geographical features well known internationally.

More details on reporting the location of the phenomenon are given in Appendix 6 to Annex 3 and in Appendix F to this Guide.

3.4.3.1.5 Flight level and extent(Column 5)

FL<nnn>
or FL<nnn/nnn>
or TOP FL<nnn>
or [TOP] ABVFL<nnn>
or [TOP] BLWFL<nnn>

The location or extent of the phenomenon in the vertical is given by one or more of the above abbreviations, as follows:

- reporting single level FL<nnn>
- reporting a layer **FL<nnn/nnn>**, where the lower level is reported first; this is used particularly in reporting turbulence and icing;
- reporting a level or layer with reference to one FL using ABV or BLW
- reporting the level of the tops of the TS clouds using the abbreviation TOP.

Examples:

EMBD TS ... TOP ABV FL340 SEV TURB ... FL180/210 SEV ICE ... BLW FL150 SEV MTW ... FL090

3.4.3.1.6 Movement(*Column 6*)

MOV <direction><speed>KMH[KT]
or
STNR

Direction of movement is given with reference to one of the eight points of compass. Speed is given in KMH or KT. The abbreviation STNR is used if no significant movement is expected.

Examples:

MOV NW 30KMH MOV E 25KT

3.4.3.1.7 <u>Expected changes in intensity</u>(*Column 7*)

The expected evolution of the phenomenon's intensity is indicated by one of the following abbreviations:

INTSF – intensifying WKN – weakening NC – no change

3.4.4 Structure of the meteorological part of VA SIGMET

3.4.4.1 The general structure of the meteorological part of the SIGMET message is given in the table below:

Start of the second line of the message

1		2			3	
	Phe Volcano		Volcano		Volcanic ash cloud	
FIR/UIR or CTA	nome non	Name		Location	observed or forecast	
<cccc><name> FIR [/UIR][CTA]</name></cccc>	VA	[ERUPTION] <name>]</name>	[MT	[LOC <lat,lon>]</lat,lon>	VA CLD OBS AT <gggg>Z VA CLD FCST</gggg>	

	5		
	Evenanted mayamant		
Vertical	Expected movement		
FL <nnn nnn=""></nnn>	[APRX <nnn> KM[NM] BY <nnn> KM[NM]]</nnn></nnn>	[<lat,lon> - <lat,lon>]</lat,lon></lat,lon>	MOV <direction><speed></speed></direction>

6					
Volcanic ash cloud forecast at the end of the period of validity					
FCST time Position					
FCST <gggg>Z</gggg>	VA CLD APRX < lat,lon> - < lat,lon>				

3.4.4.2 Name and location of the volcano and/or indicator for VA cloud(Column 2)

VA [ERUPTION] [MT <name>] [LOC <lat,lon>] VA CLD or VA CLD

- 3.4.4.2.1 The description of the volcano injecting volcanic ash consists of the following elements:
 - starts with the abbreviation **VA** volcanic ash;
 - the word **ERUPTION** is used when the SIGMET is issued for a known volcanic eruption;
 - geographical/location information:

- i. if the name of the volcano is known, it is given by the abbreviation **MT** mountain, followed by the name;
 - e.g., MT RABAUL
- ii. location of the volcano is given by the abbreviation LOC location, followed by the latitude and longitude in degrees and minutes; e.g., LOC N3520 E09040
- this section of the message ends with the abbreviation **VA CLD** volcanic ash cloud.
- 3.4.4.2.2 If the FIR is affected by a VA cloud with no information about the volcanic eruption which generated the cloud, only the abbreviation **VA CLD** should be included in the SIGMET.
- 3.4.4.3 <u>Time of observation or indication of forecast</u>(*Column 3*)

VA CLD OBS AT <GGgg>Z or VA CLD FCST

The time of observation is taken from the source of the observation – satellite image, special air- report, report from a ground volcano logical station, etc. If the VA cloud is not yet observed over the FIR but the volcanic ash advisory received from the responsible VAAC indicates that the cloud is going to affect the FIR within the next 12 hrs, SIGMET should be issued, according to paragraph 2.4 above, and the abbreviation VA CLD FCST should be used.

Examples:

VA CLD OBS AT 0100Z VA CLD FCST

3.4.4.4 Level and extent of the volcanic ash cloud(*Column 4*)

FL<nnn/nnn> [APRX <nnn>KM BY <nnn>KM] [<P1(lat,lon) - P2(lat,lon) - ... >] or FL<nnn/nnn> [APRX <nnn>NM BY <nnn>NM] [<P1(lat,lon) - P2(lat,lon) - ... >]

THE A PART OF THE	T1. 1
FL <nnn nnn=""></nnn>	The layer of the atmosphere where the VA cloud is situated,
	given by two flight levels from the lower to the upper
	boundary of the cloud
[APRX <nnn>KM BY <nnn>KM] or</nnn></nnn>	Approximate horizontal extent of the VA cloud in KM or
[APRX <nnn>NM BY <nnn>NM]</nnn></nnn>	NM
[<p1(lat,lon) -="" p2(lat,lon)="">]</p1(lat,lon)>	Approximate description of the VA cloud by a number of
	points given with their geographical coordinates ¹ ; the points
	should be separated by hyphen

If the VA cloud spreads over more than one FIR, separate SIGMETs should be issued by all MWOs whose FIRs are affected. In such a case, the description of the volcanic ash cloud by each MWO should encompass the part of the cloud, which lies over the MWO's area of responsibility. The MWOs should try and keep the description of the volcanic ash clouds consistent by checking the SIGMET messages received from the neighbouring MWOs.

¹ The format of geographical coordinates reporting in SIGMET is given in Appendix E.

Examples:

FL100/180 APRX 10KM BY 50KM N0100 E09530 – N1215 E11045 FL 150/210 S0530 E09300 – N0100 E09530 – N1215 E11045

3.4.4.5 Movement or expected movement of the VA cloud(*Column 5*)

MOV < direction > < speed > KMH[KT]

or

STNR

The direction of movement is given by the abbreviation MOV – moving, followed by one of the eight points of compass: N, NE, E, SE, S, SW, W, NW. The speed of movement is given in KMH or KT.

Examples:

MOV E 35KMH MOV SW 20KT STNR

3.4.4.6 <u>Forecast position of the VA cloud at the end of the validity period of the SIGMET message(Column 6)</u>

FCST <GGgg>Z VA CLD APRX <P1(lat,lon) - P2(lat,lon) - ... >

- 3.4.4.6.1 The **GGggZ** group should indicate the end of validity period given in the first line of the SIGMET message. The description of the expected position of the volcanic ash cloud is given by a number of points forming a simplified geometrical approximation of the cloud.
- 3.4.4.6.2 In describing the VA cloud up to four different layers can be used, indicated by flight levels in the form FL<nnn/nnn>. The use of more than one level is necessary when the wind direction distribution with height determines that the cloud is spread horizontally into different directions at different height layers.
- 3.4.5 Structure of the meteorological part of TC SIGMET
- 3.4.5.1 The general structure of the meteorological part of the TC SIGMET is given in the table below:

Start of the second line of the message

1	2	3	4			
		Observed or forecast Time Location of TC centre		Observed or forecast		
FIR/UIR or CTA	TC name			Extent		
<cccc><name> FIR [/UIR][CTA]</name></cccc>	TC <name></name>	OBS AT <gggg>Z [FCST]</gggg>	<lat,lon></lat,lon>	CB TOP [ABV or BLW] FL <nnn> WI <nnn>KM[NM] OF CENTRE</nnn></nnn>		

5	6	7
Expected movement	Intensity change	Forecast of the centre position at the end of the validity period
MOV <direction><speed>KMH[KT] or STNR</speed></direction>	INTSF or WKN or NC	FCST <gggg>Z TC CENTRE <lat,lon></lat,lon></gggg>

3.4.5.2 <u>Name of the tropical cyclone</u>(*Column 2*)

TC <name>

The description of the tropical cyclone consists of the abbreviation TC followed by the international name of the tropical cyclone given by the corresponding WMO RSMC.

Examples:

TC GLORIA TC 04B

3.4.5.3 <u>Time of observation or indication of forecast</u>(*Column 3.1*)

OBS AT <GGgg>Z

or

FCST

The time in UTC is given in hours and minutes, followed by the indicator Z. Normally, time is taken from own observations or from a TC advisory received from the responsible TCAC. If the TC is not yet observed in the FIR but the tropical cyclone advisory received from the responsible TCAC, or any other TC forecast used by the MWO, indicates that the TC is going to affect the FIR within the next 12 hrs, SIGMET should be issued, according to paragraph 2.4 above, and the abbreviation FCST should be used.

Examples:

OBS AT 2330

3.4.5.4 <u>Location of the TC centre</u>(*Column 3.2*)

<location>

The location of the TC centre is given by its lat,lon coordinates in degrees and minutes.

Examples:

N1535 E14230

3.4.5.5 Vertical and horizontal extent of the CB cloud formation around TC centre (Column 4)

CB TOP [ABV or BLW] <FLnnn> WI <nnnKM or nnnNM> OF CENTRE

Examples:

CB TOP ABV FL450 WI 200NM OF CENTRE CB TOP FL500 WI 250KM OF CENTRE

3.4.5.6 <u>Movement or expected movement</u>(*Column 5*)

MOV <direction><speed>KMH[KT]

or

STNR

Direction of movement is given with reference to one of the eight points of compass. Speed is given in KMH or KT. The abbreviation STNR is used if no significant movement is expected.

Examples:

MOV NW 30KMH MOV E 25KT

3.4.5.7 Intensity change(*Column 6*)

The expected change of the intensity of the tropical cyclone is indicated by one of the following abbreviations:

INTSF – intensifying WKN – weakening NC – no change

3.4.5.8 Forecast location of the TC centre at the end of the validity period of the SIGMET message(Column 7)

FCST <GGgg>Z TC CENTRE <location>

Normally, the time given by GGggZ should be the same as the end of validity period indicated in the first line of the SIGMET message. Since the period of validity is up to 6 hours (normally, 6 hours), this is a 6-hour forecast of the position of the TC centre.

The location of the TC centre is given by its lat, lon coordinates following the general rules of reporting lat, lon information provided in Appendix F to this Guide.

Examples:

FCST 1200Z TC CENTRE N1430 E12800

3.4.6 Cancellation of SIGMET

3.4.6.1 If during the validity period of a SIGMET the phenomenon for which the SIGMET had been issued is no longer occurring or no longer expected, the SIGMET should be cancelled by the issuing MWO. The cancellation is done by issuing same type of SIGMET with the following structure:

- WMO heading with the same data type designator;
- First line that contains as period of validity the remaining time of the original period of validity;
- Second line, which contains the name of the FIR or CTA, the combination CNL SIGMET, followed by the sequential number of the original SIGMET and its validity period.

Examples:

1. WS SIGMET:

WSZR31 FZAA 101200 FZAA SIGMET 5 VALID 101200/101600 FZAA-FZAA FIR KINSHASA...

Cancellation of WS SIGMET:

WSZR31 FZAA 101430 FZAA SIGMET 6 VALID 101430/101600 FZAA-FZAA FIR KINSHASACNL SIGMET 5 101200/101600=

2. VA SIGMET

WVCG31 FCBB 131518 FCCC SIGMET 03 VALID 131515/132115 FCBB-FCCC FIR BRAZZAVILLE...

Cancellation of a VASIGMET:

WVCG31 FCBB 132000 FCCC SIGMET 04 VALID 132000/132115 FCBB-FCCCFIR BRAZZAVILLE CNL SIGMET 03 13151500/132115=

or, in case that the volcanic ash cloud moves to an adjacent FIR:

WSZR31 FZAA 132000 FZAA SIGMET 04 VALID 132000/132115 FZAA -

FZAA FIR KINSHASACNL SIGMET 03 13151500/132115 VA MOV TO YUDO FIR=

3.5 Dissemination

- 3.5.1 SIGMET information is part of the operational meteorological (OPMET) information. According to Annex 3 the telecommunication facilities used for the exchange of the operational meteorological information should be the aeronautical fixed service (AFS).
- 3.5.2 The AFS consists of a terrestrial segment, AFTN or ATN (AMHS), and a satellite segment which comprises the SADIS and ISCS satellite broadcasts provided by the UK and the USA respectively.
- 3.5.3 Currently, AFTN links should be used by the MWOs to send the SIGMET, as follows:
 - to the adjacent MWOs and ACCs* using direct AFTN addressing;
 - When required for VOLMET or D-VOLMET, SIGMET should be sent to the relevant centre providing the VOLMET service;
 - SIGMET should be sent to all regional OPMET Data Banks (RODB);
 - It should be arranged that SIGMET is relayed to the SADIS and ISCS providers for satellite dissemination, as well as to the WAFCs London and Washington, either through the AMBEX scheme, or directly by the issuing MWO;
 - SIGMET for volcanic ash should be disseminated to the responsible VAAC.
- 3.5.4 Through SADIS and ISCS, SIGMET is disseminated to all authorised users . In this way, SIGMET is available on a global basis, meeting the aeronautical requirements.

*Note: For this dissemination it is required that SIGMET is available at the ACCs for transmission to aircraft in flight for the route ahead up to a distance corresponding to two hours flying time.

September 2007 Amend1/2010

APPENDIX A: Meteorological Watch Offices

EXPLANATION OF THE TABLE

Column

- 1. Location of the meteorological watch office (MWO)
- 2. ICAO location indicator, assigned to the MWO
- Name of the FIR, UIR and/or search and rescue region (SRR) served by the MWO
- 4 ICAO location indicator assigned to the ATS unit serving the FIR, UIR and/or SRR
- 5 X if the MWO in column 2 issues VA SIGMET
- 6 X if the MWO in column 2 issues TC SIGMET
- 7 Remarks

Note: MWOs in italics are situated outside the AFI Region.

MINO I	ICAO	Area served			SME T	Domonko
MWO Location	loc. ind.	Name	ICAO loc. ind.	V A	тс	Remarks
1	2	3	4	5	6	7
ALGERIA						
ALGER/Baraki1	DAAL	Alger FIR/SRR	DAAA	X		
ANGOLA	•			-		
LUANDA/4 de Fevereiro	FNLU	Luanda FIR/SRR	FNAN	X		
BOTSWANA						
GABORONE/Sir SeretseKhamaIntl	FBSK	Gaborone FIR/SRR	FBGR	X	X	
BURUNDI						
BUJUMBURA/Bujumbura	HBBA	Bujumbura FIR	HBBA	X		
CANARYISLANDS (Spain)	<u>. </u>		<u> </u>			
GRAN CANARIA/Gran Canary, Canary I.	GCLP	Canarias FIR and Grando RSS	GCCC	X		
CAPE VERDE						
SAL I./AMILCAR CABRAL	GVAC	Sal Oceanic FIR/SRR	GVSC	X		
CHAD						
N'DJAMENA/N'Djamena	FTTJ	N'Djamena FIR/SRR	FTTT	X		
CONGO						
BRAZZAVILLE/Maya-Maya	FCBB	Brazzaville FIR/SRR	FCCC	X		
DEMOCRATIC REP. OF TH	E CONGO)				
KINSHASA/N'Djili	FZAA	Zaire FIR, Kinshasa SRR	FZAA	X		
EGYPT	_					
CAIRO/Cairo Intl	HECA	Cairo FIR/SRR	HECC	X		
ETHIOPIA						
ADDIS ABABA/Bole Intl	HAAB	Addis Ababa FIR/SRR	HAAA	X		
ERITREA						
ASMARA	HHAS	Asmara FIR	ННАА	X		
GHANA						
ACCRA/Kotoka Intl	DGAA	Accra FIR/SRR	DGAC	X		

MWO Leastion	ICAO loc.	Area served		SIGME T		Remarks	
MWO Location	ind. Name		ICAO loc. ind.	V A	TC	Kemai Ks	
1	2	3	4	5	6	7	
KENYA	-		-				
NAIROBI/Jomo Kenyatta Intl	HKJK	Nairobi FIR/SRR	HKNA	X	X		
LIBERIA2						/	
MONROVIA/Roberts Intl	GLRB	Roberts FIR/SRR	GLRB	X			
LIBYAN ARAB JAMAHIRIYA	1		'	•			
TRIPOLI/Tripoli Intl	HLLT	Tripoli FIR/SRR	HLLL	X			
MADAGASCAR					•		
ANTANANARIVO/Ivato	FMMI	Antananarivo FIR/SRR	FMMM	X	X		
MALAWI	•		<u>. </u>		*		
LILONGWE/Lilongwe Intl	FWLI	Lilongwe FIR/SRR	FWLL	X	X		
MAURITIUS	•		<u>. </u>		*		
MAURITIUS/Sir SeewoosagurRamgoolam Intl	FIMP	Mauritius FIR/SRR	FIMM	X	X		
MOROCCO				•			
CASABLANCA/Anfa	GMMC	Casablanca FIR/SRR	GMMM	X			
MOZAMBIQUE	-			•			
MAPUTO/Maputo Intl	FQMA	Beira FIR/SRR	FQBE	X	X		
NAMIBIA	•		<u> </u>				
WINDHOEK/Hosea Kutako	FYWH	Windhoek FIR/SRR	FYWH	X			
NIGER	•		<u>. </u>		*		
NIAMEY/DioriHamani Intl	DRRN	Niamey FIR/SRR	DRRR	X			
NIGERIA					•		
KANO/MallamAminu Kano Intl	DNKN	Kano FIR/SRR	DNKK	X			
RWANDA							
KIGALI/GregoireKayibanda	HRYR	Kigali FIR/SRR	HRYR	X			
SENEGAL							
DAKAR/Leopold Sedar Senghor	GOOY	Dakar FIR/SRR Dakar oceanic FIR	G000	X			

	ICAO	Area served		SIGMET		
MWO Location	loc. ind.	Name	ICAO loc. ind.	VA	тс	Remarks
1	2	3	4	5	6	7
SEYCHELLES	-			-	-	
MAHE/Seychelles Intl	FSIA	Seychelles FIR/SRR	FSSS	X	X	
SOMALIA						
MOGADISHU/Mogadishu	НСММ	Mogadishu FIR/SRR	HCSM	X		
SOUTH AFRICA	•			•	•	
CAPE TOWN/Cape Town	FACT	Cape town FIR	FACT	X		
JOHANNESBURG/Johannesburg	FAJS	Johannesburg FIR/ARCC	FAJS	X	X	
JOHANNESBURG/Johannesburg	FAJO	Johannesburg Oceanic	FAJO	X	X	
SUDAN	•			•	•	
KHARTOUM/Khartoum	HSSS	Khartoum FIR/SRR	HSSS	X		
TUNISIA	•			•		
Institut National de la Météorologie	DTTA	Tunis FIR/UIR	DTTC	X		
UGANDA	<u>-</u>				•	
ENTEBBE/Entebbe Intl.	HUEN	Entebbe FIR	HUEC	X		
UNITED REPUBLIC OF TANZAL	VIA			•	-	
DAR-ES-SALAAM/Dar-es-Salaam	HTDA	Dar-es-Salaam FIR	HTDC	X	X	
ZAMBIA	•			•	•	
LUSAKA/Lusaka Intl	FLLS	Lusaka FIR/SRR	FLFI	X		
ZIMBABWE	-			•	•	
HARARE/Harare	FVHA	Harare FIR/SRR	FVHA	X	X	

APPENDIX B: Tropical Cyclone Advisory Centres

FASID AFI TABLE MET 3A

EXPLANATION OF THE TABLE

Column

- 1. Location of the tropical cyclone advisory centre (TCAC).
- 2. ICAO location indicator of TCAC (for use in the WMO heading of advisory bulletin).
- 3. Area of responsibility for the preparation of advisory information on tropical cyclones by the TCAC in Column 1.
- 4. Period of operation of the TCAC.
- 5. MWOs to which the advisory information on tropical cyclones should be sent.
- 6. ICAO location indicator of the MWOs in Column 4.

Note: MWOs in italics are situated outside the AFI Region.

TABLE MET 3A TROPICAL CYCLONE ADVISORY CENTRES

TROPICAL ICAO CYCLONE LOC.		AREA OF	PERIOD OF	MWOs TO WHICH ADVISORY INFORMATION IS TO BE SENT		
ADVISORY CENTRE	INDICA TOR	RESPONSIBILITY	OPERATION	Name	ICAO LOC. INDIC ATOR	
1	2	3	4	5	6	
			_			
RÉUNION (France)	FMEE	SouthwestIndianOcean Sud-ouest de l'océan Indien Sudoeste del océano Índico N: 0° S S: 30°S W: 30°E E: 90°E	1 November–30 April 1er novembre–30 avril 1 de noviembre– 30 de abril	Antananarivo Bloemfontein Bombay/Mu mbay Dar-es- Salaam Durban Gaborone Harare Johannesbur g Lilongwe Mahé/Seyche lles Male Maputo Mauritius Nairobi Perth	FMMA FABL VABB HTDC FADN FBSK FVHA FAJS FWKI FSIA VRMM FQMA FIMM HKJK YYPP H	

APPENDIX C: Volcanic Ash Advisory Centres

FASID AFI TABLE MET 3B

EXPLANATION OF THE TABLE

Column

- 3. Location of the volcanic ash advisory centre (VAAC).
- 4. ICAO location indicator of VAAC (for use in the WMO heading of advisory bulletin).
- 5. Area of responsibility for the preparation of advisory information on volcanic ash by the VAAC in Column 1.
- 6. MWOs to which the advisory information on volcanic ash should be sent.
- 7. ICAO location indicator of the MWOs in Column 4.
- 8. ACCs to which the advisory information on volcanic ash should be sent.
- 9. ICAO location indicator of the ACCs in Column 6.

Note: MWOs and ACCs in italics are situated outside the AFI Region

FASID TABLE MET 3B — VOLCANIC ASH ADVISORY CENTRES

VOLCA NIC ASH	ICAO LOCATI	AREA OF	MWOs TO ADVIS INFORMAT BE S	SORY TON IS TO	ACC TO WE ADVISOR INFORMATIO BE SEN	RY N IS TO
ADVISO RY CENTRE	ON INDICAT OR	RESPONSIBILI TY	Name	ICAO LOCATI ON INDICAT OR	Name	ICAO LOCAT ION INDIC ATOR
1	2	3	4	5	6	7
Toulouse (France)	LFPW	AFI Region Santa Maria Oceanic*, EUR* (except for London, Scottish and Shannon FIRs) and MID* Regions: south of 71°N, west of 60°E FIR Santa Maria Oceanic*, régions EUR* (sauf les FIR London, Scottish et Shannon) et MID*: au sud de 71°N, ouest de 60°E Santa MariaOceanic*, EUR* (excepto las FIR London, Scottish y Shannon) y	Accra Addis Ababa Amilcar Cabral Antananariv o Brazzaville Bujumbura Dakar Gran Canaria Kano Kigali Kinshasa Nairobi Niamey N'Djamena Sal I.	DGAA HAAB GVAC FMMI FCBB HBBA GOOY GCLP DNKN HRYR FZAA HKNA DRRN FTTJ GVAC	Accra Addis Ababa Antananarivo Brazzaville Bujumbura Dakar Gran Canaria Kano Kigali Kinshasa Nairobi Niamey N'Djamena Robertsfield (Conakry) Sal I.	DGAA HAAB FMMI FCBB HBBA GOOY GCLP DNKN HRYR FZAA HKNA DRRN FTTJ GUCY GVAC
		Regiones MID: sur del paralelo 71°N oestedelparalelo 60°E				

Third Edition September 2003

APPENDIX D: List of the Abbreviations and Code Words Used in SIGMET

ABV Above AND* And

APRX Approximate or approximately

AT At (followed by time)

BLW Below By*

CB Cumulonimbus

CENTRE* Centre (used to indicate tropical cyclone centre)

CLD Cloud

CNL Cancel *or* cancelled

CTA Control area
DS Dust storm

E East or eastern longitude

ERUPTION* Eruption (used to indicate volcanic eruption)

EMBD Embedded in layer (to indicate CB embedded in layer of other clouds)

FCST Forecast

FIR Flight information region

FL Flight level FRQ Frequent FZRA Freezing rain

GR Hail

HVY Heavy (used to indicate intensity of weather phenomena)

ICE Icing

INTSF Intensify *or* intensifying

ISOL Isolated KM Kilometers

KMH Kilometers per hour

KT Knots LINE* Line

MOV Move *or* moving *or* movement

MT Mountain
MTW Mountain waves

N North *or* northern latitude

NC No change NE North-east Nautical miles NM NWNorth-west **OBS** Observed Obscured **OBSC** Occasional **OCNL** OF* Of ... (*place*)

RA Rain RDOACT Radioactive

S South *or* southern latitude

SE South-east

SEV Severe (used e.g. to qualify icing and turbulence reports)

SIGMET SIGMET (used to indicate SIGMET information)

Squall line **SQL** Sandstorm SS **STNR** Stationary SWSouth-west TC Tropical cyclone To ... (place) TO **TOP** Cloud top TS Thunderstorm **TURB** Turbulence

UIR Upper flight information region

VA Volcanic ash

VALID* Valid

W West *or* western longitude

WI Within WID Width

Z Coordinated Universal Time (used in meteorological messages)

^{*} not in the ICAO Doc 8400, ICAO Abbreviations and Codes

APPENDIX E: Meteorological Phenomena to be Reported by SIGMET

Phenomenon	Description	Meaning
	OBSC ² TS	Obscured thunderstorm(s)
	EMBD ³ TS	Embedded thunderstorm(s)
TS	FRQ ⁴ TS	Frequent thunderstorm(s)
	SQL ⁵ TS	Squall line thunderstorm(s)
	OBSC TSGR	Obscured thunderstorm(s) with hail
	EMBD TSGR	Embedded thunderstorm(s) with hail
	FRQ TSGR	Frequent thunderstorm(s) with hail
	SQL TSGR	Squall line thunderstorm(s) with hail
TC	TC (+ TC name)	Tropical cyclone (+ TC name)
TURB	SEV TURB ⁶	Severe turbulence
ICE	SEV ICE	Severe icing
	SEV ICE FZRA	Severe icing due to freezing rain
MTW	SEV MTW ⁷	Severe mountain wave
DS	HVY DS	Heavy duststorm
SS	HVY SS	Heavy sandstorm
VA	VA (+ volcano name, if known)	Volcanic ash (+ volcano name)

Notes:

- 1 Only one of the weather phenomena listed should be selected and included in each SIGMET
- 2. Obscured (**OBSC**) indicates that the thunderstorm (including, if necessary, CB-cloud which is not accompanied by a thunderstorm) is obscured by haze or smoke or cannot be readily seen due to darkness
- 3. Embedded (EMBD) indicates that the thunderstorm (including, if necessary, CB-cloud which is not accompanied by a thunderstorm) is embedded within cloud layers and cannot be readily recognized
- 4. Frequent (FRQ) indicates an area of thunderstorms within which there is little or no separation between adjacent thunderstorms with a maximum spatial coverage greater than 75% of the area affected, or forecasts to be affected, by the phenomenon (at a fixed time or during the period of validity)
- 5. Squall line (SQL) indicates thunderstorms along a line with little or no space between individual clouds
- 6. Severe (SEV) turbulence (TURB) refers only to:
 - low-level turbulence associated with strong surface winds;
 - rotor streaming;
 - turbulence whether in cloud or not in cloud (CAT) near to jet streams.

Turbulence is consideredsevere whenever the peak value of the cube root of EDR exceeds 0.7.

7. A mountain wave (MTW) is considered severe – whenever an accompanying downdraft of 3.0 m/s (600 ft/min) or more and/or severe turbulence is observed or forecast.

APPENDIX F: Standard for Reporting Geographical Coordinates in SIGMET

When reporting geographical coordinates of points in SIGMET the following should apply:

1. Each point is represented by a latitude/longitude coordinates in whole degrees or degrees and minutes in the form:

N(S)nn[nn] W(E)nnn[nn]

Note: There is a space between the latitude and longitude value.

Examples: N0518 W00401 Abidjan

S0419 E01519 *Kinshasa* **N1443 W01728** *Dakar*

2. In describing lines or polygons, the lat,lon values of the respective points are separated by the combination space-hyphen-space, as in the following examples:

N1334 W00739 – N1327 W01635 – N0932 W1340– N0518 W00401 (Bamako, Banjul, Conakry, Abidjan)

S05 E093 - N01 E095 - N12 E110 - S08 E103

Note: It is not necessary to repeat the first point when describing a polygon.

- 3. When describing a volcanic ash cloud approximate form and position, a limited number of points, which form a simplified geometric figure (a line, or a triangle, or quadrangle, etc.) should be used in order to allow for a straightforward interpretation by the user.
- 4. Reporting a phenomenon occupying two different geographical areas within the FIR. This is frequently the case with two (or more) separate TS formations occurring in different parts of the FIR at the same time. The question is whether a separate SIGMET should be issued for each formation, or, one SIGMET could include location description for two (or more) geographical areas. The current SIGMET format does not allow for reporting of more than one phenomenon or two different TS areas. Therefore, in cases like this, two separate SIGMETs should be issued. The main concern with issuing separate SIGMETs is that, in general, a new SIGMET for the same FIR would replace the previous one; this may lead to rejecting valid information in case as described above. It should be noted in this regard, that the current SIGMET format allows for using different sequence numbers and thus, for keeping more than one SIGMET at a time valid for the FIR concerned; for instance, a series A1, A2,... could be used for "phenomenon A" and B1, B2, ..., for "phenomenon B".

APPENDIX G: Examples

Note: Most examples are based on real SIGMETs. The real SIGMETs have been corrected in order to make them compliant with the Annex 3 format.

1. WS SIGMET

SIGMET for thunderstorms

WSCG31 FCBB 122305

FCCC SIGMET 9 VALID 122330/130230 FCBB-

FCCCBRAZZAVILLE FIR EMBD TS OBS N0241 E01250 – N0443 E01552 – N0200 E01630 – N0300 E01500 TOP FL400 STNR NC=

WSNT03 KKCI 032340

KZNY SIGMET C17 VALID 032345/040345 KKCI-

KZNY NEW YORK OCEANIC FIR FRQ TS OBS WI AREA N2400 W05500 - N2300 W04930 -

N1845 W05645 - N2100 W05800 - N2400 W05500 TOP FL450 MOV E 15KT INTSF=

WSSG31 GOOY 091131

GOOO SIGMET 3 VALID 091140/091540 GOOY-

GOOODAKAR FIR SQL OBS 1130Z LINEN17W10 -N13 W07 - N07 W05MOV W 10KMH WKN=

WSUK31 EGGY 121120

EGTT SIGMET 01 VALID 121125/121525 EGRR-

EGTT LONDON FIR EMBD TSGR OBS AT 1115Z SE OF LINE N5130 E00200 - N5000 W00400 TOPS FL220 MOV NE 30KT NC=

1.2 SIGMET for severe turbulence

WSAU21 AMMC 280546

YBBB SIGMET BS02 VALID 280600/281200 YMMC-

YBBB BRISBANE FIR SEV TURB FCST WI S3900 E15100 - S4300 E15100 - S4300 E16000 - S4100 E16300 - S3700 E16300 - S3900 E16000 FL260/370 MOV E 20 KT NC=

WSZR31FZAA 280003

FZAA SIGMET 01 VALID 280002/280402 FZAA-

FZAA KINSHASA FIR SEV TURB OBS W OF MT KILIMANJARO BLW FL100 STNR NC=

1.3 SIGMET for severe icing

WSFR31 LFPW 280400

LFMM SIGMET 2 VALID 280500/280900 LFMM-

LFMM FIR MARSEILLE SEV ICE OBS AT 0400Z LIONGULF FL040/100 STNR NC=

WSIY31 LIIB 032152

LIMM SIGMET 07 VALID 032200/040200 LIMM-

LIMM MILANO FIR SEV ICE FCST OVER ALPS AND N PART APPENNINIAN AREA FL030/120 MOV E NC=

1.4 SIGMET for heavy duststorm

WSNR31 DRRN 160530

DRRR SIGMET 4 VALID 160600/161000 DRRN-

DRRR NIAMEY FIR HVY DS OBS N OF N1800 S OF N2300 W OF E01500 E OF E00600 MOV W 10KMH NC=

1.5 SIGMET for severe mountain wave

WSUK31 EGGY 150550

EGTT SIGMET 03 VALID 150600/151000 EGRR-

EGTT LONDON FIR SEV MTW FCST N OF N5100 FL090/140 STNR WKN=

2. VA SIGMET

2.1 VA SIGMET - full

WVPH01 RPLL 211110

RPHI SIGMET 2 VALID 211100/211700 RPLL-

RPHI MANILA FIR VA ERUPTION MT PINATUBO LOC S1500 E07348

VA CLD OBS AT 1100Z FL310/450 APRX 220KM BY 35KM S1500 E07348 – S1530 E07642 MOV SE 65KMH FCST 1700Z VA CLD APRX S1506 E07500 – S1518 E08112 – S1712 E08330 – S1824 E07836=

Note: The coordinates used in describing the VA cloud are fictitious.

2.2 "Short" first SIGMET (no FCST)

YUDD SIGMET 2 VALID 211100/211700 YUSO-

YUDD SHANLON FIR/UIR VA ERUPTION MT ASHVAL LOC S1500 E07348 VA CLD OBS AT 1100Z FL310/450 APRX 220KM BY 35KM S1500 E07348 – S1530 E07642 MOV SE 65KMH FCST 1700Z VA CLD APRX S1506 E07500 – S1518 E08112 – S1712 E08330 – S1824 E07836=

or

YUDD SIGMET 2 VALID 211100/211700 YUSO-

YUDD SHANLON FIR/UIR VA ERUPTION MT ASHVAL LOC S1500 E07348

VA CLD OBS AT 1100Z FL100/180 APRX 220KM BY 35KM S1500 E07348 - S1530 E07642=

WVFJ01 NFFN 090900

NFFF SIGMET 03 VALID 090915/091515 NFFN-

NFFF NADI FIR VA ERUPTION MT LOPEVI LOC S1630 E16820 VA CLD OBS AT 0330Z FL090 APRX 10NM BY 10NM MOV SE 25KT FCST 1515Z VA CLD APPRX S1630 E16820 - S1900 E17600 - S1930 E17030=

2.3 SIGMET for VA CLD in the FIR but the volcano information is unknown

YUDD SIGMET 2 VALID 211100/211700 YUSO-

YUDD SHANLON FIR/UIR VA CLD OBS AT 1100Z FL310/450 APRX 220KM BY 35KM S1500 E07348 – S1530 E07642 MOV SE 65KMH FCST 1700Z VA CLD APRX S1506 E07500 – S1518 E08112 – S1712 E08330 – S1824 E07836=

2.4 SIGMET for VA CLD forecast to affect the FIR

We assume that the responsible VAAC has issued an advisory at 0200Z with forecast positions of the VA CLD for 0800Z, 1400Z and 2000Z. From this forecast it is seen that the VA CLD will enter the YUDD FIR around 0800Z. The responsible MWO, YUSO receiving this advisory prepares a SIGMET for the expected penetration of the VA cloud in its FIR and this SIGMET is send at 0230Z.

WVXY01 YUSO 210230

YUDD SIGMET 2 VALID 210800/211400 YUSO-

YUDD SHANLON FIR/UIR VA CLD FCST FL310/450 APRX 220KM BY 35KM S1500 E07348 – S1530 E07642 MOV SE 65KMH FCST 1400Z VA CLD APRX S1506 E07500 – S1518 E08112 – S1712 E08330 – S1824 E07836=

Notes: 1. The forecast positions at 0800Z and 1400Z are taken from the VA advisory.

3. TC SIGMET

3.1. TC Graham – SIGMET issued by MWO Perth - Australia

WCOC31 APRF 280453

YBBB SIGMET PH01 VALID 280500/281100 YPRF-

YBBB BRISBANE FIR TC GRAHAM OBS AT 0400Z S1806 E12145 CB TOP FL450 WI 120NM OF CENTRE MOV SE 7KT INTSF FCST 1100Z TC CENTRE S1808 E12150=

3.2. SIGMET messages issued in July 2003 during the passage of TC Koni

WCSS20 VHHH 200240

VHHK SIGMET 2 VALID 200900/201500 VHHH-

VHHK HONG KONG CTA TC KONI OBS AT 0000Z N1618 E11506CB TOP FL500 WI 90NM OF CENTRE MOV NW 8KT NCFCST 1500Z TC CENTRE N1749 E11347=

Note: This SIGMET is issued before the TC Koni started affecting the Hong Kong CTA, as seen from the issuing time and the start of validity time

WCSS20 VHHH 201150

VHHK SIGMET 7 VALID 201200/201800 VHHH-

VHHK HONG KONG CTA TC KONI OBS AT 0900Z N1712 E11400 CB TOP FL500 WI 90NM OF CENTRE MOV NW 10KT NCFCST 1800Z TC CENTRE N1810 E11300=

WCSS20 VHHH 201450

VHHK SIGMET 10 VALID 201800/210000 VHHH-

VHHK HONG KONG CTA TC KONI OBS AT 1500Z N1730 E11330CB TOP FL500 WI 60NM OF CENTRE MOV NW 10KT NCFCST 2100Z TC CENTRE N1818 E11240=

APPENDIX H: WMO Headings for SIGMET Bulletins Used by AFIMeteorological Watch Offices (MWO)

EXPLANATION OF THE TABLE

Col 1:	State and name of the MWO
Col 2:	ICAO location indicator of the MWO
Col 3:	$T_1T_2A_1A_2$ ii group of the WMO heading for the WS SIGMET bulletin
Col 4:	$T_1T_2A_1A_2$ ii group of the WMO heading for the WC SIGMET bulletin (tropical cyclone)
Col 5:	$T_1T_2A_1A_2$ ii group of the WMO heading for the WV SIGMET bulletin (volcanic ash)
Col 6:	ICAO location indicator of the FIR/CTA served by the MWO
Col 7:	Remarks

WMO HEADINGS FOR SIGMET BULLETINS USED BY AFI METEOROLOGICAL WATCH OFFICES

MWO Location	ICAO location indicator	WMO SIGMET Headings			FIR/ACC served	Remarks
		WS	WC	WV	ICAO location indicator	
1	2	3	4	5	6	7
ALGERIA ALGER/Baraki	DAAL	WSAL31		WVAL31	DAAA	
ANGOLA LUANDA/4 de Fevereiro	FNLU	WSAN31		WVAN31	FNAN	
BOTSWANA GABORONE/Sir SeretseKhama	FBSK	WSBC31	WCBC31	WVBC31	FBGR	
BURUNDI BUJUMBURA/Bujumbura	HBBA	WSBI31		WVB131	HBBA	
CANARYISLANDS (Spain) GRAN CANARIA/Gran Canary, Canary I	GCLP	WSCR31		WVCR31	GCCC	
CAPEVERDE SAL I/Amilcar Cabral	GVAC	WSCV31		WVCV31	GVSC	
CHAD N'DJAMENA/N'djamena	FTTJ	WSCD31		WVCD31	FTTT	
CONGO BRAZZAVILLE/Maya-Maya	FCBB	WSCG31		WVCG31	FCCC	
D.R.CONGO KINSHASA/N'Djili	FZAA	WSZR31	WCZR31	WVZR31	FZAA	
EGYPT CAIRO/Cairo International	HECA	WSEG31	WCEG31	WVEG31	HECC	
ETHIOPIA ADDIS ABABA/Bole Intl	HAAB	WSET31		WVET20	HAAA	
ERITREA ASMARA	HHAS	WSEI31		WVEI31	ННАА	
GHANA ACCRA/Kotoka Int'l	DGAA	WSGH31		WVGH31	DGAC	
KENYA KENYA/Jomo Kenyatta Int'l	НКЈК	WSKN31	WCKN31	WVKN31	HKNA	
LIBERIA MONROVIA/Roberts Int'l	GLRB	WSLI31		WVSL31	GLRB	
LIBYAN ARAB JAMAHIRIYA TRIPOLI/Tripoli Int'l	HLLT	WSLY31		WVLY31	HLLL	
MADAGASCAR ANTANANARIVO/Ivato	FMMI	WSMG31	WCMG20	WVMG20	FMMM	
MALAWI LILONGWE/Lilongwe Int'l	FWLI	WSMW31	WCMG31	WVLI31	FWLL	

MWO Location	MWO Location ICAO WMO SIGMET Headings location indicator				FIR/ACC served	Remarks
		WS	WC	WV	ICAO location indicator	
1	2	3	4	5	6	7
MAURITIUS MAURITIUS/Sir SeewoosagurRamgoolam Int'l	FIMP	WSMA31	WCMG20	WVMA31	FIMM	
MOROCCO CASABLANCA/Anfa	GMMC	WSMC31		WVMC31	GMMM	
MOZAMBIQUE MAPUTO/Maputo Int'l	FQMA	WSMZ31	WCMZ20	WVMZ31	FQBE	
NAMIBIA WINDHOEK/Hosea Kutako	FYWH	WSNM31		WVNM31	FYWH	
NIGER NIAMEY/DioriHmaniInt'l	DRRN	WSNR31		WVNR31	DRRR	
NIGERIA KANO/MallamAminuKanoInt'l	DNKN	WSNI31		WVNI31	DNKK	
RWANDA KIGALI/GregoireKayibanda	HRYR	WSRW31		WVRW31	HRYR	
SENEGAL Leopold Sedar Senghor	GOOY	WSSG31		WVSG31	G000	
SEYCHELLES MAYE/Seychelles Int'l	FSIA	WSSC31	WCSC20	WVSC31	FSSS	
SOMALIA MOGADISHU/Mogadishu	HCMM	WSSI31		WVSI31	HCSM	
SOUTH AFRICA JOHANNESBURG/Johannesburg	FAJS	WSZA31	WCZA31	WVZA31	FACA FAJA FAJO	
SUDAN KHARTOUM/Khartoum	HSSS	WSSU31		WVSU31	HSSS	
TUNISIA TUNIS/Carthage	DTTA	WSTS31		WVTS31	DTTC	
UGANDA ENTEBBE/Entebbe Int'l	HUEN	WSUG31		WVUG31	HUEC	
UNITED REPUBLIC OF TANZANIA DAR-ES-SALAAM/Dar-es-Salaam	HTDA	WSTN31	WCTN31	WVTN31	HTDC	
ZAMBIA LUSAKA/Lusaka Int'l	FLLS	WSZB31		WVZB31	FLFI	
ZIMBABWE HARARE/Harare	FVHA	WSZW31	WCZW31	WVZW31	FVHA	

APPENDIX H1: OPERATIONAL UNITS

OPERATIONAL UNITS/UNITES OPERATIONNELLES

MWO, RODB, VAAC, TCAC AND ACC/FIC AFTN ADDRESSES OF THE AFI REGION ADRESSES RSFTA DES CVM, BRDO, VAAC, TCAC ET CCR/CIV DE LA REGION AFI

	ICAO	AFTN Address/Adresse RSFTA		FIR/ACC served	Confirmation Date/ Date de	
MWO, RODB, VAAC, TCAC AND ACC/FIC Location	location indicator	MWO/CVM	ACC/CCR	FIC/CIV	ICAO location indicator	Confirmation Date/ Date de confirmation
1	2	3	4	5	6	7
ALGERIA ALGER/Houari Boumedienne	DAAG	DAAGYMYX	DAAAZQZX	DAAAZQZX	DAAA	
ANGOLA 4 de Fevereiro	FNLU	FNLUYMYX	FNANZAZX	FNANZQZX	FNAN	02/05/2008
BOTSWANA Gaborone/Sir Seretse Khama Int.	FBSK	FBSKYMYX	FBGRZRZX	FBGRZRZX	FBGR	18/03/2008
BURUNDI BUJUMBURA	HBBA	НВВАҮМҮХ	HBBAZQZX	HBBAZQZX	HBBA	
CANARY ISLANDS GRAN CANARIA	GCLP	GCLPYMYX	GCLPZQZX	GCLPZQZX	GCCC	
CAPE VERDE SAL I/Amilcar Cabral	GVAC	GVACYMYX	GVSCZQZX	GVSCZQZX	GVSC	11/01/2008. Fax N° T/10-1009
CHAD N'Djamena/Hassan Djamous International	FTTJ	FTTJYMYX	FTTTZOZX FTTTZRZX FTTTZUZX FTTTZFZX	FTTTZIZX FTTTZFZX FTTTZQZX	FTTT	15/04/2009. Fax N° 2009/000119/ ASECNA/DEED/DEETT
CONGO BRAZZAVILLE/Maya-Maya	FCBB	FCBBYMYX	FCCCZQZX FCCCZRZX FCCCZUZX FCCCZFZX	FCCCZOZX FCCCZFZX FCCCZIZX	FCCC	15/04/2009. Fax N° 2009/000119/ ASECNA/DEED/DEETT
D.R. CONGO KINSHASA/N'Djili	FZAA	FZAAYMYX	FZAAZQZX	FZAAZQZX	FZAA	18/01/2008. E-mail from ASECNA HQ (Sougué)
EGYPT CAIRO	HECA	HECAYMYX	HECAZQZX	HECAZQZX	HECC	
ERITREA ASMARA	HHAS	HHASYMYX	HHASZQZX	HHASZQZX	ННАА	
ETHIOPIA ADDIS ABABA/Bole Int.	HAAB	HAABYMYX	HAAAZQZX	HAAZQZX	НААА	07/03/2008
GHANA ACCRA/Kotoka International Airport	DGAA	DGAAYMYX	DGACZQZX	DGACZQZX	DGAC	24/12/2007. E-mail at 09:12 from Juati Ayilari-Naa
KENYA NAIROBI/Jomo Kenyatta	НКЈК	НКЈКҮМҮХ	HKNAZQZX	HKNAZQZX	HKNA	10/03/2008

LIBERIA MONROVIA/Roberts International Airport	GLRB	GLRBYMYX	GLRBZQZX	GLRBZQZX	GLRB	
LIBYA TRIPOLI	HLLT	HLLTYMYX	HLLTZQZX	HLLTZQZX		
MADAGASCAR ANTANANARIVO/Ivato	FMMI	FMMIYMYX	FMMIZTZX	FMMIZQZX	FMMM	14/03/2008
MALAWI LILONGWE/Kamuzu Int.	FWKI	FWKIYMYX	FWLLZQZX	FWLLZQZX	FWLL	
MOROCCO CASABLANCA/Anfa	GMMC	GMMCYMYX	GMMMZQZX	GMMMZQZX	GMMM	E-mail du 30/03/2009
MAURITIUS MARITIUS/Sir Seewoosagur Ramgoolam Int.	FIMP	FIMPYMYX	FIMMZQZX	FIMMZQZX	FIMM	17/03/2008
MOZAMBIQUE MAPUTO/Maputo Intl	FQMA	FQMAYMYX	FQBEZQZX	FQBEZIZX	FQBE	07/03/2008
NAMIBIA WINDHOEK/Hosea Kutako	FYWH	FYWHYMYX	FYNMZQZX	FYNMZQZX	FYNM	06/03/2008
NIGER NIAMEY/Diori Hmani International Airport	DRRN	DRRNYMYX	DRRRZQZX DRRRZRZX DRRRZUZX DRRRZFZX	DRRRZIZX DRRRZQZX DRRRZFZX	DRRR	15/04/2009. Fax N° 2009/000119/ ASECNA/DEED/DEETT
NIGERIA KANO/Mallam Aminu Kano International Airport	DNKN	DNKNYMYX	DNKNZQZX	DNKNZQZX	DNKK	07/01/2008. E-mail at 14:08 from Rahim Adewara
RWANDA KIGALI/Gregoire Kayibanda	HRYR	HRYRYMYX	HRYRZQZX	HRYRZQZX	HRYR	
SENEGAL DAKAR/Leopold Sedar Senghor	GOOY	GOOYYMYX	GOOOZQZX GOOOZRZX GOOOZUZX GOOOZFZX	GOOOZIZX GOOOZFZX GOOOZQZX GOOOZOZX	G000	15/04/2009. Fax N° 2009/000119/ ASECNA/DEED/DEETT
SEYCHELLES MAHE/Seychelles Intl	FSIA	FSIAYMYX	FSSSZQZX	FSSSZQZX	FSSS	06/03/2008

SOMALIA	HCMM	НСММҮМҮХ	HCSMZQZX	HCSMZQZX	HCSM	
MOGADISHU/Mogadishu						
SOUTH AFRICA						
JOHANNESBURG/O.R.Tambo Int	FAJS	FAJSYMYX	FACAZQZX	FACAZQZX	FACA	06/03/2008
JOHANNESBURG/O.R.Tambo Int	FAJS	FAJSYMYX	FAJAZQZX	FAJAZQZX	FAJA	
JOHANNESBURG/O.R.Tambo Int	FAJS	FAJSYMYX	FAJOZQZX	FAJOZQZX	FAJO	
SUDAN	HSSS	HSSSYMYX	HSSSZQZX	HSSSZQZX	HSSS	
KHARTOUM	11333	1155511111	HSSSLQLA	HSSSZQZA	11333	
TUNISIA	DTTA	DTTAYMYX	DTTCZQZX	DTTCQZX	DTTC	24/04/2009. Fax N° 01391 du 27 avril
TUNIS/Carthage	DITA	DITATMITA	DTTCZRZX	DTTCZRZX	DITC	2009
UGANDA	HUEN	HUENYMYX	HUECZQZX	HUECZQZX	HUEC	
ENTEBBE/Entebbe Int.	HOLN	HUENTIMIA	HUECZQZX	HUECZŲZX	Holec	
UNITED REPUBLIC OF TANZANIA	HTDA	HTDAYMYX	HTDCZQZX	HTDCZQZX	HTDC	
DAR-ES-SALAAM/Dar-es-Salaam	IIIDA	IIIDAIWIIA	HIDCEQUA	HIDCZQZX	ПЪС	
ZAMBIA	FLLS	FLLSYMYX	FLFIZQZX	FLFIZQZX	FLFI	25/03/2008
LUSAKA/Lusaka Int.	TLLS	FLLSTWITA	FLFIZQZA	TETIZQZA	TET	23/03/2006
ZIMBABWE	FVHA	FVHAYMYX	FVHAZQZX	FVHAZQZX	FVHA	
HARARE/Harare	IVIIA	FVIIATIVITA	FVIIAZQZA	FVIIAZQZA	IVIIA	
RODB/BRDO Dakar		GOOYYZYZ	GOOYYZYZ	GOOYYZYZ		15/04/2009. Fax N° 2009/000119/
DAKAR/Leopold Sedar Senghor		GOOTIZIZ	GOOTIZIZ	GOOTIZIZ		ASECNA/DEED/DEETT
RODB/BRDO Pretoria		FAPRYMYX	FAPRYMYX	FAPRYMYX		
Pretoria		FAFKIMITA	FAFKIMIA	FAFKIMIA		
VAAC		LFPWYMYX				
Toulouse, France		LFFWINIX				
TCAC		ION AIDIONAN ANANA		TO MICION A NAME	EMEE	
La Réunion, France		FMEEYMYX	FMEEYAYX	FMEEYAYX	FMEE	

APPENDIX I: WMO Headings for Tropical Cyclone and Volcanic Ash Advisory Bulletins (FK And FV)Used by AFITCAC And VAAC

Explanation of Table

Col. 1: Name of the TCAC or VAAC

Col 2: ICAO location indicator used by the TCAC or VAAC

Col 3: WMO heading (TTAAii CCCC) of the FK or FV bulletin

Col 4: Remarks (e.g., Area of coverage of the advisory, or any other bulletin-specific

information)

TCAC/VAAC (State)	ICAO location indicato r	WMO Heading TTAAii CCCC	Remarks
1	2	3	4
		TC Advisories (FK)	
Réunion (France)	FMEE	FKIO20 FMEE	
		VA Advisories (FV)	
Toulouse (France)	LFPW	FVXX01LFPW 1st volcano in activity FVXX02LFPW 2ndvolcano in activity, FVXX03LFPW 3rdvolcano in activity FVXX04LFPW 4thvolcano in activity FVXX05LFPW usedfor VAAC TOULOUSE back up byLONDON	

APPENDIX J - AFI SIGMET Test Procedures

(Amendment 1 - May 2010)

1. Introduction

- 1.1 The MET Divisional Meeting (2002) formulated recommendation 1/12 b), *Implementation of SIGMET requirements*, which call, *inter alia*, for the relevant planning and implementation regional groups (PIRGs) to conduct periodic tests of the issuance and reception of SIGMET messages, especially those for volcanic ash.
- 1.2 Concerns by the users for the timely reception of SIGMET information has prompted the need to improve awareness on the critical and important nature of SIGMETs. In order to maintain the International Airways Volcano Watch (IAVW) and TC watch systems ready-for-action, regular exercises involving the advisory centres and the MWOs under their areas of responsibility should be performed.
- 1.3 The requirements for dissemination of SIGMET are specified in Annex 3, Appendix 6, 1.2. Regional guidance on the preparation and dissemination of SIGMET is provided in this *Regional SIGMET Guide*.

2. Purpose and Scope of SIGMET tests

- 2.1 The purpose of the tests is to check the awareness of the participating MWOs of the ICAO requirements for the issuance of SIGMET, and the adequacy of the existing telecommunication procedures for dissemination of the advisories and SIGMETs. Based on the results of the tests, the States will be provided with advice aimed at improving their practices and procedures.
- 2.2 In the case of SIGMET for tropical cyclones and volcanic ash clouds (referred hereafter as WC SIGMET and WV SIGMET respectively) the scope of the tests will involve issuance of test advisories by the VAACs and TCACs in the region, which will be disseminated to the corresponding MWOs and the Regional OPMET Data Banks (RODBs). The MWOs will have to issue a test SIGMET on receipt of a test advisory from the responsible VAAC or TCAC, and disseminate it according to the distribution list used for normal (non-test) SIGMETs.
- 2.3 The RODBs will record the reception of the test SIGMETs and the corresponding time and will provide a summary table to the VAAC or TCAC with a copy to the Regional Office.
- 2.4 A consolidated summary report will be prepared by the ICAO Secretariat and reported to the MET/SG and APIRG. The report will include recommendations for improvement of the SIGMET exchange and availability.

3. SIGMET test procedures

- 3.1 Procedures for WC and WV SIGMET TEST:
- 3.1.1 Operational Units:
- 3.1.1.1 Tropical Cyclone Advisory Centre (TCAC: La Réunion
- 3.1.1.2 Volcanic Ash Advisory Centre (VAAC): **Toulouse**
- 3.1.1.3 Regional OPMET Data Bank (RODB): **Dakar, Pretoria**
- 3.1.1.4 Meteorological Watch Office (MWO)
- 3.1.1.4.1 All MWOs listed in AFI FASID Table MET 3A and MET 3B, under the responsibility of Toulouse, VAAC and La Réunion, TCAC.

Note: The participation of MWOs of States, which do not belong to AFI region, should be coordinated through the relevant ICAO Regional Office.

3.1.2 Test date and time

3.1.2.1 ICAO Regional Office will set a date and time after consultation with the VAAC, TCAC and RODB. The information about the agreed date and time will be sent to all States concernedand copied to the States SIGMET Tests Focal Points.

3.1.3 Test messages

- 3.1.3.1 Each VAAC or TCAC prepares a simple TEST message in the form of VA or TC advisory. The formats of the said TESTsare given in **Attachment 1** to this Appendix.
- 3.1.3.2 The MWOs, upon receipt of the TEST VA/TC advisory, should prepare a TEST SIGMET for volcanic ash or tropical cyclone, respectively, and send it to the RODBs. The WMO heading and the first line of the SIGMET should be valid ones, while the body of the message should contain an explanatory text on the testsas show in **Attachment 1** to this Appendix.
- 3.1.3.3 The MWOs should issue a WV or WC TEST SIGMET within the 10-minute period following the issuance of VA or TC test message by the corresponding VAAC or TCAC.

3.2 Procedures for WS SIGMET Tests

3.2.1 WS SIGMET advisory Test should be initiated by Pretoria RODB in coordination with ICAO Regional Offices in Dakar and Nairobi. The information about the date and time will be sent to all States concerned and copied to the State's SIGMET Tests Focal Points.

3.2.2 Operational Units:

-AFI Regional OPMET data Banks: Dakar and Pretoria.

-Meteorological Watch Offices (MWO): All MWOs listed in FASID Table MET 3A and MET 3B of the AFI FASID.

3.3 Common Procedures Applicable to All Types of SIGMET

3.3.1 The AFTN addresses of the RODBs to which the test SIGMETs should be sent are as follows:

Dakar : GOOYYZYZ Pretoria : FAPRYMYX

- 3.3.2 To avoid over-writing of a valid SIGMET, the test SIGMET may not be sent if there is a valid SIGMET for responsible area of the MWO. Such MWOs are strongly encouraged to notify the Regional Office via e-mail of their non-participation in the test due to the said reasons.
- 3.3.3 Test for different types of SIGMET should preferably be conducted on separate dates.
- 3.3.4 At least two SIGMET tests per year should be conducted.

3.4 Special procedure to avoid overwriting of a valid SIGMET

- 3.4.1 It is vital to ensure that TEST SIGMET is not confused with operational SIGMET and avoid overwriting a valid operational SIGMET in an automated system. In order to prevent this it is suggested that:
 - a) If at the time of the SIGMET test NO SIGMET is current for the FIR, the number of the Test SIGMET should follow the normal numbering sequence; e.g. if the last "normal" SIGMET before the test was number "03",
 - b) the TEST SIGMET should be number "04", and the first "normal" SIGMET after the test should be number "05". If a SIGMET is VALID at the time of the test then the TEST SIGMET should be issued and the valid SIGMET should be repeated immediately after the TEST SIGMET. E.g., if the following SIGMET is issued at 0100 on the date of the test:

WSCG31 FCBB 250100 FCCC SIGMET 1 VALID 250100/250500 FCBB-FCCC BRAZZAVILLE FIR SEV TURB FCST WI ...=

A SIGMET test is scheduled for 0200 UTC on the 25th. The TEST SIGMET is issued with the next consecutive sequence number as follows:

WSCG31 FCBB 250200 FCCC SIGMET 2 VALID 250200/250210 FCBB-FCCC THIS IS A TEST SIGMET PLEASE DISREGARD=

The original SIGMET is then retransmitted immediately after this with the next consecutive sequence number and the validity period is amended accordingly:

WSCG31 FCBB 250200 FCCC SIGMET 3 VALID 250200/250500 FCBB-FCCC BRAZZAVILLE FIR SEV TURB FCST WI ... =

4. Dissemination of test SIGMETs and Advisories

4.1 All TEST SIGMETs and TC/VA advisories should be sent to the two AFI RODBs. The AFTN addresses to be used by the MWOs, TCACs and VAACs are as follows:

Dakar – GOOYYZ YZ Pretoria – FAPRYMYX

4.2 SIGMET tests should be terminated within **2 hours** of the test start time.

4.3 Coordination with the ATS units

4.3.1 MWOs should inform the associated ATS units of the forthcoming SIGMET tests by a suitable advanced notice.

4.4 Processing of the test messages and results

- 4.4.1 The RODBs will be requested to file all incoming TEST advisories and SIGMETs and perform an analysis of the availability, timeliness of arrival for WV and WC SIGMETs and the correctness of the headers and meteorological content of WS SIGMET. A SIGMET TEST Summary Table as shown in **Attachment 4** to this Appendix should be prepared by each RODB and sent to the Rapporteur of the AFI OPMET Management Task Force (AFI OPMET MTF), and the contact given below with a copy to the ICAO Dakar and Nairobi Regional Office.
- 4.4.2 The Rapporteur and SIGMET test contact should prepare the final report of the test and present it to the AFI Regional Offices. A summary report should be submitted to the next AFI OPMET MTF meeting.
- 4.4.3 The current contact information for sending summary tables is as follows:

WS SIGMET summary table sent to:

Mr DiemeSaidou Service Exploitation Météorologique ASECNA – Sénégal Tél 221 33 869 22 03 Fax 221 33 820 06 00

E-mail: saidoudieme@yahoo.fr

WV/WC SIGMET summary table sent to:

Mrs G.E Khambule South African Weather Service Tel 27113909326 Fax 27113209332

Email: gaborekwe.khambule@weathersa.co.za

All Summary Tables and any enquires about SIGMET tests sent to :

ICAO Regional Office, Dakar E-mail: <u>icaoAFI@dakar.icao.int</u> Cc: <u>aokossi@dakar.icao.int</u>

And

ICAO Regional Office, Nairobi Email : <u>icao@icao.union.org</u> Cc: <u>vitalis.ahago@icao.unon.org</u>

Attachment 1 to Appendix J

AFI SIGMET TEST PROCEDURES

Format of VA Test advisories and SIGMETs

- 1. The format of VA and TC advisories are as in ICAO Annex 3:
 - **▶** Table A2-1. Template for advisory message for volcanic ash
 - **Table A2-2. Template for advisory message for tropical cyclones.**

Example of TEST Volcanic Ash Advisory

VA ADVISORY

DTG: YYYYMMDD/hhmm VAAC: (name of VAAC

VOLCANO: TEST

PSN: UNKNOWN

AREA: (name of VAAC) VAAC AREA

SUMMIT ELEV: UNKNOWN

ADVISORY NR: YYYY/nn (actual number)

INFO SOURCE: NIL

AVIATION COLOUR CODE: NIL

ERUPTION DETAILS: NIL OBS VA DTG: DD/0150Z

OBS VA DTG: ASH NOT IDENTIFIABLE FROM SATELLITE

DATA

FCST VA CLD + 6HR: 01/0800 Z SFC/FL600 NO ASH EXP

FCST VA CLD + 12 HR : 01/1400 Z SFC/FL600 NO ASH EXP FCST VA CLD + 18 HR : 01/2000 Z SFC/FL600 NO ASH EXP

RMK: THIS IS A TEST VA ADVISORY. MWO SHOULD NOW ISSUE A TEST SIGMET

FOR VA, UNLESS THERE IS A VALID SIGMET FOR VA.

PLEASE REFER TO THE LETTER FROM ICAO AFI OFFICE DATED xxxxxx.

NXT ADVISORY: NO FURTHER ADVISORIES =

2. Example of Format of TEST Tropical Cyclone ADVISORY

TC ADVISORY

DTG: YYYYMMDD/hhmm TCAC: (name of TCAC)

TC: TEST

NR: nn (actual number)

 PSN:
 NIL

 MOV:
 NIL

 C:
 NIL

 MAX WIND:
 NIL

 FCST PSN + 06HR:
 NIL

 FCST MAX WIND + 6HR:
 NIL

FCST PSN +12 HR: NIL
FCST MAX WIND +12HR: NIL
FCST PSN +18HR: NIL
FCST MAX WIND +18HR: NIL
FCST PSN + 24 HR: NIL
FCST MAX WIND +24HR: NIL

J-7

RMK : THIS IS A TEST TC ADVISORY. MWO SHOULD NOW ISSUE A TEST SIGMET FOR TC, UNLESS THERE IS VALID SIGMET FOR TC PLEASE REFER TO THE LETTER FROM ICAO AFI OFFICE DATED XXXXXX

NXT MSG: NIL

3. Example of TEST SIGMET for Volcanic Ash

WVXXii CCCC YYGGgg

CCCC SIGMET n (nn) VALID YYGGgg/ YYGGggCCCC-

THIS IS A TEST SIGMET, PLEASE DISREGARD. TEST VA ADVISORY NUMBER XX

RECEIVED AT YY GGggz =

Example:

WVHK31 VHHH 180205

VHHK SIGMET 01 VALID 180205/180215 VHH-

THIS IS A TEST SIGMET, PLEASE DISREGARD. TEST VA DVISORY NUMBER 01 RECEIVED AT 180200Z =

4. Format of TEST SIGMET for Tropical Cyclone

WCXXii CCCC YYGGgg

CCCC SIGMET n (nn) VALID YYGGgg/YYGGgg CCCC-

THIS IS A TEST SIGMET, PLEASE DISREGARD. TEST VA DVISORY NUMBER xx RECEIVED AT YYGGggZ=

Example:

WCHK31 VHHH 180205

VHHK SIGMET 01 VALID 180205/180215 VHHH-

THIS IS A TEST SIGMET, PLEASE DISREGARD. TEST TC ADVISORY NUMBER 01 RECEIVED AT 180200Z=

5. Format of TEST SIGMET for other weather phenomena

WSXXii CCCC YYGGgg

CCCC SIGMET n (nn) VALID YYGGgg/YYGGgg CCCC

THIS IS A TEST SIGMET, PLEASE DISREGARD =

Example:

WSHK31 VHH H180200

VHHK SIGMET 04 VALID 180200/ 180210 VHHH-THIS IS A TEST SIGMET, PLEASE DISREGARD =

Note: 1) " x x" in the WMO heading to be used replaced by the respective WMO geographical

designator

2) Actual number to be used in all TEST SIGMETS

J-8

6. AFI Volcanic ash test procedure

Format of the test VAA

a) The format for the TEST VAA that will be provided by the Toulouse VAAC can be seen below. DD is the day of the month, *HH* the hour of issuance.

FVAF01 LFPW *DDHH*00 VOLCANIC ASH ADVISORY ISSUED: 200506*DD/HH*00Z VAAC: TOULOUSE

VOLCANO: FICTITIOUS

LOCATION: NIL

AREA: NIL

SUMMIT ELEVATION: NIL ADVISORY NUMBER: 2005/01 INFORMATION SOURCE: NIL AVIATION COLOUR CODE: NIL ERUPTION DETAILS: NIL

OBS ASH DATE/TIME : NIL
OBS ASH CL: NIL

FCST ASH CL+6H:NIL FCST ASH CL+12H:NIL FCST ASH CL+18H:NIL

NEXT ADVISORY: NO FURTHER ADVISORIES

REMARKS:

THIS IS A VAA TEST MESSAGE APPLICABLE TO THE WHOLE OF ICAO AFI REGION. EACH METEOROLOGICAL WATCH OFFICE, AREA CONTROL CENTRE AND FLIGHT INFORMATION CENTRE SERVING FLIGHT INFORMATION REGIONS WITHIN THE AFI REGION RECEIVING THIS MESSAGE SHOULD ISSUE AN ADMINISTATIVE MESSAGE USING THE WMO HEADER NOAF33 LFPW AND SEND IT TO THE AFTN ADDRESS LFZZMAFI TO ACKNOWLEDGE THE RECEPTION OF THIS VAA MESSAGE.

b) Template of the SIGMET (without meteorological content = acknowledgement of receipt) to be sent by the MWO/ACC/FIC to both RODBs:

TO: VAAC TOULOUSE, RODB DAKAR, RODB PRETORIA WVFR31LFPW080200

LFFF SIGMET 1 VALID 080400/081000 LFPW-LFFF PARIS FIR/UIR TEST TESTTEST ACK RECEP TEST VAA FROM VAAC TOULOUSE VOLCANO UNKNOWN AREA ICAO AFI REGION

J-9

INFO SOURCE TEST VOLCAFI
DTG 20071127/0615Z RECEIVED AT 27/0621Z
TEST VA SIGMET PLEASE DISREGARD
TEST TESTTESTTESTTESTTESTTESTTESTTEST TEST=

<u>Note</u>: Parts of the SIGMET message (acknowledgement of receipt) highlighted, must be replaced with information about the Recipients, date, your MWO/ACC/FIC and corresponding FIR.

Attachment 2 to Appendix J

EXEMPLE OF TCA TEST MESSAGE FORMAT FROM LA REUNION TCAC

KIO20 FMEE 100900 TC ADVISORY

DTG: 20090610/0900Z TCAC: REUNION

TC: TEST NR: 01 PSN: NIL MOV: NIL C: NIL

MAX WIND: NIL FCST PSN +06HR: NIL

FCST MAX WIND +06HR: NIL

FCST PSN +12HR: NIL

FCST MAX WIND +12HR: NIL

FCST PSN +18HR: NIL

FCST MAX WIND +18HR: NIL

FCST PSN +24HR: NIL

FCST MAX WIND +24HR: NIL

RMK: THIS IS A TEST TC ADVISORY. MWO SHOULD NOW ISSUE A TEST SIGMET FOR TC,

UNLESS THERE IS A VALID SIGMET FOR TC.

NXT MSG: NIL

Attachment 3 to Appendix J

SIGMET TEST PROCEDURES - Examples of TEST advisories and SIGMETs -

1. Format of TEST SIGMET for Volcanic Ash

WVXXiiCCCCYYGGgg CCCC SIGMET n(nn) VALID YYGGgg/YYGGgg CCCC– THIS IS A TEST SIGMET PLEASE DISREGARD. TEST VA ADVISORY NUMBER XX RECEIVED AT YYGGggZ=

Example:

WVSG31 GOOY 180205 GOOO SIGMET 01 VALID 180205/180215 GOOY-THIS IS A TEST SIGMET, PLEASE DISREGARD. TEST VA ADVISORY NUMBER 01 RECEIVED AT 180200Z=

2. Exemple of TEST SIGMET for Tropical Cyclone

WCXXiiCCCCYYGGgg CCCC SIGMET n(nn) VALID YYGGgg/YYGGggCCCC-THIS IS A TEST SIGMET PLEASE DISREGARD. TEST TC ADVISORY NUMBER XX RECEIVED AT YYGGggZ=

Example:

WCHK31 VHHH 180205 VHHK SIGMET 01 VALID 180205/180215 VHHH-THIS IS A TEST SIGMET PLEASE DISREGARD. TEST TC ADVISORY NUMBER 01 RECEIVED AT 180200Z=

3. Exemple of TEST SIGMET for other weather phenomena

WSXXiiCCCCYYGGgg CCCC SIGMET n(nn) VALID YYGGgg/YYGGggCCCC-THIS IS A TEST SIGMET PLEASE DISREGARD=

Example:

WSCG31 FCBB 180200 FCCC SIGMET 04 VALID 180200/180210 FCBB-THIS IS A TEST SIGMET PLEASE DISREGARD=

Attachment 4 to Appendix J

SAMPLE TABLE TO BE USED BY RODBS

AFI SIGMET TEST Summary (Reception time at RODBs)

Name of RODB : Dakar or Pretoria

Date of test : YYYY/MM/DD
Target : VA (Volcanic Ash)

VAA	Header		Received time (UTC)
TTAAii	CCCC	YYGGgg	
FVXX01	LFPW	180200	18.00.27

SIGMET		Header			Received	time
(UTC)						
TTAAii	CCCC	YYGGgg	MWO	FIR/UIR		
WVSG31	GOOY	180235	GOOY	GOOO	18:06:02	
WVCD31	FTTJ	180311	FTTJ	FTTT	18:07:58	
WVNI31	DNKN	180255	DNKN	DNKK	18:17:55	

Name of RODB : Dakar or Pretoria

Date of test : YYYY/MM/DD

Target : TC (Tropical Cyclone)

TCA	Header		Received time (UTC)
TTAAii	CCCC	YYGGgg	
FKIO01	FMEE	180200	18:08:27

SIGMET]	Header			Received	time
(UTC)						
TTAAii	CCCC	YYGGgg	MWO	FIR/UIR		
WCMG20	FMMI	180250	FMMI	FMMM18:02:	:55	
WCTN31	HTDA	180402	HTDA	HTDC	18:03:58	
WCZA31	FAJS	180356	FAJS	FAJA	18:03:44	
WCBC31	FBSK	180322	FBSK	FBGR	18:03:15	

APIRG/18 Meeting Report Report on agenda item 3.6 Appendix 3.6D

	Appendix F - PROPOSED AMENDMENTS TO OPMET INFORMATION										
						FRO	OM NON-AOP AERODROMES				
	ICAO Location Indicator	SA	SP	FC	FT	sug	Name	State	Region		
1	DAAD	Yn		Yn		Yn	BOU-SAADA	Algeria	AFI		
2	DAAS	Yn		Υn		Yn	SETIF	Algeria	AFI		
3	DAAY	Yn		Yn		Yn	MECHERIA_AIRFROCE _BASE	Algeria	AFI		
4	DABT	Yn		Yn		Yn	BATNA/MOSTEPHA_BEN_BOULAID	Algeria	AFI		
5	DAFH	Yn		Yn		Yn	HASSI_RMEL	Algeria	AFI		
6	DAOF	Yn		Yn		Yn	TINDOUF	Algeria	AFI		
7	DAOI	Yn				Yn	ECH_CHELIFF	Algeria	AFI		
8	DAOL	Yn	Yn			Yn	ORAN/TAFARAOUI	Algeria	AFI		
	DAOR	Yc	Yc	Yn		Yc	BECHAR	Algeria	AFI		
	DAOY			Yn		Yn	EL_BAYADH	Algeria	AFI		
	DATM	Yn		Yn		Yn	BORDJ_MOKHTAR	Algeria	AFI		
	DAUE	Yn		Yn		Yn	EL_GOLEA	Algeria	AFI		
	DAUL	Yn		Yn		Yn	LAGHOUT_AFB	Algeria	AFI		
	DGTK	Yn			Yn	Yn	TAKORADI	Ghana	AFI		
	DNGO	Yn			Yn	Yn	GOMBE	Nigeria	AFI		
	DNZA	Yn					ZARIA	Nigeria	AFI		
	DTNZ	Yn			Yn	Yn	ENFIDHA_/ZINE_EL_ABIDINE_BEN	Tunisia	AFI		
	DTTL	Yn				Yn	KILIBIA	Tunisia	AFI		
	DTTR	Yn		Yn		Yn	EL_BORMA	Tunisia	AFI		
	FAEL			Yn			EAST_LONDON	South_Africa			
	FAGG	Yn		Yn		Yn	GEORGE/P.O.BOTHA	South_Africa			
	FAHS			Yn			HOEDSPRUIT_AFB	South_Africa			
	FAKM	1.		Yn		Yn	KIMBERLEY_(KIMBERLEY_AIRPORT)	South_Africa			
	FAKN	Yn		Yn			KRUGER_MPUMALANGA_INT	South_Africa			
	FALM	Yn		Yn		Yn	MAKHADO	South_Africa			
	FAPN			Yn			PILANESBERG	South_Africa			
	FAPP			Yn		Yn	POLOKWANE_INTERNATIONAL	South_Africa			
	FAUT			Yn		Yn	UMTATA	South_Africa			
	FAWB FAWK			Yn Yn		Yn Yn	PRETORIA/WONDERBOOM WATERKLOOF	South_Africa South_Africa			
	FBFT	Yn		Yn Yn		Yn	FRANCISTOWN	Botswana	AFI		
	FBKE	Yn		Yn Yn			KASANE	Botswana	AFI		
	FBMN	Yn		Yn Yn		Yn	MAUN	Botswana	AFI		
_	FBSP	Yn		Yn			SELEBEI-PHIKWE	Botswana	AFI		
	FIMR	Yn			Yn	Yn	RODRIGUES/PALINE CORAIL	Mauritius	AFI		
	FMCZ	Yn		Yn		Yn	DZAOUDZI	Comoros	AFI		
	FMEP	Yn		Yn		Yn	SAINT PIERRE/PIERREFONDS	Reunion_(Fra			
	FMMS	Yn				Yn	SIANT MARIE	Madagascar	AFI		
					Yn		-	_	AFI		
		+ "							AFI		
39 40	FMNA FMST FQCH	Yn			Yn Yn Yn	Yn Yn Yn Yn	ANTSIRANANA TOLIARA CHIMOI	Madagascar Madagascar Madagascar Mozambique	,		

APIRG/18 Meeting Report Report on agenda item 3.6 Appendix 3.6D

	ICAO Location	SA	SP	FC	FT	sug	Name	State	Region
12	Indicator FQIN				Yn	Yn	INHAMBANE	Mozambique	ΛFI
	FQLC				Yn	Yn	LICHINGA	Mozambique	
	FQPB				Yn	Yn	PEMBA	Mozambique	
	FQVL				'''	Yn	VILANKULO	Mozambique	
	FVCZ			Yn		Yn	CHIREDZI/BUFFAO_RANGE	Zimbabwe	AFI
	FVKB			Yn		Yn	KARIBA	Zimbabwe	AFI
	FVMV			Yn		Yn	MASVINGO	Zimbabwe	AFI
	FVWN			Yn		Yn	HWANGE NATIONAL PARK	Zimbabwe	AFI
	FYGF			Yn		Yn	GROORFONTEIN	Namibia	AFI
	FYOA			Yn		Yn	ONDANGWA	Namibia	AFI
	FYWE			Yn		Yn	WINDHOEK/EROS	Namibia	AFI
	GCGM	Yn				Yn	LA GOMERA	Canary Island	
	GMMC	Yn				Yn	CASAMBLANCA/ANFA	Moroco	AFI
	GMMH	Yn				Yn	DAKHILA	Moroco	AFI
	GMML	Yc	Yc	Yn	Yc	-		Moroco	AFI
	GMTA	Yn		···	••	-	AL HOCEIMA	Moroco	AFI
	GOOK	Yn					KAOLACK	Senegal	AFI
	GOTK	Yn				Yn	KEDOUGOU	Senegal	AFI
	GVBA	Yn			Yn	Yn	RABIL/BOA VISTA8ISLAND	Cape Verde	AFI
	HEAR				Yn	Yn	EL ARISH	Egypt	AFI
	HEBA				Yn		ALEXANDRIA/BORG EL ARAB	Egypt	AFI
	HEPS	Yn			Yn	Yn	PORT SAID	Egypt	AFI
	HLGD				Yn	Yn	GARDABYA	Libyan Arab	AFI
	HLKF				Yn	-	KUFRA		AFI
	HLLM	Yn			Yn		TRIPOLI/MITIGA	Libyan Arab	AFI
	HRZA	Yn			Yn	Yn	KAMEMBE	Rwanda	AFI
	SA:	ME	ΓAR ι	requ	ired				
	SP:	SPE	CI re	quir	ed				
	FC:	Sho	rt TA	\F re	quir	ed			
	FT:	Lon	g TA	Fred	uire	ed			
	SUG:	SAD	IS U	ser (Guid	e			
	Yn:	Yes	- ne	w re	quir	ements	5		
	Yc:	Yes	- cu	rren	t req	uirem	ents		

APIRG/18 Meeting Report Report on agenda item 3.6 Appendix 3.6E

Appendix G - AMENDEMENT TO OPMET INFORMATION FROM NON-AOP AERODROMES

Note. - the nomenclature is based on the one provided by IATA; it does not reflect the official ICAO posisition in the regard

			FT	FX			State	Region
		¥				_		AFI
					¥	KORHOGO		AFI
¥	¥				¥	MAN	Cote d'Ivoire	AFI
¥	¥				¥	SAN_PEDRO	Cote d'Ivoire	AFI
¥	¥				¥	ALEXANDER_BAY	South-Africa	AFI
¥	¥				¥	BANGASSOU	Central-African- Republic	AFI
¥	¥				¥	MOANDA	Gabon	AFI
¥	¥		¥		¥	KINSHASHA/N'DOLO	Democratique _Republique of the Congo	AFI
¥	¥		¥		¥	MALEBO	Democratique _Republique of the Congo	AFI
¥	¥		¥		¥	MBANDAKA	Democratique _Republique of the Congo	AFI
¥	¥		¥		¥	KINDU	Democratique _Republique of the Congo	AFI
¥	¥		¥		¥	KASESE	Democratique _Republique of the Congo	AFI
¥	¥		¥		¥	KALEMIE	Democratique _Republique of the Congo	AFI
¥	¥		¥		¥	KAMINA	Democratique _Republique of the Congo	AFI
¥	¥		¥		¥	MONROVIA/SPRIGGS_PAYNE	Liberia	AFI
¥	¥		¥		¥	KAEDI	Mauritania	AFI
¥	¥		¥		¥	FARANAH	Guinea	AFI
¥	¥		¥		¥	BOKE/BARALANDE	Guinea	AFI
¥	¥		¥		¥	MALINDI	Kenya	AFI
¥	¥		¥		¥	NAIROBI/WILSON	Kenya	AFI
¥	¥		¥		¥	DONGOLA	Sudan	AFI
¥	¥		¥		¥	MWANZA	United_Republique_of Tanzania	AFI
¥	¥		¥		¥	TANGA	United_Republique_of Tanzania	AFI
MET	AR r	equi	red					
SPE	CI red	quire	ed					
Sho	rt TA	F red	quire	d				
_					er Gui	de		
Info	rmat	tion	no m	nore i	equir	red by IATA		
	¥ Y Y Y Y Y Y Y Y Y Y Y Y Y	Y Y Y Y	Y Y Y Y Y Y	Y Y Y Y Y Y	Y Y	Y Y Y Y Y Y	Y Y Y IN_GUEZZAM Y Y KORHOGO Y Y MAN Y Y ALEXANDER_BAY Y Y BANGASSOU Y Y Y MOANDA Y Y Y MOANDA Y Y Y MOANDA Y Y Y MOANDA Y Y Y MALEBO Y Y Y MBANDAKA Y Y Y KASESE Y Y Y KASESE Y Y Y KAMINA Y Y Y KARDI Y Y Y KARDI Y Y Y FARANAH Y Y Y MALINDI Y Y Y MALINDI Y Y Y MIROBI/WILSON Y Y Y Y	Y Y Y

APPENDIX 3.6E

APIRG/18 Meeting Report Report on agenda item 3.6 Appendix 3.6F

SUMMARY OF OPERATIONAL SHORTCOMINGS AND DEFICIENCIES IDENTIFIED

	Operational Shortcomings and Deficiencies	VAAC, TCAC, RODBs or MWOs
1	2	3
1	23 MWOs out of 35 in the AFI region (65,7%) did not issue any WV SIGMET during the Test period	ESAF (18): FNLU, FBSK, HBBA, HECA*, HAAB, HHAS, HKJK, HLLT*, FWLI, FQMA, FYWH, HRYR, FSIA*, HSSS*, HUEN, HTDA, FLLS, FVHA
2	29 MWOs out of 35 in the AFI region (83%) did not issue	WACAF (5): DAAL*, GCLP*, GLRB, DTTA*, FZAA, ESAF (23): FBSK, HBBA, HECA*, HAAB, HHAS,
	any WS SIGMET during the Test period	HKJK, HLLT*, FMMI, FWLI, FIMP, GMMC, FQMA, FYWH, HRYR, FSIA*, HCMM, FAJS, HSSS*, HUEN, HTDA, FLLS, FVHA WACAF (6): DAAL*, GCLP*, FZAA, DGAA, GLRB, DTTA*
3	The listed 21 MWOs (60%) have never issued any SIGMET during AFI SIGMET Tests	ESAF (17): FNLU, HBBA, HECA*, HAAB, HHAS, HKJK, HLLT*, FWLI, FQMA, FYWH, HRYR, FSIA*, HSSS*, HUEN, HTDA, FLLS, FVHA WACAF (4): DAAL*, GCLP*, FZAA, GLRB,
4	6 MWOs out of 10 TC-MWOs in the AFI region (60%) did not issue any WC SIGMET during the Test period	ESAF: FWLI, FIMP, FQMA, FSIA*, HTDC, FVHA
5	5 MWOs used GG priority indicator to disseminate WS and WV SIGMET, instead of the FF indicator	DNKK, HCMM, FTTJ, GVAC, GMMC
6	4 MWOs issued a WC SIGMET while it is not required	GMMC, DNKN, GOOY, GVAC
7	WC SIGMETs from 3 MWOs were received late at the RODBs, more than 10 mn after the advisory was issued by FMEE.	FAJS, FBSK, HKJK
8	WV SIGMETs from 11 MWOs were received late at the RODBs, more than 10 mn after the advisory was issued by LFPW	FMMI, GMMC, DNKN, DRRN, FCBB, GVAC, FIMP, FAJS, DGAA, HCMM, FTTJ
9	A real V SIGMET from RJTD received at Pretoria RODB, was confused with a WV SIGMET Test message	Pretoria RODB
10	16 SIGMET Tests were repeated at Dakar RODB during the tests	Dakar RODB
11	6 MWOs issued a SIGMET with incorrect validity period	FAJS HKJK DGAA FCBB GOOY DNKN FIMP HCMM FTTJ GVAC
12	7 MWO issued SIGMETs with an incorrect weather phenomena description	FAJS GOOY DNKN FCBB FTTJ DRRN GVAC
13	6 MWOs issued SIGMET test messages without including a line of 12 "TEST" at the end of the SIGMET message	FAJS FBSK GMMC FIMP DRRN GOOY
14	6 MWOs issued SIGMETs without including the ICAO indicator of the corresponding FIR at the beginning of the main text of the SIGMET	FBSK HKJK DGAA FAJS FIMP HCMM
15	6 MWOs issued SIGMETs without including any hyphen at the end of the line containing the validity period	HKJK DGAA GMMC FIMP HCMM GVAC
16	3 MWOs issued SIGMETs without including the MWO ICAO indicator just after the validity period	HKJK FIMP GVAC
17	1 MWO issued a SIGMET without including the word "VALID" just before the validity period	HCMM

^{*:} MWOs in the AFI region but not accredited to ESAF and to WACAF

APIRG/18 Meeting Report Report on agenda item 3.6 Appendix 3.6G

Air Navigation Deficiencies in the Meteorology Field

(REF. Air Navigation Plan - Africa-Indian Ocean region (Doc 7474)
Part IV - Meteorology (MET)

	Identification			Def	iciencies		Corr	ective action	
STATE	Requirements	Facilities or services	Description of Deficiency	Date first reporte d	Comments on deficiency	Description of corrective action	Executing body	Target date for imple- mentatio n	Priori ty for actio n
	1	2	3	4	5	6	7	8	9
ANGOLA	Requirement to provide aerodrome forecasts (AFI FASID Table MET 1A)	Angola/Luan da 4 de Fevereiro Associated MET Office	TAF of Luanda not regularly available	2003	Advice given by correspondence	Improve reliability of telecomm	INAMET and ENANA	As soon as possible	A
BURUNDI	Requirement to provide automated equipment for measuring or assessing, as appropriate, and for monitoring and remote indicating of surface wind, visibility, runway visual range, height of cloud base, air and dew-point temperatures and atmospheric pressure at Busumbura aerodrome with a runway intended for Category II instrument approach and landing operations in accordance with ICAO Annex 3, Chap 4, para. 4.1.5 and 4.6.3.1	Burundi/ Busumbura International Airport	MET station located very far from the runway and among buildings	2006	Data observed not representative of weather conditions along the runway. Unreliable exchange of data to users	Install an automatic weather observing system with sensors appropriately located. Install a MET message distribution system.	Meteorologi cal Services Department	2007	U
CAMEROON	Requirement to provide runway visual range (RVR) assessments at the touchdown zone and the mid-point of the runway at N'Djamena International Airport, intended for Category II (ILS) instrument approach and landing operations in accordance with Annex 3, Chap. 4, para. 4.6.3.4 b) and Cameroon AIP	Cameroon, Douala International Airport	Airport fence damaged resulting in vandalism of visibility, RVR and cloud base height sensors. No RVR sensor at the touchdown zone	08/2010	Advice given during the mission	1. Repairs to the fence and replacement of visibility, RVR and height of cloud base sensors. 2. Installation of new sensors RVR area of the midpoint of the runway	ASECNA	1. Juin 2011 2. Décembre 2011	υ

	Identification	Identification Deficiencies					Cor	rective action	
STAT E	Requirements	Facilities or services	Description of Deficiency	Date first reporte d	Comments on deficiency	Description of corrective action	Executing body	Target date for imple- mentation	Priori ty for actio n
	1	2	3	4	5	6	7	8	9
N	Requirement to provide meteorological information to aerodrome control tower, approach control unit and flight information centre in accordance with ICAO Annex 3, App. 9, para. 1.1, 1.2 and 1.3	Cameroon, Douala Internationa I Airport	Aerodrome Warning (AD WRNG) and wind shear (WS WRNG) reports issued by Douala Aerodrome MET Office do not reach ATS units and ADC-SA premises.	08/2010	Advice given during the mission	Display warning reports (AD WRNG and WS WRNG) in the premises of ADC- SA	ADC- SA and ASECNA	December 2011	U
CAMEROON	Requirement to report the information related to pre-eruption volcanic activity, or a cessation thereof and/or volcanic ash in the atmosphere and send this information as quickly as practicable to its associated Douala ACC, Brazzaville MWO and Toulouse VAAC: ICAO Annex 3, para. 3.6	Cameroon, Douala Internationa l Airport	No letter of agreement has been established between the CCAA, ASECNA and the Observatory of the Institute of Geological and Mining Research (IRGM) in order to collect and send information relating to volcanic eruptions to the Brazzaville MWO and Toulouse VAAC on time.	08/2010	Advice given during the Mission	Arrange for a letter of agreement to be signed between the CCAA, ASECNA and the Volcano Observatory of the Institute of Geological and Mining Research (IRGM)	CCAA, ASECNA, IRGM/ Volcano Observatory	December 2011	U
CAPE VERDE	Requirement to provide automated equipment for measuring or assessing, as appropriate, and for monitoring and remote indicating of surface wind, visibility, runway visual range, height of cloud base, air and dew-point temperatures and atmospheric pressure at Sal aerodrome with a runway intended for Category II instrument approach and landing operations in accordance with ICAO Annex 3, Chap 4, para. 4.1.5 and 4.6.3.1	Cape Verde/Sal Internationa l Airport.	Visibility data, RVR, cloud base height, air temperature, dew point and pressure are not provided by an automatic weather observing system at Sal International airport equipped with an ILS	09/2009	Advice given during CODEVME T Mission	Install an automated weather observing system with sensors appropriately located.	INMG/ ASA	2011	U

APIRG/18 Meeting Report Report on agenda item 3.6 Appendix 3.6G

	Identification			De	ficiencies		Cori	rective action	n
STATE	Requirements	Facilities or services	Description of Deficiency	Date first reporte d	Comments on deficiency	Description of corrective action	Executing body	Target date for imple- mentatio n	Priorit y for action
	1	2	3	4	5	6	7	8	9
CAPE VERDE	Requirements for Surface wind, RVR and air pressure displays relating to each sensor to be located in the meteorological station with corresponding displays in the appropriate air traffic services units. The displays in the meteorological station and in the air traffic services units to be related to the same sensors in accordance with ICAO Annex 3. para. 4.1.5 and App. 3 para. 4.1.2.1, 4.3.3.1 and 4.7.1	Cape Verde/Sal International Airport	The meteorological parameters displayed in the control tower and those displayed in the aerodrome meteorological centre and used for issuance of observation messages METAR, MET REPORT, SPECI and SPECIAL are from two different sources of observations: the Meteorological observation station and an automatic observing system under demonstration.	09/2009	Advice given during CODEVMET Mission	Use the same sensors for the measurement of meteorological parameters to be displayed in ATS units and the aeronautical meteorological station	INMG/ ASA	2011	U
	Requirements to use local routine and special reports MET REPORT and SPECIAL in the meteorological information used pour l'ATIS in accordance with Annex 11, chap. 4, para. 4.3.6.1, g) and Annex 3, Chap. 4 para. 4.3.2 and 4.4.2	Cape Verde/Sal International Airport	Meteorological information used to issue ATIS are not the local routine and special reports MET REPORT and SPECIAL	09/2009	Advice given during CODEVMET Mission	Use local routine and special meteorological reports to issue ATIS information (ATIS voice and D-ATIS)	ASA INMG	2011	A
СНАВ	Requirement to provide meteorological information to aerodrome control tower, approach control unit and flight information centre in accordance with ICAO Annex 3, App. 9, para. 1.1, 1.2 and 1.3	Chad, N'Djamena International Airport	Aerodrome Warning (AD WRNG) and wind shear (WS WRNG) reports are not displayed in the control tower and at the ATS units.	02/2010	Advice given during Sate Mission	Display warning reports (AD WRNG and WS WRNG) at the control tower and in the premises of the airport manager.	ASECNA	2011	U

	Identification			Defi	ciencies		Cor	rective action	ı
STATE	Requirements	Facilities or services	Description of Deficiency	Date first report ed	Comments on deficiency	Description of corrective action	Executing body	Target date for imple- mentatio n	Priority for action
	1	2	3	4	5	6	7	8	9
СНАД	Requirement to provide runway visual range (RVR) assessments at the touchdown zone and the mid-point of the runway at N'Djamena International Airport, intended for Category II (ILS) instrument approach and landing operations in accordance with Annex 3, Chap. 4, para. 4.6.3.4 b)	Chad, N'Djamena International Airport	Even though N'Djamena International Airport is intended for Category II (ILS) instrument approach and landing operations, RVR assessments are not provided at the mid-point of the runway.	02/2010	Advice given during Sate Mission	Install RVR sensor at the mid-point of the runway	ASECNA	2010	A
СН	Requirement to collect, process and relay special air reports in accordance with Annex 3 Chapter 5, para 5.1, 5.2-b), 5.5, 5.8 and 5.9	Chad, N'Djamena International Airport	special aircraft observations and reports are not collected, processed and redistributed	02/2010	Advice given during Sate Mission	- Update and implement the provisions of the ATS/MET service agreement - Encourage ATS/MET/pilots coordination meetings	ADAC et ASECNA	2011	В
COMOROS	Requirement to provide automated equipment for measuring or assessing, as appropriate, and for monitoring and remote indicating of surface wind, visibility, runway visual range, height of cloud base, air and dew-point temperatures and atmospheric pressure at Sal aerodrome with a runway intended for Category II instrument approach and landing operations in accordance with ICAO Annex 3, Chap 4, para. 4.1.5 and 4.6.3.1	Comoros/ Prince Said Ibrahim International Airport of Moroni	Moroni International Airport equipped with a category II approach and landing operations instrument, is not using a proper automated equipment for measuring, assessing, monitoring and remote indicating of MET parameters	09/ 2009	Advice given during Sate Mission	Install an automated aerodrome weather observing system with sensors and display located at required places for the provision of operational MET information	ASECNA	December 2010	U
ວວ	Requirement to provide runway visual range (RVR) assessments at the touchdown zone and the mid-point of the runway of Prince Said Ibrahim International Airport of Moroni, intended for Category II instrument approach and landing operations in accordance with Annex 3, Chap. 4, para. 4.6.3.4 b)	Comoros/ Prince Said Ibrahim International Airport of Moroni	Runway visual range (RVR) assessments are not representative of the touchdown zone and the midpoint of the runway intended for Category II instrument approach and landing operations	09/ 2009	Advice given during the mission	1°) Introduce manual assessment of RVR in accordance with ICAO Doc. 9328. Install RVR sensor at the touchdown zone and the mid-point of the runway	ASECNA	December 2010	U

	Identification			Defic	ciencies		Corrective action		
STATE	Requirements	Facilities or services	Description of Deficiency	Date first reported	Comments on deficiency	Description of corrective action	Executin g body	Target date for imple- mentatio n	Priori ty for actio n
	1	2	3	4	5	6	7	8	9
COMORO	Requirement to provide aerodrome forecasts (TAF) in accordance with AFI FASID MET Table 1A	ecasts (TAF) in accordance with AFI SID MET Table 1A Comoros/ Prince Said Ibrahim International Airport of Moroni quirement to provide runway visual Congo, Ru		09/ 2009	Advice given during the mission	Issue four TAF every day	ASECNA	December 2010	U
	Requirement to provide runway visual range (RVR) assessments at the touchdown zone and the mid-point of the runway of Brazzaville International Airport, intended for Category II instrument approach and landing operations in accordance with Annex 3, Chap. 4, para. 4.6.3.4 b)	0 /	Runway visual range (RVR) is not assessed at the mid-point of the runway of Brazzaville International Airport, intended for Category II instrument approach and landing operations	08/2008	Advice given during the mission	Install RVR sensor at the mid-point of the runway.	ASECNA	2009	U
CONGO	Requirement to provide VOLMET broadcast at Brazzaville International Airport (VOLMET), in accordance with ICAO Doc 7474 Volume II, Part V, Table ATS 2A	Congo, Brazzaville International Airport	The VOLMET broadcast service is not operational	08/2008	Deficiency identify during ICAO WACAF mission	Re-establish the VOLMET broadcast service in the Brazzaville FIR	ASECNA	2009	U
O	Requirement to collect, process and relay special air reports in accordance with Annex 3 Chapter 5, para 5.1, 5.2, 5.3.2, 5.4.1, 5.5, 5.7, 5.8 and 5.9	Congo, Brazzaville International Airport	Aircraft observation and reports are not collected, processed and relayed	08/2008	Advice given during the mission	Necessary arrangements between the MET authority and the appropriate ATS authority be made.	ANAC, ASECNA , Airlines	2009	U
	Requirement to provide Automatic Terminal Information Service (ATIS) in accordance with ICAO Doc 7474 Volume II, FASID AFI, Part III - Tableau AOP 1.	Congo, Brazzaville International Airport	The ATIS service is not implemented at Brazzaville International Airport	08/2008	Deficiency identify during ICAO WACAF mission	Install and implement an operational ATIS system	ASECNA	2009	В

	Identification			Defic	iencies		Corrective action		
STATE	Requirements	Facilities or services	Description of Deficiency	Date first reported	Comments on deficiency	Description of corrective action	Executin g body	Target date for imple- mentatio n	Priori ty for actio n
	1	2	3	4	5	6	7	8	9
	Requirement to provide automated equipment for measuring or assessing, as appropriate, and for monitoring and remote indicating of surface wind, visibility, runway visual range, height of cloud base, air and dew-point temperatures and atmospheric pressure at Sal aerodrome with a runway intended for Category II instrument approach and landing operations in accordance with ICAO Annex 3, Chap 4, para. 4.1.5 and 4.6.3.1	Djibouti/ Djibouti International Airport	Djibouti International Airport equipped with a category II approach and landing operations instrument, is not using an automated equipment for measuring, assessing, monitoring and remote indicating of MET parameters	09/ 2009	Advice given during the mission	Install an automated aerodrome weather observing system with sensors and display located at required places for the provision of operational MET information	AID- DPW	December 2010	U
DJIBOUTI	Requirement to provide runway visual range (RVR) assessments at the touchdown zone and the mid-point of the runway of Djibouti International Airport of Moroni, intended for Category II instrument approach and landing operations in accordance with Annex 3, Chap. 4, para. 4.6.3.4 b)	Djibouti/ Djibouti International Airport	Runway visual range (RVR) assessments are not representative of the touchdown zone and the mid-point of the runway intended for Category II instrument approach and landing operations	09/2009	Advice given during the mission	1°) Introduce manual assessment of RVR in accordance with ICAO Doc. 9328. Install RVR sensor at the touchdown zone and the midpoint of the runway	AID- DPW	December 2010	U
	Requirement to issue local routine and special reports in accordance with Annex 3, chap. 4, para. 4.3.1, 4.3.2 a) et 4.4.2 a)	Djibouti/ Djibouti International Airport	Local routine and special reports (MET REPORT) and SPECIAL) are not issued	09/ 2009	Advice given during the mission	Issue local routine and special reports (MET REPORT) and SPECIAL)	AID- DPW	June 2010	U

	Identification				Defic	iencies	Correc	ctive action	
STATE	Requirements	Facilities or services	Description of Deficiency	Date first reporte d	Comments on deficiency	Description of corrective action	Executing body	Target date for imple- mentati on	Priori ty for actio n
	1	2	3	4	5	6	7	8	9
DJIBOUTI	Requirement to issue aerodrome and wind shear warnings and wind shear alert in accordance with Annex 3, chap. 7, para. 7.3 et 7.4 et App. 6 Table A6-2 et A6-3	Djibouti/ Djibouti Internationa I Airport	Aerodrome and wind shear warnings (AD WRNG, WS WRNG) and wind shear alert are not issued at Djibouti International Airport	07/ 2009	Advice given during the mission	sensitize forecasters and observers in the issuance and dissemination of messages and WS WRNG AD WRNG issue and disseminate WS WRNG and AD WRNG information and wind shear alert; develop and enforce a letter of service agreement between the MET and ATS (TWR, CCR, Office of the runway,) in order inter alia to promote the regular routing of aircraft reports on wind shear at landing or take off, to assess RVR, etc 4. consider the possibility of installing, after a survey with users, at Djibouti Airport, a wind shear	1. AID-DPW 2. AID-DPW 3. DACM et AID-DPW 4. DACM et AID-DPW	1. June 2010 2. June 2010 3. June 2010 End 2010	U U U
Ira	Requirement to provide flight documentation in accordance with AFI FASID Table MET 7 (Doc 7474 Volume II, FASID AFI)	Djibouti/ Djibouti Internationa l Airport	Flight documentation is provided from a public non- secured website ADDS	07/2009	Advice given during the mission	In the short term, a SADIS FTP service shall be accessed from the WAFC London to extract required data for the provision of flight documentation. Access procedures are described on the following Website http://www.icao.int/anb/sadisopsg/sadis%20ftp%2 Oservice%20v4.0.pdf In the medium term, install a SADIS VSAT station with the required SADIS workstation software:	AID-DPW	SADIS FTP: avant fin juin 2010 -Station VSAT SADIS 2G: fin 2010	A

	Identification				Deficiencie	es	Correc	tive action	
STATE	Requirements	Facilities or services	Description of Deficiency	Date first reporte d	Comments on deficiency	Description of corrective action	Executing body	Target date for imple- mentati on	Priori ty for actio n
	1	2	3	4	5	6	7	8	9
	Requirement to provide runway visual range (RVR) for runway intended for non-precision or Category I approach and landing Operations (Annex 3, Chapter 4, para. 4.6.3. 4 a), 4.6.3.5 and Appendix 3, para.4.3.6.4).	The Gambia/ Banjul/ Yundum Internationa l Airport.	Runway visual range (RVR) is not assessed and reported during periods of reduced visibility.	30/07/2 007	Reported by the State concerned from a survey questionnaire, advice given during State mission, further advice given CODEVMET 9/2009.	In the short term: Training of MET personal for manual assessment and reporting of RVR, or In the medium term: Installation of a RVR measurement, assessment and reporting equipment recommended.	Civil Aviation Authority and MET, The Gambia.	2009	U
THE GAMBIA	Requirement to report visibility along the runway in local routine and special reports: Annex 3, Appendix 3 para; 4.2.4.2.	The Gambia, Banjul/Yundum Internationa l Airport.	MET station located very far from the runway and behind a tree.	07/2007	Data observed not representative of weather conditions along the runway. Advice given during State Mission and CODEVMET Project 9/2009.	Install an automatic weather observing system with sensors appropriately located.	GCAA (Gambia Civil Aviation Authority).	2012	U
HT	Requirement to relay air reports: Annex 3 Chapter 5, para.5.8.	The Gambia, Banjul/ Yundum Internationa l Airport.	Aircraft observations and reports are not collected, processed and disseminated.	07/2007	Advice given during State Mission.	Necessary arrangements between the MET authority and the appropriate ATS authority be made.	GCAA (Gambia Civil Aviation Authority).	2010	В
	Requirement to measure and report wind direction and speed Annex 3 Chapter 4 para.4.6.11.	The Gambia, Banjul/ Yundum Internationa l Airport.	Wind direction and speed are estimated due to breaking of wire around the runway.	16/09/ 2009	Reported to CODEVMET Mission, advice given for immediat solution.	Short Term: Purchase wire and connect at the selected point to restore measurement and reading at MET and controlo Tower. Medium Term: Installation of automatic weather observing system.	GCAA and MET the Gambia.	11//200 9 2012	U

	Identification				Deficiencie	es	Correc	tive action	
STATE	Requirements	Facilities or services	Description of Deficiency	Date first reporte d	Comments on deficiency	Description of corrective action	Executing body	Target date for imple- mentati on	Priori ty for actio n
	1	2	3	4	5	6	7	8	9
	Requirement to issue aerodrome warnings (AW) and wind shear warning Annex 3 Chapter 7 para.7.3, 7.4 App.6 Table A6.2 and A6.3.	The Gambia, Banjul/ Yundum Internationa l Airport.	No provision for issuance of AW.	16/09/ 2009	Deficiency assessed during CODEVMET mission, advice given.	Short term, write procedures for issuance of AD and implement immediately.	GCAA and MET The Gambia.	When required starting from 11/2009	U
THE GAMBIA	Requirement to issue trend forecasts as contained in AFI FASID Table MET 1 A.	The Gambia, Banjul/ Yundum Internationa l Airport.	No provision to issue trend forecast.	16/09/2 009	Deficiency assessed during CODEVMENT Project, advice given.	Writing required procedures to follow for issuance of Trend forecasts.	GCAA and MET The Gambia	12/2009	A
	Requirement to provide MET Reports to ATS Units Annex 3 Chapter 10 para. 10.1.1.	The Gambia, Banjul/ Yundum Internationa l Airport.	Provision of MET reports to ATS Units deficient, messages carried by hand and no wind display at Control Tower.	16/09/2 009	Deficiency assessed during CODEVMET Project, advice given.	Repair the internal communication system and the wind measurement system. Medium Term Acquisition of new internal communication system.	GCAA and MET the Gambia GCAA and MET	12/2009 2011	Ŭ
GHANA	Requirement to disseminate SIGMET information in accordance with the provisions in the AFI FASID Table 2B.	Ghana, Accra Kotoka International Airport (KIA	SIGMET information issued by Accra MWO is not disseminated properly and the AMBEX procedures are not well known by the telecommunicatio n staff for the dissemination of OPMET information	March 2010	Advice given during State Mission and a new version of the AMBEX Scheme was provided	Disseminate SIGMET information in accordance with AMBEX scheme and AFI FASID Table 2B.	GMet	12/2010	U

	Identification]	Deficiencies		Correc	tive action	
STATE	Requirements	Facilities or services	Description of Deficiency	Date first reported	Comments on deficiency	Description of corrective action	Executing body	Target date for imple- mentati on	Priori ty for actio n
	1	2	3	4	5	6	7	8	9
GHANA	Requirement to provide meteorological parameters affecting landing and take- off operations as surface wind, visibility, runway visual range (RVR), height of cloud base, air and dew-point temperatures and atmospheric pressure from an integrated automatic system for acquisition, processing, dissemination and display in real time: ICAO Annex 3, Chap. 4, para. 4.1.5	Ghana, Accra Kotoka International Airport (KIA)	Surface wind, visibility, runway visual range (RVR), height of cloud base, air and dew-point temperatures and atmospheric pressure are not provided from an integrated automatic system for acquisition, processing, dissemination and display in real time at Accra International Airport	March 2010	Procurement for the purchase of an integrated automatic system underway (Letter N° PPA/CEO/ 436/10 of 22 February 2010 from the Public Procurement Authority)	Install an automatic integrated observing system on AKIA runway (ILS Cat 2) with sensors appropriately sited in accordance with the provision in ICAO Annex 3, Chap 4, para 4.1.5 and 4.6.3.1 and Appendix 3 para; 4.2.4.2	GMet (Ghana Meteorologic al Agency)	12/2010	U
5	Requirement to provide runway visual range (RVR): Annex 3, Chapter 4, para. 4. 6.3	Ghana, Accra Kotoka International Airport (KIA	Runway visual range (RVR) is not assessed and reported	March 2010	Advice given during State Mission	Install a RVR assessment and reporting system	GMet	12/2010	U
	Requirement to issue compliant local routine report (MET REPORT) and local special report (SPECIAL) in accordance with provisions in ICAO Annex 3, Table 3-1	Ghana, Accra Kotoka International Airport (KIA	MET REPORT and SPECIAL are not compliant with Annex 3, Table 3-1	March 2010	Advice given during the mission	Issue compliant local routine and special reports and display them at the MET Office and at all ATS units	GMet	12/2010	U
GUINEA	Requirement to provide automated equipment for measuring or assessing, as appropriate, and for monitoring and remote indicating of surface wind, visibility, runway visual range, height of cloud base, air and dew-point temperatures and atmospheric pressure at Sal aerodrome with a runway intended for Category II instrument approach and landing operations in accordance with ICAO Annex 3, Chap 4, para. 4.1.5 and 4.6.3.1	Republic of Guinea, Conakry International Airport.	Conakry International Airport equipped with a category II approach and landing operations instrument, is not using an automated equipment for measuring, assessing, monitoring and remote indicating of MET parameters	09/2009	Advice given during CODEVMET mission	Install an automatic integrated observing system on Conakry International Airport runway (ILS Cat 2) with sensors appropriately sited in accordance with the provision in ICAO Annex 3, Chap 4, para 4.1.5 and 4.6.3.1 and Appendix 3 para; 4.2.4.2	DNAC and DNM	December 2011	U

	Identification				Deficiencies		Corre	ctive action	
STATE	Requirements	Facilities or services	Description of Deficiency	Date first reported	Comments on deficiency	Description of corrective action	Executing body	Target date for imple- mentati on	Priori ty for actio n
	1	2	3	4	5	6	7	8	9
	Requirement to issue compliant local routine report (MET REPORT) and local special report (SPECIAL) in accordance with provisions in ICAO Annex 3, Table 3-1	Republic of Guinea, Conakry International Airport.	MET REPORT and SPECIAL are not compliant with Annex 3, Table 3-1	09/2009	Advice given during CODEVMET mission	Issue compliant local routine and special reports and display them at the MET Office and at all ATS units	DNM	Before December 2010	U
	Requirement to provide meteorological information to aerodrome control tower, approach control unit and flight information centre in accordance with ICAO Annex 3, App. 9, para. 1.1, 1.2 and 1.3	Republic of Guinea, Conakry International Airport.	Aerodrome Warning (AD WRNG) and wind shear (WS WRNG) reports are not displayed in the control tower and at the ATS units	09/2009	Advice given during CODEVMET mission	Display warning reports WRNG AD and WS WRNG in the existing system for display of weather information of the control tower of N'djamena.	DNM	Before Decemb er 2010	A
GUINEA	Requirement to provide flight documentation in accordance with AFI FASID Table MET 7 (Doc 7474 Volume II, FASID AFI)	Republic of Guinea, Conakry Internationa l Airport	Flight documentation is provided from a public non-secured website ADDS	09/2009	Advice given during CODEVMET mission	In the short term, a SADIS FTP service shall be accessed from the WAFC London to extract required data for the provision of flight documentation. Access procedures are described on the following Website http://www.icao.int/anb/sadisopsg/sadis%20ftp%20service%20v4.0.pdf In the medium term, install a SADIS VSAT station with the required SADIS workstation software:	DNAC, DNM, ANA, FIR Roberts, SOGEAC	- SADIS FTP before Decemb re 2010 - VSAT SADIS before Decembre 2011	A
	Requirement to issue OPMET information from the following AOP aerodromes Kankan, Labé, N'Nzérékoré in accordance with ICAO Doc 7474 Volume II, FASID AFI, Part III - Tableau AOP 1.	Republic of Guinea, Conakry Internationa I Airport	OPMET information from AOP aerodromes Kankan, Labé, N'Nzérékoré is not issued 24h a day	09/2009	Advice given during CODEVMET mission	issue METAR and SPECI from AOP aerodromes Kankan, Labé and N'Nzérékoré	DNAC, DNM and ANA	Before December 2015	В

	Identification]	Deficiencies		Correc	tive action	
STATE	Requirements	Facilities or services	Description of Deficiency	Date first reported	Comments on deficiency	Description of corrective action	Executing body	Target date for imple- mentati on	Priori ty for actio n
	1	2	3	4	5	6	7	8	9
	Requirement to measure and report wind in accordance with provisions contained in Annex, Chapter 4 para 4.6.1.12	Guinée Bissau, Osvaldo Vieira International Airport	The wind sensors are installed on the top of the control tower and wind information is not representative of the condition along the runway.	10/2009	Advice given during CODEVMET mission	Install wind sensors at the touch down zone	ASECNA MET Administration	2011	U
GUINEA BISSAU	Requirement to issue aerodrome warnings (AD WRNG) and Wind Shear warnings (WS WRNG) as contained in provisions of Annex 3 Chapter 7 para 7.3.1 and 7.4.1 and App. 6 Table A6.2, A6.3	Guinée Bissau, Osvaldo Vieira International Airport	AD WRNG and WS WRNG are not issued at Osvaldo Vieira International Airport	10/2009	Advice given during CODEVMET mission	Short term: Writing of procedures for issuance of AW and WS Warnings and implement immediately. Medium term: Acquisition of MET Radar and wind shear detection equipment	AAC, ASECNA, Administratio n MET	12/2009	U
GUINE	Implementation of MET facilities and services AFI/7 Rec. 14/10	Guinée Bissau, Osvaldo Vieira International Airport	Lack of personnel to ensure METY services to aviation properly	10/2009	Advice given during CODEVMET mission	Provide sufficient number of MET personnel	ASECNA et MET	2011	A
	Requirement to issue aerodrome forecasts (TAF) at Osvaldo Vieira International Airport:Annex 3 Chap. 9, para 9.13a)	Guinée Bissau, Osvaldo Vieira International Airport	TAF of Bissau issued by Dakar aerodrome meteorological Office in accordance with a bilateral agreement resulting in a lack of qualified MET personnel	1995 et 10/2009	Advice given during CODEVMET mission	Provide sufficient number of MET personnel	ASECNA, ACC, ENAG and MET	2012	A
LESOTHO	Implementation of MET facilities and services AFI/7 Rec. 14/10	Lesotho/Mase ru/Moshoesho e	Anemometer on RWY 04 has been unserviceable for many months	2003	Advice given through mission	Install a new sensor with displays at appropriate ATC and MET positions	Lesotho	As soon as possible but not later than 2007	A

	Identification]	Deficiencies		Correc	ctive action	
STATE	Requirements	Facilities or services	Description of Deficiency	Date first reported	Comments on deficiency	Description of corrective action	Executing body	Target date for imple- mentati on	Priori ty for actio n
	1	2	3	4	5	6	7	8	9
	Requirement to re-establish the Meteorological Watch Office (MWO) of Robertsfield in accordance with Annex 3, Chap. 3, para. 3.4.1 and ICAO Doc 7474, Volume II, AFI FASID Table MET 1B.	Liberia/ Robertsfield International Airport.	The meteorological watch office (MWO) has not been re-established and the Liberian Administration has not arranged for another contracting State to provide SIGMET.	10/2009	Advice given during the mission and a draft Agreement provided for the issuance of SIGMET by an adjacent MWO	Reach an agreement with the nearest MWO for the provision of meteorological watch services including SIGMET for an interim period of time. Re-establish the MWO in the medium term	LCAA and MET Authority	-Short term: End Novem ber 2009	U
LIBERIA	Requirement to provide runway visual range (RVR) assessments at the touchdown zone and the mid-point of the runway of Robertsfield International Airport intended for Category II instrument approach and landing operations in accordance with Annex 3, Chap. 4, para. 4.6.3.4 b)	Liberia/ Robertsfield International Airport.	Runway visual range (RVR) is not assessed and reported during periods of reduced visibility.	10/2009	Advice given during the mission.	In the short term: Training of MET personal for manual assessment and reporting of RVR, and In the medium term: Installation of a RVR measurement, assessment and reporting equipment recommended.	LCAA, Meteorologic al Authority and RIA	-Short term: Novem ber 2009 - Medium term: 2012	U
	Requirement to provide appropriate sensors of the automated equipment for measuring, assessing, monitoring and remote indicating visibility, runway visual range (RVR) and height of cloud base at the required in accordance with Annex 3, Chap 4, para. 4.1.5 and 4.6.3.1 and App. 3 para; 4.2.4.2	Liberia/ Robertsfield International Airport.	Except the wind sensor, the other required sensors of the automatic weather observing system, are not installed to support approach, landing and take-off operations.	10/2009	Advice given during the mission.	Install the required sensors of the automatic weather observing system at appropriate location	LCAA, Meteorologic al Authority and RIA	End of April 2010	U

	Identification				Defi	ciencies	Correc	tive action	
STATE	Requirements	Facilities or services	Description of Deficiency	Date first reporte d	Comments on deficiency	Description of corrective action	Executing body	Target date for imple- mentati on	Priori ty for actio n
	1	2	3	4	5	6	7	8	9
	Requirement to provide briefing, consultation and flight documentation to flight crew members and/or other flight operations personnel in accordance with Annex 3, Chap. 3, para. 3.3.2 d) and Chap. 9, para. 9.3	Liberia/ Robertsfield Internationa l Airport.	Briefing, consultation and flight documentation are not provided to flight crew members and/or other flight operations personnel.	10/2009	A draft statement on the re- establishme nt of the AMO and the MWO established.	Provide briefing, consultation and flight documentation to flight crew members and other flight operations personnel, and equip the AMO and the future MWO with a high speed Internet access and required MET systems listed in Annex 3 Chap. 9 para. 9.1.3 h) and i). The AMO/MWO should be installed in a suitable room having a direct access to the AIS Office itself having direct access to the apron	LCAA, MET Authority, RIA and	End of April 2011	A
	Requirement to collect, processed and disseminated aircraft observations and reports (AIREP) in accordance with Annex 3, para. 5.1, 5.2, 5.3, 5.4, 5.5, 5.6, 5.7, 5.8 and 5.9	Liberia/ Robertsfield Internationa l Airport.	Aircraft observations and reports (AIREP) are not collected, processed and disseminated at Roberts MWO.	10/2009	Advice given during the Mission.	Develop and implement a service agreement for air traffic services, aeronautic information services and aeronautical MET services at Robertsfield International Airport in accordance with ICAO DOC 9377; Initiate regular meetings between the MET authorities, ATS units and appropriate local airlines.	LCAA, RFIR, RIA	Februar y 2010	A
LIBERIA	Requirement to provide reliable data source for the preparation of aviation weather forecasts in accordance with Annex 3, Chap. 9, para. 9.1.3 c), e), g), h) and i).	Liberia/ Robertsfield Internationa l Airport.	Reliable data sources are not available for the preparation of aviation weather forecasts such as SIGMET, aerodrome warnings, Trend forecast, TAFs, flight documentation, etc	10/2009	Advice given during the Mission.	Supply the meteorological information to operators and flight crew members in accordance with the provisions contained in ICAO Annex 3, Chap. 9, para. 9.1.3 c), e), g), h) and i).	MET	2010	В
	Requirement to use forecasts issued by the WAFCs in the preparation of flight documentation, whenever these forecasts cover the intended flight path in respect of time, altitude and geographical extent, in accordance with Annex 3, App. 2, para. 2.1.1	Liberia/ Robertsfield Internationa l Airport.	The Roberts AMO does not receive any WAFS products for the provision of flight documentation.	10/2009	Advice given during the Mission.	Short Term: Use SADIS FTP service. Access procedures are described on the following Website: http://www.icao.int/anb/sadisopsg/SADIS%20FTP%20Service%20V4.0.pdf Medium Term: Provide AMO/MWO with SADIS 2G VSAT equipment and compliant SADIS workstation software in accordance with SADISOPSG/9 conclusion 9/15 and SADISOPSG/10 conclusion 10/4	MET Authority and RIA	11//200 9 2012	В

	Identification	1		Deficiencies			Corr	ective action	
STA TE	Requirements	Facilities or services	Description of Deficiency	Date first reported	Comments on deficiency	Description of corrective action	Executing body	Target date for imple- mentation	Priority for action
	1	2	3	4	5	6	7	8	9
	Requirements for safety oversight in the area of meteorological service for air navigation in Islamic Republic of Mauritania, Nouakchott, Nouadhibou, (USOAP, 2008) Republic of Mauritania, Nouadhibou, Atar, Nema and Zoueratt Airports Requirement to implement Requirement to implement Islamic Republic of Mauritania, Nouakchott, Services suppliers. In addition, inspection procedures applicable to ensure effective implementation of safety oversight system as well as verification checklists and inspection schedules are not yet developed (corrective action planned in November 2010) Requirement to implement Islamic FASID MET Table 1A of the AFI Air Nevice tier Plan is not established and implemented a system to ensure effective safety oversight of MET services suppliers. In addition, inspection procedures applicable to ensure effective implementation of safety oversight system as well as verification checklists and inspection schedules are not yet developed (corrective action planned in November 2010)		02/2011	Advice given during the Mission.	Recruit MET inspectors to monitor operational requirements	ANAC	November 2011	U	
MAURITANIA	Requirement to implement MET service for air navigation in three aerodromes listed in AFI Plan (AFI FASID MET Table 1A).	Islamic Republic of Mauritania, Nouakchott, Nouadhibou, Atar, Nema and Zoueratt Airports	FASID MET Table 1A of the AFI Air Navigation Plan, is not implemented in three aerodromes listed in the plan: Atar, Nema and Zoueratt	02/2011	Advice given during the Mission.	Develop human and material resources necessary for the issuance and dissemination of OPMET from three aerodromes (Atar, Nema and Zoueratt).	ANAC/ ONM/	August 2012	В
	Requirement to establish and implement from 15 November 2012, a properly organized quality system comprising procedures, processes and resources necessary to provide for the quality management of the meteorological information to be supplied to the users (ICAO Annex 3, para 2.2.3.)	Islamic Republic of Mauritania, Nouakchott, Nouadhibou, Atar, Nema and Zoueratt Airports	The quality management system (QMS) for MET service is not yet implemented by ANAC, the National Meteorological Office (ONM) and ASECNA	02/2011	Advice given during the Mission.	Train local trainers in QMS and implement the QMS before November 15, 2012	ANAC (oversight) ONM (Service provider) ASECNA (Service provider)	November 2012	U

	Identification			De	ficiencies		Со	Corrective action		
STAT E	Requirements	Facilities or services	Description of Deficiency	Date first reported	Comments on deficiency	Description of corrective action	Executin g body	Target date for imple- mentation	Priori ty for actio n	
	1	2	3	4	5	6	7	8	9	
MAURITANIA	Requirement to provide runway visual range (RVR) assessments at the touchdown and the mid-point zones of the runway at Nouakchott International Airport, intended for Category II (ILS) instrument approach and landing operations in accordance with Annex 3, Chap. 4, para. 4.6.3.4 b) and Mauritania AIP	Islamic Republic of Mauritania, Nouakchott	RVR is not provided at the midpoint zone of the runway intended for operations in Nouakchott approach and instrument landing in Category II (ILS) in accordance with AIP Mauritania (GQNN AD 2.19 of 06/05/2010).	02/2011	Advice given during the Mission.	Install a system for assessing RVR in the midpoint zone of the at Nouakchott runway.	ASECNA	Before November 2011	A	
NIGER	Requirement to provide runway visual range (RVR) assessments at the touchdown zone and the mid-point of the runway at Niamey International Airport, intended for Category II (ILS) instrument approach and landing operations in accordance with Annex 3, Chap. 4, para. 4.6.3.4 b)	Niger, Niamey Internationa I Airport	Even though NiameyInternational Airport is intended for Category II (ILS) instrument approach and landing operations, RVR assessments are not provided at the mid-point of the runway	03/2010	Advice given during Sate Mission	Install RVR sensor at the mid- point of Niamey runway.	ASECNA	Before December 2010	A	
	Requirement to collect, process and relay special air reports in accordance with Annex 3 Chapter 5, para 5.1, 5.2-b), 5.5, 5.8 and 5.9.	Niger, Niamey Internationa I Airport	special aircraft observations and reports are not collected, processed and redistributed	03/2010	Advice given during Sate Mission	Update and implement the provisions of the ATS/MET service agreement Encourage ATS/MET/pilots coordination meetings	DAC and ASECNA	Before December 2010	В	

	Identification			Deficienci	es		Corrective action		
STA TE	Requirements	Facilities or services	Description of Deficiency	Date first reporte d	Comme nts on deficien cy	Description of corrective action	Executing body	Target date for imple- mentation	Priori ty for actio n
	1	2	3	4	5	6	7	8	9
	Requirement to provide measurement of MET elements representative of conditions prevailing on the Runmay – Annex 3, Appendix 3 – Part 4 observing and reporting of MET element	Nigeria / Kano MA	Observing and reporting of MET elements deficient, Site of measurement about 2 kms from touchdown zone	25/09/09	Advice given by CODE VMET Phase 1 mission	Relocation of site of measurement of MET elements at a distance of 120 m or less from touchdown zone install an automatic observing system already available (NIMET Source)	NIMET NCAA and NAMA	2010	U
NIGERIA	Requirement to measure and report RVR for runway intended for category II instrument approach and landing operations – Annex 3 Chapter 4 – Para. 4.6.3.4, 4.6.3.5 – appendix 3 – Para 4.3.6.4.	Nigeria / Kano MA	RVR not measured and reported for runway intended for category II instrument approach and landing operations	25/09/09	Advice given by CODE VMET – Phase I mission	Short term: Manuel measurement and reporting as immediate solution Medium term: install automatic observing system which is available	NIMET and NAMA	2010	U
Z	Requirement to assess and report wind shear in accordance with Annex 3 chapter 7 para. 7.4.1 and relevant provisions contained in low level wind shear Manuel 9817	Nigeria / Kano M.A.	Kano Airport affected by WS, no system of detection except for information received from pilots	25/09/09	Advice given by CODE VMET Phase I mission	NIMET, NAMA and NCAA to study possibility of installing WS detection system	NIMET NAMA and NCAA	2011	U
	Requirement to use WAFS products for flight documentation as in provisions contained in Annex 3 Chapter 9 para 9.4.3 and 9.1.6	Nigeria/ Kano AM	Use of other non WAFS products for coverage of flights departing Kano	25/09/20 09	Advice given during CODE VMET Phase I mission	NIMET and NAMA to provide a SADIS station to Kano MET centre	NIMET and NAMA	2012	A
DEMOCRATI C REPUBLIC		Democratic Republic of Congo (DRC), Volcano Observatory of Goma.	Volcanic activity information are not provided to air navigation units because of the lack of communication means between the observatory and MWO, ACC and FIC	09/ 2009	Advice given during Sate Mission	Improve communication means between Goma and Djili	Goma Observato ry / METELS AT/ RVA	Before December 2011	U

	Identification				Corrective action				
STA TE	Requirements	Facilities or services	Description of Deficiency	Date first reporte d	Comme nts on deficien cy	Description of corrective action	Executing body	Target date for imple- mentation	Priori ty for actio n
	1	2	3	4	5	6	7	8	9
	ACC, MWO and VAAC: ICAO Annex 3, para. 3.6								
	Requirement to provide automated equipment for measuring or assessing, as appropriate, and for monitoring and remote indicating of surface wind, visibility, runway visual range, height of cloud base, air and dew-point temperatures and atmospheric pressure at Djili aerodrome with a runway intended for Category II instrument approach and landing operations in accordance with ICAO Annex 3, Chap 4, para. 4.1.5 and 4.6.3.1	Democratic Republic of Congo (DRC), N'Djili Internationa l Airport.	Except the wind sensor, the other required sensors of the automatic weather observing system, are not installed to support approach, landing and take-off operations.	09/ 2009	Advice given during Sate Mission	Install an automatic weather observing system with sensors appropriately located. Install a MET message distribution system	METELS AT/ RVA	Before december 2010	U

	Identification				De	ficiencies	Corr	ective actio	n
STA TE	Requirements	Facilities or services	Description of Deficiency	Date first repor ted	Comments on deficiency	Description of corrective action	Executin g body	Target date for imple- mentation	Priori ty for actio n
	1	2	3	4	5	6	7	8	9
DEMOCRATIC REPUBLIC OF CONGO	Requirement to issue aerodrome and wind shear warnings and wind shear alert in accordance with Annex 3, chap. 7, para. 7.3 et 7.4 et App. 6 Table A6-2 et A6-33	DRC, N'Djili Internationa l Airport.	Aerodrome and wind shear warnings (AD WRNG, WS WRNG) and wind shear alert are not issued at N'Djili International	09/2009	Advice given during Sate Mission	 issue and disseminate WS WRNG and AD WRNG information and wind shear alert; develop and enforce a letter of service agreement between the MET and ATS (TWR, CCR, Office of the runway,) in order inter alia to promote the regular routing of aircraft reports on wind shear at landing or take off, to assess RVR, etc 	METELS AT/ RVA	Before March 2010	U
REPUE			Airport			3. consider the possibility of installing, after a survey with users, at Djibouti Airport, a wind shear detecting system			
DEMOCRATIC	Requirements to use local routine and special reports MET REPORT and SPECIAL in the meteorological information used pour l'ATIS in accordance with Annex 11, chap. 4, para. 4.3.6.1, g) and Annex 3, Chap. 4 para. 4.3.2 and 4.4.2	DRC, N'Djili Internationa I Airport	Meteorological information used to issue ATIS are not the local routine and special reports MET REPORT and SPECIAL	09/2009	Advice given during Sate Mission	Use local routine and special meteorological reports to issue ATIS information (ATIS voice and D-ATIS)	METTEL SAT RVA	July 2010	A
SAO TOME	Requirement to issue aerodrome and wind shear warnings and wind shear alert in accordance with Annex 3, chap. 7, para. 7.3 et 7.4 et App. 6 Table A6-2 et A6-33	Sao Tome, and Principe, Sao Tome Internationa I Airport (STIA).	Aerodrome and wind shear warnings (AD WRNG, WS WRNG) and wind shear alert are not issued at Sao Tome International Airport	09/ 2009	Advice given during CODEVMET Mission	1. issue and disseminate WS WRNG and AD WRNG information and wind shear alert; 2. develop and enforce a letter of service agreement between the MET and ATS (TWR, CCR, Office of the runway,) in order inter alia to promote the regular routing of aircraft reports on wind shear at landing or take off, to assess RVR, etc 3. consider the possibility of installing, after a survey with users, at Djibouti Airport, a wind shear detecting system	INM, ENASA	Before June 2010	U
SA	Requirement to issue local routine and special reports in accordance with Annex 3, chap. 4, para. 4.3.1, 4.3.2 a) et 4.4.2 a)	Sao Tome, and Principe, (STIA)	Local routine and special reports (MET REPORT) and SPECIAL) are not issued		Advice given during CODEVMET Mission	Issue local routine and special reports (MET REPORT) and SPECIAL)	INM/ ENASA	Before december 2010	A
	Requirements to issue METAR, SPECI) and TAF on 24h Sao Tome	Sao Tome, and	METAR and SPECI are not		Advice given during	Issue METAR and SPECI on 24h basis	INM et	Before	

	Identification		Deficiencies					Corrective action		
STA TE	Requirements	Facilities or services	Description of Deficiency	Date first repor ted	Comments on deficiency	Description of corrective action		g body	Target date for imple- mentation	Priori ty for actio n
	1	2	3	4	5		6	7	8	9
	International Airport: FASID AFI, Tableau MET 1A	Principe, (STIA).	issued on 24h basis		CODEVMET Mission			ENASA	June 2010	A

	Identification		Car	ences		Action Co	orrective		
ETAT	Besoins	Etat/ Installations	Description de la Carence	Date d'identi- fication	Observa tions sur la carence	Description de la mesure corrective	Organe exécutif	Date de Mise en Œuvre	Priori té
1	2	3	4	5	6	7	8	9	10
SAO TOME	Requirement to provide flight documentation in accordance with AFI FASID Table MET 7 (Doc 7474 Volume II, FASID AFI)	Sao Tome, and Principe, Sao Tome International Airport	Flight documentation is provided from a public non-secured website ADDS	09/2009	Advice given during CODEVMET Mission	In the short term, a SADIS FTP service shall be accessed from the WAFC London to extract required data for the provision of flight documentation. Access procedures are described on the following Website http://www.icao.int/anb/sadisopsg/sadis%20ftp%20service%20v4.0.pdf In the medium term, install a SADIS VSAT station with the required SADIS workstation software:	INM/ ENASA	Before December 2010	В
SÉNÉGAL	Requirement to provide runway visual range (RVR) assessments at the touchdown zone and the midpoint of the runway of Dakar International Airport, intended for Category II instrument approach and landing operations in accordance with Annex 3, Chap. 4, para. 4.6.3.4 b)	Senegal/ Leopold Sedar Senghor International Airport or Dakar	Runway visual range (RVR) assessments are not representative of the touchdown zone and the mid-point of the runway intended for Category II instrument approach and landing operations	02/2009	Deficiency identify during ICAO WACAF visit	Install RVR sensor at the mid-point of the runway	AID- DPW	December 2010	U
SÉN	Requirement to collect, process and relay air reports in accordance with Annex 3 Chapter 5, para 5.1, 5.2, 5.3.2, 5.4.1, 5.5, 5.7, 5.8 and 5.9	Senegal/ Leopold Sedar Senghor International Airport or Dakar	Aircraft observation and reports are not collected, processed and relayed	02/2009	Deficiency identify during ICAO WACAF visit	Necessary arrangements between the MET authority and the appropriate ATS authority be made.	ANACS and ASECNA	December 2009	В

	Identification		Car	ences		Action Corrective			
ETAT	Besoins	Etat/ Installations	Description de la Carence	Date d'identi- fication	Observa tions sur la carence	Description de la mesure corrective	Organe exécutif	Date de Mise en Œuvre	Priori té
1	2	3	4	5	6	7	8	9	10
	Requirement to report visibility along the runway in local routine and special reports in accordance with Annex 3, Appendix 3 para; 4.2.4.2	Senegal/ Leopold Sedar Senghor International Airport or Dakar	Many obstacles (2 control towers, airlines hangars, etc) around the visibility estimation platform of the aeronautical meteorological station (SMA), does not allow to estimate the visibility along the runway.	02/2009	Deficiency identify during ICAO WACAF visit	Install visibility sensors along the runway Or Relocate the SMA at a location enabling the observer to estimate the visibility along the entire length of the runway.	ASECNA	June 2010	A

	Identification			Carences		Act	ion Corrective		
ETAT	Besoins	Etat/ Installations	Description de la Carence	Date d'identi - fication	Observa tions sur la carence	Description de la mesure corrective	Organe exécutif	Date de Mise en Œuvre	Priorité
1	2	3	4	5	6	7	8	9	10
SÉNÉGAL	Requirement to provide Automatic Terminal Information Service (ATIS) in accordance with ICAO Doc 7474 Volume II, FASID AFI, Part III - Tableau AOP 1.	Senegal/ Leopold Sedar Senghor International Airport or Dakar	The ATIS service is not implemented at Brazzaville International Airport	02/2009	Deficiency identify during ICAO WACAF visit	Install and implement an operational ATIS system	ASECNA	June 2010	A
	Requirement to measure and report wind in accordance with provisions contained in Annex, Chapter 4 para 4.6.1.1.	Sierra Leone/ Freetown Lungi Airport	Wind measurement system old and deficient	1994	Advice given during mission CODEVMET Phase I 10/2009	Installation of new wind measurement equipment	SLAA and MET Department	2010	U
	Requirement to measure and report RVR for runway intended for Category II instrument approach and landing operations	Sierra Leone/ Freetown Lungi Airport	In case of reduced visibility RVR not measured and reported	29/09/ 2009	Advice given during mission CODEVMET Phase I	Short term: manual measurement Long term: Installation of RVR measurement, assessment and reporting equipment	MET Department and SLAA	10/2009	U
SIERRA LEONE	Requirement to issue aerodrome warnings (AW) and Wind Shear warnings (WS) as contained in provisions of Annex 3 Chapter 7 para 7.3.1 and 7.4.1 and App. 6 Table A6.2, A6.3	Sierra Leone/ Freetown Lungi Airport	AW and WS are not issued at Lungi Airport	29/09/ 2009	Advice given during mission CODEVMET Phase I	Short term: Writing of procedures for issuance of AW and WS Warnings and implement immediately. Medium term: Acquisition of MET Radar and wind shear detection equipment	MET Department and SLAA	11/2009	U
SIERRA	Requirement to observe and report MET elements in accordance with Anne 3, para 4.6	Sierra Leone/ Freetown Lungi Airport	Not in compliance with recommended practices on observing and reporting of MET elements	29/09/ 2009	Advice given during mission CODEVMET Phase I	Relocate measurement site and acquire automated observing system	MET Department SLAA and SLCA	2012	A
	Requirement to provide MET information to ATS units Annex 3 Chapter 10 para 10.1.5 Appendix 9 para 1.1.a)	Sierra Leone/ Freetown Lungi Airport	MET messages MET report, METAR, SPECIAL are hand carried to control TWR Lack of commu-	29/09/ 2009	Deficiency reported during mission CODEVMET Phase I	Repair the communication system and install reliable display system to ATS	SLAA Roberts FIR and MET Department	2010	A
	Requirement to implement MET facilities and services AFI/7 Rec. 10/14	Sierra Leone/ Freetown Lungi Airport	nication system Insufficient number of forecasters and observers at Lungi MET centre	29/09/ 2009	Deficiency assessed during mission CODEVMET Phase I	Provide MET centre with required number of qualified personnel	MET Department SLAA Roberts FIR	2012	A

	Identification			Carences		Actio	on Corrective		
ETAT	Besoins	Etat/ Installations	Description de la Carence	Date d'identi - fication	Observa tions sur la carence	Description de la mesure corrective	Organe exécutif	Date de Mise en Œuvre	Priorit é
1	2	3	4	5	6	7	8	9	10
SIERRA LEONE	Requirement to use qualify WAFS products for flight documentation in accordance with provision contained in Annex 3 Chapter 9 para 9.1.3, 9.1.6 and 9.1.6 and FASID Table MET7	Sierra Leone/ Freetown Lungi Airport	No SADIS station at Lungi Airport	29/09/ 2009	Deficiency assessed during mission CODEVMET Phase I	Short Term: Use FTP to acquire WAFS data Acquisition of SADIS station	MET Department SLAA Roberts FIR SLAA MET Roberts FIR	10/2009	A
SOMA LIA	Situation unknown	FIR Mogadishu							
SWAZI LAND	Requirement to provide MET reports to ATS Units (Annex 3, Chapter 10, para 10.1.1)	Swaziland/Man zini Matsapha Airport Associated MET Office	Provision of MET reports to ATS units deficient. No wind displays in control tower	2004	Advice was given on mission	Install a display system for MET data and information at ATS units	DCA and MET Department	As soon as possible	U
	Requirement to provide meteorological information to ATS units and airport managers in accordance with ICAO Annex 3, App. 9, para. 1.1, 1.2 and 1.3	Togo, Lomé International Airport	Aerodrome and wind shear warnings (AD WRNG and WS WRNG) reports are not displayed at ATS units and at SALT.	08/2010	Advice given during the mission	Display the warning reports AD WRNG and WS WRNG at ATS units and at the SALT premises	ASECNA and SALT	December June 2010	U
090L	Requirement to provide runway visual range (RVR) assessments at the touchdown and the mid-point zones of the runway at Lomé International Airport, intended for Category II (ILS) instrument approach and landing operations in accordance with Annex 3, Chap. 4, para. 4.6.3.4 b) and Togo AIP	Togo, Lomé International Airport	Although the runway in Lomé is equipped with a Category II ILS, RVR measurements are not provided at the midpoint zone of the runway. In addition, the existing RVR and cloud base height sensors, are not operational	08/2010	Advice given during the mission	Install RVR assessment system at the mid point zone of Lomé runway; And repair existing RVR and cloud base height sensors.	ASECNA	Before December 2011 Before June 2011	A U

	Identification	l		Carences		Action Correctiv	ve		
ETAT	Besoins	Etat/ Installati ons	Description de la Carence	Date d'identi- fication	Observa tions sur la carence	Description de la mesure corrective	Organe exécutif	Date de Mise en Œuvre	Priori té
1	2	3	4	5	6	7	8	9	10
T060	Requirement to report and issue surface wind observation period averaging in accordance with Annex 3, App. 3 para. 4.1.3.1	Togo, Lomé International Airport	The direct reading of wind at the control tower, provides instantaneous observations of wind and the average speed and wind direction over periods of 10 minutes and 2 minutes	08/2010	Advice given during the mission	Arrange for the calibration of the wind direct display systems in order that the period of surface wind observations averaging is 2 minutes on the displays of the control tower and for MET REPORT/SPECIAL messages, and 10mn in METAR/SPECI	ASECNA	Before June 2011	U
	1)Implementation of MET facilities and services (Annex 3, para 4.1.6)	Zambia/L usaka Internatio nal Airport	Inadequate level of equipment maintenance	2002 and missions of 2004 and 2007	Equipment remain unserviceable for a long time due to lack of spare parts	Provide financial resources including use of air navigation charges which currently is not fully available to the MET Department.	Zambia MET Departme nt and NACL	As soon as possible	U
4	2)Requirement to provide MET reports to ATS Units (Annex 3, Chapter 10, para 10.1.1)	Zambia/L usaka Meteorolo gical Office	Provision of MET reports to ATS Units deficient	2002 and missions of 2004 and 2007	Advice given during mission by correspondence	Install display system of MET data to ATS units	MET Departme nt	As soon as possible	U
ZAMBIA	3)Requirement to provide meteorological data and forecasts in form of flight documentation (Annex 3, Chapter 3, para 3.3.2).	Zambia/L usaka Meteorolo gical Office	Provision of MET reports to ATS Units deficient	2002 and missions of 2004 and 2007	Advice given during mission and by correspondence	Install appropriate telecomms equipment to receive OPMET information and appoint adequate trained personnel	MET Departme nt	As soon as possible	U
	4) Requirements for SIGMET information (Annex 3 para 3.4.2 b, c, d and add para. 7.1.1	Zambia/L usaka Meteorolo gical watch office (MWO)	SIGMET not issued	2007	Advice given on mission	Immediately provide training and issue SIGMET	MET Departme nt	As soon as possible	U

EXPLANATORY NOTES FOR APPENDICES ON DEFICIENCIES

Requirement identified at a given meeting through a recommendation; name of the meeting and the related recommendation number

Name of the State or States involved and/or the name of the facilities such as name of airport, FIR, ACC, TWR, etc.

- 1. Brief description of the deficiency:
- 2. Date deficiency was first reported:
- 3. Comments.
- 4. Brief description of the corrective actions to be undertaken.
- 5. Identification of the executing body.
- 6. Target date for completion of the corrective action.
- 7. Priority and classification.
- 8. Target date for implementation.
- 9. Priority for Action.
- 10.

"U" priority = **Urgent** requirements having a **direct** impact on **safety** and requiring immediate corrective actions.

Urgent requirements consisting of any physical, configuration, material, performance, personnel or procedures specifications, the application of which is urgently required for air navigation safety.

"A" priority = **Top priority** requirements **necessary** for air navigation **safety**.

Top priority requirement consisting of any physical, configuration, material, performance, personnel or procedures specification, the application of which is considered necessary for air navigation safety.

"B" priority = Intermediate requirements necessary for air navigation regularity.

Intermediate priority requirement consisting of any physical, configuration, material, performance, personnel or procedures specification, the application of which is considered necessary for air navigation regularity and efficiency.

DRAFT REGIONAL PROVISIONS IN THE ANP/FASID

BASIC ANP

World area forecast system (WAFS) (FASID Table MET 5)

- 1. FASID Table MET 5 sets out the [AFI, ASIA/PAC, CAR/SAM, EUR, MID, NAT] Region[s] requirements for WAFS forecasts to be provided by WAFC [London, Washington]. [WAFSOPSG Conclusion 1/2]
- 2. For back-up purposes, each WAFC should have the capability to produce WAFS forecasts for all the required areas of coverage. [WAFSOPSG Conclusion 5/2]
- 3. WAFS forecasts should be disseminated—made available by WAFC [London, Washington] using the [satellite distribution system for information relating to air navigation (SADIS), international satellite communications system (ISCS1, ISCS2)] covering the reception area shown in FASID Chart CNS [4] or using the satellite and Internet service. [WAFSOPSG Conclusion 5/2]

Editorial Note.— *Insert* "or using the [SADIS, ISCS FTP WIFS service" in the corresponding CNS procedure contained in Part IV of the ANP.

- 4. Each State should make the necessary arrangements to receive and make full use of operational WAFS forecasts made disseminated available by WAFC [London, Washington]. The lists of the authorized users of the [SADIS, WIFS ISCS1, ISCS2] services in the [AFI, ASIA/PAC, CAR/SAM, EUR, MID, NAT] Region[s] and the locations of the operational VSATs and FTPs are available from the following websites:
 - www.icao.int/anb/sadisopsg (click "Operational Information" and then "Status of implementation") for SADIS;
 - <u>www.weather.gov/iscs</u> (click: "Documents" and then "Status of implementation of ISCS listed by ICAO regions") for ISCS.

[WAFSOPSG Conclusion 5/2]

FASID

World area forecast system (WAFS) (FASID Table MET 5)

1. FASID Table MET 5 sets out the [AFI, ASIA/PAC, CAR/SAM, EUR, MID, NAT] Region[s] requirements for WAFS forecasts, to be provided by WAFC [London, Washington].

FASID TABLE MET 5 — REQUIREMENTS FOR WAFS FORECASTS

EXPLANATION OF THE TABLE

Column

- WAFS forecasts required by the [AFI, ASIA/PAC, CAR/SAM, EUR, MID, NAT] States, to be provided by WAFCSs [London, Washington].
- Area of coverage required for the WAFS forecasts, to be provided by WAFC [London, Washington].

FORECAST REQUIRED	AREAS REQUIRED
1	2
SWH forecasts (FL 250-630) in the BUFR code form	GLOBAL
SWM forecasts (FL 100-250) in the BUFR code form	[NIL or ASIA SOUTH, EUR, MID, NAT]
Forecasts of upper-air wind, temperature and humidity, cumulonimbus clouds, icing, and clear-air and in-cloud turbulence, and of altitude of flight levels in the GRIB code form	GLOBAL

- Note 1.— SWM forecasts are provided for limited geographical areas as determined by regional air navigation agreement. Areas "ASIA SOUTH", "EUR" and "MID" provided by WAFC London; area "NAT" provided by WAFC Washington.
- Note 2.— WAFCs will continue to issue forecasts of SIGWX in PNG chart form for back-up purposes for fixed areas of coverage as specified in Annex 3.
- Note 3.— Forecasts of cumulonimbus clouds, icing, and clear-air and in-cloud turbulence are experimental forecasts which are expected to become available by the end of 2009 labelled as "trial forecasts" and are currently distributed through the internet-based services.

Terms of Reference, Work programme and composition of the Meteorology Sub-Group (MET/SG)

Terms of Reference

- a. To keep under review, the adequacy of meteorological facilities and services to meet new technological developments in the air navigation field and make proposals as appropriate for implementation by States to APIRG.
- b. To identify, State by State, those specific deficiencies and shortcomings that constitute major obstacle to the provision of efficient and reliable meteorological facilities and services to meet the requirements of air navigation in the AFI Region and recommend specific measures to eliminate them.

Appendix A Future Work Programme

	Task	Source	Recent Progress Next milestone and its deadline	Final Result (completion)	
1	Establish and maintain detailed lists, State by State of the specific deficiencies of facilities for the provision of atmospheric measurements pertaining to surface wind, pressure, visibility/runway visual range, cloud base, temperature and dew point temperature considered critical for flight safety.	APIRG/13 Con. 13/96	 State by state MET deficiencies have been established and included in APIRG/17 Report Surveys are in progress 	Deficiencies on MET parameters measurements established and compiled	
3	Monitor the exchange of OPMET information through the AMBEX scheme in the AFI Region and between the AFI and ASIA/PACIFIC and EUR Regions Plan for the introduction of efficient inter-regional OPMET exchanges	APIRG/8 Con. 8/43 c)	 Continuing task Next monitoring with three events in 2011 Implementation of a new AMBEX 	Exchange of OPMET information through AMBEX and SADIS, improved Efficient inter-regional	
4	in coordination with the CNS Sub-group as required Monitor the degree of implementation of very small aperture terminals (VSATs) for the reception of WAFS products	AFI/7 Rec. 14/12	 Scheme (Handbook 7th Ed.) A large number of AFI States have implemented SADIS2G VSATs with others using the SADIS FTP Service 	OPMET exchanges Information on the implementation of SADIS VSAT and FTP established and compiled	
5	Monitor the quality of WAFS high and medium level significant weather charts in the AFI Region, provide feed back to WAFC, London as appropriate	APIRG/12 Con. 12/34	Continuing taskMonitoring is in progress	Improvement of the quality of WAFS high and low level significant weather charts in the AFI Region	
6	Monitor the implementation of regional procedures for the issuance of volcanic ash and tropical cyclone advisories	AFI/7 Rec. 7/3 and 7/4	 Continuing task SIGMET Tests conducted yearly: Next test scheduled for Nov. 2011 	Regional procedures for the issuance of volcanic ash and tropical cyclone advisories Implemented	

	Task	Source	Recent Progress Next milestone and its deadline	Final Result (completion)
7	Review on a continuing basis the contents of Tables MET 1A and 1B and Tables MET 2A to ensure their validity in light of operational requirements and develop proposals to update them if necessary.	AFI/7	 Continuing task Tables MET 1A and 2A will be amended from SADISOPSG/16 proposals 	The validity of contents of Tables MET 1A, 1B and and Table MET 2A.are to ensured
8	Review the meteorological procedures in the introductory text to Part VI B Meteorology of the Basic AFI Regional Plan/FASID, as well as Meteorological related issues in other sections of the Plan and relevant regional supplementary Meteorology procedures (SUPPs) in the Doc 7030, in the light of procedures employed in other regions and develop amendment proposals as appropriate, coordinating where necessary with other APIRG Sub-Groups.	APIRG/12	Amendments proposals for WAFS-related meteorological procedures submitted to APIRG for approval	Maintain up to date procedures to improve safety and efficiency of air navigation.
9	Monitor developments in the CNS/ATM Systems with regard to meteorological requirements in the AFI Region and in coordination with AFI ATM Sub-Group.	APIRG/14 Con. 14/43	 A proposal for the establishment of a MET/ATM Task Force has been submitted to APIRG for approval A draft AFI Volcanic Ash contingency Plan has been also submitted 	Consistent provision of meteorological information as an integrated function of the ATM system with improved accuracy and timeliness and increased availability. Performance management will be an important part of the quality assurance of meteorological information.
10	Monitor the implementation in the AFI region of quality management system in the MET field	APIRG/14 Con. 14/40	 Four seminars on QMS in 2008- 2009 Two QMS trainings in 2010 Two more trainings planned for 2011 	AFI region quality management system relating to the MET field, implemented

	Task	Source	Recent Progress	Final Result (completion)
			Next milestone and its deadline	
11				Information on training and
	Monitor training and qualification of aeronautical MET personnel	APIRG/15	 Training and qualification 	qualification of aeronautical
		Dec. 15/94	monitored in 15 States during	MET personnel established
			2009-2010	and compiled

3. **Composition**


Algeria, Burkina Faso, Cameroon, Congo, Côte D'Ivoire, Egypt, Eritrea, Ethiopia, France, Gabon, The Gambia, Ghana, Guinea, Kenya, Madagascar, Malawi, Morocco, Niger, Nigeria, Senegal, South Africa, Spain, Tunisia, United Kingdom, United Republic of Tanzania, Zambia, ASECNA, IATA and WMO.

TABLE TO REPORT ENVIRONMENTAL BENEFITS OF OPERATIONAL IMPROVEMENTS

Region	State	Current fuel burn (Kg)	Current CO2 emissions (Kg)	Op. Improvement	Savings-Fuel (Kg)	Savings-CO2 (Kg)	Savings-Fuel- %	Savings CO2- %	Tool
AFI	Kenya	1	3.16	RNAV FIR and TMA	7182902	22697970.32	7182902	7182902	IFSET
AFI	Senegal		3.16		6182902	19537970.32	6182902	6182902	AEM

iSTARS: Air Navigation Deficiencies Page

Priority : U (1)
 ■



16



ICAO Air Navigation Deficiencies ANDEF

User Guide

Table of Contents

ANDEF- Access

ANDEF- Initial Page View

ANDEF- How to Display Deficiencies for a Region

ANDEF- How to List more Deficiencies per Page

ANDEF- How to Scroll Deficiencies list Pages

ANDEF- How to Expand Deficiency List View

ANDEF- How to edit/ update deficiencies

ANDEF- How to Clear Filters

ANDEF- How to Search Deficiencies list

ANDEF- How to Sort deficiencies

ANDEF- How to Filter Data

Filtering Data: Using Graph

Filtering Data: Using Filtering Box

ANDEF- How to Report a Problem

ANDEF- Access

Click on ANDEF Link on the right hand side on iStars home pa



iSTARS Usability Survey

Please take a few minutes to participate in our online survey.

News	
Tritle	Date
Accident and incident reporting	05/11/2011

Occurrences

Compliance



Accident and Incidents Reporting

Trends

Spatiatics

Implementation (LE

USOAP Questions

Action plans

Traffic

Integrated analysis

Geographical distributions

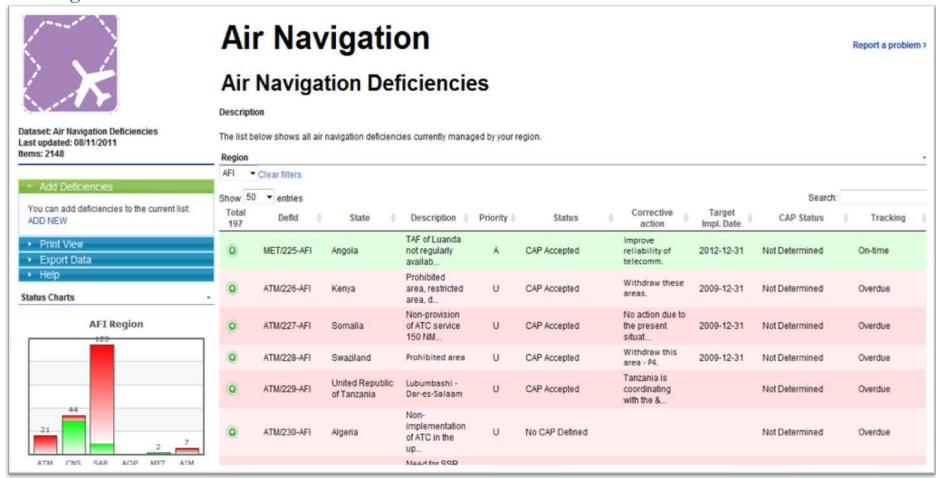
SECURE - ANDEF

Name

ANDEF

ANDEF- Initial View

When you login to ANDEF this is your home page. By default the deficiencies listed will be for the AFI Region...



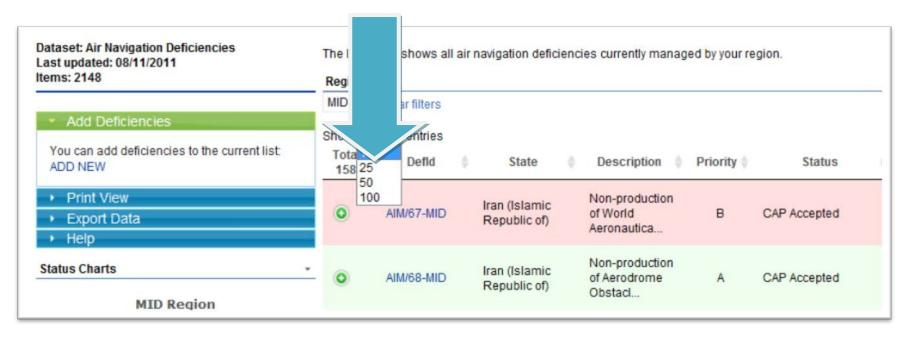
ANDEF- Select Region View

To select a different region, use the dropdown menu and choose the region you want:



ANDEF- List Deficiencies

To increase the number of entries listed you can select the number of entries you prefer from the drop down menu (Options available are: 10, 25, 50 or 100 deficiencies displayed per page).



ANDEF- Scroll Deficiencies

To scroll for more deficiencies listing press the arrow at the bottom of the page to go right and left



The information bar at the bottom will display the number of deficiencies listed and total number of entries.

ANDEF- Expand view

By selecting a region you will have a list of all deficiencies reported in that region.

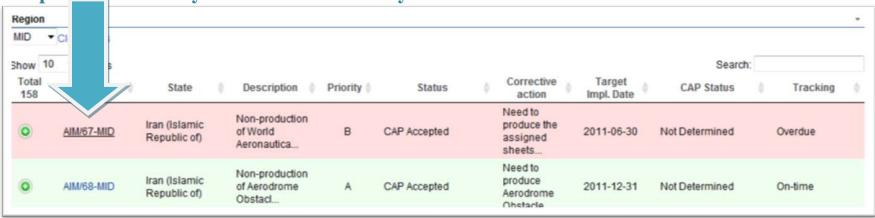
Click on the Green button to display the full deficiency listing for that specific deficiency

O SAM	Colombia	A deep V- shaped channel 80-100 m fr	В	CAP Accepted	Deviate that channel "PENDING ACTION PLAN" CORRECTED (AEROCIVIL 2002- 1272, 23 NOV 2004)	2009-02-28	Not Determined	Overdue
-------	----------	---	---	--------------	---	------------	----------------	---------

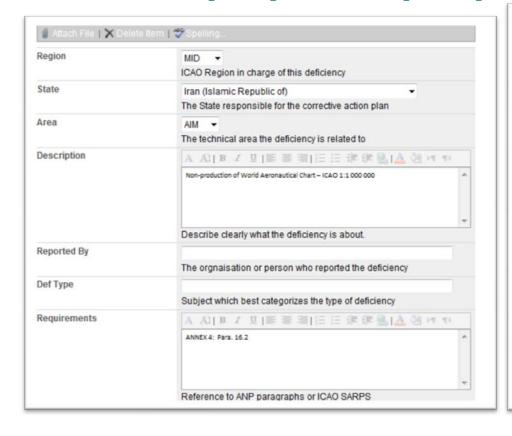
						- 2			
	AOP/1279- SAM	Colombia	A deep V- shaped channel 80-100 m fr	В	CAP Accepted	Deviate that channel "PENDING ACTION PLAN" CORRECTED (AEROCIVIL 2002- 1272, 23 NOV 2004)	2009-02-28	Not Determined	Overdue
Refere	nce:								
Date re	eported:	1996-01-01							
Report	ted by:								
Deficie	ncy type:								
Descrip	ption:	A deep V-shap	ed channel 80-100 m fro	m thresh	nold RWY 30 potentially	dangerous in event of R	то		
Requir	rements:	RWY end safet	y area (Annex 14, Vol. I.	Chap. 3)					
Locatio	on:	Colombia, SAN	TAFE DE BOGOTA/Eldora	do Aeroc	drome				
Remar	rks:				res, 9/10 Dic. 1997, ICAO of its respective Report				O Regular Mission
Ration	al:								
Recom	nmendation:	Deviate that ch "PENDING ACT CORRECTED (AI	CONTRACTOR OF THE PROPERTY OF	IOV 2004)					
Correct	tive action:	Deviate that ch "PENDING ACT CORRECTED (AI		IOV 2004)					
Execur	ting body:	COLOMBIAVAE	ROCIVIL						
Target	implementation	2009-02-28							

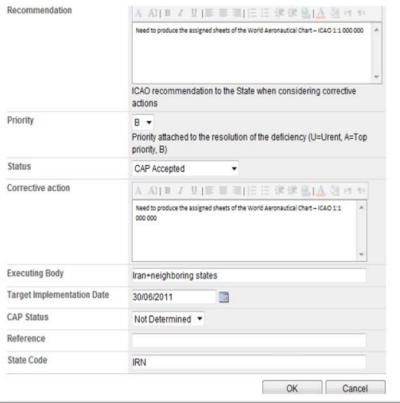
ANDEF- Edit/ Update Deficiency

To update a deficiency click on the deficiency ID



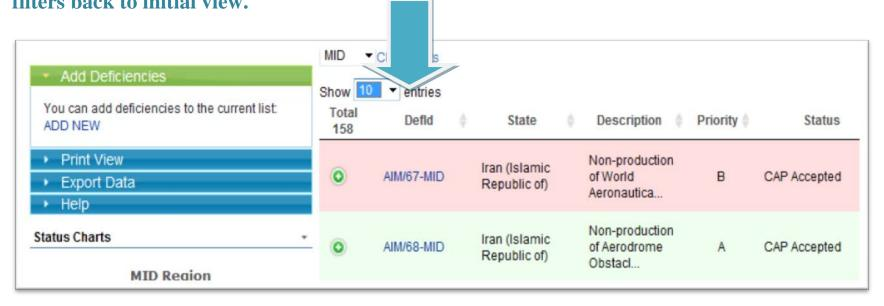
A new window will open to perform all required updates





ANDEF- Clear Filters

To clear all previously applied filters just press on the "clear filters" text and it will reset all your filters back to initial view.



ANDEF- Search Feature

Use the Search box to search by any keyword in the deficiencies list For example to search for all deficiencies in APAC region that has the keyword WGS-84 Select APAC from the drop down region list, and type in the search field the keyword WGS-84

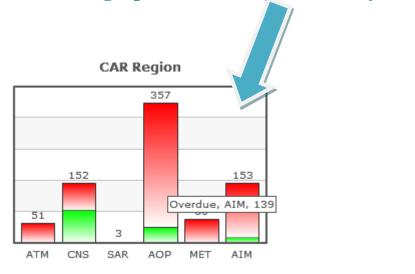


The information line at the bottom will indicate the total number of deficiencies that matched your search criteria.

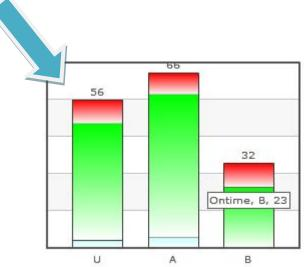
ANDEF- Filtering data: Using Graphs

Click on the graph to filter data and display: completed deficiencies, on-time or overdue.

Data on the graphs is sorted by Area or by Priority.

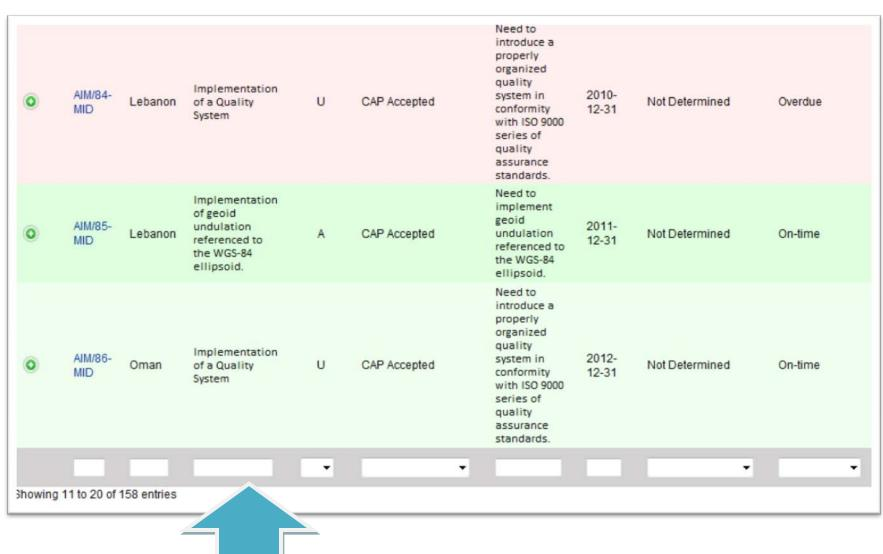


Overdue(red), On-time(green), Completed(blue)



Overdue(red), On-time(green), Completed(blue)

ANDEF- Filtering Data: Using Filtering box



Filtering text boxes type a value in the appropriate field or choose a value from the list to filter your data, accordingly

ANDEF- Sorting Data

You can sort deficiencies using any of the fields in the display bar just press the arrow up/down to sort data ascending or descending.

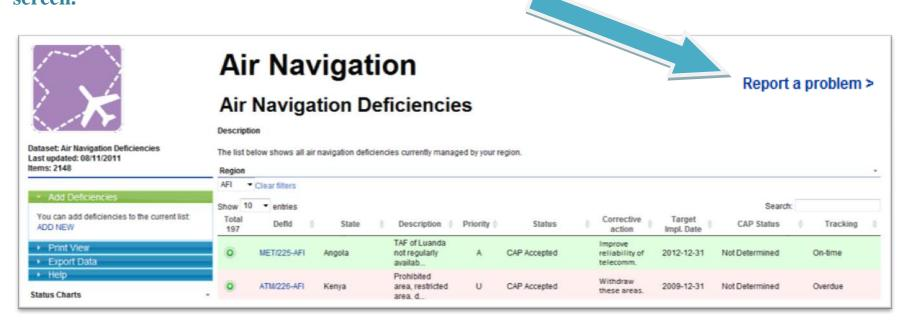


Data will be automatically sorted accordingly

how 10	▼ entries							Search	
Total 80	Defid	State	Description	Priority +	Status	Corrective action	Target Impl. Date	CAP Status	Tracking
0	ATM/437- APAC	Bhutan	Annex 6 requirement not implemented	U	No CAP Defined			Not Determined	Overdue
0	ATM/439- APAC	Bhutan	Annex 6 requirement not implemented	U	No CAP Defined			Not Determined	Overdue
0	MET/481- APAC	Cambodia	Requirements for meteorological watch office (MWO) to be established at Phnom-Penh international airport have not been met.	U	CAP Accepted	Bilateral agreement Cambodia-China became effective on 1 June 2009. ATC project proposal submitted to SSCA Cambodia. In process of establishing MWO with target date of 2011.		Not Determined	Overdue

ANDEF- Report a Problem

Facing any technical difficulty with the system, you need help with any system component or you have a general comment/ request just press the "Report a Problem" on the right hand side of the screen.



Item No		Defic	iencies			Corrective Action		
	ICAO Reference Document & GPIs	Description	Date first reported	Remarks/ Impact of non- implementation	Action by States	Action taken/planned by State (including timelines/target dates)	Identified implementation impediment and action thereon	Status
				CLASSIFICATION O	F AIRSPACES [Annex 11, 2.6]			
1.	[Annex 11 Para 2.3] [AFI/7 Rec. 5/21] GPI-4	Lack of provision of area control service		Inefficient and unsafe provision of ATS				
			PE	RFORMANCE-BASED NAVIO	GATION [Annex 11, 2.7] [A37	Resolution]		•
2.	[Annex 11, Para 2.7] AFI/7 Rec. 6/9	Lack of implementation of PBN		Will not achieve targets set as part of Global PBN implementation goals				
3.	[A37 Resolution] [AFI/7 Conc. 5/7] GPI-5, GPI-11, GPI-21	Implementation of RNAV and RNP operations						

MINIMUM REPORTING AREAS

Item No		Defic	ciencies			Corrective Action	Identified implementation impediment and action thereon	
1,0	ICAO Reference Document & GPIs	Description	Date first reported	Remarks/ Impact of non- implementation	Action by States	Action taken/planned by State (including timelines/target dates)	implementation impediment and action	Status
4.	[A37 Resolution] GPI-5, GPI-14, GPI-21	Implementation of approach procedures with vertical guidance (APV)						
5.	[A37 Resolution] GPI-5, GPI-14, GPI-21	Implementation of LNAV only procedures						
6.	[AFI/7, Rec 5/16] GPI-5	State database of approval status						
7.	[Annex 11, 2.27.1]	States Safety Plan (SSP)						
8.	[Annex 11, 2.27.3] [PANS-ATM, Chapter 2]	Safety management system (SMS)		Cannot achieve or guarantee acceptable level of safety in the provision of ATS				
				LANGUAGE PROF	FICIENCY [Annex 11, 2.29]			

Page 2 of 18

Item No		Defic	riencies			Corrective Action		
	ICAO Reference Document & GPIs	Description	Date first reported	Remarks/ Impact of non- implementation	Action by States	Action taken/planned by State (including timelines/target dates)	Identified implementation impediment and action thereon	Status
9.	[Annex 1 Annex 11] [A37-10 Resolution] [AFI/7 RAN]	Language proficiency						
10.	[PANS-ATM Chapter 12]	Non use of appropriate language for ATS provision		Can result in confusion and misinterpretation of instructions which can impact on safety of air navigation				
				AIRSPACE M	ANAGEMENT (ASM)			
11.	[AFI/7, Rec. 5/1] GPI-7	Cooperative approach to airspace management		Lack of safe, orderly and expeditious flow of air traffic Lack of efficiency in upper airspace management				
12.	[Annex 11 Para 2.12]	Non standard use of ATS Route designators		Confusion/misinterpretation of ATC requirements for position reports that can affect situation awareness and lead to provision of non standard separation minima by ATC Units.				

Item No		Defic	iencies			Corrective Action		
	ICAO Reference Document & GPIs	Description	Date first reported	Remarks/ Impact of non- implementation	Action by States	Action taken/planned by State (including timelines/target dates)	Identified implementation impediment and action thereon	Status
13.	[PANS-ATM Chapter 2]	Uncoordinated use of waypoints (5LNCs)		Conflicting waypoints (having same name but different coordinates Similar pronunciation of waypoints located within close proximity				
14.	[AFI/7, Rec. 5/3] [Annex 11 Para 2.17, 2.30] GPI-1	Civil/military coordination		Lack of effective civil/military coordination resulting in unsafe and inefficient use of airspace				
15.	[Annex 11 Para 2.12]	Non implementation of Table of ATS 1		Lack of route continuity across the region Inefficient use of airspace				
16.	[AFI/7, Rec. 5/2] [Annex 11]	Contingency planning		Uncoordinated and unsafe operation of aircraft during disruption of ATS within affected airspace(s).				

Item No		Defic	iencies			Corrective Action		
110	ICAO Reference Document & GPIs	Description	Date first reported	Remarks/ Impact of non- implementation	Action by States	Action taken/planned by State (including timelines/target dates)	Identified implementation impediment and action thereon	Status
17.	[LIM AFI, Rec. 2/1] GPI-3, GPI-4	Plane of division between the lower and upper airspace		Non applicability of uniform division between lower and upper airspace across FIRs and ICAO Regions				
18.	[AFI/7, Rec. 5/5]	Publication of interception of civil aircraft information in aeronautical information publications		Lack of clear procedures applicable for interception of civil aircraft				
19.	[AFI/7, Rec. 5/10] [Annex 11] [Doc 9426] GPI-11	Establishment of standard departure and arrival routes		Lack of safe, orderly and expeditious flow of air traffic				
20.	[AFI/7, Rec. 5/4]	Ratification of Article 3 bis of the Convention on International Civil Aviation						
	'			AIR TRAFFI	C SERVICES (ATS)	·	<u>, </u>	•

Item No		Defic	iencies			Corrective Action		
	ICAO Reference Document & GPIs	Description	Date first reported	Remarks/ Impact of non- implementation	Action by States	Action taken/planned by State (including timelines/target dates)	Identified implementation impediment and action thereon	Status
21.	[Annex 11 Chapter 3,4&5]	Implementation of ATS provisions		Unsafe provisions of ATS				
22.	[Annex 11 Para 2.3] [AFI/RAN Rec 5/21]	Lack of provision of area control service		Inefficient and unsafe provision of ATS				
23.	[AFI/7 RAN Rec 14/7] [Annex 1]	Lack of trained and competent personnel in the provision of ATS		Unsafe provision of ATS				
24.	[PANS ATM Chapter 10]	Operational Letters of Agreements between ATS units		Unsafe operation of traffic due to outdated LOAs Unsafe operation of traffic due to lack of LOAs				
25.	[AFI/7, Rec. 5/6]	Operational Letter of Agreement between ATS and military units		Lack of uniformity in application of ICAO standards relating to interception of civil aircraft				

Item No		Defic	iencies		Corrective Action				
	ICAO Reference Document & GPIs	Description	Date first reported	Remarks/ Impact of non- implementation	Action by States	Action taken/planned by State (including timelines/target dates)	Identified implementation impediment and action thereon	Status	
26.	[PANS-ATM Chapter 4]	Poor ATC proficiency and lack of proper ATC procedures		Inconsistent and unsafe provision of ATS					
27.	[AFI/7, Rec. 5/22]	Repetitive flight plans							
28.	[AFI/7, Rec. 5/26]	Reporting and analysis of ATS incidents							
29.	GPI-2	RVSM approvals and monitoring		Lack of updated information on RVSM approved aircraft					
30.	[APIRG Conc.17/43]	Application of strategic lateral offset procedures (SLOP)		Lack of direct routings Lack of efficiency in aircraft operations					
31.	[PANS-ATM] [Doc 7030]	RVSM flight levels restriction		Non-efficient use of RVSM airspace					

Item No		Defic	iencies			Corrective Action		
110	ICAO Reference Document & GPIs	Description	Date first reported	Remarks/ Impact of non- implementation	Action by States	Action taken/planned by State (including timelines/target dates)	Identified implementation impediment and action thereon	Status
32.	[AFI/6, Rec. 7/11]	Compliance with standard radiotelephony phraseologies and procedures		Lack of applicability of standard radiotelephony phraseologies and procedures can create confusion and impact on safety of air navigation				
33.	[PANS-ATM Chapter 5]	Use of non- standard separation minima		Increased potential for air traffic incidents including accidents				
34.	[SP/RAN] [Annex 11 Para 3.3.5.1]	Non provision of RMA data		Insufficient data results in incomplete safety assessment by ARMA				
35.	[Annex 11 Chapter 7]	Non provision of Met information at ATS units		Lack of provision of timely and accurate met information to pilots can affect operational decisions and safety of operations				
				REDUCED VERTICAL	SEPARATION MINIMA (RVSM	I)		
36.	AFI/RAN 8 Rec. 5/21	No safety data		No contribution to CRA	CAAs/ACCs to periodically submit data to ARMA	Target date: 1/8/2011		

Item No		Defic	iencies		Corrective Action			
	ICAO Reference Document & GPIs	Description	Date first reported	Remarks/ Impact of non- implementation	Action by States	Action taken/planned by State (including timelines/target dates)	Identified implementation impediment and action thereon	Status
37.	Annex 6	No records of Approvals/ Withdrawals	2006	RVSM safety reduction in separation	RVSM Approvals/Withdrawals to be submitted to ARMA (F2, F3)	Target date: 1/8/2011		
38.	Annex 6	No or limited Height Monitoring	2006	No monitoring of ASE	CAAs to comply with Height Monitoring Plan	Target date: 1/8/2011		
				FLIGHT INFOR	MATION SERVICE (FIS)			
39.	[AFI/6, Rec. 6/12]	Provision of aerodrome flight information service		Lack of AFIS can impact on safety of air navigation				
40.	[AFI/7, Rec. 5/12] GPI-22	Implementation of VHF radio coverage		Non availability of two-way communication between ATS units and aircraft				
41.	[AFI/6, Rec. 6/15] GPI-4	Air traffic advisory service						
			ATS REQU	UIREMENTS FOR AERONAU	TICAL FIXED SERVICE CO	MMUNICATIONS		1

Item No		Defic	iencies		Corrective Action				
	ICAO Reference Document & GPIs	Description	Date first reported	Remarks/ Impact of non- implementation	Action by States	Action taken/planned by State (including timelines/target dates)	Identified implementation impediment and action thereon	Status	
42.	[LIM AFI, Rec. 10/36] GPI-22	Implementation of ATS direct speech circuits							
43.	[AFI/7, Rec. 5/24] GPI-22	Improvement of communications							
			A	TS REQUIREMENT FOR OPI	ERATIONAL FLIGHT INFOR	RMATION			
44.	[AFI/7, Rec. 5/14] GPI-19, GPI-22	HF and VHF VOLMET broadcasts							
	COMMUNICATIONS								

Item No		Defic	eiencies			Corrective Action			
1,0	ICAO Reference Document & GPIs	Description	Date first reported	Remarks/ Impact of non- implementation	Action by States	Action taken/planned by State (including timelines/target dates)	Identified implementation impediment and action thereon	Status	
45.	[AFI/7, Rec. 9/7] GPI-22	Aeronautical fixed telecommunication network (AFTN)							
46.	[AFI/7, Rec. 9/5] GPI-22	AFTN COM centre management							
47.	[AFI/7, Rec. 9/4] GPI-22	AFTN circuits/performance							
48.	[AFI/7, Rec. 9/3] GPI-22	AFTN efficiency							
49.	[AFI/6, Rec. 12/26] GPI-22	AFS personnel training							
50.	[LIM AFI, Rec. 7/13] GPI-22	Liaison visits by communication centre personnel							

Item No		Defi	ciencies		Corrective Action			
	ICAO Reference Document & GPIs	Description	Date first reported	Remarks/ Impact of non- implementation	Action by States	Action taken/planned by State (including timelines/target dates)	Identified implementation impediment and action thereon	Status
51.	[AFI/7, Rec. 9/10] GPI-19, GPI-22	Satellite broadcast						
52.	[AFI/6, Rec. 13/4] GPI-22, GPI-23	Provision of SELCAL						
53.	[LIM AFI, Rec. 8/5] GPI-22, GPI-23	Elimination of interference on AMS frequencies						
54.	[LIM AFI, Rec. 8/6] GPI-22, GPI-23	Measures to reduce harmful interference from carrier systems						
55.	GPI-22, GPI-23	VHF frequency utilization list						

Item No		Defic	eiencies		Corrective Action			
1.0	ICAO Reference Document & GPIs	Description	Date first reported	Remarks/ Impact of non- implementation	Action by States	Action taken/planned by State (including timelines/target dates)	Identified implementation impediment and action thereon	Status
56.	[AFI/6, Rec. 13/13] GPI-22, GPI-23	Notification of frequency assignments						
57.	[AFI/6, Rec. 13/14] GPI-22, GPI-23	VHF channels for aerodrome and approach control						
58.	[Annex 11, Chapter 6]	Lack of essential communication facilities to support the provisions of ATS (internal and external)		Lack of coordination of flights Unsafe operation of flights with increased risks of incidents				
59.	[APIRG Conc. 13/18] GPI-22, GPI-23	Frequency stability and effective adjacent channel rejection characteristic in the VHF mobile						
60.	[AFI/6, Rec. 13/3]	Improved use of the aeronautical mobile service (HF)						

Item No		Defic	iencies			Corrective Action		
	ICAO Reference Document & GPIs	Description	Date first reported	Remarks/ Impact of non- implementation	Action by States	Action taken/planned by State (including timelines/target dates)	Identified implementation impediment and action thereon	Status
61.	[APIRG Conc.17/25] GPI-17, GPI-22	Implementation of controller-pilot data link communications (CPDLC)		Congestion in communication No assurance of two-way communications between ATS and aircraft where VHF/HF communication is not available or unreliable				
62.	[AFI/6, Rec. 13/12, FASID Table ATS 2] GPI-19, GPI-22	HF VOLMET broadcasts						
			l	NAVIGATION	(FASID Table CNS 3)	,		
63.	GPI-21, GPI-23	Planning principles for radio navigation aids						
64.	[AFI/6, Rec. 14/1] GPI-21	Testing of radio navigation aids						
65.	[AFI/6, Rec. 14/3] GPI-21	Reliability of operation of radio navigation aids						

Item No		Defic	iencies		Corrective Action			
	ICAO Reference Document & GPIs	Description	Date first reported	Remarks/ Impact of non- implementation	Action by States	Action taken/planned by State (including timelines/target dates)	Identified implementation impediment and action thereon	Status
66.	[AFI/6, Rec. 14/4] GPI-21, GPI-23	Notification of frequency assignments to radio navigation aids						
67.	[AFI/7, Conc. 10/1] GPI-21	Flight checking of radio navigation aids						
68.	[AFI/7, Rec. 10/2] GPI-21, GPI-23	Geographical separation criteria for VOR and/or VOR/DME installations in the AFI region						
69.	[AFI/7, Rec. 10/3] GPI-21, GPI-23	Geographical separation criteria for ILS installations in the AFI region						
70.	[LIM AFI, Rec. 9/3] GPI-23	Frequency utilization lists LF/MF, 108 MHz to 117.975 MHz and 960 MHz to 1 215 MHz bands						

Item No		Defic	iencies		Corrective Action			
	ICAO Reference Document & GPIs	Description	Date first reported	Remarks/ Impact of non- implementation	Action by States	Action taken/planned by State (including timelines/target dates)	Identified implementation impediment and action thereon	Status
71.	GPI-23	Geographical separation criteria for VHF air-ground communications						
	SURVEILLANCE (FASID Tables CNS 4A and 4B)							
72.	[APIRG Conc.17/31] GPI-9, GPI-17	Implementation of automatic dependent surveillance (ADS-C)						
73.	[AFI/7, Conc. 11/2] GPI-9, GPI-17	Application of procedures for 24-bit aircraft address assignment						
74.	[PANS-ATM Chapter 8]	Lack of essential surveillance facilities to support the provisions of ATS		Ineffective and inefficient surveillance facilities can impact on outcome of emergencies				
	·			SEARCH	& RESCUE (SAR)			1

Item No		Defic	iencies			Corrective Action		
	ICAO Reference Document & GPIs	Description	Date first reported	Remarks/ Impact of non- implementation	Action by States	Action taken/planned by State (including timelines/target dates)	Identified implementation impediment and action thereon	Status
75.	[Annex 12, Chapter 3] AFI/7 Rec. 6/3	Lack of Search and Rescue Agreements between neighboring States		Lack of SAR agreements can be detrimental to safety of persons in distress where searches overlap national boundaries.				
76.	[Annex 12, Section 4.3]	Search and rescue units		Lack of adequately equipped and trained search and rescue units and adequate survival and medical supplies can seriously affect the conduct and outcome of SAR operation				
77.	AFI/7 Rec. 6/5	Search and Rescue Training		Lack of formal training for SAR personnel can hinder the effectiveness of SAR operation				
78.	[Annex 12, Section 4.4]	Search and rescue exercises		Lack of regular training of search and rescue personnel and conduct of regular search and rescue exercises can prevent achievement of maximum efficiency in search and rescue operation.				

MINIMUM REPORTING AREAS

Item No		Deficiencies				Corrective Action			
	ICAO Reference Document & GPIs	Description	Date first reported	Remarks/ Impact of non- implementation	Action by States	Action taken/planned by State (including timelines/target dates)	Identified implementation impediment and action thereon	Status	
79.	AFI/7 Rec. 6/1 AFI/7 Rec. 6/2	Satellite aided search and rescue		Lack of implementation will result in difficulty in detection, identification and location of activated 406 Mhz ELTs and loss of valuable time for SAR					

Note: ICAO Council definition of a Deficiency:

^{&#}x27;A deficiency is a situation where a facility, service or procedure does not comply with a regional air navigation plan approved by the Council, or with related ICAO Standards and Recommended Practices, and which situation has a negative impact on the safety, regularity and/or efficiency of international civil aviatio'.

AFI PLANNING AND IMPLEMENTATION REGIONAL GROUP (APIRG)

Work Programme

In order to meet the terms of reference, the Group shall perform the following tasks:

- a. review, and propose when necessary, the target dates for implementation of facilities, services and procedures to ensure the coordinated development of the Air Navigation System in the AFI Region;
- b. assist the ICAO Regional Offices providing services in the AFI Region in their task of fostering implementation of the AFI Regional Air Navigation Plan;
- c. in line with the Global Aviation Safety Plan (GASP), ensure the conduct of any necessary systems performance monitoring, identify specific deficiencies in the air navigation field, especially in the context of safety, efficiency and continuity and propose corrective action;
- d. facilitate the development and implementation of an action plan by States to resolve identified deficiencies, where necessary;
- e. develop amendment proposals to update the AFI Regional Air Navigation Plan necessary to satisfy any changes in the requirements, thus removing the need for regular regional air navigation meetings;
- f. monitor implementation of air navigation facilities and services and where necessary, ensure interregional harmonization, taking due account to organization aspects, economic issues (including financial aspects) of cost/benefit analysis, business case studies and, environmental matters;
- g. review the Statement of Basic Operational Requirements and Planning Criteria (BORPC) and recommend to the Air Navigation Commission such changes to them as may be required in the light of developments in the air navigation field;
- h. invite financial institutions, as required, on a consultative basis as appropriate to provide advice in the planning process;
- i. maintain close cooperation with relevant organizations and State grouping to optimize the use of available expertise and resources;
- j. conduct the above activities in the most efficient manner possible with a minimum of formality and documentation and call meetings of the APIRG when deemed appropriate;

- k. promote the concept of performance-based approach to planning and implementation of air navigation services;
- 1. foster and facilitate integration of the provision of air navigation services including SAR services and to optimise the use of available resources;
- m. promote the application of the ICAO Global ATM Operational Concept in order to optimise the use of airspace and available technologies;
- n. promote the application of operational improvements that take into consideration environmental protection and establish mechanisms for measuring the benefits;
- o. follow-up on the 12th Air Navigation Conference; and
- p. coordinate with RASG AFI on safety issues;

List of Conclusions and Decisions of APIRG/18 Meeting

List of Conclusions and Decisions of APIRG/18 Meeting

Conc/Dec. No.	Tide of Constrain	Total of Constant
Strategic Objective*	Title of Conclusion	Text of Conclusion
1	2	3
Decision 18/01 A, C	Review and Update of APIRG Conclusions and Decisions	 That APIRG Sub-Groups: a) review all APIRG Conclusions and Decisions from APIRG/13 to APIRG/17 and identify those which are no longer valid; b) adopt a system of reviewing the validity of Conclusions and Decisions every two successive APIRG meetings; and c) transfer Conclusions and Decisions which have reached maturity and still relevant to appropriate guides, handbooks and manuals for the AFI Region.
Conclusion 18/02 A, C	Activities of ICAO Regional Office Safety Teams (ROSTs)	That, States in the AFI Region take advantage of the assistance made available under the ROSTs in order to support the implementation of their respective Corrective Action Plans (CAPs).
Conclusion 18/03 A	Training Needs and Resources in Africa	That: a) training organizations in the AFI Region participate in the Constitutive Assembly of the Association of African Aviation Training Organizations (AATO) to be held in Nairobi, Kenya, from 2 to 4 April 2012 and join the AATO; and b) States, training organizations, and aviation services providers in the AFI region participate in the activities of the envisaged framework for the harmonization of aviation training in the AFI Region and contribute towards the implementation of the ICAO SP AFI RAN/08 Recommendation 5/8.
Conclusion 18/04 A, C	Coordination of Activities Between APIRG and RASG-AFI	That: a) Accidents and Incidents Analysis; and State Safety Programme (SSP) be addressed within the framework of RASG-AFI; b) RVSM safety monitoring, Quality Management System (QMS), Civil-military coordination and SAR continue to be part of APIRG Work Programme; c) English Language Proficiency (ELP), Safety Management System (SMS) implementation, Runway Safety, Unsatisfactory Condition Reports(UCRs) and Airspace contingencies issues remain in the Work Programme of both RASG-AFI and APIRG, until further notice; and d) The two Groups agree on the mechanism to be used to ensure that the safety issues addressed by both APIRG and RASG-AFI are fully coordinated.

APIRG/18 Report 1 2012

List of Conclusions and Decisions of APIRG/18 Meeting

Conclusion 18/05 A, C	Implementation of Cooperative Type Global and Regional Projects	That States: a) include in their Civil Aviation Regulations public health emergency related provisions of ICAO Annexes and guidance material; b) establish an Aviation Public Health Emergency Plan which is integrated in the National Public Health Emergency Plan; c) which are not members of the Cooperative Arrangement for the Prevention of Spread of Communicable Disease through Air Travel (CAPSCA) project are encouraged to join, request assistance visits and contribute to the funding of the Project; and d) nominate candidates to be trained as Technical Advisors.
Decision 18/06 A, C	Performance – Based Approach – Metrics	That: a) APIRG sub-groups develop indicators that are specific, measurable, achievable, realistic and time bound and attach them to the performance framework forms (PFFs) in the appropriate box, using the metrics recommended under SP AFI RAN/08 Recommendation 3/3 and/or others determined to be appropriate indicators for the AFI Region; b) States use the regionally agreed indicators; and c) ICAO organizes regional workshops on performance-based approach to assist States in the development and implementation of performance-based approach related processes.
Conclusion 18/07 A	Aerodrome Inspector Training Requests to AFI Plan	That States who may wish to get more training under the ICAO AFI Plan (Integrated Safety Management Course, Aerodrome Inspector's Courses and Aerodrome Certification Course) should send requests to ICAO regional offices, and where possible coordinate such requests with other States for region-wide benefit, and that when such courses are organized, States should include participants from both the "regulator" and "aerodrome operator".
Decision 18/08 A, C	Aerodrome operations planning/Sub-Group Terms of Reference	That the AOP SG Terms of Reference be amended to include "obstacle surfaces control", "runway safety" and "aerodrome planning and design".
Conclusion 18/09 A, C	National PBN Implementation Plans	 That in accordance with Assembly Resolution A37-11 on PBN implementation, States: a) That have not already done so, complete preparation of their national PBN implementation plans as a matter of urgency, using the template provided by the PBN GNSS Task Force; b) Consider the use of planning tools provided by the PBN/GNSS Task Force, as well as project management software; and c) Provide updates to Regional offices.
Conclusion 18/10 A, C	Lowering of RNAV/RNP Routes UM214 and UM215	That, States that have not already done so, be urged to establish the lowest usable flight level on the RNAV routes UM214 and UM215 as flight level 250 for operational reasons.

APIRG/18 Report 2 2012

List of Conclusions and Decisions of APIRG/18 Meeting

		(This Conclusion is to supersede APIRG Conclusions 17/51)		
Conclusion 18/11 A, C	AFI PBN Regional Performance Framework Forms	That the AFI PBN Regional Performance Framework Forms are updated as at <u>Appendix 3.2A1 to 3.2A3</u> to the report on agenda item 3.2.		
Conclusion 18/12 A, C	AFI ATS Route Catalogue Template	That, in order to support the process of ATS route development in the AFI Region, including the keeping of a record of ATS routes proposed for development and facilitating follow- up on the actions pertaining to the routes' development: a) the AFI ATS Route Catalogue (AARC) template is adopted as at Appendix 3.2C to the report on agenda item 3.2; and b) AFI States and concerned international organizations are urged to periodically review the Catalogue once completed, note developments and take action as applicable.		
Decision 18/13 A, C	Establishment of the AFI ATM/MET Task Force	That the Core Team of experts established under APIRG Decision 17/84 is dissolved, and the AFI ATM/MET Task Force be established with the terms of reference and work programme as at Appendix 3.2I to the report on agenda item 3.2.		
Conclusion 18/14 A, C	Establishment of the AFI Volcanic Ash Contingency Plan	That: a) the ATM/AIM/SAR and the MET Sub-Groups finalize development of the AFI Volcanic Ash Contingency Plan; b) the Plan be provided to States for implementation, without awaiting the next meeting of APIRG.		
Conclusion 18/15 A	Strategy for Implementation of New ICAO Flight Plan Form	That, in order to implement the new flight plan form in a progressive and harmonized manner: a) The AFI Strategy for Implementation of new ICAO Flight Plan form is adopted as at Appendix 3.2J to the report on agenda item 3.2; and b) States and users are urged to continue their implementation planning based on the Strategy.		
Decision 18/16 A	Revised Terms of Reference of The AFI Flight Plan Transition Task Force (FPLT/TF)	That, the revised Terms of Reference of the AFI Flight Plan Task Force are revised as at <u>Appendix 3.2K</u> to the report on agenda item 3.2.		
Conclusion 18/17 A, C	Addressing missing flight plans	That AFI States should: a) address the loss of ATS messages using AFTN, including missing flight plans, as a matter of urgency; b) continuously monitor missing flight plans through: i) the AFI Tactical Action Group (TAG); and ii) conduct regular surveys on missing flight plans for a longer period (e.g. 30 days), or at regular intervals, under the coordination of the ICAO Regional offices; and c) ensure that their ATC systems' clocks are synchronized with the GPS time in order to meet		

APIRG/18 Report 3 2012

List of Conclusions and Decisions of APIRG/18 Meeting

		Annexes 2 and 11 relevant provisions.		
Conclusion 18/18 A, C	Training of air operators personnel on airspace organization	That, in order to reduce risks of missing flight plans, enhance safety and efficiency, States and concerned international organizations including IATA take necessary measures to ensure that flight planning personnel are adequately trained on the tasks for which they are engaged in the processing of flight plans.		
Conclusion 18/19 C	AFI AMHS Implementation Strategy	That AFI States adopt and implement the AHMS Strategy shown at <u>Appendix 3.4A</u> to this report.		
Conclusion 18/20 C	AFI ATN architecture plan	That AFI States implement the AFI ATN Architecture Plan shown at <u>Appendix 3.4C</u> to this report.		
Conclusion 18/21 C	Adoption of the global operational data link document (GOLD)	That in order to ensure regional and global harmonization of data link operations; AFI States adopt the Global Operational Data Link Document (GOLD) in replacement of the previous FANS 1/A Operations Manual.		
Conclusion 18/22 A, C	Implementation of AFI FMG Action Plan	That AFI States and Organizations implement the Action Plan proposed by the AFI Frequency Management Group as shown at <u>Appendix 3.4D</u> to this report.		
Conclusion 18/23 A, C	Information on Aircraft Equipage In Air Navigation System Planning And Implementation	That AFI States: a) Support surveys conducted on aircraft equipage and capabilities by providing the ICAO Regional offices with detailed information concerning their registered aircraft; and b) Use the information for planning and implementation of air navigation systems.		
Conclusion 18/24 A, C	Contingency Planning for AFI VSATVSAT Networks Operations	That, AFI aeronautical VSAT network managers develops contingency plans in coordination with their space segment provider (Intelsat) to ensure continuity of service in case of disruption or failure of their operated satellites.		
Conclusion 18/25 A, C	Adoption of best practices for AFI VSAT Networks	That the AFI States and Air Navigation Services Providers (ANSPs) operating aeronautical VSAT Networks adopt the best practices stated at <u>Appendix 3.4G</u> to this report, as well as any other best practices to be developed or adopted by APIRG.		
Conclusion 18/26 A, C	Modernization of VSAT Networks	That AFI States and Organizations adopt and implement strategies to modernize network continue to meet regionally/inter-regionally agreed performance requirements.		
Conclusion 18/27 C	Arrangements to ensure sustainability of NAFISAT and SADC VSAT/2 networks	That, based on experience gained and available capabilities NAFISAT and SADC VSAT/2 participating States should establish administrative and funding arrangements in a timely manner to ensure that AFS requirements continue to be met.		
Decision 18/28	Establishment of A Task Force	That a Task Force be established to address issues related to the		

APIRG/18 Report 4 2012

List of Conclusions and Decisions of APIRG/18 Meeting

С	for The AFI Aeronautical VSAT Networks Regional Project	development of a regional project aimed to enhance the overall performance of AFI aeronautical VSAT networks, and converge towards a consolidated regional ATN infrastructure, with the terms of reference shown at <u>Appendix 3.4H</u> to this report.
Decision 18/29 C	Multinational facility/service for an integrated AFI aeronautical telecommunication network (ATN) infrastructure.	That the AFI integrated IP-based regional/interregional digital communication network be established as a multinational facility/service as defined in the Regional Air Navigation Plan (Doc 7474), that embraces a consolidated AFI Aeronautical Telecommunication Network (ATN) infrastructure.
Conclusion 18/30 C	Implementation of resolution COM6/24 (WRC-12)	That, considering the critical role of VSAT technology in the provision of air navigation services within the AFI Region and its adjacent ICAO regions, AFI States support the implementation of Resolution COM6/24 (WRC-12) aimed at securing international protection of aeronautical frequency spectrum, by participating in related studies, surveys and meetings as may be organized under the coordination of ICAO.
Conclusion 18/31	Updated AFI GNSS Strategy	That AFI States adopt and implement the GNSS Strategy contained at <u>Appendix 3.4K</u> to this report.
Decision 18/32 C	Monitoring of SBAS development in ICAO Regions in the equatorial area	That APIRG CNS and ATM/AIM/SAR Sub-groups monitor SBAS developments in other ICAO regions in the equatorial area, for consideration as appropriate when developing/updating its strategy for a cost-effective implementation of GNSS in the AFI Region.
Conclusion 18/33 C	Funding of AFI SBAS Cost- Benefit Analysis	That in coordination with AFCAC, ICAO facilitates the search for funding to support the conduct of an independent costbenefit analysis on an AFI satellite-based augmentation system (SBAS).
Conclusion 18/34	AFI Surveillance Strategy	That the AFI States adopt and implement the Surveillance Implementation Strategy shown at <u>Appendix 3.4L</u> to this report.
Conclusion 18/35 C	QMS Implementation and Establishment of Service Level Agreements	That, in order to support the effective implementation of QMS, AFI States are urged to: a) take firm commitment at the level of Directors General of CAA Administrations to implement QMS supported by ISO 9001:2008; b) share their QMS implementation experience and support with other States; and c) establish and maintain formal Service Level Agreements (SLA) between data originators and AIS Providers as per sample template at Appendix 3.5A.
Decision 18/36 C	Proposal for amendment to the AFI ANP/FASID (Doc 7474) related to e-TOD	That, ICAO circulates and processes the amendment proposal for the AFI ANP/FASID (Part VIII) at <u>Appendix 3.5B and C</u> .
Conclusion 18/37	AFI Region e-TOD Implementation Seminar/Workshop	That ICAO: a) organize regional seminar/workshop for States to promote harmonized implementation of e-TOD and; b) encourage States to send participants to the workshop.

APIRG/18 Report 5 2012

List of Conclusions and Decisions of APIRG/18 Meeting

Decision 18/38 C	Amendment of AFI Basic ANP/FASID to Reflect The Transition From AIS to AIM	That, ICAO circulate and process the AFI ANP/FASID (Doc 7474 Vol.1&2) amendment proposals relating to the Transition from AIS to AIM at Appendix 3.5G and Appendix 3.5F1 to 3.5F9.		
Conclusion 18/39 C	Receiving WAFS Products and Related OPMET Information Through SADIS	That, the following five States in the AFI region: Burundi, Eritrea, Liberia, Sao Tome and Principe and Sierra Leone which have not yet implemented SADIS, endeavor to address this deficiency in accordance with Conclusion 10/31 of the APIRG/10 meeting as a matter of urgency.		
Conclusion 18/40 C	Implementation of The WAFS in The AFI Region	That SADIS Users/States in the AFI Region: a) who have not already implemented Secure SADIS FTP, arrange to obtain Secure SADIS FTP log on credentials from the SADIS Provider State; b) take action to obtain GRIB2 compatible visualization software from their workstation suppliers; c) monitor developments for future requirements of a SADIS satellite broadcast beyond 2015 and respond in a timely fashion to any future surveys/questionnaires on this subject in order to ensure their views are noted; d) apply for WAFS Internet File Service (WIFS) account(s) through the ISCS/WIFS Provider State for use as backup/contingency; e) review the published workstation evaluation reports in order to assess which systems best meet their needs; and f) make all efforts to migrate to Secure SADIS FTP before 30 November 2012 or risk losing access to the Internet-based provision of SADIS.		
Conclusion 18/41 C	Implementation of AMBEX Handbook Procedures	That, Dakar and Pretoria RODB Provider States: a) implement an automatic OPMET data monitoring scheme using procedures in Chapter 12 and Appendix F of the AMBEX Handbook on quarterly basis (March 31, June 30, August, 31 and December 31 of each year); b) perform regular 24 hour simultaneous monitoring starting at 0000 UTC on the first Wednesday of every month; and c) distribute the monitoring statistics to the Chairman of the OPMET Management and the Secretariat with effect from July 2012.		
Decision 18/42 C	Development of Back Up Procedures for The AFI RODBs	That, a Core Team of experts consisting of Members from Kenya, Madagascar, Senegal, South Africa and ASECNA be established to develop back up procedures for the AFI RODBs.		
Conclusion 18/43 C	Implementation of an AFTN Circuit between Dakar and Pretoria RODBs to Support	That Dakar and Pretoria RODBs Provider States, a) investigate the best possible way to implement a backup circuit between the two RODBs for the		

APIRG/18 Report 6 2012

List of Conclusions and Decisions of APIRG/18 Meeting

	Back-Up Contingency Capabilities	implementation of the backup procedures between the RODBs, in time for the MTF/4 meeting September 2012 and b) implement reliable telecommunications facilities to support back-up procedures for the AFI RODBs.	
Decision 18/44 C	Amendment to the AMBEX Handbook	That, a) Appendices A and B to the AMBEX Handbook be updated by the MET/SG Secretariat to reflect AFTN addresses for the IROGs Bangkok, Jeddah and Rio de Janeiro; and b) the amended AMBEX Handbook given in Appendix 3.6A to this report, be: i. endorsed as the AMBEX Handbook Seventh Edition, Amendment 2; and published by the MET/SG Secretariat by July 2012.	
Conclusion 18/45 C	SIGMET Monitoring and OPMETOPMET Routing Tables	That, a) the two AFI RODB Provider States be invited to monitor the reception of SIGMET information during the regular (twice yearly) EUR Region SIGMET tests and report; b) the two AFI IROGs and ROC Toulouse exchange their routing tables and verify the coherency of these tables; and c) the AFI IROGs be invited to review their current routing tables, the status of OPMET reception, and update the routing tables as necessary.	
Conclusion 18/46 C	Implementation of AFI OPMET data catalogue	That, the OPMET data catalogue given in <u>Appendix 3.6B</u> to this report, be expeditiously finalized and implemented by States in the AFI Region.	
Decision 18/47 C	Amendment to the AFI Regional SIGMET Guide	That, the amendment to the SIGMET Guide given in <u>Appendix 3.6C</u> to this report, is approved as the AFI Regional SIGMET Guide Ninth Edition, Amendment 2.	
Conclusion 18/48 C	Measures To Improve The Issuance of SIGMET in the AFI Region	That, the ICAO Dakar and Nairobi Regional offices sensitize meteorological authorities in the AFI Region on the importance of continuous monitoring, by meteorological watch offices (MWOs), of hazardous meteorological conditions that would warrant the issuance of SIGMET information in their respective areas of responsibility.	
Conclusion 18/49 C	Revision of OPMETOPMET Data Requirements	That: a) information related to the requirements of OPMET data from non-AOP aerodromes as given at Appendix 3.6D to this report, be submitted by ICAO Dakar and Nairobi Regional offices to the concerned States for approval, before amending the AFI FASID MET Table 2A and Annex 1 to the SADIS User Guide (SUG); and the non-AOP aerodromes as listed in Appendix 3.6E to this report, be deleted from AFI FASID MET Table 2A.	

APIRG/18 Report 7 2012

List of Conclusions and Decisions of APIRG/18 Meeting

	1			
Conclusion 18/50 C	Improvement of OPMET Availability from AFI States Aerodromes	That, efforts be made by the concerned States to improve the availability at Dakar RODB, of the required OPMET information from Accra, Conakry, Freetown, Kano, Kinshasa, Lagos and Luanda.		
Decision 18/51 C	Preparation of AFI XML Transition Plan	That, the preparation of the AFI XML Transition Plan be deferred until the adoption of Amendment 76 to Annex 3 (July 2013) at the earliest.		
Conclusion 18/52 C	Issuance and Dissemination of SIGMET	That: a) ICAO Regional offices should make concerted efforts to assist States address shortcomings and difficulties identified; b) the MWO Provider States listed in Appendix 3.6F take the required measures to remove operational shortcomings in SIGMET provision; and c) Roberts field and Kinshasa FIRs MWOs consider bilateral arrangements with adjacent MWOs (i.e. Dakar and Brazzaville MWOs respectively) for the provision of SIGMET information on behalf of the States concerned.		
Conclusion 18/53 C	Awareness Seminars on the AFI Air Traffic Management Volcanic Ash Contingency Plan	That ICAO Dakar and Nairobi Regional offices through the ATM/MET Task Force, conduct regional awareness seminars on the AFI ATM Volcanic Ash Contingency Plan in view of: a) Making all aviation stockholders in the AFI region aware of ATM VACP; b) Supporting its implementation; and c) Proposing further improvements to the plan.		
Conclusion 18/54 C	Alternative Funding Sources for the Establishment and Implementation of QMS for the Provision of Aeronautical Meteorological Service and Aeronautical Information Management (AIM)	That ICAO and WMO investigate as a matter of urgency other possible sources of funding besides cost recovery to assist States willing to enter into a twinning or bilateral arrangements in order to fast-track the implementation of QMS for the provision of aeronautical meteorological (MET) service and aeronautical information management (AIM) .		
Conclusion 18/55 C	States Participation In The Cooperative Programme for Operational Meteorology (COMET) Through Safe Skies For Africa (SSFA) Programme	That: States requiring aeronautical meteorology training material fro SSFA in collaboration with COMET to contact the ICAO Regional offices as appropriate.		
DECISION 18/56 C	Future work programme of the MET sub-group	That, the work programme of the MET/SG be updated as show in Appendix 3.6I.		
Conclusion 18/57 C	Development of action plans on CO2 emissions reduction activities	That States: a) continue to consider environmental issues in the planning and implementation of regional air navigation systems; b) bring to the attention of the ICAO Secretariat specific areas where additional guidance on environmental benefits would be valuable; c) ensure that their national Action Plan focal points		

APIRG/18 Report 8 2012

List of Conclusions and Decisions of APIRG/18 Meeting

		collaborate with relevant stakeholders for all the operational measures that States wish to develop, implement and/or include in their action plans; d) promote use of the ICAO IFSET tool for the quantification of environmental benefits from operational measures, as part of the development of States' action plans; and e) e) ensure that civil aviation experts are included in their delegation attending UNFCC meetings where environmental issues are considered.		
Conclusion 18/58	Estimation and reporting of	That States:		
C	operational benefits	a) are urged to use the ICAO Fuel Savings Estimation Tool (IFSET) or a more advanced tool to estimate environmental protection benefits accrued from operational improvements; b) include environmental benefits analysis in their plans to implement operational improvements that may reduce fuel burn at a regional or national levels; and c) report the benefits to ICAO on a quarterly basis using the table to report environmental benefits of		
		operational benefits at <u>Appendix 3.7A</u> to this report.		
Decision 18 /59 A, C	Incorporation of Operational Benefits Tasks in the PRND Working Group Terms of Reference	That the terms of reference of the PRND-WG be amended to include consideration of operational benefits related to environmental protection.		
Conclusion 18/60	Participation of the Africa-	That, in preparation for the Twelfth Air Navigation Conference		
A, C	Indian ocean (AFI) region at AN-Conf/12	 (AN-Conf/12) to be held in Montreal from 10 to 30 November 2012: a) AFI States and aviation stakeholders participate in the workshops to be organized by ICAO in Dakar (July 2012) and Nairobi (August 2012); and b) AFCAC coordinate with States and regional organizations the development of a common AFI position at the AN-Conf/12 Agenda items. 		
Conclusion 18/61 A, C	Single centralized air navigation deficiencies database	That States and International Organizations: a) test the centralized database on iSTARS platform using the guidance at Appendix 4.1A; b) update the data as necessary in coordination with ICAO Regional offices, Nairobi/Dakar; and c) provide feedback to ICAO Regional office, Nairobi/Dakar by 31 August 2012.		
Conclusion 18/62 A, C	Improvement of Deficiency Reporting	That, in order to encourage reporting of deficiencies, follow up, collection of information on impediments to implementation, and to facilitate identification of solutions, AFI States and other stakeholders are encouraged to use the list of reporting areas at Appendix 4.3A to the report on agenda item 4.3, as a guide to minimum reporting.		
Conclusion 18/63	Measures to Address Human	That, among efforts to reduce deficiencies, States addresse the		
A, C	Factors And Infrastructure	following Haman Factors and aviation infrastructure issues:		

APIRG/18 Report 9 2012

List of Conclusions and Decisions of APIRG/18 Meeting

	Deficiencies	a)	Human Factors
		i)	Undertake training courses to improve the proficiency
			of controllers on one hand and to assist them in the
			implementation of runway safety measures on the other hand; and
		ii)	Undertake pilot training on the implementation of runway safety measures, crew discipline onboard and measures preventing loss of control.
		b)	Infrastructure deficiencies
		i)	Implement previous APIRG Conclusion on CPDLC implementation to back-up VHF and HF in remote areas; and
		ii)	Implementation and usage of PBN in TMAs.
Conclusion 18/64 A, C	Participation of Stakeholders in the APIRG Meetings	meteoro	ates extend invitation to all stakeholders including blogy and airport operators and Air Navigation Service ors (ANSPs) to participate in APIRG meetings.
		Орегаю	its (ANSF 8) to participate in AFIRO meetings.

APIRG/18 Report 10 2012