# **APPENDIX 5F:**

# INTERNATIONAL CIVIL AVIATION ORGANIZATION



# AFRICA AND INDIAN OCEAN (AFI) REGIONAL SIGMET GUIDE

**TENTH EDITION — DECEMBER 2014** 

The designations employed and the presentation of the material in this publication do not imply the expression of any opinion whatsoever on the part of ICAO concerning the legal status of any country, territory, city or area or of its authorities, or concerning the delimitation of its frontiers or boundaries.

# RECORD OF AMENDMENTS AND CORRIGENDA

Amendments			
No.	Date of issue	Date entered	Entered by

Corrigenda				
No.	Date of issue	Date entered	Entered by	

\_\_\_\_\_

# TABLE OF CONTENTS

								Page
RECO	ORD OF AN	MENDN	MENTS AND CO	RRIGEND	OA			iii
TABI	LE OF CON	TENTS	S					iv
1. I	INTRODUC	TION.						1
1.1	General.							1
1.2	Amendn	nents of	the AFI Regional	I SIGMET C	Guide			1
2. ]	RESPONSII	BILITI	ES AND COORI	DINATION	·			3
2.1								
2.2	Meteoro	logical	watch office (MW	VO) responsi	bilities			3
2.3			e (ATS) unit resp					
2.4	Pilot resp	ponsibil	ities					5
2.5	Coordina	ation be	tween MWOs and	d ATS units				6
2.6	Coordina	ation be	tween MWOs, V	AACs, TCA	Cs and State	e volcano obse	rvatories	6
3. 1	PROCEDUI	RES FO	R PREPARATI	ON OF SIG	GMET INF	ORMATION		7
3.1	General.							7
3.2	SIGMET	Γ pheno	mena					7
3.3	Allowab	le abbre	viations					8
3.4	SIGMET	Γ structι	ıre					9
3.5	SIGMET	Γ forma	-					9
3.6	Dissemin	nation o	f SIGMET					29
APPE A6-1	ENDIX A:		ET GUIDANCI			_	· · ·	
APPE	ENDIX B:	SIGM	ET EXAMPLES	S				45
APPE	ENDIX C:	AFI F	EGIONAL SIG	MET TEST	PROCED	URES		60
AT	TACHMEN'	T C-1:	MWO AFTN A	DDRESSES				69
AT	TACHMEN'	T C-2:	SIGMET TEST	FOCAL PO	INTS			72

\_\_\_\_\_

#### 1. INTRODUCTION

#### 1.1 General

- 1.1.1. The main purpose of this Africa and Indian-Ocean (AFI) regional SIGMET guide is to provide guidance for standardization and harmonization of the procedures and formats related to the preparation and issuance of aeronautical meteorological information pertaining to specified enroute hazardous weather phenomena, known as SIGMET. The guidance is complementary to Annex 3 to the Convention on International Civil Aviation *Meteorological Services for International Air Navigation*, the Standards and Recommended Practices (SARPs) contained therein regarding SIGMET, and to the SIGMET-related provisions in ICAO AFI Regional Air Navigation Plan (Doc. 7474).
- 1.1.2. ICAO provisions concerning the preparation and issuance of SIGMET information are primarily contained in:
  - Annex 3 Meteorological Service for International Air Navigation, Part I, Chapters 3 and 7 and Part II, Appendix 6;
  - Annex 11 Air Traffic Services, Chapter 4, 4.2.1 and Chapter 7, 7.1;
  - AFI Regional Air Navigation Plans, Volume I Basic ANP, Part VI Meteorology (MET);
  - AFI Regional Air Navigation Plans, Volume II, FASID, Part VI Meteorology (MET) FASID, Tables MET 1B, MET 3A and MET 3B;
  - Procedures for Air Navigation Services Air Traffic Management (PANS-ATM Doc 4444), Chapter 9, 9.1.3.2;
  - Regional Supplementary Procedures (Doc 7030), Part 1, 11.2;
  - ICAO Abbreviations and Codes (Doc 8400);
  - Handbook on the International Airways Volcano Watch (IAVW) Operational Procedures and Contact List (Doc 9766);
  - Manual of Aeronautical Meteorological Practice (Doc 8896), Chapters 1 and 4;
  - Manual on Coordination between Air Traffic Services, Aeronautical Information Services and Aeronautical Meteorological Services (Doc 9377).
- 1.1.3. This regional SIGMET guide is primarily intended to assist meteorological watch offices (MWOs) in preparing and disseminating SIGMET information in conformance with the format prescribed in ICAO Annex 3. The explanations of the format to be used are accompanied by examples. The regional SIGMET guide also provides information regarding the necessary coordination between the MWOs, air traffic services (ATS), volcanic ash advisory centres (VAACs), tropical cyclone advisory centres (TCACs) and pilots, and their respective responsibilities.

#### 1.2 Amendments of the AFI Regional SIGMET Guide

- 1.2.1 Any proposals for amendments to the AFI regional SIGMET Guide, which States or international organizations concerned consider necessary, due to changes in operational requirements for SIGMET or to any other developments, should be forwarded for consideration by the ICAO Regional Offices of Dakar, Senegal and Nairobi, Kenya as the case may be.
- 1.2.2 Major changes in the AFI regional SIGMET Guide should lead to the issuance of a new edition number and minors changes of the Guide should be referred as an "Amendment" or "Corrigenda" without any change to the edition number.

1.2.3 Majors changes are any changes initiated through provisions in ICAO Annexes standards related to SIGMET except editorial changes. Major changes should be approved through Decisions of an AFI Planning and Implementation Regional Group (APIRG) meeting.

1.2.4 Amendment" or "Corrigenda" are minor editorials changes to be approved only by the AFI Infrastructure and Information Management Sub-Group (IIM/SG) meetings.

#### 2. RESPONSIBILITIES AND COORDINATION

#### 2.1 General

- 2.1.1 SIGMET messages provide information on hazardous meteorological phenomena; hence they are considered a high priority among other types of meteorological information provided to the aviation users. The primary purpose of SIGMET is to provide relevant information for in-flight service, which requires timely transmission of the SIGMET messages to pilots by the ATS units and/or through VOLMET and D-VOLMET. Further information on the responsibilities of each party involved in the SIGMET process can be found in the *Manual on Coordination between Air Traffic Services, Aeronautical Information Services and Aeronautical Meteorological Services* (Doc 9377).
- 2.1.2 Airlines are the main users of the SIGMET information. They contribute to the effectiveness of the SIGMET service through issuance of special air-reports reported by pilots to the ATS units. Special air-reports are among the most valuable sources of information for the MWOs in the preparation of SIGMET. The ATS units receiving special air-reports should forward them to their associated MWOs without delay.
- 2.1.3 In view of the foregoing, it should be well understood that the effectiveness of the SIGMET service depends strongly on the level of collaboration between the MWOs, ATS units, pilots, TCACs, VAACs and State volcano observatories. That is why, close coordination between these parties, as well as mutual understanding of their needs and responsibilities are essential for the successful implementation of the SIGMET service.
- 2.1.4 For the special cases of SIGMET for volcanic ash and tropical cyclones, the MWOs are provided with advisories from VAACs and TCACs respectively, as designated in the AFI regional ANP.
- 2.1.5 SIGMET is also used for flight planning. This requires global dissemination of SIGMET through the AFI regional OPMET data banks (RODBs), the aeronautical fixed service (AFS) satellite distribution system (SADIS 2G) and the Internet-based Secure SADIS FTP service. SIGMET should also be distributed to the World Area Forecast Centres (WAFCs) London and Washington for use in the preparation of the significant weather (SIGWX) forecasts.

# 2.2 Meteorological watch office (MWO) responsibilities

- 2.2.1 SIGMET is to be issued by the MWO in order to provide timely information on the occurrence or expected occurrence of specified en-route weather phenomena affecting the safety of the flight operations in the MWO's area of responsibility. SIGMET provides information concerning the location, extent, intensity and expected evolution of the specified phenomena.
- 2.2.2 Information about the provision of the SIGMET service, including details on the designated MWO(s), is to be included in the State's Aeronautical Information Publication (AIP) as required by Annex 15 *Aeronautical Information Service*, Appendix 1, GEN 3.5.8.
- 2.2.3 If a State is temporarily unable to meet its obligations for establishing MWO(s) and for provision of SIGMET, arrangements have to be made for another State to assume this responsibility. Such delegation of responsibilities is to be agreed by the meteorological authority of each State concerned and should be notified by a NOTAM, within the State's AIP and in a letter to the ICAO Regional Office concerned.
- 2.2.4 The meteorological authority concerned should ensure that the MWO obligations and responsibilities are clearly defined and assigned to the unit designated to serve the MWO. Corresponding operational procedures should be established and the meteorological staff should be trained accordingly.
- 2.2.5 In preparing SIGMET information MWOs should follow the format prescribed in Annex 3, Appendix 6, Table A6-1. Whilst Table A6-1 is the authoritative source, this regional

SIGMET guide provides more specific instructions on how SIGMET should be compiled. The aim is to ensure that SIGMET is produced reliably and consistently worldwide.

- 2.2.6 SIGMET must be issued only for those weather phenomena listed in Annex 3, Appendix 6, 1.1.4 and only when specified criteria for their intensity and spatial extent are met.
- 2.2.7 The MWOs should be adequately equipped in order to be able to identify, analyze and forecast those phenomena for which SIGMET is required. The MWO should make use of all available sources of information including:
  - special air-reports passed to the MWO from ATS (voice communication);
  - special air-reports received from automated downlink;
  - numerical Weather Prediction (NWP) data, especially high resolution models where available;
  - meteorological observations, including those from automatic weather stations and human observers;
  - upper wind information;
  - information from meteorological satellites;
  - weather radar (including Doppler radar);
  - State volcano observatories;
  - Information from International Atomic Energy Agency (IAEA) through the relevant World Meteorological Organization (WMO) Regional Specialized Meteorological Centre (RSMC) for radioactive cloud;
  - local knowledge;
  - volcanic ash or tropical cyclone advisory messages.
- 2.2.8 On receipt of a special air-report from the associated ACC or FIC, the MWO should:
  - a) issue SIGMET information based on the special-air report; or
  - b) send the special air-report for onward transmission in the case that the issuance of SIGMET information is not warranted (e.g., the phenomenon concerned is of transient nature).
- 2.2.9 Appropriate telecommunication means should be available at the MWO in order to ensure timely dissemination of SIGMET according to a dissemination scheme, which should include transmission to:
  - local ATS users:
  - aerodrome MET offices within their area of responsibility, where SIGMET is required for briefing and/or flight documentation;
  - other MWOs in accordance with AFI regional air navigation plan;
  - Centres designated for transmission of VOLMET or D-VOLMET where SIGMET is required for those transmissions;
  - responsible AMBEX centres and AFI regional OPMET data banks (RODBs). It should be arranged that, through the AMBEX scheme, SIGMETs are sent to the designated RODB in the other ICAO regions, to the WAFCs and to the SADIS providers.

2.2.10 In issuing SIGMET for tropical cyclones or volcanic ash, the MWOs should include as appropriate the advisory information received from the TCAC La Réunion or VAAC Toulouse. In addition to the information received from the TCAC and VAAC, the MWOs may use the available complementary information from other reliable sources.

# 2.3 Air traffic service (ATS) unit responsibilities

- 2.3.1 Close coordination should be established between the MWO and the corresponding ATS unit (ACC or FIC) and arrangements should be in place to ensure:
  - receipt without delay and display at the relevant ATS units of SIGMET issued by the associated MWO;
  - receipt and display at the ATS unit of SIGMETs issued by MWOs responsible for the adjacent FIRs/ACCs if these SIGMETs are required according to 2.3.4 below; and
  - transmission without delay by the ATS unit of special air-reports received through voice communication to the associated MWO.
- 2.3.2 SIGMET information should be transmitted to aircraft with the least possible delay on the initiative of the responsible ATS unit, by the preferred method of direct transmission followed by acknowledgement or by a general call when the number of aircraft would render the preferred method impracticable.
- 2.3.3 SIGMET information transmitted to aircraft-in-flight should cover a portion of the route up to two hours flying time ahead of the aircraft. SIGMET should be transmitted only during the time corresponding to their period of validity.
- 2.3.4 Air traffic controllers should ascertain whether any of the currently valid SIGMETs may affect any of the aircraft they are controlling, either within or outside the FIR/CTA boundary, up to two hours flying time ahead of the current position of the aircraft. If this is the case, the controllers should at their own initiative transmit the SIGMET promptly to the aircraft-in-flight likely to be affected. If necessary, the controller should pass to the aircraft available SIGMETs issued for the adjacent FIR/CTA, which the aircraft will be entering, if relevant to the expected flight route.
- 2.3.5 The ATS units concerned should also transmit to aircraft-in-flight the special air reports received, for which SIGMET has not been issued. Once a SIGMET for the weather phenomenon reported in the special air report is made available this obligation of the ATS unit expires.

#### 2.4 Pilot responsibilities

- 2.4.1 Timely issuance of SIGMET information is largely dependent on the prompt receipt by MWOs of special air-reports. It is essential therefore, that pilots prepare and transmit such reports to the ATS units whenever any of the specified en-route meteorological conditions are encountered or observed.
- 2.4.2 It should be emphasized that, even when automatic dependent surveillance (ADS) is being used for routine air-reports, pilots should continue to make special air-reports.
- 2.4.3 Pilots should compile special air-reports and disseminate to ATS by air-ground data link as per Annex 3, Appendix 4, 1.2 and *Procedures for Air Navigation Services Air Traffic Management* (PANS-ATM, Doc 4444), 4.12.3.2, or by voice communication as per Annex 3, Appendix 4, 1.3 and PANS-ATM (Doc 4444), 4.12.3.3.

Note. — The MWO will compile special air-reports for uplink as per Annex 3, Appendix 6, and as reported using the instructions given PANS-ATM, Appendix 1.

#### 2.5 Coordination between MWOs and ATS units

- 2.5.1 To achieve the best service to aviation and as part of the collaborative decision-making process, close coordination between the MWO and the ATS units is required. This is of particular importance for the avoidance of hazardous weather.
- 2.5.2 A Letter of Agreement between the ATS authority and the meteorological authority is also recommended (as per Annex 3, 4.2) to outline the responsibilities and coordination processes between the MWOs and ATS units.

#### 2.6 Coordination between MWOs, VAACs, TCACs and State volcano observatories

- 2.6.1 Amongst the phenomena for which SIGMET information is required, volcanic ash and tropical cyclones are of particular importance.
- 2.6.2 Since the identification, analysis and forecasting of volcanic ash and tropical cyclones requires considerable scientific and technical resources, normally not available at each MWO, VAACs and TCACs have been designated to provide volcanic ash advisories and tropical cyclone advisories respectively to the users and assist the MWOs in the preparation of SIGMETs for those phenomena. Close coordination should be established between the MWO and its responsible VAAC and/or TCAC.
- 2.6.3 Information regarding the VAACs and TCACs areas of responsibility and lists of MWOs and ACC/FICs to which advisories are to be sent is provided in the AFI regional ANP FASID Tables MET 3A and MET 3B. Volcanic ash advisories and tropical cyclone advisories are required for global exchange through SADIS as they are used by the operators during the pre-flight planning. Nevertheless, it should be emphasized that SIGMET information is still required especially for inflight re-planning. SIGMETs should be transmitted to aircraft-in-flight through voice communication, VOLMET or D-VOLMET, thus providing vital information for making in-flight decisions regarding large-scale route deviations due to volcanic ash clouds or tropical cyclones.
- 2.6.4 Information from State volcano observatories is an important part of the process for issuance of volcanic ash advisories and SIGMETs. Information from a State volcano observatory should be in the form of a Volcano Observatory Notification for Aviation (VONA) and include information on significant pre-eruption volcanic activity, volcanic eruptions or the presence of volcanic ash clouds. The format of the VONA is given in the *Handbook on the International Airways Volcano Watch (IAVW) Operational Procedures and Contact List* (Doc 9766), Appendix E.

#### 3. PROCEDURES FOR PREPARATION OF SIGMET INFORMATION

#### 3.1 General

- 3.1.1 SIGMET is intended for transmission to aircraft in flight either by ATC or by VOLMET or D-VOLMET, and therefore, SIGMET messages should be kept concise. To this end, SIGMET information is prepared using approved ICAO abbreviations in ICAO Doc. 8400, a limited number of non-abbreviated words and, numerical values of a self-explanatory nature.
- 3.1.2 The increasing use of automated systems for handling the aeronautical meteorological information by the users makes it essential that all types of OPMET information, including SIGMET messages, are prepared and issued in the prescribed standardized format. Therefore, the format of the SIGMET message, as specified in Annex 3, Appendix 6, should be strictly followed by the MWOs.
- 3.1.3 The MWO should maintain watch over the evolution of the phenomenon for which a SIGMET has been issued. If the phenomenon persists or is expected to persist beyond the period of validity of the SIGMET, another SIGMET message for a further period of validity should be issued with updated information. SIGMETs for volcanic ash and tropical cyclone should be updated at least every 6 hours, while SIGMET for all other phenomena should be updated at least every 4 hours.
- 3.1.4 SIGMET should be promptly cancelled when the phenomenon is no longer occurring or no longer expected to occur in the MWO's area of responsibility.
- 3.1.5 Some SIGMET are generated using information from special air-reports (received by voice communications or data link (downlink)). The reporting of turbulence and icing used in special air-reports includes both moderate and severe categories (as per Doc 4444, Appendix 1).

Note. — Although the categories for the reporting, by pilots, of moderate and severe turbulence in special air-reports is provided in PANS-ATM (Doc 4444), some pilots report turbulence as "moderate to severe". A MWO is then faced with determining which category to use in a special air-report (uplink) or in a SIGMET message for severe turbulence. Some States elect to treat such "moderate to severe" observations as 'severe' in the context of using the report to prompt the issuance of a special air-report (uplink) or a SIGMET message.

# **3.2 SIGMET** phenomena

3.2.1 SIGMET shall only be issued for the phenomena listed in Table 1 below and only using the abbreviations as indicated.

Phenomena	Description	
Abbreviation		
OBSC TS	Thunderstorms that are obscured by haze or smoke or cannot be	
	readily seen due to darkness.	
EMBD TS	Thunderstorms that are embedded within cloud layers and cannot	
	be readily recognized.	
FRQ TS	Frequent thunderstorms where, within the area of thunderstorms,	
	there is little no separation between adjacent thunderstorms with	
	a maximum spatial coverage greater than 75%.	
SQL TS	A squall line indicating that a line of thunderstorms with little or	
	no space between clouds.	
OBSC TSGR	Thunderstorms with hail that are obscured by haze or smoke or	
	cannot be readily seen due to darkness.	
EMBD TSGR	Thunderstorms that are embedded within cloud layers and cannot	
	be readily recognized.	
FRQ TSGR	Frequent thunderstorms with hail, within the area of	
	thunderstorms, there is little or no separation between adjacent	

Phenomena	Description
Abbreviation	
	thunderstorms with a maximum spatial coverage greater than
	75%.
SQL TSGR	A squall line indicating that a line of thunderstorms with hail
	with little or no space between clouds.
TC	A tropical cyclone with a 10 minute mean surface wind speed of
	17m/s (34 kt) or more.
SEV TURB	Severe turbulence referring to:
	• low-level turbulence associated with strong surface winds;
	• rotor streaming; or
	• clear air turbulence, whether in cloud or not in cloud.
	Note. — Turbulence should not be used in connection with
	convective clouds. Severe turbulence shall be considered
	whenever the peak value of the cube root of EDR exceeds 0.7.
SEV ICE	Severe icing not associated with convective cloud.
SEV ICE (FZRA)	Severe icing caused by freezing rain and not associated with
	convective cloud.
SEV MTW	Severe mountain wave the accompanying downdraft is 3 m/s
	(600 ft/min) or more or when severe turbulence is observed or
	forecast.
HVY DS	Heavy duststorm where the visibility is below 200 m and the sky
	is obscured.
HVY SS	Heavy sandstorm where the visibility is below 200 m and the sky
	is obscured.
VA	Volcanic ash
RDOACT CLD	Radioactive cloud

 Table 1: SIGMET phenomena abbreviations and descriptions

# 3.3 Allowable abbreviations Abbreviations that can be used in the meteorological section of SIGMET include are given in Table 1 above and in

Abréviation	Signification
ABV	Above
APRX	Approximate or approximately
AT	At (followed by time)
BLW	Below
BTN	Between
СВ	Cumulonimbus cloud
CLD	Cloud
CNL	Cancel or cancelled
CTA	Control Area
E	East or eastern longitude
ENE	East-north-east
ESE	East-south-east
EXP	Expect or expected or expecting
FCST	Forecast
FIR	Flight information region
FL	Flight level
FT	Feet
INTSF	Intensify or intensifying
KM	Kilometres

Abréviation	Signification
NE	North-east
NNE	North-north-east
NNW	North-north-west
NM	Nautical miles
NO	No
NW	North-west
OBS	Observe or observed or observation
PSN	Position
S	South or southern latitude
SE	South-east
SFC	Surface
SSE	South-south-east
SSW	South-south-west
STNR	Stationary
SW	South-west
TO	То
TOP	Cumulonimbus cloud top (height)
UIR	Upper Flight information region
W	West or western longitude

Abréviation	Signification
KT	Knots
LCA	Location
M	Metres
MOV	Move or moving or movement
MT	Mountain
N	North or northern latitude
NC	No change

Abréviation	Signification
WI	Within (area)
WID	Width or wide
WKN	Weaken or weakening
WNW	West-north-west
WSW	West-south-west
Z	Coordinated Universal Time

# 3.3.1 Table 2 below.

Abréviation	Signification
ABV	Above
APRX	Approximate or approximately
AT	At (followed by time)
BLW	Below
BTN	Between
CB	Cumulonimbus cloud
CLD	Cloud
CNL	Cancel or cancelled
CTA	Control Area
E	East or eastern longitude
ENE	East-north-east
ESE	East-south-east
EXP	Expect or expected or expecting
FCST	Forecast
FIR	Flight information region
FL	Flight level
FT	Feet
INTSF	Intensify or intensifying
KM	Kilometres
KT	Knots
LCA	Location
M	Metres
MOV	Move or moving or movement
MT	Mountain
N	North or northern latitude
NC	No change

Abréviation	Signification
NE	North-east
NNE	North-north-east
NNW	North-north-west
NM	Nautical miles
NO	No
NW	North-west
OBS	Observe or observed or observation
PSN	Position
S	South or southern latitude
SE	South-east
SFC	Surface
SSE	South-south-east
SSW	South-south-west
STNR	Stationary
SW	South-west
TO	То
TOP	Cumulonimbus cloud top (height)
UIR	Upper Flight information region
W	West or western longitude
WI	Within (area)
WID	Width or wide
WKN	Weaken or weakening
WNW	West-north-west
WSW	West-south-west
Z	Coordinated Universal Time

**Table 2:** SIGMET phenomena abbreviations and descriptions.

# 3.4 SIGMET structure

# 3.4.1 A SIGMET message consists of:

- **WMO Abbreviated Heading Line (WMO AHL)** all SIGMETs are preceded by an appropriate WMO AHL;
- *First line*, containing location indicators of the respective ATS unit and MWO, sequential number and period of validity;

- **SIGMET main body**, containing information concerning the observed or forecast weather phenomenon for which the SIGMET is issued together with its expected evolution within the period of validity;
- 3.4.2 The first two parts of the SIGMET message are common for all types of SIGMET. The format and content of the third part are different; that is why, in the following paragraphs the meteorological part of the SIGMET message is described separately for the three types of SIGMET.
- 3.4.3 Inclusion of more than one instance of a phenomenon in a SIGMET.

Footnote 21 to Table A6-1 permits the inclusion of more than one instance of a phenomenon within a single SIGMET, but footnote 26 to Table A6-1 restricts the use of the conjunction 'AND' to volcanic ash and tropical cyclone SIGMETs only. In both these cases only two 'instances' are permitted. As such, some States have determined that multiple instances of the same phenomena for SIGMET other than for volcanic ash and tropical cyclones should not be used.

#### 3.5 SIGMET format

Note. — In the following text, square brackets - [] - are used to indicate an optional or conditional element, and angled brackets - < > - for symbolic representation of a variable element, which in a real SIGMET accepts a discrete numerical value.

# 3.5.1 WMO header

# T<sub>1</sub>T<sub>2</sub>A<sub>1</sub>A<sub>2</sub>ii CCCC YYGGgg [BBB]

3.5.1.1 The group  $T_1T_2A_1A_2ii$  is the bulletin identification (WMO AHL) for the SIGMET message. It is constructed in the following way:

$T_1T_2$	Data type designator	WS – for SIGMET for meteorological phenomena other than
1 2		volcanic ash cloud or tropical cyclone
		WC – for SIGMET for tropical cyclone
		WV – for SIGMET for volcanic ash
$A_1A_2$	Country or territory	Assigned according to Table C1, Part II of Manual on the
	designators	Global Telecommunication System, Volume I – Global
		Aspects (WMO Publication No. 386)
ii	Bulletin number	Assigned on national level according to p 2.3.2.2, Part II of
		Manual on the Global Telecommunication System, Volume I
		- Global Aspects (WMO Publication No. 386)

**Table 3:** Specification of the WMO Abbreviated Header Line for SIGMET

- 3.5.1.2 CCCC is the ICAO location indicator of the communication centre disseminating the message (this may be the same as the MWO location indicator).
- 3.5.1.3 **YYGGgg** is the date/time group; where **YY** is the day of the month and **GGgg** is the time of transmission of the SIGMET in hours and minutes UTC (normally this time is assigned by the disseminating (AFTN) centre).

#### 3.5.2 First line of SIGMET

# CCCC SIGMET [nn]n VALID YYGGgg/YYGGgg CCCC-

3.5.2.1 The meaning of the groups in the first line of the SIGMET is as follows:

CCCC	ICAO location indicator of the ATS unit serving the FIR or CTA to which the SIGMET refers			
SIGMET	Message identifier			
[nn]n	Daily sequence number (see 3.5.2.2)			
VALID	Period of validity indicator			
YYGGgg/YYGGgg	Validity period of the SIGMET given by date/time group of the			
	beginning and date/time group of the end of the period (see 3.5.2.3)			
CCCC	ICAO location indicator of the issuing MWO			
-	Mandatory <b>hyphen</b> to separate the preamble from the text			

**Table 4:** Elements making up the first line of SIGMET

- 3.5.2.2 The numbering of SIGMETs starts every day at 0001 UTC. The sequence number should consist of up to three symbols and may be a combination of letters and numbers, such as:
  - **- 1**, **2**, ...
  - 01, 02, ...
  - **A01**, **A02**, ...

#### Examples:

# GOOO SIGMET 3 VALID 121100/121700 GOOY-FSSS SIGMET A04 VALID 202230/210430 FSIA-

- Note 1. No other combinations should be used, like "CHARLIE 05" or "NR7".
- Note 2. Correct numbering of SIGMET is very important since the number is used for reference in communication between ATC and pilots and in VOLMET and D-VOLMET.
- Note 3 In accordance with ICAO Annex 5 Units of Measurement to be Used in Air and Ground Operations, when the validity period ends at midnight, YY should be set for the following day and GGgg should be '0000'. i.e. SIGMET validity ending at midnight on the 23<sup>rd</sup> day of the month should be expressed as '240000'.
- 3.5.2.3 The following regulations apply when determining the validity period:
  - The period of validity of a **WS** SIGMET should be not more than 4 hours;
  - The period of validity of a **WC** or **WV** SIGMET should not be more than 6 hours:
  - In case of a SIGMET for an observed phenomenon, the filing time (date/time group in the WMO header) should be the same or very close to the time in the date/time group indicating the start of the SIGMET validity period;
  - When the SIGMET is issued for a forecast phenomenon:
    - ✓ the beginning of validity period should be the time of the expected commencement (occurrence) of the phenomenon in the MWO area of responsibility;
    - ✓ the time of issuance of a **WS** SIGMET should be not more than 4 hours before the start of validity period (i.e., expected time of occurrence of the phenomenon); and for **WC** (tropical cyclone) and **WV** (volcanic ash) SIGMET the lead time should be not more than 12 hours.

3.5.2.4 The period of validity is that period during which the SIGMET information is valid for transmission to aircraft in flight.

# Examples:

1) First two lines of a SIGMET for an observed phenomenon:

# WSUG31 HUEN 241120 HUEC SIGMET 3 VALID 241120/241500 HUEN-

2) First two lines of a SIGMET for a forecast phenomenon (expected time of occurrence 1530)

# WSNR31 DRRN 311130 DRRR SIGMET 1 VALID 311530/311930 DRRN-

- 3.5.3 <u>Structure of the meteorological part of SIGMET for weather phenomena other than for volcanic ash and tropical cyclone</u>
  - 3.5.3.1 The meteorological part of a SIGMET for weather phenomena consists of elements as shown in the table below.

Start of the second line of the message

1	2	3	4	5	6	7	8
Name of the FIR/UIR or CTA	Description of the phenomenon	Observed or forecast	Locatio n	Level	Movemen t or expected movemen t	Changes in intensity	Forecast position
See 3.5.3.2	See 3.5.3.3	See 3.5.3.4	See 3.5.3.5	See 3.5.3.6	See 3.5.3.7	See 3.5.3.8	See 3.5.3.9

 Table 5:
 Elements making up the meteorological part of SIGMET

# 3.5.3.2 Name of the FIR/UIR or CTA

or CCCC <name> FIR[/UIR]
CCCC <name> CTA

The ICAO location indicator and the name of the FIR/CTA are given followed by the appropriate abbreviation: FIR, FIR/UIR or CTA. The name may consist of up to 10 characters.

# Example:

#### HKNA NAIROBI FIR

# 3.5.3.3 Phenomenon

The phenomenon description consists of a qualifier and a phenomenon abbreviation. SIGMET should be issued only for the following phenomena observed or forecast at cruising levels (irrespective of altitude):

- thunderstorms if they are **OBSC**, **EMBD**, **FRQ** or **SQL** with or without hail (**GR**);
- turbulence only **SEV**
- icing only **SEV** with or without **FZRA**
- mountain waves only **SEV**
- dust storm only HVY
- sand storm only HVY
- radioactive cloud **RDOACT CLD**

The appropriate abbreviations and combinations, and their meaning are given in **Table** 1.

# 3.5.3.4 <u>Indication whether the phenomenon is observed or forecast</u>

OBS

or

OBS AT GGggZ

or

FCST

or

FCST AT GGggZ

The indication whether the phenomenon is observed or forecast is given by using the abbreviations **OBS** or **FCST**. **OBS AT** and **FCST AT** may be used, in which case they are followed by a time group in the form **GGggZ**. If the phenomenon is observed, **GGgg** is the time of the observation in hours and minutes UTC. If the exact time of the observation is not known the time is not included. When the phenomenon is based on a forecast without a reported observation, the time given for **GGggZ** represents the time of commencement of the phenomenon.

Examples:

**OBS** 

**OBS AT 0140Z** 

**FCST** 

FCST AT 0200Z

# 3.5.3.5 <u>Location of the phenomenon</u>

The location of the phenomenon is given with reference to geographical coordinates (latitude and longitude). Latitude and longitude may be reported in degrees, or in degrees and minutes. When reporting in degrees the format will be **Nnn** or **Snn** for latitude, and **Ennn** or **Wnnn** for longitude. When reporting in degrees and minutes the format will be **Nnnnn** or **Snnnn** for latitude, and **Ennnnn** or **Wnnnnn** for longitude. The MWOs should try to be as specific as possible in reporting the location of the phenomenon and, at the same time, to avoid overwhelming the SIGMET with too many coordinates, which may be difficult to process or follow when transmitted by voice radio.

The following are the possible ways to describe the location of the phenomenon:

1) An area of the FIR defined by a polygon. . Minimum 4 coordinates<sup>1</sup>, and not normally more than 7 coordinates. This is the format preferred operationally by users.

Symbolically, this is indicated as:

```
\begin{split} &WI < Nnn[nn] > \text{ or } < Snn[nn] > < Wnnn[nn] > \text{ or } < Ennn[nn] > - \\ &< Nnn[nn] > \text{ or } < Snn[nn] > < Wnnn[nn] > \text{ or } < Ennn[nn] > - \\ &< Nnn[nn] > \text{ or } < Snn[nn] > < Wnnn[nn] > \text{ or } < Ennn[nn] > - \\ &< Nnn[nn] > \text{ or } < Snn[nn] > < Wnnn[nn] > \text{ or } < Ennn[nn] > - \\ &< Nnn[nn] > \text{ or } < Snn[nn] > < Wnnn[nn] > \text{ or } < Ennn[nn] > - \\ &< Nnn[nn] > \text{ or } < Snn[nn] > < Wnnn[nn] > \text{ or } < Ennn[nn] > - \\ &< Nnn[nn] > \text{ or } < Snn[nn] > < Wnnn[nn] > \text{ or } < Ennn[nn] > - \\ &< Nnn[nn] > \text{ or } < Snn[nn] > < Wnnn[nn] > \text{ or } < Ennn[nn] > - \\ &< Nnn[nn] > \text{ or } < Snn[nn] > < Wnnn[nn] > \text{ or } < Snn[nn] > - \end{aligned}
```

WI N6030 E02550 - N6055 E02500 - N6050 E02630 - N6030 E02550

WI N60 E025 - N62 E27 - N58 E030 - N59 E26 - N60 E025

Note. — The points of a polygon should be provided in a clockwise order, and the end point should be a repeat of the start point.

<sup>&</sup>lt;sup>1</sup> Including the last point as a repeat of the first point to explicitly close the polygon

#### Use of polygons with complex FIR boundaries.

Annex 3 (18th Edition, July 2013) specifies that the points of a polygon '... should be kept to a minimum and should not normally exceed seven'. However, some FIR boundaries are complex, and it would be unrealistic to expect that a polygon would be defined that followed such boundaries exactly. As such, some States have determined that the polygon points be chosen in relation to the complex boundary such that the FIR boundary approximates, but is wholly encompassed by, the polygon, and that any additional area beyond the FIR boundary be the minimum that can be reasonably and practically described. Caution should however be exercised in those instances where international aerodromes are located in close proximity to such a complex FIR boundary. Appendix B to this Guide provides examples and advice with regard to describing such areas.

2a) In a sector of the FIR defined relative to a specified line joining two points on the FIR boundary<sup>2</sup>.

Symbolically this is indicated as:

```
<N OF> or <NE OF> or <E OF> or <SE OF> or <S OF> or <SW OF> or <W OF> or <NW OF> LINE <Nnn[nn]> or <Snn[nn]> <Wnnn[nn]> or <Ennn[nn]> - <Nnn[nn]> or <Snn[nn]> <Wnnn[nn]> or <Ennn[nn]>
```

For example:

#### NE OF LINE N2500 W08700 - N2000 W08300

#### W OF LINE N20 E042 - N35 E045

2b) In a sector of the FIR defined relative to a line of latitude and a line of longitude (effectively a quadrant);

Symbolically this is indicated as:

```
<N OF> or <S OF> or <Nnn[nn]> or <Snn[nn]> AND <E OF> or <W OF> <Wnnn[nn]> or <Ennn[nn]>
```

For example:

#### N OF N1200 AND E OF W02530

#### **S OF N60 W OF E120**

2c) In a sector of the FIR defined relative to a line of latitude or longitude (effectively a segment), where a coordinate of latitude (or longitude) defines a line, and the preceding descriptor defines on which side of the line the phenomena is expected

Symbolically, this is indicated as:

```
<N OF> or <S OF> <Nnn[nn]> or <Snn[nn]> or
```

<sup>&</sup>lt;sup>2</sup> or so close to the FIR boundary so as to leave no doubt that the intent is for the line to connect to the FIR boundary at that point (this is to allow for some small margin of error when judging the coordinates where the specified line would intersect the FIR boundary.

```
<E OF> or <W OF> <Wnnn[nn]> or <Ennn[nn]>
```

For example:

N OF S2230

**W OF E080** 

3) At a specific point within the FIR, indicated by a single coordinate of latitude and longitude.

Symbolically, this is indicated as:

```
<Nnn[nn]> or <Snn[nn]> <Wnnn[nn]> or <Ennn[nn]> - <Nnn[nn]> or <Snn[nn]> <Wnnn[nn]> or <Ennn[nn]>
```

For example:

N5530 W02230

S23 E107

More detail on reporting the location of the phenomena is given in the examples provided in **Appendix B** to this guide.

# 3.5.3.6 Flight level

Symbolically, the options permitted are:

or
SFC/FLnnn

or
SFC/nnnnM

or
SFC/nnnnFT

or
FLnnn/nnn

or
TOP FLnnn

or
ABV FLnnn

In more detail, the location or extent of the phenomenon in the vertical is given by one or more of the above methods, as follows:

1) reporting at a single flight level

**TOP ABV FLnnn** 

For example: FL320

2) reporting a layer extending from the surface to a given height in meters or feet

For example: SFC/3000M or SFC/9900FT

3) reporting a layer extending from a given FL to a higher flight level

For example: FL250/FL290

4) reporting a layer where the base is unknown, but the top is given:

For example: **TOP FL350** 

5) reporting a layer where the top is unknown, but the base is given:

For example: ABV FL350

Additional examples:

EMBD TS ... TOP ABV FL340 SEV TURB ... FL180/210 SEV ICE ... SFC/FL150 SEV MTW ... FL090

#### 3.5.3.7 Movement

Rate of movement is indicated in the following way:

MOV < direction > < speed > KT

or

**STNR** 

Direction of movement is given with reference to one of the sixteen (16) points of compass (N, NNE, NE, ENE, E, ESE, SE, SSE, S, SSW, SW, WSW, W, WNW, NW, NNW). Speed is given in KT. The abbreviation STNR is used if no significant movement is expected.

Examples:

**MOV E 25KT** 

**STNR** 

Note. — When also including a forecast position, care should be taken to ensure that the rate of movement and forecast position are consistent.

# 3.5.3.8 <u>Expected changes in intensity</u>

The expected evolution of the phenomenon's intensity is indicated by one of the following abbreviations:

**INTSF** 

or

WKN

or

NC

# 3.5.3.9 <u>Forecast position of the hazardous phenomena at the end of the validity period of the SIGMET message</u>

Note. — Annex 3 (18th Edition, July 2013) enables SIGMET to contain explicit forecast position information relating to hazardous phenomena other than volcanic ash or tropical cyclone.

# FCST <GGgg>Z

FCST is mandatory for this section. The **GGggZ** group should indicate the end of validity period as given in the first line of the SIGMET message.

Note. — In accordance with Annex 5 – Units of Measurement to be Used in Air and Ground Operations, when the validity period ends at midnight, YY should be set for the following day and GGgg should be '0000'. i.e. SIGMET validity ending at midnight on the 23<sup>rd</sup> day of the month should be expressed as '240000'.

The forecast position of the phenomenon is given with reference to geographical coordinates (latitude and longitude). Latitude and longitude may be reported in degrees, or in degrees and minutes. When reporting in degrees the format will be **Nnn** or **Snn** for latitude, and **Ennn** or **Wnnn** for longitude. When reporting in degrees and minutes the format will be **Nnnnn** or **Snnnn** for latitude, and **Ennnnn** or **Wnnnnn** for longitude. The MWOs should try to be as specific as possible in reporting the location of the phenomenon and, at the same time, to avoid overwhelming the SIGMET with too many coordinates, which may be difficult to process or follow when transmitted via voice radio.

The following are the possible ways to describe the forecast position of the phenomenon:

1) An area of the FIR defined by a polygon. Minimum 4<sup>3</sup> coordinates, and not normally more than 7 coordinates. This is the format preferred operationally by users.

Symbolically, this is indicated as:

```
 \begin{split} &WI < Nnn[nn] > \text{ or } < Snn[nn] > < Wnnn[nn] > \text{ or } < Ennn[nn] > - \\ &< Nnn[nn] > \text{ or } < Snn[nn] > < Wnnn[nn] > \text{ or } < Ennn[nn] > - \\ &< Nnn[nn] > \text{ or } < Snn[nn] > < Wnnn[nn] > \text{ or } < Ennn[nn] > - \\ &< Nnn[nn] > \text{ or } < Snn[nn] > < Wnnn[nn] > \text{ or } < Ennn[nn] > - \\ &< Nnn[nn] > \text{ or } < Snn[nn] > < Wnnn[nn] > \text{ or } < Ennn[nn] > - \\ &< Nnn[nn] > \text{ or } < Snn[nn] > < Wnnn[nn] > \text{ or } < Ennn[nn] > - \\ &< Nnn[nn] > \text{ or } < Snn[nn] > < Wnnn[nn] > \text{ or } < Ennn[nn] > - \end{aligned}
```

For example:

WI N6030 E02550 – N6055 E02500 – N6050 E02630 – N6030 E02550

WI N60 E025 - N62 E27 - N58 E030 - N59 E26 - N60 E025

Note. — The points of a polygon should be provided in a clockwise order, and the end point should be a repeat of the start point.

<sup>&</sup>lt;sup>3</sup> Including the last point as a repeat of the first point to explicitly close the polygon

2a) In a sector of the FIR defined relative to specified line joining two points on the FIR boundary<sup>4</sup>.

Symbolically, this is indicated as:

```
<N OF> or <NE OF> or <E OF> or <SE OF> or <S OF> or <SW OF> or <W
OF> or <NW OF> LINE <Nnn[nn]> or <Snn[nn]> <Wnnn[nn]> or <Ennn[nn]>
- <Nnn[nn]> or <Snn[nn]> <Wnnn[nn]>
```

For example:

#### NE OF LINE N2500 W08700 - N2000 W08300

#### W OF LINE N20 E042 - N35 E045

2b) In a sector of the FIR defined relative to a line of latitude and a line of longitude (effectively a quadrant);

Symbolically this is indicated as:

```
<N OF> or <S OF> or <Nnn[nn]> or <Snn[nn]> AND <E OF> or <W OF> <Wnnn[nn]> or <Ennn[nn]>
```

For example:

#### N OF N1200 AND E OF W02530

#### **S OF N60 W OF E120**

2c) In a sector of the FIR defined relative to a line of latitude or longitude (effectively a segment), where a coordinate of latitude (or longitude) defines a line, and the preceding descriptor defines on which side of the line the phenomena is expected

Symbolically, this is indicated as:

```
<N OF> or <S OF> <Nnn[nn]> or <Snn[nn]> or <E OF> or <W OF> <Wnnn[nn]> or <Ennn[nn]>
```

For example:

#### N OF S2230

#### **W OF E080**

3) At a specific point within the FIR, indicated by a single coordinate of latitude and longitude.

Symbolically this is indicated as:

<sup>&</sup>lt;sup>4</sup> or so close to the FIR boundary so as to leave no doubt that the intent is for the line to connect to the FIR boundary at that point (this is to allow for some small margin of error when judging the coordinates where the specified line would intersect the FIR boundary.

<Nnn[nn]> or <Snn[nn]> <Wnnn[nn]> or <Ennn[nn]> - <Nnn[nn]> or <Snn[nn]> <Wnnn[nn]> or <Ennn[nn]>

For example:

N5530 W02230

S23 E107

More details on reporting the location of the phenomenon are given in the examples in **Appendix B** to this guide.

Note. — Currently, there is no provision for indicating changes to the levels affected by phenomena between the initial position and the forecast position. As such, and as per footnote 31 to Table A6-1 of Annex 3 (18th Edition, July 2013), it should be assumed that the levels affected remain the same for both initial and forecast positions.

# 3.5.4 Structure of the meteorological part of SIGMET for volcanic ash

3.5.4.1 The general structure of the meteorological part of the SIGMET message for volcanic ash is given in the table below.

1	2	3	4	5	6	7	8
Name of the FIR/UIR or CTA	Name and location of the volcano and/or indicator for VA cloud	Time of observati on or forecast	Locatio n	Level and extent of the volcanic ash cloud	Movemen t or expected movemen t	Changes in intensity	Forecast position
See 3.5.4.2	See 3.5.4.3	See 3.5.4.4	See 3.5.4.5	See 3.5.4.6	See 3.5.4.7	See 3.5.4.8	See 3.5.4.9

**Table 6:** Elements making up the meteorological part of VA SIGMET

# 3.5.4.2 <u>Name of the FIR/UIR or CTA</u>

CCCC <name> FIR[/UIR]

or

CCCC <name> CTA

The ICAO location indicator and the name of the FIR/CTA are given followed by the appropriate abbreviation: FIR, FIR/UIR or CTA. The name may consist of up to 10 characters.

Examples:

#### HAAA ADDIS ABABA FIR

# 3.5.4.3 Name and location of the volcano and/or indicator for VA cloud

There are three combinations that may be used in this section.

1) If the location of the eruption is known but is un-named then the following format is appropriate:

#### VA ERUPTION PSN < lat, lon> VA CLD

Where 'VA ERUPTION' is mandatory. 'PSN' is an abbreviation for 'position', followed by the latitude and longitude, followed by the mandatory 'VA CLD'.

2) If the erupting volcano is known and named then the following format is appropriate:

#### VA ERUPTION MT <NAME> PSN <lat,lon> VA CLD

Where 'VA ERUPTION' is mandatory. 'MT' is an abbreviation for 'mountain' to be followed by the volcano's name. 'PSN' is an abbreviation for 'position', followed by the latitude and longitude, followed by the mandatory 'VA CLD'.

3) If the source of the volcanic ash is uncertain, then the following format is appropriate:

#### VA CLD

The location (latitude and longitude) of the volcano, when known and reported, may be reported in degrees, or in degrees and minutes. When reporting in degrees the format will be **Nnn** or **Snn** for latitude, and **Ennn** or **Wnnn** for longitude. When reporting in degrees and minutes the format will be **Nnnnn** or **Snnnn** for latitude, and **Ennnnn** or **Wnnnnn** for longitude.

For example:

#### VA ERUPTION PSN N27 W017 VA CLD

#### VA ERUPTION MT NYAMURAGIRA PSN S0124 E2960VA CLD

#### 3.5.4.4 Time of observation or forecast

OBS AT <GGgg>Z

or

# FCST AT <GGgg>Z

The time of observation is taken from the source of the observation – satellite image, special airreport, report from a volcano observing station, etc. If the VA cloud is not yet observed over the FIR but the volcanic ash advisory received from the responsible VAAC indicates that the cloud is going to affect the FIR within the next 12 hrs, SIGMET should be issued according as above and the abbreviation **FCST AT <GGgg>Z** should be used.

Examples:

**OBS AT 0100Z** 

**FCST AT 1200Z** 

# 3.5.4.5 Location of the phenomenon

The location of the phenomenon is given with reference to geographical coordinates (latitude and longitude). Latitude and longitude may be reported in degrees, or in degrees and minutes. When reporting in degrees the format will be **Nnn** or **Snn** for latitude, and **Ennn** or **Wnnn** for longitude. When reporting in degrees and minutes the format will be **Nnnnn** or **Snnnn** for latitude, and **Ennnnn** or **Wnnnnn** for longitude. The MWOs should try to be as specific as possible in reporting the location of the phenomenon and, at the same time, to avoid overwhelming the SIGMET with too many coordinates, which may be difficult to process or follow when transmitted by voice communication.

The following are the possible ways to describe the location of the VA phenomenon:

1) An area of the FIR defined by a polygon. Minimum 4 coordinates<sup>5</sup>, and not normally more than 7 coordinates. This is the format preferred operationally by users.

Symbolically, this is indicated as:

```
\begin{split} &WI < Nnn[nn] > \text{ or } < Snn[nn] > < Wnnn[nn] > \text{ or } < Ennn[nn] > \text{ -} \\ &< Nnn[nn] > \text{ or } < Snn[nn] > < Wnnn[nn] > \text{ or } < Ennn[nn] > \text{ -} \\ &< Nnn[nn] > \text{ or } < Snn[nn] > < Wnnn[nn] > \text{ or } < Ennn[nn] > \text{ -} \\ &< Nnn[nn] > \text{ or } < Snn[nn] > < Wnnn[nn] > \text{ or } < Ennn[nn] > \text{ -} \\ &< Nnn[nn] > \text{ or } < Snn[nn] > < Wnnn[nn] > \text{ or } < Ennn[nn] > \text{ -} \\ &< Nnn[nn] > \text{ or } < Snn[nn] > < Wnnn[nn] > \text{ or } < Ennn[nn] > \text{ -} \\ &< Nnn[nn] > \text{ or } < Snn[nn] > < Wnnn[nn] > \text{ or } < Ennn[nn] > \end{split}
```

For example:

WI N6030 E02550 - N6055 E02500 - N6050 E02630 - N6030 E02550

WI N60 E025 – N62 E27 - N58 E030 - N59 E26 - N60 E025

Note. — The points of a polygon should be provided in a clockwise order, and the end point should be a repeat of the start point.

#### Use of polygons with complex FIR boundaries.

Annex 3 (18th Edition, July 2013) specifies that the points of a polygon '... should be kept to a minimum and should not normally exceed seven'. However, some FIR boundaries are complex, and it would be unrealistic to expect that a polygon would be defined that followed such boundaries exactly. As such, some States have determined that the polygon points be chosen in relation to the complex boundary such that the FIR boundary approximates, but is wholly encompassed by, the polygon, and that any additional area beyond the FIR boundary be the minimum that can be reasonably and practically described. Caution should however be exercised in those instances where international aerodromes are located in close proximity to such a complex FIR boundary. Appendix B to this Guide provides examples and advice with regard to describing such areas.

2) Covering the entire FIR or CTA (this is only permitted for volcanic ash)

# **ENTIRE FIR**

<sup>&</sup>lt;sup>5</sup> Including the last point as a repeat of the first point to explicitly close the polygon

or

#### **ENTIRE CTA**

For describing an area of volcanic ash by reference to a zone defined by line of specified width, see the 'Level and extent' section that follows.

# 3.5.4.6 Level and extent of the volcanic ash cloud

When the Location of volcanic ash is described using the available descriptors in the 'Location section', the Level of the volcanic ash may be described using descriptors used for other phenomena, i.e.

FLnnn

or

SFC/FLnnn

or

SFC/nnnnFT

or

FLnnn/nnn

or

TOP FLnnn

or

ABV FLnnn

or

TOP ABV FLnnn

In more detail, the location or extent of the phenomenon in the vertical is given by one or more of the above methods, as follows:

1) reporting at a single flight level

For example:

**FL320** 

2) reporting a layer extending from the surface to a given height in meters or feet

For example:

SFC/3000M

SFC/9900FT

3) reporting a layer extending from a given FL to a higher flight level

For example:

FL250/FL290

4) reporting a layer where the base is unknown, but the top is given:

For example:

#### **TOP FL350**

5) reporting a layer where the top is unknown, but the base is given:

For example:

#### ABV FL350

Where it is preferred to describe the area affected by volcanic ash by describing a zone defined by a line of specified width (rather than a polygon), the following level/extent combination should be used:

FL KM WID LINE BTN [<
$$(lat,lon)^{P1}$$
 -  $(lat,lon)^{P2}$  - ... >] or FL NM WID LINE BTN [< $(lat,lon)^{P1}$  -  $(lat,lon)^{P2}$  - ... >]

Example:

FL150/210 50KM WID LINE BTN S0530 E09300 - N0100 E09530 - N1215 E11045 - N1530 E01330

If the VA cloud spreads over more than one FIR, separate SIGMETs should be issued by all MWOs whose FIRs are affected. In such a case, the description of the volcanic ash cloud by each MWO should encompass the part of the cloud, which lies over the MWO's area of responsibility. The MWOs should try and keep the description of the volcanic ash clouds consistent by checking the SIGMET messages received from the neighbouring MWOs.

#### 3.5.4.7 Movement or expected movement of the VA cloud

MOV <direction> <speed> KT

**STNR** 

The direction of movement is given by the abbreviation MOV (moving), followed by one of the sixteen points of compass: N, NNE, NE, ENE, E, ESE, SE, SSE, S, SSW, SW, WSW, W, WNW, NW and NNW. The speed of movement is given in KT.

Examples:

or

**MOV SSW 20KT** 

**STNR** 

Note. — When also including a forecast position, care should be taken to ensure that the rate of movement and forecast position are consistent

# 3.5.4.8 Expected changes in intensity

The expected evolution of the phenomenon's intensity is indicated by one of the following abbreviations:

**INTSF** 

or

**WKN** 

or

NC

# 3.5.4.9 <u>Forecast position of the Volcanic Ash cloud at the end of the validity period of the SIGMET message</u>

The area affected by a volcanic ash cloud at the end of the validity period can be described in the following ways.

As a polygon, using the following format:

FCST <GGgg>Z VA CLD APRX <(lat,lon)<sup>P1</sup> - (lat,lon)<sup>P2</sup> - ... >

Example:

FCST 1800Z VA CLD APRX N6300 W02000 - N6030 W01700 - N5815 W02230 - N6100 W02400 - N6300 W02000...

or, as a line of ash (of specified width in KM) defined by a sequence of coordinates

FCST <GGgg>Z VA CLD APRX nnKM WID LINE BTN <(lat,lon) $^{P1}$  - (lat,lon) $^{P2}$  - ... >

Example:

FCST 1800Z VA CLD APRX 90KM WID LINE BTN S4000 W09000 - S4300 W08500 - S3800 W07500 - S4500 W06000...

or, as a line of ash (of specified width in NM) defined by a sequence of coordinates

FCST <GGgg>Z VA CLD APRX nnNM WID LINE BTN <(lat,lon)  $^{P1}$  - (lat,lon)  $^{P2}$  - ... >

Example:

FCST 1800Z VA CLD APRX 55NM WID LINE BTN S4000 W09000 – S4300 W08500 – S3800 W07500 - S4500 W06000...

The **GGggZ** group should indicate the end of validity period as given in the first line of the SIGMET message. The description of the expected position of the volcanic ash cloud is given by a number of points forming a simplified geometrical approximation of the cloud.

Note. — Currently, there is no provision for indicating changes to the levels affected by volcanic ash between the initial position and the forecast position. As such, as per footnote 31 to Table A6-1 of Annex 3 (18th Edition, July 2013), it should be assumed that the levels affected remain the same for both initial and forecast positions.

Inclusion of multiple instances of volcanic ash phenomena.

Footnote 26 of Table A6-1 permits the word 'AND' in the 'Forecast position' section "To be used for [describing] two volcanic ash clouds or two centres of tropical cyclones simultaneously affecting the FIR concerned".

With regard to the portrayal of complex volcanic ash events (which implies multiple areas of volcanic ash at multiple levels) basic guidance in this regard is provided in Appendix B.

# 3.5.5 <u>Structure of the meteorological part of SIGMET for tropical cyclone</u>

3.5.5.1 The general structure of the meteorological part of the SIGMET messages for tropical cyclone is given in the table below.

1	2	3	4	5	6	7	8
Name of the FIR/UIR or CTA	Name of the tropical cyclone	Time of observati on or forecast	Locatio n of the TC centre	Vertical and horizontal extent of the CB cloud formation around TC centre	Movemen t or expected movemen t	Changes in intensity	Forecast position
See 3.5.5.2	See 3.5.5.3	See 3.5.5.4	See 3.5.5.55	See 3.5.5.6	See 3.5.5.7	See 3.5.5.8	See 3.5.5.9

**Table 7:** Elements making up the meteorological part of TC SIGMET

# 3.5.5.2 Name of the FIR/UIR or CTA

CCCC <name> FIR[/UIR]

or

CCCC <name> CTA

The ICAO location indicator and the name of the FIR/CTA are given followed by the appropriate abbreviation: FIR, FIR/UIR or CTA. The name may consist of up to 10 characters.

Example:

# FQEB MAPUTO FIR

#### 3.5.5.3 Name of the tropical cyclone

TC <name> (up to 10 characters, or 'NN' if not named)

The description of the tropical cyclone consists of the abbreviation **TC** followed by the international name of the tropical cyclone given by the corresponding WMO RSMC. If disturbance is expected to become a TC, but is not named at the time the forecast is issued, 'NN' is used for the TC name. .

Examples:

**TC GLORIA** 

**TC 04B** 

TC NN

# 3.5.5.4 Time of observation or forecast

OBS AT <GGgg>Z

or

# FCST AT <GGgg>Z

The time in UTC is given in hours and minutes, followed by the indicator **Z**. Normally, time is taken from the MWO's own observations or from a TC advisory received from the responsible TCAC. If the TC is not yet observed in the FIR but the tropical cyclone advisory received from the responsible TCAC, or any other TC forecast used by the MWO, indicates that the TC is going to affect the FIR within the next 12 hrs, SIGMET should be issued and the abbreviation **FCST AT <GGgg>Z** should be used.

Examples:

**OBS AT 2330Z** 

FCST AT 0900Z

3.5.5.5 Location of the TC centre

<location>

The location of the TC centre is given by its lat/long coordinates in degrees or degrees and minutes.

Example:

N1535 E14230

3.5.5.6 Vertical and horizontal extent of the CB cloud formation around TC centre

CB TOP [ABV or BLW] <FLnnn> WI <nnnKM or nnnNM> OF CENTRE

Examples:

CB TOP ABV FL450 WI 200NM OF CENTRE

CB TOP FL500 WI 250KM OF CENTRE

CB TOP BLW FL550 WI 250NM OF CENTRE

3.5.5.7 <u>Movement or expected movement</u>

MOV <direction> <speed>KMH[KT]

or

**STNR** 

The direction of movement is given by the abbreviation MOV (moving), followed by one of the sixteen points of compass: N, NNE, NE, ENE, E, ESE, SE, SSE, S, SSW, SW, WSW, W, WNW, NW, and NNW. The speed of movement is given in KMH or KT.

Examples:

**MOV NNW 30KMH** 

**MOV E 25KT** 

# 3.5.5.8 <u>Intensity change</u>

The expected change of the intensity of the tropical cyclone is indicated by one of the following abbreviations:

**INTSF** 

or

WKN

or

NC

3.5.5.9 <u>Forecast Position of the TC centre at the end of the validity period of the SIGMET message</u>

# FCST <GGgg>Z TC CENTRE <location>

The time given by **GGggZ** should be the same as the end of validity period indicated in the first line of the SIGMET message. Since the period of validity is up to 6 hours (normally, 6 hours), this is a 6-hour forecast of the position of the TC centre.

The forecast position of the TC centre is given by its lat/long coordinates following the general rules of reporting lat/long information provided in the examples in **Appendix B** to this Guide.

Example:

#### **FCST 1200Z TC CENTRE N1430 E12800**

Inclusion of multiple instances of Tropical Cyclone phenomena.

Footnote 26 of Table A6-1 of ICAO Annex 3 permits the word 'AND' in the 'Forecast position' section "To be used for [describing] two volcanic ash clouds or two centres of tropical cyclones simultaneously affecting the FIR concerned".

With regard to the portrayal of two tropical cyclones, simple guidance is provided in **Appendix B**.

# 3.5.6 <u>Cancellation of SIGMET</u>

- 3.5.6.2 Annex 3, 7.1.2 requires that "SIGMET information shall be cancelled when the phenomena are no longer occurring or are no longer expected to occur in the area".
- 3.5.6.3 As such, it is mandatory for an MWO to cancel any SIGMET that is currently valid but for which the specified phenomena no longer exists or is expected not to exist.
- 3.5.6.4 The cancellation is done by issuing the same type of SIGMET i.e. WS, WV or WC with the following structure:
  - WMO heading with the same data type designator;
  - First line that contains as period of validity the remaining time of the original period of validity;
  - Second line, which contains the name of the FIR or CTA, the combination CNL SIGMET, followed by the sequence number of the original SIGMET and its original validity period.

3.5.6.5 A cancellation SIGMET should have a unique sequence number, and should follow the format below.

For a SIGMET that is cancelled during its period of validity, the cancellation SIGMET will be of the form:

As an example, an original SIGMET of:

DGAC SIGMET A01 VALID 260300/260700 DGAA-DGAC ACCRA FIR EMBD TS FCST WI 120NM OF S1542 E9530 TOP FL450 MOV SW 5KT INTSF=

If it were to be cancelled early i.e. prior to 0700 UTC, then the following would be appropriate:

DGAC SIGMET A02 VALID 260600/260700 DGAA-DGAC ACCRA FIR CNL SIGMET A01 260300/260700=

#### Where:

- the sequence number will be the next incrementing, unique sequence number.
- the validity time will be the time remaining between issuance and the end time of the original SIGMET.
- the sequence number of the original (and to be cancelled) SIGMET shall follow 'CNL SIGMET '.
- the original validity time of the original (and to be cancelled) SIGMET shall be included in the message after the reference to the original SIGMET's sequence number.

For SIGMET for volcanic ash only, the following is permitted:

WSCD31 FTTJ 202155 FTTT SIGMET E03 VALID 202155/210000 FTTJ-FTTT NDJAMENA FIR CNL SIGMET E01 202000/210000 VA MOV TO WXYX FIR=

Where the FIR (FTTT in the example) into which the volcanic ash has moved is indicated.

# **Amendment of SIGMET**

3.5.7.2 If it is known that an existing SIGMET no longer accurately describes the existing or expected future evolution of the phenomenon, a new SIGMET, correctly describing the hazard should be issued, followed immediately by a cancellation of the original, erroneous SIGMET. The new SIGMET should be issued before the cancellation in order to ensure there is always a SIGMET in force and that the cancellation is not mistakenly understood to mean that the hazard has completely dissipated.

Originally issued SIGMET, later determined to no longer be accurate (bold text identifies points that will be changed):

WSCG21 FCBB 201855 FCCC SIGMET E01 VALID 202000/210000 FCBB-FCCC BRAZZAVILLE FIR SEV TURB FCST WI S1530 E13700 - **S1900 E13730** – **S2000 E13130** - S1600 E13500 - S1530 E13700 SFC/FL120 MOV SE 12KT WKN=

Updated SIGMET (bold text identifies points that have been changed):

WSCG21 FCBB 202155 FCCC SIGMET E02 VALID 202200/210000 FCBB -FCCC BRAZZAVILLE FIR SEV TURB FCST WI S1530 E13700 - **S2000 E13750** -**S2045 E13245** - S1600 E13500 - S1530 E13700 SFC/FL120 MOV SE 12KT WKN=

Cancellation SIGMET (this cancels the original SIGMET):

WSCG21 FCBB 202155 FCCC SIGMET E03 VALID 202155/210000 FCBB -FCCC BRAZZAVILLE FIR CNL SIGMET E01 202000/210000=

#### 3.6 Dissemination of SIGMET

- 3.6.5 SIGMET is part of operational meteorological (OPMET) information. According to ICAO Annex 3, the telecommunication facilities used for the exchange of the operational meteorological information should be the aeronautical fixed service (AFS).
- 3.6.6 The AFS consists of a terrestrial segment, AFTN/AMHS or ATN, and a satellite segment which comprises the SADIS provided by WAFC London, as well as the Internet-based Secure SADIS FTP and WIFS services provided by WAFC London and WAFC Washington respectively. Note that SIGMET priority indicator is **FF** for flight safety messages (Annex 10, Volume II, 4.4.1.1.3 refers).
- 3.6.7 Currently, AFTN links should be used by the MWOs to send the SIGMET, as follows:
  - to the adjacent MWOs and ACCs<sup>6</sup> using direct AFTN addressing;
  - when required for VOLMET or D-VOLMET, SIGMET should be sent to the relevant centre providing the VOLMET service;
  - SIGMET should be sent to both Dakar and Pretoria AFI OPMET Data Banks (RODBs);
  - SIGMET should be relayed to the SADIS providers for satellite/public internet dissemination, as well as to the WAFCs London and Washington, through the AMBEX scheme, via AFI Interregional OPMET Gateways (IROGs).
  - SIGMET for volcanic ash should be disseminated to the responsible VAAC (Toulouse).
- 3.6.8 Through SADIS, SIGMET is disseminated to all authorised users. In this way, SIGMET is available on a global basis, meeting the aeronautical requirements.

\_\_\_\_\_

<sup>&</sup>lt;sup>6</sup> For this dissemination it is required that SIGMET is available at the ACCs for transmission to aircraft in flight for the route ahead up to a distance corresponding to two hours flying time.

#### APPENDIX A: SIGMET GUIDANCE TABLE - SIMPLIFIED FROM ANNEX 3 TABLE A6-1

Note. — The table below seeks to provide more explicit guidance than that given in Table A6-1 of Annex 3 (18th Edition, July 2013). It does this by removing all references to the AIRMET message and special air-report message elements contained in Table A6-1. The table below simplifies the available options and provides more specific expansion of the symbolic structure of SIGMET messages, with guidance sub-titles where appropriate. It should be noted that Annex 3, Appendix 6, Table A6-1 remains the authoritative reference.

Ref	Element as	Detailed	Expanded symbolic - These 'expanded' symbolic	Examples. These examples of various SIGMET
No.	specified in	Content	representations of the various SIGMET code elements	code elements represent the interpretation A6-1 of
	Chapter 5 and		represent the interpretation of Table A6-1 of Annex 3.	Annex 3. MWOs are encouraged to align their
	Appendix 6		MWOs are encouraged to align their SIGMETs with the	SIGMETs with the examples below.
			guidelines below.	
1.1	Location	ICAO location	nnnn	YUCC <sup>2</sup>
	indicator of	indicator of the		YUDD <sup>2</sup>
	FIR/CTA (M) <sup>1</sup>	ATS unit		
		serving the FIR		
		or CTA to		
		which the		
		SIGMET refers		
		(M)		
1.2	Identification	Message	n	SIGMET 5
		identification	nn	SIGMET A3
		and sequence	nnn	SIGMET B10
		number $(M)^3$		
1.3	Validity period	Day-time groups	VALID nnnnnn/nnnnnn	VALID 221215/221600
		indicating the		VALID 101520/101800
		period of		VALID 252000/260000
		validity in UTC		VALID 122000/130400 (6 hour validity
		(M)		applicable to TC or
				VA only)
1.4	Location	Location	nnnn-	YUDO <sup>2</sup>
	indicator of	indicator of		YUSO <sup>2</sup>
	MWO (M)	MWO		

Ref No.	Element as specified in Chapter 5 and Appendix 6	Detailed Content  originating the	Expanded symbolic - These 'expanded' symbolic representations of the various SIGMET code elements represent the interpretation of Table A6-1 of Annex 3. MWOs are encouraged to align their SIGMETs with the guidelines below.	Examples. These examples of various SIGMET code elements represent the interpretation A6-1 of Annex 3. MWOs are encouraged to align their SIGMETs with the examples below.
		message with a separating hyphen (M)		
1.5	Name of the FIR/CTA or aircraft identification (M)	Location indicator and name of the FIR/CTA for which the SIGMET is issued (M)	nnnn nnnnnnnnn FIR nnnn nnnnnnnnn FIR/UIR nnnn nnnnnnnnnn CTA	YUCC AMSWELL FIR <sup>2</sup> YUDD SHANLON FIR/UIR <sup>2</sup> YUDD SHANLON FIR <sup>2</sup> YUCC AMSWELL CTA
2.1	Phenomenon (M)d <sup>1</sup>	Description of phenomenon causing the issuance of SIGMET (C)	OBSC <sup>5</sup> TSGR <sup>6</sup> EMBD <sup>7</sup> TS EMBD <sup>7</sup> TSGR <sup>6</sup> FRQ <sup>8</sup> TS FRQ <sup>8</sup> TSGR <sup>6</sup> SQL <sup>9</sup> TS SQL <sup>9</sup> TSGR <sup>6</sup> TC nnnnnnnnnn TC NN <sup>10</sup> SEV TURB <sup>11</sup> SEV ICE <sup>12</sup> SEV ICE (FZRA) <sup>12</sup> SEV MTW <sup>12</sup> HVY DS HVY SS	OBSC TS OBSC TSGR EMBD TS EMBD TSGR FRQ TS FRQ TSGR SQL TS SQL TGR TC GLORIA TC NN SEV TURB SEV ICE SEV ICE SEV ICE (FZRA) SEV MTW HVY DS HVY SS

Ref No.	Element as specified in Chapter 5 and Appendix 6	Detailed Content	Expanded symbolic - These 'expanded' symbolic representations of the various SIGMET code elements represent the interpretation of Table A6-1 of Annex 3. MWOs are encouraged to align their SIGMETs with the guidelines below.	Examples. These examples of various SIGMET code elements represent the interpretation A6-1 of Annex 3. MWOs are encouraged to align their SIGMETs with the examples below.
			VA ERUPTION PSN Nnn[nn] or Snn[nn] Ennn[nn] or Wnnn[nn] VA CLD	VA ERUPTION PSN N27 W017 VA CLD VA ERUPTION PSN S1200 E01730 VA CLD
			VA ERUPTION MT nnnnnnnnn PSN Nnn[nn] or Snn[nn] Ennn[nn] or Wnnn[nn] VA CLD	VA ERUPTION MT ASHVAL PSN S15 E073 VA CLD VA ERUPTION MT VALASH PSN N2030
			VA CLD RDOACT CLD	E02015 VA CLD  VA CLD
2.2	Observed or	Indication	OBS	RDOACT CLD OBS AT 1210Z
	forecast phenomenon (M)	whether the information is observed and expected to continue, or forecast (M)	OBS AT nnnnZ FCST FCST AT nnnnZ	OBS FCST AT 1815Z FCST

Ref No.	Element as specified in Chapter 5 and Appendix 6	Detailed Content		Expanded symbolic - These 'expanded' symbolic representations of the various SIGMET code elements represent the interpretation of Table A6-1 of Annex 3. MWOs are encouraged to align their SIGMETs with the guidelines below.	Examples. These examples of various SIGMET code elements represent the interpretation A6-1 of Annex 3. MWOs are encouraged to align their SIGMETs with the examples below.
2.3	Location (C) <sup>18</sup>	longitude	to and (in and	1) An area of the FIR defined by a polygon. The end point shall be a repeat of the start point. Minimum 4 coordinates and not normally more than 7 coordinates.  WI <sup>24</sup> Nnn[nn] or Snn[nn] Wnnn[nn] or Ennn[nn] – Nnn[nn] or Snn[nn] Wnnn[nn] or Ennn[nn]]  or  2a) In a sector of the FIR defined relative to a specified line joining two points on the FIR boundary. (or so close to the FIR boundary so as to leave no doubt that the intent is for the line to connect to the FIR boundary at that point).  [N][NE][E][SE][S][SW][W][NW] OF [LINE] Nnn[nn] or Snn[nn] Wnnn[nn] or Ennn[nn] — Nnn[nn] or Snn[nn] wnnn[nn] or Ennn[nn]  or  2b) In a sector of the FIR defined relative to a line of latitude and a line of longitude (effectively a quadrant);  N OF Nnn[nn] AND W OF Wnnn[nn] or	1) An area of the FIR defined by a polygon. The end point shall be a repeat of the start point. Minimum 4 coordinates (including the last point as a repeat of the first), and not normally more than 7 coordinates.  WI N6030 E02550 - N6055 E02500 - N6050 E02630 - N6030 E02550  WI N30 W067 - N32 W070 - N35 W068 - N30 W067  or  2a) In a sector of the FIR defined relative to a specified line joining two points on the FIR boundary (or so close to the FIR boundary so as to leave no doubt that the intent is for the line to connect to the FIR boundary at that point).  NE OF LINE N2515 W08700 - N2000 W08330 S OF LINE S14 E150 - S14 E155  or  2b) In a sector of the FIR defined relative to a line of latitude and a line of longitude (effectively a

Ref	Element as	Detailed	Expanded symbolic - These 'expanded' symbolic	Examples. These examples of various SIGMET	
No.	specified in	Content	representations of the various SIGMET code elements	code elements represent the interpretation A6-1 of	
1,0.	Chapter 5 and	Content	represent the interpretation of Table A6-1 of Annex 3.	Annex 3. MWOs are encouraged to align their	
	Appendix 6		MWOs are encouraged to align their SIGMETs with the	SIGMETs with the examples below.	
	i ippenam o		guidelines below.	SIGNIETS with the examples below.	
			N OF Nnn[nn] AND E OF Wnnn[nn] or	quadrant);	
			S OF Nnn[nn] AND W OF Wnnn[nn] or	quadrant),	
			S OF Nnn[nn] AND E OF Wnnn[nn] or	S OF N3200 AND E OF E02000	
			N OF Nnn[nn] AND W OF Ennn[nn] or	S OF S3215 AND W OF E10130	
			N OF Nnn[nn] AND E OF Ennn[nn] or	S OF N12 AND W OF E040	
			S OF Nnn[nn] AND W OF Ennn[nn] or	N OF N35 AND E OF E078	
			S OF Nnn[nn] AND E OF Ennn[nn] or	N OF N33 AND E OF E076	
			or		
			Of the state of th		
			2c) In a sector of the FIR defined relative to a line of		
			latitude or longitude (effectively a segment);	ow.	
			lantude of longitude (effectively a segment),	or	
			N OF Nnn[nn] or		
			S OF Nnn[nn] or	2c) In a sector of the FIR defined relative to a line	
			N OF Snn[nn] or	of latitude or longitude (effectively a segment);	
			S OF Snn[nn] or	N OF 62220	
			W OF Wnnn[nn] or	N OF \$2230	
			E OF Wnnn[nn] or	S OF S43	
			W OF Ennn[nn] or	E OF E01700	
			E OF Ennn[nn]	E OF W005	
			or		
			3) At a specific point within the FIR;		
			Nnn[nn] Wnnn[nn] or	or	
			Nnn[nn] Ennn[nn] or		
			Snn[nn] Wnnn[nn] or	3) At a specific point within the FIR;	

Ref No.	Element as specified in Chapter 5 and Appendix 6	Detailed Content	Expanded symbolic - These 'expanded' symbolic representations of the various SIGMET code elements represent the interpretation of Table A6-1 of Annex 3. MWOs are encouraged to align their SIGMETs with the guidelines below.	Examples. These examples of various SIGMET code elements represent the interpretation A6-1 of Annex 3. MWOs are encouraged to align their SIGMETs with the examples below.
			Snn[nn] Ennn[nn]  or	N5530 W02230 S12 E177
			4) A reference to the whole FIR/CTA  ENTIRE FIR <sup>21</sup>	
			ENTIRE CTA <sup>21</sup>	or
				4) A reference to the whole FIR/CTA ENTIRE FIR
				ENTIRE CTA
2.4	Level (C) <sup>18</sup>	Flight level or altitude and extent (C) <sup>19</sup>	1) Generic height/range descriptors to be used when 'Location' descriptors above are used.	1) Generic height/range descriptors.
		. ,	FLnnn	FL180
			SFC/FLnnn	SFC/FL070
			SFC/nnnM	SFC/9000FT
			SFC/nnnnFT FLnnn/nnn	FL050/080 FL310/450
			TOP FLnnn	TOP FL390
			ABV FLnnn	ABV FL280
			TOP ABV FLnnn	TOP ABV FL100
			or <sup>20</sup>	$or^{20}$
			2) Radius from TC centre from which CB related to	2) Radius from TC centre from which CB related to

Ref No.	Element as specified in Chapter 5 and Appendix 6	Detailed Content	Expanded symbolic - These 'expanded' symbolic representations of the various SIGMET code elements represent the interpretation of Table A6-1 of Annex 3. MWOs are encouraged to align their SIGMETs with the guidelines below.	Examples. These examples of various SIGMET code elements represent the interpretation A6-1 of Annex 3. MWOs are encouraged to align their SIGMETs with the examples below.
			Tropical Cyclone ONLY may be expected.  CB TOP FLnnn WI nnn{KM/NM} OF CENTRE CB TOP ABV FLnnn WI nnn{KM/NM} OF CENTRE CB TOP BLW FLnnn WI nnn{KM/NM} OF CENTRE  or 21	Tropical Cyclone ONLY may be expected.  CB TOP FL500 WI 270KM OF CENTRE CB TOP FL500 WI 150NM OF CENTRE CB TOP ABV FL450 WI 250KM OF CENTRE CB TOP BLW FL530 WI 150NM OF CENTRE  or 21
			3) Zone defined by a line of specified width within which volcanic ash is expected.  FLnnn/nnn nnKM WID LINE <sup>22</sup> BTN Nnn[nn] or Snn[nn] Wnnn[nn] or Ennn[nn] – Nnn[nn] or Snn[nn] Wnnn[nn] or Ennn[nn] – Nnn[nn] or Snn[nn] Wnnn[nn] or	3c) Zone defined by a line of specified width within which volcanic ash is expected.  FL310/450 100KM WID LIN BTN S4330 E02200  - N4315 E02230 - N4230 E02300 - N4145 E02230 - N4130 E02145
			Ennn[nn][ - Nnn[nn] or Snn[nn] Wnnn[nn] or Ennn[nn]]  or  FLnnn/nnn nnNM WID LINE <sup>22</sup> BTN Nnn[nn] or Snn[nn]  Wnnn[nn] or Ennn[nn] – Nnn[nn] or Snn[nn] Wnnn[nn]  or Ennn[nn] – Nnn[nn] or Snn[nn] Wnnn[nn] or	or FL310/450 60NM WID LIN BTN S4330 E02200 – N4315 E02230 – N4230 E02300 – N4145 E02230 – N4130 E02145
2.5	Movement or expected movement (C) <sup>18</sup>	Movement or expected movement	Ennn[nn][ - Nnn[nn] or Snn[nn] Wnnn[nn] or Ennn[nn]]  MOV[N][NNE][NE][ENE][E][ESE][SE][SSE][S][SSW][ SW][WSW][W][WNW][NW][NW] nnKMH	MOV E 40KMH MOV E 20KT MOV SE

Ref No.	Element as specified in Chapter 5 and	Detailed Content	Expanded symbolic - These 'expanded' symbolic representations of the various SIGMET code elements represent the interpretation of Table A6-1 of Annex 3.	Examples. These examples of various SIGMET code elements represent the interpretation A6-1 of Annex 3. MWOs are encouraged to align their
	Appendix 6		MWOs are encouraged to align their SIGMETs with the guidelines below.	SIGMETs with the examples below.
		(direction and speed) with reference to one of the sixteen points of compass, or stationary (C)	or  MOV[N][NNE][NE][ENE][E][ESE][SE][SSE][S][SSW][ SW][WSW][W][WNW][NW][NNW] nnKT  or	STNR
2.6	Changes in	Even a stard	STNR	WKN
2.6	Changes in intensity (C) <sup>18</sup>	Expected changes in intensity (C)	or WKN	INTSF NC
			or	
			NC	
2.7	Forecast position (C) <sup>18, 19,</sup>	Forecast position of	1a) Specific to Tropical Cyclone only.	1a) Specific to Tropical Cyclone only.
	28	volcanic ash cloud <i>or</i> the	FCST nnnnZ TC CENTRE Nnnnn or Snnnn Ennnnn or Wnnnnn	FCST 2200Z TC CENTRE N2740 W07345 FCST 1600Z TC CENTRE S15 W110
		centre of the TC	FCST nnnnZ TC CENTRE Nnn or Snn Ennn or Wnnn	Test 10002 te elivike sis wito
		or other hazardous	$[AND]^{23}$	
		phenomena <sup>25</sup> at		or
		the end of the	or	20) Specific to Volcenie Ach only A polycen
		validity period of the SIGMET	2a) Specific to Volcanic Ash only: A polygon defining an	2a) Specific to Volcanic Ash only: A polygon defining an ash cloud. The end point shall be a

Ref	Element as	Detailed	Expanded symbolic - These 'expanded' symbolic	Examples. These examples of various SIGMET
No.	specified in	Content	representations of the various SIGMET code elements	code elements represent the interpretation A6-1 of
	Chapter 5 and		represent the interpretation of Table A6-1 of Annex 3.	Annex 3. MWOs are encouraged to align their
	Appendix 6		MWOs are encouraged to align their SIGMETs with the	SIGMETs with the examples below.
			guidelines below.	
		message (C)	ash cloud. The end point shall be a repeat of the start	repeat of the start point. Minimum 4 coordinates
			point. Minimum 4 coordinates and not normally more	and not normally more than 7 coordinates.
			than 7 coordinates.	
				FCST 1700Z VA CLD APRX S15 E075 – S15
			ECOT. 7 VA CLD ADDV N L 1 C L 1	E081 – S17 E083 – S18 E079 – S15 E075
			FCST nnnnZ VA CLD APRX Nnn[nn] or Snn[nn]	
			Wnnn[nn] or Ennn[nn] – Nnn[nn] or Snn[nn] Wnnn[nn] or Ennn[nn] [ – Nnn[nn] or Snn[nn] Wnnn[nn] or	
			Ennn[nn] [ - Nnn[nn] or Snn[nn] Wnnn[nn] or	or
			Ennn[nn]]	
			2[]	2b) Specific to VA only: A zone defined by a line
			or	of specified width, defining an ash cloud.
			2b) Specific to VA only: A zone, defined by a line of	
			specified width, defining an ash cloud.	BTN S15 E075 – S15 E081 – S17 E083 – S18 E079
			FCST nnnnZ VA CLD APRX nnKM (nnNM) WID	FCST 1700Z VA CLD APRX 90NM WID LINE
			LINE <sup>22</sup> BTN Nnn[nn] or Snn[nn] Wnnn[nn] or Ennn[nn]—	BTN S15 E075 – S15 E081 – S17 E083 – S18 E079
			Nnn[nn] or Snn[nn] Wnnn[nn] or Ennn[nn] [ - Nnn[nn] or Snn[nn] Wnnn[nn] or Ennn[nn] [ - Nnn[nn] or	
			Snn[nn] Wnnn[nn] or Ennn[nn]]	
			- Տուլույ <i>առուլույ և բուուլու</i> յյ	or
			$[AND]^{23}$	
				2c) affecting entire FIR or CTA
			or	, ,
				FCST 1400Z ENTIRE FIR <sup>21</sup>
			2c) affecting entire FIR or CTA	
				or
			FCST nnnnZ ENTIRE FIR <sup>21</sup>	

Ref No.	Element as specified in Chapter 5 and Appendix 6	Detailed Content	Expanded symbolic - These 'expanded' symbolic representations of the various SIGMET code elements represent the interpretation of Table A6-1 of Annex 3. MWOs are encouraged to align their SIGMETs with the guidelines below.	Examples. These examples of various SIGMET code elements represent the interpretation A6-1 of Annex 3. MWOs are encouraged to align their SIGMETs with the examples below.
			or  FCST nnnnZ ENTIRE CTA <sup>21</sup> or  3a) Specific to hazards other than TC or VA, an area of the FIR defined by a polygon. The end point shall be a repeat of the start point. Minimum 4 (including the last point being a repeat of the first point) coordinates, and not normally more than 7 coordinates.  FCST nnnnZ WI <sup>24</sup> Nnn[nn] or Snn[nn] Wnnn[nn] or Ennn[nn] – Nnn[nn] or Snn[nn] Wnnn[nn] or Ennn[nn] – Nnn[nn] or Snn[nn] Wnnn[nn] or Ennn[nn] or Snn[nn] Wnnn[nn] or Ennn[nn] – Nnn[nn] or Snn[nn] Wnnn[nn] or Ennn[nn]	or  3a) Specific to hazards other than TC or VA, an area of the FIR defined by a polygon. The end point shall be a repeat of the start point. Minimum 4 coordinates (including the last point being a repeat of the first point), and not normally more than 7 coordinates.  FCST 1600Z WI N6030 E02550 – N6055 E02500 – N6050 E02630 - N6030 E02550  FCST 0800Z WI N30 W067 – N32 W070 – N35 W068 - N30 W067
			3b) Specific to hazards other than TC or VA, in a sector of the FIR defined relative to specified line joining two points on the FIR boundary (or so close to the FIR boundary so as to leave no doubt that the intent is for the line to connect to the FIR boundary at that point).  FCST nnnnZ [N][NE][E][SE][S][SW][W][NW] OF	3b) Specific to hazards other than TC or VA, in a sector of the FIR defined relative to specified line joining two points on the FIR boundary (or so close to the FIR boundary so as to leave no doubt that the intent is for the line to connect to the FIR boundary at that point).  FCST 2100Z NE OF N2500 W08700 - N2000 W08300

Ref No.	Element as specified in Chapter 5 and Appendix 6	Detailed Content	Expanded symbolic - These 'expanded' symbolic representations of the various SIGMET code elements represent the interpretation of Table A6-1 of Annex 3. MWOs are encouraged to align their SIGMETs with the guidelines below.	Examples. These examples of various SIGMET code elements represent the interpretation A6-1 of Annex 3. MWOs are encouraged to align their SIGMETs with the examples below.
			[LINE] Nnn[nn] or Snn[nn] Wnnn[nn] or Ennn[nn] – Nnn[nn] or Snn[nn] Wnnn[nn] or Ennn[nn]  or	FCST 1200Z NE OF LINE N2500 W08700 – N2000 W08300 FCST 1600Z S OF S14 E150 – S14 E155 FCST 2000Z S OF LINE S14 E150 – S14 E155 or
			3c) Specific to hazards other than TC or VA, in a sector of the FIR defined relative to a line of latitude and a line of longitude (effectively a quadrant);  FCST nnnnZ N OF Nnn[nn] AND W OF Wnnn[nn] or FCST nnnnZ N OF Nnn[nn] AND E OF Wnnn[nn] or FCST nnnnZ S OF Nnn[nn] AND W OF Wnnn[nn] or FCST nnnnZ S OF Nnn[nn] AND E OF Wnnn[nn] or FCST nnnnZ N OF Nnn[nn] AND W OF Ennn[nn] or FCST nnnnZ N OF Nnn[nn] AND E OF Ennn[nn] or FCST nnnnZ S OF Nnn[nn] AND W OF Ennn[nn] or FCST nnnnZ S OF Nnn[nn] AND E OF Ennn[nn] or FCST nnnnZ S OF Nnn[nn] AND E OF Ennn[nn] or	3c) Specific to hazards other than TC or VA, in a sector of the FIR defined relative to a line of latitude and a line of longitude (effectively a quadrant);  FCST 1600Z S OF N3200 AND E OF E02000 FCST 0600Z S OF S3215 AND W OF E10130 FCST 1230Z S OF N12 AND W OF E040 FCST 0300Z N OF N35 AND E OF E078
			3d) Specific to hazards other than TC or VA, in a sector of the FIR defined relative to a line of latitude or longitude (effectively a segment);  FCST nnnnZ N OF Nnn[nn] <i>or</i>	or  3d) Specific to hazards other than TC or VA, in a sector of the FIR defined relative to a line of latitude or longitude (effectively a segment);

Ref No.	Element as specified in Chapter 5 and Appendix 6	Detailed Content	Expanded symbolic - These 'expanded' symbolic representations of the various SIGMET code elements represent the interpretation of Table A6-1 of Annex 3. MWOs are encouraged to align their SIGMETs with the guidelines below.  FCST nnnnZ S OF Nnn[nn] or FCST nnnnZ N OF Snn[nn] or FCST nnnnZ S OF Snn[nn] or FCST nnnnZ W OF Wnnn[nn] or FCST nnnnZ E OF Wnnn[nn] or FCST nnnnZ E OF Ennn[nn] or FCST nnnnZ E OF Ennn[nn] or FCST nnnnZ E OF Ennn[nn] or FCST nnnnZ Nnn[nn] Wnnn[nn] or FCST nnnnZ Nnn[nn] Wnnn[nn] or FCST nnnnZ Nnn[nn] Ennn[nn] or FCST nnnnZ Snn[nn] Wnnn[nn] or FCST nnnnZ Snn[nn] Wnnn[nn] or FCST nnnnZ Snn[nn] Ennn[nn]	Examples. These examples of various SIGMET code elements represent the interpretation A6-1 of Annex 3. MWOs are encouraged to align their SIGMETs with the examples below.  FCST 1600Z N OF S2230 FCST 1130Z S OF S43 FCST 0800Z E OF E01700 FCST 1200Z E OF W005   or  3e) Specific to hazards other than TC or VA, at a point: FCST 0800Z N5530 W02230 FCST 1500Z S12 E177
	Cancellation of SIGMET (C) <sup>27</sup>	Cancellation of SIGMET referring to its identification	CNL SIGMET n nnnnnn/nnnnnn  CNL SIGMET nn nnnnnn/nnnnnn  CNL SIGMET nnn nnnnnn/nnnnnn	CNL SIGMET 2 102000/110000 <sup>27</sup> CNL SIGMET 12 101200/101600 <sup>27</sup> CNL SIGMET A12

Ref No.	Element as specified in Chapter 5 and Appendix 6	Detailed Content	Expanded symbolic - These 'expanded' symbolic representations of the various SIGMET code elements represent the interpretation of Table A6-1 of Annex 3. MWOs are encouraged to align their SIGMETs with the guidelines below.	code elements represent the interpretation A6-1 of Annex 3. MWOs are encouraged to align their SIGMETs with the examples below.
			Or  CNL SIGMET n nnnnnnnnnn VA MOV TO nnnn FIR <sup>21</sup> CNL SIGMET nn nnnnnnnnnnn VA MOV TO nnnn FIR <sup>21</sup> CNL SIGMET nn 251030/251430 VA MOV TO YUDO FIR <sup>27</sup>	O31600/032000 <sup>27</sup> CNL SIGMET 3 251030/251630 VA MOV TO YUDO FIR <sup>27</sup> CNL SIGMET 06 191200/191800 VA MOV TO YUDO FIR <sup>27</sup> CNL SIGMET B10 030600/031200 VA MOV TO YUDO FIR <sup>27</sup>

 Table A-1:
 Expanded SIGMET template

Footnotes to table: (note, the number in brackets at the end of each footnote refers to the footnote reference in Table A6-1 of Annex 3 (18th Edition, July 2013).

- a) See 4.1. "Recommendation.— In cases where the airspace is divided into a flight information region (FIR) and an upper flight information region (UIR), the SIGMET should be identified by the location indicator of the air traffic services unit serving the FIR. Note.— The SIGMET message applies to the whole airspace within the lateral limits of the FIR, i.e. to the FIR and to the UIR. The particular areas and/or flight levels affected by the meteorological phenomena causing the issuance of the SIGMET are given in the text of the message." (2)
- b) Fictitious location. (3)
- c) In accordance with 1.1.3 "The sequence number referred to in the template in Table A6-1 shall correspond with the number of SIGMET messages issued for the flight information region since 0001 UTC on the day concerned. The meteorological watch offices whose area of responsibility encompasses more than one FIR and/or CTA shall issue separate SIGMET messages for each FIR and/or CTA within their area of responsibility." (4)
- d) As per 1.1.4 "In accordance with the template in Table A6-1, only one of the following phenomena shall be included in a SIGMET message, using the abbreviations as indicated below [list of SIGMET phenomena follows]" (7)
- e) In accordance with 4.2.1 a) "obscured (OBSC) if it is obscured by haze or smoke or cannot be readily seen due to darkness". (8)
- f) In accordance with 4.2.4 "Hail (GR) should be used as a further description of the thunderstorm, as necessary" (9)
- g) accordance with 4.2.1 b) "embedded (EMBD) if it is embedded within cloud layers and cannot be readily recognized" (10)
- h) In accordance with 4.2.2 "An area of thunderstorms should be considered frequent (FRQ) if within that area there is little or no separation between adjacent thunderstorms with a maximum spatial coverage greater than 75 per cent of the area affected, or forecast to be affected, by the phenomenon (at a fixed time or during the period of validity)" (11)
- i) In accordance with 4.2.3 "Squall line (SQL) should indicate a thunderstorm along a line with little or no space between individual clouds." (12)
- j) Used for unnamed tropical cyclones. (13)
- k) In accordance with 4.2.5 and 4.2.6 "Severe turbulence (TURB) should refer only to: low-level turbulence associated with strong surface winds; rotor streaming; or turbulence whether in cloud or not in cloud (CAT). Turbulence should not be used in connection with convective clouds." and "Turbulence shall be considered: a) severe whenever the peak value of the cube root of EDR exceeds 0.7" (14)
- 1) In accordance with 4.2.7 "Severe icing (ICE) should refer to icing in other than convective clouds. Freezing rain (FZRA) should refer to severe icing conditions caused by freezing rain". (15)
- m) In accordance with 4.2.8 "A mountain wave (MTW) should be considered: a) severe whenever an accompanying downdraft of 3.0 m/s (600 ft/min) or more and/or severe turbulence is observed or forecast; and b) moderate whenever an accompanying downdraft of 1.75–3.0 m/s (350–600 ft/min) and/or moderate turbulence is observed or forecast." (16)
- n) In accordance with 2.1.4. (17)
- o) In accordance with 4.2.1 c). (18)
- p) In accordance with 4.2.1 d). (19)

- q) The use of cumulonimbus, CB, and towering cumulus, TCU, is restricted to AIRMETs in accordance with 2.1.4. (20).
- r) In the case of the same phenomenon covering more than one area within the FIR, these elements can be repeated, as necessary. (21)
- s) Only for SIGMET messages for volcanic ash cloud and tropical cyclones. (22)
- t) Only for SIGMET messages for tropical cyclones. (23)
- u) Only for SIGMET messages for volcanic ash. (24)
- v) A straight line between two points drawn on a map in the Mercator projection or a straight line between two points which crosses lines of longitude at a constant angle. (25)
- w) To be used for two volcanic ash clouds or two centres of tropical cyclones simultaneously affecting the FIR concerned. (26)
- x) The number of coordinates should be kept to a minimum and should not normally exceed seven. (27)
- y) Optionally can be used in addition to Movement or Expected Movement. (28)
- z) To be used for hazardous phenomena other than volcanic ash cloud and tropical cyclones. (29)
- aa) End of the message (as the SIGMET/AIRMET message is being cancelled). (30)
- bb) The levels of the phenomena remain fixed throughout the forecast period. (31)
- cc) During any SIGMET test message, no other information should be included after the specified text. (N/A)

#### APPENDIX B: SIGMET EXAMPLES

Note. — The figures used in this appendix are intended simply to clarify the intent of the SIGMET message in abbreviated plain language, and therefore how each SIGMET should be constructed by MWOs and also interpreted by users. The figures used are <u>not</u> intended to give guidance on how a SIGMET in graphical format should be produced.

Examples of 'WS' SIGMET. See the sections for SIGMET for volcanic ash only (WV) and SIGMET for tropical cyclone only (WC) for examples specific to those phenomena.

#### Contents

#### General

An area of the FIR defined by a polygon.

Use of polygons with complex FIR boundaries.

- 2a) In a sector of the FIR defined relative to specified line joining two points on the FIR boundary
- 2b) In a sector of the FIR defined relative to a line of latitude and a line of longitude (effectively a quadrant)
- 2c) In a sector of the FIR defined relative to a line of latitude or longitude (effectively a segment)
- 3) At a specific point within the FIR
- 4) Volcanic Ash SIGMET only

Multiple areas of in SIGMET for volcanic ash

Covering entire FIR/CTA

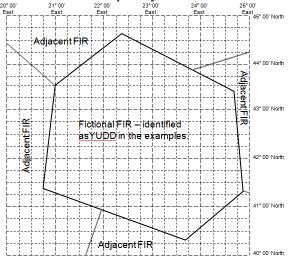
Multiple areas in SIGMET for tropical cyclone

5) Tropical Cyclone SIGMET only

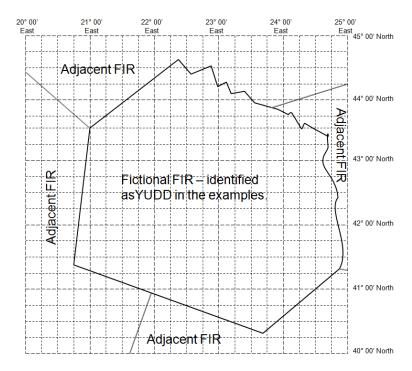
#### General

## Explanation of fictional FIR.

In each of the examples below, a fictional FIR area is indicated, with portions of adjacent FIRs also indicated. The FIR areas are overlaid on a coordinate grid, in order that the example plain language SIGMETs can be explicitly related to the intended meaning.



For some cases, examples are given where the FIR has boundaries that are complex (country borders for example, especially when defined by rivers)



Fictional FIR is used for the examples.

Repetition of start point as last coordinate.

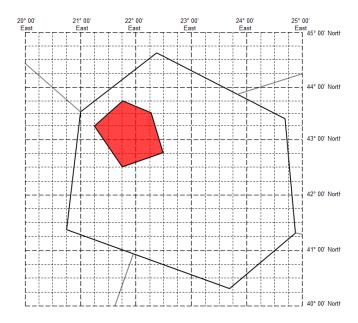
In accordance with practices and procedures laid down for other aeronautical bulletins (i.e. NOTAM), it is recommended that the last point of a polygon is a repeat of the first point of the polygon. This will ensure that the polygon has been closed, and that no points have been omitted.

'Direction' of encoding of the points of a polygon

In accordance with practices and procedures laid down for other aeronautical bulletins and international practice (e.g. BUFR encoding of WAFS significant weather (SIGWX) forecasts), it is recommended that the points of a polygon are provided in a 'clockwise' sense. This assists automated systems in determining the 'inside' of polygons.

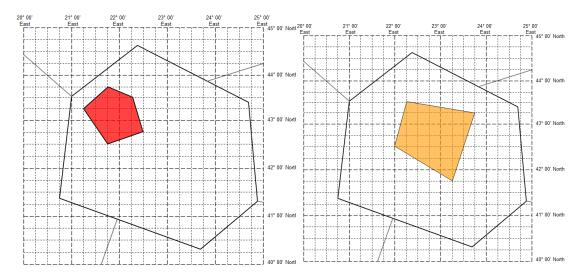
1) An area of the FIR defined by a polygon. The end point should be a repeat of the start point.

When the SIGMET does not include a 'forecast position' section.



YUDD SIGMET 2 VALID 101200/101600 YUSO – YUDD SHANLON FIR/UIR SEV TURB FCST WI N4230 E02145 – N4315 E02115 – N4345 E02145 – N4330 E02215 – N4245 E02230 - N4230 E02145 FL250/370 MOV ESE 20KT INTSF=

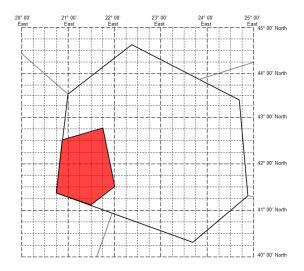
## With an explicit forecast position:



#### YUDD SIGMET 2 VALID 101200/101600 YUSO -

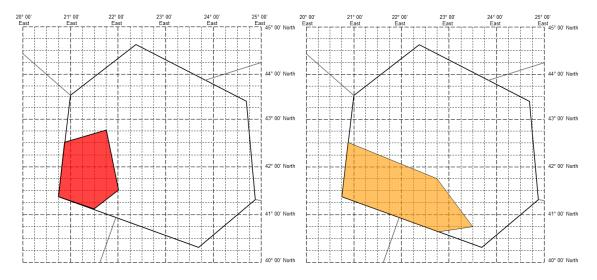
YUDD SHANLON FIR/UIR SEV TURB FCST WI N4230 E02145 - N4315 E02115 - N4345 E02145 - N4330 E02215 - N4245 E02230 - N4230 E02145 FL250/370 MOV ESE 20KT INTSF FCST 1600Z WI N4145 E02315 - N4230 E02200 - N4330 E02215 - N4315 E02345 - N4145 E02315=

When the SIGMET does not include a 'forecast position' section.



YUDD SIGMET 2 VALID 101200/101600 YUSO – YUDD SHANLON FIR/UIR SEV TURB FCST WI N4230 E02052 – N4245 E02145 – N4130 E02200 – N4107 E02130 – N4123 E2045 - N4230 E02052 FL250/370 MOV SE 30KT WKN=

## With an explicit forecast position:



#### YUDD SIGMET 2 VALID 101200/101600 YUSO -

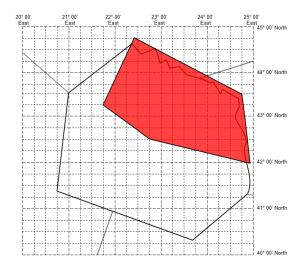
YUDD SHANLON FIR/UIR SEV TURB FCST WI N4230 E02052 - N4245 E02145 - N4130 E02200 - N4107 E02130 - N4123 E02045- N4230 E02052 FL250/370 MOV SE 30KT WKN FCST 1600Z WI N4230 E02052 - N4145 E02245 - N4045 E02330 - N4040 E02248 - N4123 E02045- N4230 E02052 =

Use of polygons with complex FIR boundaries.

Annex 3 (18th Edition, July 2013) specifies that the points of a polygon '... should be kept to a minimum and should not normally exceed seven'. However, some FIR boundaries are complex, and it would be unrealistic to expect that a polygon would be defined that followed such boundaries exactly. As such, some States have determined that the polygon points be chosen in relation to the complex boundary such that the FIR boundary approximates, but is wholly encompassed by, the polygon, and that any additional area beyond the FIR boundary be the minimum that can be reasonably and practically described. Caution should however be exercised in those instances where international aerodromes are located in close proximity to such a complex FIR boundary.

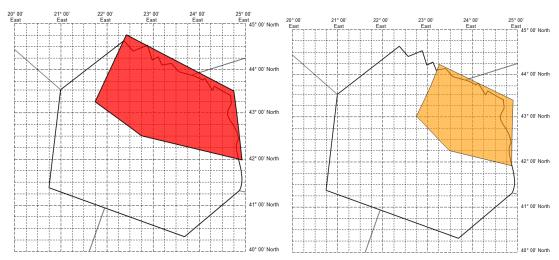
In the examples below, it would not be practical to follow the NE boundaries exactly. The point close to N4330 E02245 is obviously a 'major' turning point along the FIR boundary, but the other, numerous and complex turning points can only be approximated when constrained to seven points.

When the SIGMET does not include a 'forecast position' section.



YUDD SIGMET 2 VALID 101200/101600 YUSO –
YUDD SHANLON FIR/UIR SEV TURB FCST WI N4315 E02145 – N4445 E02245 – N4330 E02445 – N4200 E02455 – N4230 E02245- N4315 E02145 FL250/370 MOV SE 20KT WKN=

### With an explicit forecast position:

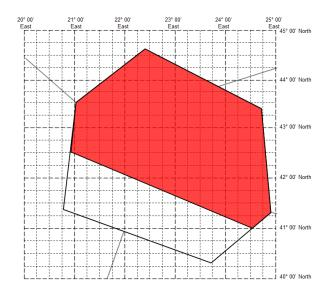


YUDD SIGMET 2 VALID 101200/101600 YUSO -

YUDD SHANLON FIR/UIR SEV TURB FCST WI N4315 E02145 - N4445 E02245 - N4330 E02445 - N4200 E02455 - N4230 E02245- N4315 E02145 FL250/370 MOV SE 20KT WKN FCST 1600Z WI N4300 E02245 - N4415 E02315 - N4322 E02452 - N4155 E02445 - N4215 E02330-N4300 E02245=

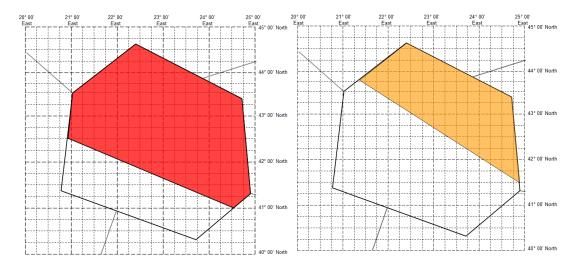
2a) In a sector of the FIR defined relative to specified line joining two points on the FIR boundary.

When the SIGMET does not include a 'forecast position' section.

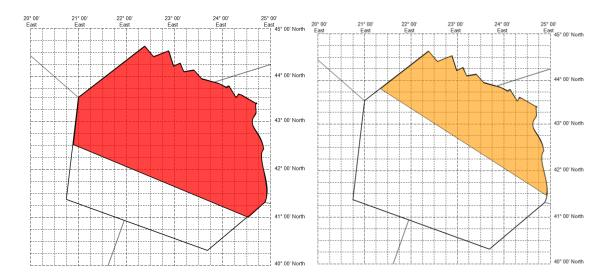


YUDD SIGMET 2 VALID 101200/101600 YUSO – YUDD SHANLON FIR/UIR SEV TURB FCST NE OF LINE N4230 E02052 – N4100 E02430 FL250/370 MOV NE 15KT WKN=

## With an explicit forecast position:



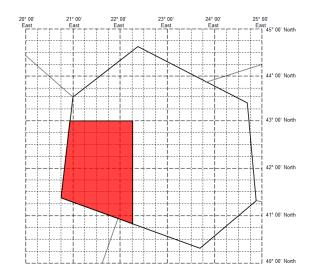
YUDD SIGMET 2 VALID 101200/101600 YUSO – YUDD SHANLON FIR/UIR SEV TURB FCST NE OF LINE N4230 E02052 – N4100 E02430 FL250/370 MOV NE 15KT WKN FCST 1600Z NE OF LINE N4346 E02122 – N4130 E02452=



YUDD SIGMET 2 VALID 101200/101600 YUSO – YUDD SHANLON FIR/UIR SEV TURB FCST NE OF LINE N4230 E02052 – N4100 E02430 FL250/370 MOV NE 15KT WKN FCST 1600Z NE OF LINE N4346 E02122 – N4130 E02457=

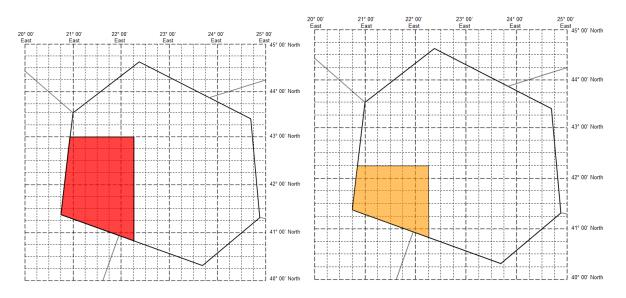
2b) In a sector of the FIR defined relative to a line of latitude and a line of longitude (effectively a quadrant)

When the SIGMET does not include a 'forecast position' section.



YUDD SIGMET 2 VALID 101200/101600 YUSO – YUDD SHANLON FIR/UIR SEV TURB FCST S OF N4300 AND W OF E02215 FL250/370 MOV S 12KT WKN=

When the SIGMET does include a 'forecast position'.

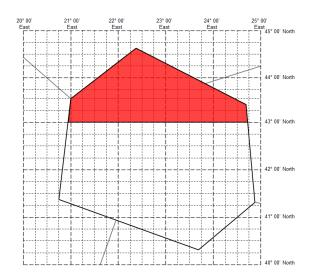


## With an explicit forecast position:

YUDD SIGMET 2 VALID 101200/101600 YUSO – YUDD SHANLON FIR/UIR SEV TURB FCST S OF N4300 AND W OF E02215 FL250/370 MOV S 12KT WKN FCST 1600Z S OF 4215 AND W OF E02215=

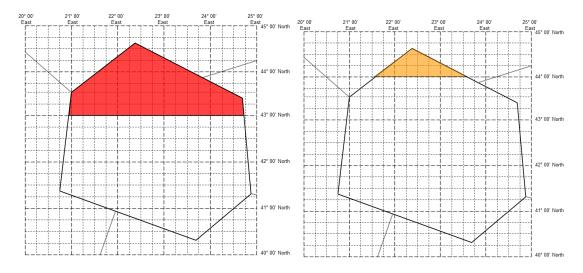
2d) In a sector of the FIR defined relative to a line of latitude or longitude (effectively a segment)

When the SIGMET does not include a 'forecast position' section.

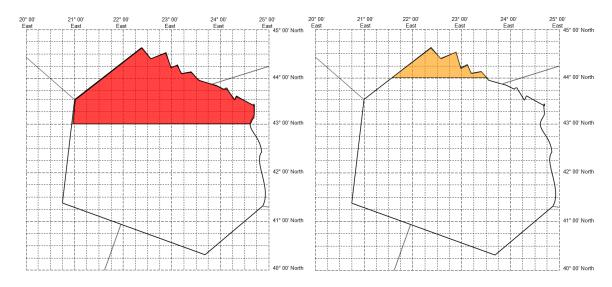


YUDD SIGMET 2 VALID 101200/101600 YUSO – YUDD SHANLON FIR/UIR SEV TURB FCST N OF N43 FL250/370 MOV N 15KT WKN=

When the SIGMET does include a 'forecast position' section.



YUDD SIGMET 2 VALID 101200/101600 YUSO – YUDD SHANLON FIR/UIR SEV TURB FCST N OF N43 $^7$  FL250/370 MOV N 15KT WKN FCST 1600Z N OF N44=



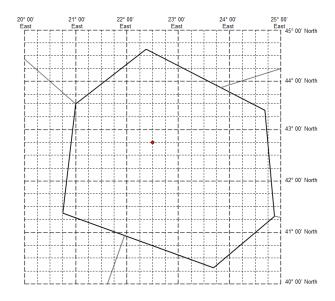
YUDD SIGMET 2 VALID 101200/101600 YUSO – YUDD SHANLON FIR/UIR SEV TURB FCST N OF N43 $^8$  FL250/370 MOV N 15KT WKN FCST 1600Z N OF N44=

## 3) At a specific point within the FIR;

When the SIGMET does not include a 'forecast position' section.

<sup>&</sup>lt;sup>7</sup> It would be equally valid to use 'N4300'.

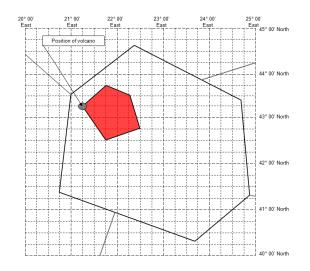
<sup>&</sup>lt;sup>8</sup> It would be equally valid to use 'N4300'.



YUDD SIGMET 2 VALID 101200/101600 YUSO – YUDD SHANLON FIR/UIR SEV TURB OBS N4245 E02230 FL250/370 STNR WKN=

## 4) Volcanic Ash SIGMET Only

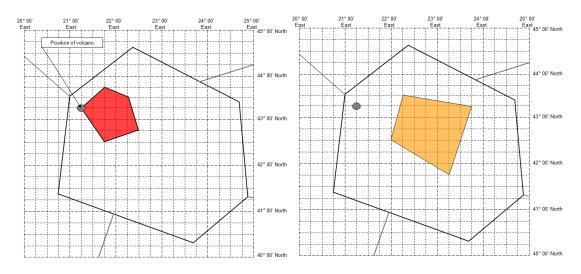
## When the VA SIGMET does not include a 'forecast position' section.



YUDD SIGMET 2 VALID 101200/101600 YUSO —
YUDD SHANLON FIR/UIR VA ERUPTION MT ASHVAL PSN N4315 E02115 VA CLD OBS AT
1200Z WI N4315 E02145 — N4345 E02145 - N4230 E02215 — N4245 E02230 — N4230 E02145 N4315 E02115 FL250/370 MOV ESE 20KT NC=

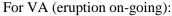
When the SIGMET does include a 'forecast position' section (no rate of movement).

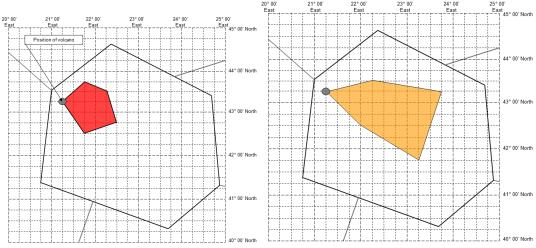
For VA (eruption ceased, ash cloud persists downwind):



### YUDD SIGMET 2 VALID 101200/101800 YUSO -

YUDD SHANLON FIR/UIR VA ERUPTION MT ASHVAL PSN N4315 E02115 VA CLD OBS AT 1200Z WI N4315 E02115 – N4345 E02145 N4330 E02215 – N4245 E02230 – N4230 E02145 - N4315 E02115 FL250/370 MOV ESE 20KT NC FCST 1800Z VA CLD APRX N4330 E02215 – N4315 E02345 – N4145 E02315 – N4230 E02200 - N4330 E02215 =

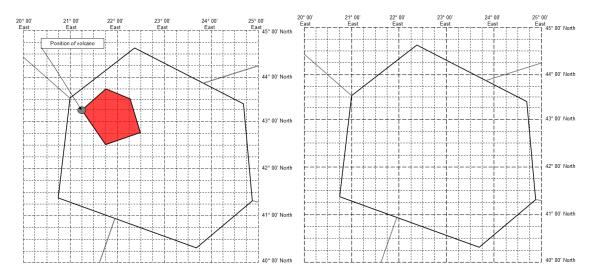




### YUDD SIGMET 2 VALID 101200/101800 YUSO -

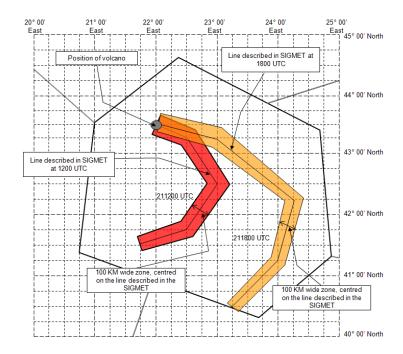
YUDD SHANLON FIR/UIR VA ERUPTION MT ASHVAL PSN N4315 E02115 VA CLD OBS AT 1200Z WI N4315 E02115 - N4245 E02145 - N4330 E02215 -- N4245 E02230 - N4230 E02145 - N4315 E2115 FL250/370 MOV ESE 20KT NC FCST 1800Z VA CLD APRX N4315 E02115 - N4330 E02215 - N4315 E02345 - N4145 E02315 - N4230 E02200 - N4315 E02115=

For VA (eruption ceasing, ash dispersing):



YUDD SIGMET 2 VALID 101200/101800 YUSO — YUDD SHANLON FIR/UIR VA ERUPTION MT ASHVAL PSN N4315 E02115 VA CLD OBS AT 1200Z WI N4315 E02115 - N4345 E02145 — N4330 E02215 — N4245 E02130 - N4230 E02145 N4315 E02115 FL250/370 MOV ESE 20KT WKN FCST 1800Z NO VA EXP=

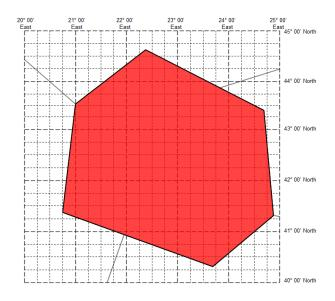
For VA (eruption on-going), defining the area affected as a line of specified width:



YUDD SIGMET 2 VALID 211200/211800 YUSO -

YUDD SHANLON FIR/UIR VA ERUPTION MT ASHVAL PSN N4330 E02200 VA CLD FCST 1200Z FL310/450 100KM WID LINE BTN N4330 E02200 – N4315 E02230 – N4230 E02300 – N4145 E02230 – N4130 E02145 NC FCST 1800Z VA CLD APRX 100KM WID LIN BTN N4330 E02200 – N4315 E02300 – N4215 E02415 – N4115 E02400 – N4030 E02315=

5) Covering entire FIR (volcanic ash only).

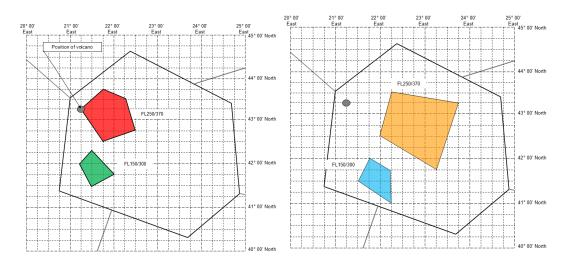


YUDD SIGMET 2 VALID 101200/101600 YUSO – YUDD SHANLON FIR/UIR SEV TURB FCST ENTIRE FIR FL250/370 STNR WKN=

Multiple areas in SIGMET for volcanic ash.

Strictly, the only way to include a second instance of a volcanic ash cloud in a SIGMET message is to use the 'AND' option in the 'Forecast position' section.

In the example below, two areas of volcanic ash cloud (at different levels) are forecast to move as described. The normal courier font refers to the northernmost areas of ash, and the italicised font refers to the southernmost areas of ash during the period. 'AND' is highlighted in bold to identify the separation of the two features.

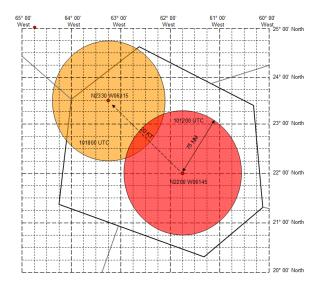


# YUDD SIGMET 2 VALID 101200/101800 YUSO -

YUDD SHANLON FIR/UIR VA ERUPTION MT ASHVAL PSN N4315 E02115 VA CLD OBS AT 1200Z WI N4315 E02115 – N4345 E02145 N4330 E02215 – N4245 E02230 – N4230 E02145 - N4315 E02115 FL250/370 MOV ESE 20KT NC FCST 1800Z VA CLD APRX N4330 E02215 – N4315 E02345 – N4145 E02315 – N4230 E02200 - N4330 E02215 AND N4200 E02115 – N4217 E02130 – N4145 E02200 – N4130 E02130 – N4200 E02100 FL150/300 MOV ESE 20KT NC FCST 1800Z VA CLD APRX N4200 E02145 – N4145 E02215 – N4100 E02215 - N4130 E02130 - N4200 E02145=

The above only works if there are two instances of ash at the start and end of the period. If the number of ash areas is different at the start and end, it is recommended that separate SIGMETs be issued as necessary.

## 6) Tropical Cyclone SIGMET Only

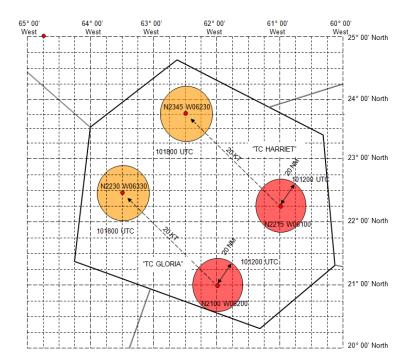


YUDD SIGMET 2 VALID 101200/101800 YUSO – YUDD SHANLON FIR/UIR TC GLORIA FCST AT 1200Z N2200 W06145 CB TOP FL500 WI 75NM OF CENTRE MOV NW 20KT WKN FCST 1800Z TC CENTRE N2330 W06315=

Multiple areas in SIGMET for tropical cyclone.

Strictly, the only way to include a second instance of a tropical cyclone in a SIGMET is to use the 'AND' option in the 'Forecast position' section.

The example below demonstrates how two separate TCs, and the CB within a specified radius of those TCs, can be described. The normal courier font refers to TC Gloria, and the italicised font refers to TC Harriet. 'AND' is highlighted in bold to identify the separation between information for the two features.



### YUDD SIGMET 2 VALID 101200/101800 YUSO -

YUDD SHANLON FIR/UIR TC GLORIA FCST AT 1200Z N2100 W06200 CB TOP FL500 WI 20NM OF CENTRE MOV NW 20KT WKN FCST 1800Z TC CENTRE N2230 W06330 AND TC HARRIET FCST AT 1200Z N2215 W06100 CB TOP FL400 WI 20NM OF CENTRE MOV NW 20KT WKN FCST 1800Z TC CENTRE N2345 W06230=

### APPENDIX C: AFI REGIONAL SIGMET TEST PROCEDURES

## CHAPTER I REGIONAL SIGMET TEST PROCEDURES

#### 1. Introduction

- 1.1 The Meteorology Divisional Meeting (2002) formulated Recommendation 1/12 b), *Implementation of SIGMET requirements*, which called, *inter alia*, for the AFI planning and implementation regional group (APIRG) to conduct periodic tests of the issuance and reception of SIGMET messages, especially those for volcanic ash.
- 1.2 This document describes the procedures for conducting regional SIGMET tests as described in this document. The test procedures encompass all the three types of SIGMET, as follows:

SIGMET for volcanic ash (WV SIGMET);

SIGMET for tropical cyclone (WC SIGMET); and

SIGMET for other weather phenomena (WS SIGMET).

- 1.3 The requirements for dissemination of SIGMET are specified in Annex 3, Appendix 6, 1.2 and in paragraph 3.6 to this SIGMET Guide.
- 1.4 Tropical cyclone and volcanic ash cloud SIGMETs will be referred to hereafter as WC SIGMET (due to the  $T_1T_2$  section of the WMO AHL being set to WC) and WV SIGMET (due to the  $T_1T_2$  section of the WMO AHL being set to WV) respectively. All other SIGMET types will be referred to by WS (due to the  $T_1T_2$  section of the WMO AHL being set to WS).

## 2. Purpose and scope of regional SIGMET tests

2.1 The purpose of the regional SIGMET tests is to check the awareness of participating MWOs of the ICAO requirements for the issuance of SIGMET and the compliance of the States' procedures for preparation and dissemination of SIGMET bulletins with the relevant ICAO Standards and Recommended Practices (SARPs) and regional procedures.

Note, an MWO is at liberty to issue SIGMET test messages for local reasons (i.e. testing of local systems/routing etc.). Whilst such tests may not involve other MWOs or agencies directly, it is recommended that the general principles of this guide be followed with regard to local, ad hoc testing.

- 2.2 Hereafter, references to 'SIGMET tests' or 'tests' should be understood to refer to regional SIGMET tests.
- 2.3 The scope of the tests is to check also the interaction (where appropriate, depending on regional requirements) between the tropical cyclone advisory centres (TCAC) and volcanic ash advisory centres (VAAC), and the MWOs in their areas of responsibility. Therefore, where the issuance of WC and WV SIGMET is being tested, the TEST SIGMET messages initiated by the MWO should normally be triggered by a test advisory issued by the respective TCAC or VAAC.
- 2.4 Dakar and Pretoria regional OPMET data banks (RODB) will monitor the dissemination by filing all TEST SIGMETs and advisories and the corresponding reception times. The monitoring results

for WC, WV and WS SIGMET will be provided in the form of summaries to the SIGMET test focal points given in section 3.5.2.3 with a copy to the ICAO Regional Office Dakar and Nairobi.

- 2.5 A consolidated summary report will be prepared by both the SIGMET test focal points and submitted to the ICAO regional office Dakar and Nairobi. The report will include recommendations for improvement of the SIGMET exchange and availability. The results of the tests should be reported to the AFI Infrastructure and Information Management Sub-Group (IIM/SG) meetings.
- 2.6 Participating States, for which discrepancies of the procedures or other findings are identified by the tests, will be advised by the ICAO Regional Office and requested to take necessary corrective action.
- 3. SIGMET test procedures
- 3.1 Procedures for WC and WV SIGMET tests
- 3.1.1 <u>Participating units</u>
- 3.1.1.1 AFI Tropical Cyclone Advisory Centre (TCAC):
  La Réunion
- 3.1.1.2 AFI Volcanic Ash Advisory Centre (VAAC): Toulouse
- 3.1.1.3 AFI Regional OPMET Data Banks (RODB): Dakar and Pretoria
- 3.1.1.4 AFI Meteorological Watch Offices (MWO): AFI FASID Table MET 1B
- 3.1.2 WV/WC SIGMET test messages
- 3.1.2.1 On the specified date for the test Time (UTC) to be agreed by ICAO Dakar and Nairobi regional Offices, the participating VAAC and/or TCAC should issue a TEST VA and/or TC advisory. The structure of the TEST advisories should follow the standard format given in Annex 3 with indication that it is a test message as shown in Attachment 1 to this Appendix C.
- 3.1.2.2 MWOs, upon receipt of the TEST VA or TC advisory, should issue a TEST SIGMET for volcanic ash (WV) or tropical cyclone (WC), respectively, and send it to all participating RODBs. The WMO AHL, the first line of the SIGMET, and the FIR reference in the second line of the SIGMET should be valid entries. The remainder of the body of the message should contain only the specified text informing recipients in plain language that the message is a test. TEST SIGMETs should normally have short validity periods (10 minutes), but where appropriate TEST SIGMET may be issued with validity periods up to the maximum allowed (4 hours for WS, 6 hours for WC and WV').
- 3.1.2.3 If the MWO does not receive the TEST VA or TC advisory within 30 minutes of the commencement time of the test then they should still issue a TEST SIGMET indicating that the VAA or TCA was not received. See sections 3 to 5 of Attachment 1 to this Appendix C, for an example of the test message.

- 3.1.2.4 To avoid over-writing of a valid SIGMET, a TEST SIGMET for VA or TC should not be sent in the case where there is a valid SIGMET of the same type for the MWO's area of responsibility.
- 3.1.2.5 However, in this case the responsible MWO should notify the WV/WC SIGMET test focal point as given in 3.3.1 so that they can be excluded from the analysis.

## 3.2 Procedures for WS SIGMET tests

Note. — The WS SIGMET is initiated by the Pretoria RODB for the trigger designated time in 3.3.2. It is not initiated by an advisory as in the WC and WV SIGMET tests.

- 3.2.1 <u>Participating units</u>
- 3.2.1.1 AFI Regional OPMET Data Banks (RODB): Dakar and Pretoria
- 3.2.1.2 AFI Meteorological Watch Offices (MWO): AFI FASID MET Table 1B
- 3.2.2 <u>WS SIGMET Test Message</u>
- 3.2.2.1 The MWOs should issue a TEST SIGMET during the 10-minute period between Time (UTC) to be agreed with the Pretoria RODB.
- 3.2.2.2 The WMO AHL, the first line of the SIGMET, and the FIR reference in the second line of the SIGMET should be valid. The remainder of the body of the message should contain only the specified text informing recipients in plain language that the message is a test. TEST SIGMETs should normally have short validity periods (10 minutes), but where appropriate TEST SIGMET may be issued with validity periods up to the maximum allowed (4 hours for WS, 6 hours for WC and WV'.

## 3.3 Common procedures

- 3.3.1 Special procedure to avoid overwriting of a valid WV/WC/WS SIGMET
- 3.3.1.1 It is vital to ensure that TEST SIGMET is unique so that it is not confused with operational SIGMET and avoid overwriting a valid operational SIGMET in an automated system. In order to prevent this it is suggested that Test SIGMETs will:
  - use the next normally available sequence number for test SIGMET messages or the first available sequence number of any pre-defined letter assigned to test SIGMETs for those States identifying SIGMETs using an alphanumerical sequence number (ex: T1 or Z99);
     and
  - b) include a line with the word "TEST" twelve (12) times at the end of the SIGMET test message.

For example, a SIGMET test is scheduled for 0200 UTC on the 29<sup>th</sup>. The TEST SIGMET is issued as follows:

WSSG31 GOOY 290200 GOOO SIGMET Z99 VALID 290200/290210 GOOY-

#### GOOO DAKAR FIR TEST SIGMET PLEASE DISREGARD=

### 3.3.2 The test date and time

- 3.3.2.1 ICAO Dakar and Nairobi Regional Offices will set a date and time for each SIGMET test after consultation with the participating VAAC, TCAC and RODBs. The information about the agreed date and time will be sent to all States concerned by a State letter and copied to the States' SIGMET Tests Focal Points.
- 3.3.2.2 Tests for different types of SIGMET should preferably be conducted on separate dates.
- 3.3.2.3 SIGMET tests for WC, WV and WS should be conducted at least yearly.
- 3.4 Dissemination of test SIGMETs and advisories
- 3.4.1 All TEST TC/VA advisories should be sent by the La reunion TCAC and Toulouse VAAC to the participating units, as specified in the AFI Regional Air Navigation Plan. The relevant AFTN addresses are listed in Attachment C-1 to this Annex C.
- 3.4.2 All TEST SIGMETs should be sent by the MWOs to the participating units, as specified in the AFI Regional Air Navigation Plan. The relevant AFTN addresses are listed in Attachment C-1 to this Annex C.
- 3.4.3 Dakar and Pretoria RODBs nominated as AFI IROGs will relay the test bulletins to their corresponding IROG.
- 3.4.4 SIGMET tests should be terminated within two (2) hours of the test start time. Exceptionally, where the test requires SIGMETs to be valid for up to 4 hours, then tests may be extended to a maximum of 4 hours for WS SIGMET and 6 hours for WC and WV SIGMET.
- 3.5 Coordination with the ATS units
- 3.5.1 MWOs should inform the associated ATS units of the forthcoming SIGMET tests by a suitable advanced notice.
- 3.5.2 Processing of the test messages and results
- 3.5.2.1 The RODBs should file all incoming TEST advisories and SIGMETs and perform an analysis of the availability, timeliness of arrival and the correctness of the WMO bulletin headings. A SIGMET TEST Summary Table, as shown in **Chapter II** to this Appendix, should be prepared by each RODB and sent to the regional SIGMET test focal point given in section 3.5.2.3, with a copy to the ICAO Regional Office.
- 3.5.2.2 The SIGMET test focal points should prepare the final report of the test and present to the ICAO Regional Office. A summary report should be submitted to the next AFI Infrastructure and Information Management Sub-Group (IIM/SG) meetings.
- 3.5.2.3 The current SIGMET test focal points for the AFI Region are listed in Attachment C-2 to this Appendix C

#### ATTACHMENT 1 TO APPENDIX C: SIGMET TEST PROCEDURES

Format of TEST Advisories and SIGMETs

#### 1. Format of TEST Volcanic Ash Advisory

**VA ADVISORY** 

DTG: YYYYMMDD/0200Z

VAAC: << NAME OF VAAC>>

VOLCANO: TEST PSN: UNKNOWN

AREA: <<NAME OF VAAC>> VAAC AREA

SUMMIT ELEV: UNKNOWN ADVISORY NR: YYYY/nn INFO SOURCE: NIL

INFO SOURCE: NIL AVIATION COLOUR CODE: NIL

ERUPTION DETAILS: NIL OBS VA DTG: DD/GGggZ

OBS VA CLD: ASH NOT IDENTIFIABLE FROM SATELLITE DATA

FCST VA CLD +6 HR: DD/0800Z SFC/FL600 NO ASH EXP

FCST VA CLD +12 HR: DD/1400Z SFC/FL600 NO ASH EXP FCST VA CLD +18 HR: DD/2000Z SFC/FL600 NO ASH EXP

NXT ADVISORY: NO FURTHER ADVISORIES=

### 2. Format of TEST Tropical Cyclone Advisory

## TC ADVISORY

DTG: YYYYMMDD/0200Z TCAC: <<NAME OF TCAC>>

TC: TEST

NR: nn (actual number)

PSN: NIL MOV: NIL C: NIL

MAX WIND: NIL

FCST PSN +06HR: NIL

FCST MAX WIND +06HR: NIL

FCST PSN +12HR: NIL

FCST MAX WIND +12HR: NIL

FCST PSN +18HR: NIL

FCST MAX WIND +18HR: NIL

FCST PSN +24HR: NIL

FCST MAX WIND +24HR: NIL

NXT MSG: NIL=

#### 3. Format of TEST SIGMET for Volcanic Ash

WVXXii CCCC YYGGgg CCCC SIGMET Z99 VALID YYGGgg/YYGGgg CCCC— CCCC <<NAME>> FIR THIS IS A TEST SIGMET, PLEASE DISREGARD. TEST VA ADVISORY NUMBER xx RECEIVED AT YYGGggZ=

or

WVXXii CCCC YYGGgg
CCCC SIGMET Z99 VALID YYGGgg/YYGGgg CCCC—
CCCC <<NAME>> FIR THIS IS A TEST SIGMET, PLEASE DISREGARD.
TEST VA ADVISORY NOT RECIEVED=

### Examples:

WVJP31 RJTD 170205 RJJJ SIGMET Z99 VALID 170205/170215 RJTD-RJJJ FUKUOKA FIR THIS IS A TEST SIGMET, PLEASE DISREGARD. TEST VA ADVISORY NUMBER 1 RECEIVED AT 170200Z=

WVJP31 RJTD 170205 RJJJ SIGMET Z99 VALID 170205/170215 RJTD-RJJJ FUKUOKA FIR THIS IS A TEST SIGMET, PLEASE DISREGARD. TEST VA ADVISORY NOT RECEIVED=

4. Format of TEST SIGMET for Tropical Cyclone

WCXXii CCCC YYGGgg
CCCC SIGMET Z99 VALID YYGGgg/YYGGgg CCCC—
CCCC <<NAME>> FIR THIS IS A TEST SIGMET, PLEASE DISREGARD.
TEST TC ADVISORY NUMBER xx RECEIVED AT YYGGggZ=

WCXXii CCCC YYGGgg
CCCC SIGMET Z99 VALID YYGGgg/YYGGgg CCCC—
CCCC <<NAME>> FIR THIS IS A TEST SIGMET, PLEASE DISREGARD.
TEST TC ADVISORY NOT RECEIVED=

Example:

WCJP31 RJTD 100205 RJJJ SIGMET Z99 VALID 100205/100215 RJTD-RJJJ FUKUOKA FIR THIS IS A TEST SIGMET, PLEASE DISREGARD. TEST TC ADVISORY NUMBER 1 RECEIVER AT 180200Z=

WCJP31 RJTD 100205

RJJJ SIGMET Z99 VALID 100205/100215 RJTD-RJJJ FUKUOKA FIR THIS IS A TEST SIGMET, PLEASE DISREGARD. TEST TC ADVISORY NOT RECEVED=

5. Format of TEST SIGMET for other weather phenomena

WSXXii CCCC YYGGgg CCCC SIGMET Z99 VALID YYGGgg/YYGGgg CCCC— CCCC <<NAME>> FIR THIS IS A TEST SIGMET, PLEASE DISREGARD=

Example:

WSJP31 RJTD 240205 RJJJ SIGMET Z99 VALID 240205/240215 RJTD-RJJJ FUKUOKA FIR THIS IS A TEST SIGMET, PLEASE DISREGARD=

Tokyo

Name of RODB

#### **CHAPTER II**

#### SAMPLE TABLE TO USED BY REGIONAL OPMET DATA BANKS

```
Date of Test
                  2011/11/17
Target (VA or TC)
                  VA
VA Advisories (FV)
TTAAii CCCC YYGGgg
                        Received Time(UTC) Comments/Remarks
FVAK23
            PAWU 170159 01:59:29
FVAU01
            ADRM 170201 02:01:53
FVFE01
            RJTD 170200 02:00:09
FVPS01
            NZKL 170207 02:08:27
FVXX02
            LFPW 170202 02:02:41
            KNES 170200 02:02:01
FVXX25
VA SIGMET (WV)
TTAAii CCCC YYGGgg
                        MWO FIR
                                    Received Time(UTC)
                                                       Comments/Remarks
WVAK01
            PAWU 170200 PAWU PAZA 02:00:11
WVAU01
            ADRM 170201 YDRM YBBB 02:02:04
WVCI31
            RCTP 170205 RCTP RCAA 02:04:58
            ZBAA 170205 ZBAA ZBPE 02:05:26
WVCI33
            ZSSS 170205 ZSSS ZSHA 02:02:34
WVCI34
WVCI35
            ZJHK 170201 ZJHK ZJSA 02:03:34
WVCI36
            ZUUU 170205 ZUUU ZPKM 02:11:04
WVCI37
            ZLXY 170205 ZLXY ZLHW 02:07:44
            ZYTX 170205 ZYTX ZYSH 02:01:50
WVCI38
            ZWWW
                        170202 ZWWW
WVCI39
                                          ZWUQ 02:02:40
WVCI45
            ZHHH 170204 ZHHH ZHWH 02:08:52
WVFJ01
            NFFN 170000 NFFN NFFF 02:15:46
WVIN31
            VOMM170201 VOMMVOMF 02:09:57
WVJP31
            RJTD 170205 RJTD RJJJ
                                    02:06:24
            ZUUU 170206 ZUUU VDPP 02:12:23
WVKP31
WVLA31
            VLVT 170200 VLVT VLVT 02:01:03
            WMKK
                        170205 WMKK
                                          WBFC 02:04:28
WVMS31
WVPA01
            PHFO 170201 PHFO KZAK 02:02:09
            RPLL 170210 RPLL RPHI 02:08:43
WVPH31
            KKCI 170200 KKCI KZAK 02:00:11
WVPN01
WVRA31
            RUCH 170205 RUCH UIAA 02:08:01
WVRA31
            RUHB 170206 RUHB UHHH 02:07:57
WVRA31
            RUMG 170205 RUMG UHMM02:08:59
            RUPV 170200 RUPV UHMP 02:09:13
WVRA31
            RUSH 170205 RUSH UHSS 02:04:22
WVRA31
WVRA31
            RUVV 170202 RUVV UHWW
                                          02:03:13
WVRA32
            RUPV 170200 RUPV UHMA 02:06:01
WVRA32
            RUYK 170207 RUYK UELL 02:07:28
WVRA33
            RUHB 170202 RUHB UHBB 02:02:49
WVSR20
            WSSS 170205 WSSS WSJC 02:05:38
```

WVSS20	VHHH	170202	VHHH	VHHK	02:03:05
WVTH31	VTBS	170211	VTBS	VTBB	02:13:53
WVVS31	VVGL	170200	VVGL	VVNB	02:05:06
WVVS31	VVGL	170208	VVGL	VVTS	02:14:38

# ATTACHMENT C-1: MWO AFTN ADDRESSES

MWO,RODB,VAAC,TCAC AND ACC/FIC Location	ICAO location	AFTN Address /Adresse RSFTA		FIR/ACC SERVED	Confirmation Date/Date de confirmation	
	indicator	MWO/CVM	ACC/CCR	FIC/CIV	ICAO	
					location	
					indicator	_
1	2	3	4	5	6	7
ANGOLA	FNLU	FNLUYMYX	FNANZAZX	FNANZQZX	FNAN	02/05/2008
4 de Fevereiro	TTD GYT					10/02/2000
BOTSWANA	FBSK	<b>FBSKYMYX</b>	FBGRZRZK	FBGRZRZX	FBGR	18/03/2008
Gaborone/Sir Seretse Khama						
Int	IIDD 4	TIDD 4 373 43737	IIDD A ZOZV	IIDD A ZOZV	TIDD 4	
BURUNDI	HBBA	HBBAYMYX	HBBAZQZX	HBBAZQZX	HBBA	
BUNJUMBURA CHAD	FTTJ	FTTJYMYX	FTTTTOTY	FTTTZIZX	FTTT	15/04/2009. Fax N°
N'Djamena/Hassan Djamous	FIIJ	FIIJYMYA	FTTTZQZX FTTTZRZX	FTTTZFZX FTTTZFZX	FIII	15/04/2009. Fax N° 2009/000119/ASECNA/DEED/DEETT
International			FTTTZUZX	FTTTZQZX FTTTZQZX		2009/000119/ASECNA/DEED/DEE11
International			FTTTZFZX	FIIIZQZA		
CONGO	FCBB	FCBBYMYX	FCCCZQZX	FCCCZQZX	FCCC	15/04/2009. Fax N°
BRAZZAVILLE/Maya-Maya	TOBE	1 CDD 1 W1 1 X	FCCCZRZX	FCCCZFZX	1000	2009/000119/ASECNA/DEED/DEETT
			FCCCZUZX	FCCCZIZX		
			FCCCZFZX			
D.R. CONGO	FZAA	FZAAYMYX	FZAAZQZX	FZAAZQZX	FZAA	18/01/2008. Email from ASECNA HQ
KINSHASA/N'Djili						(Sougué)
ERITREA	HHAS	HHASYMYX	HHASZQZX	HHASZQZX	HHAA	
ASMARA						
ETHIOPIA	HAAB	HAABYMYX	HAAAZQZX	HAAZQZX	HAAA	07/03/2008
ADDIS ABABA/Bole Int						
GHANA	DGAA	<b>DGAAYMYX</b>	DGACZQZX	DGACZQZX	DGAC	24/12/2007. Email at 09:12 from Juati
ACCRA/Kotoka International						Ayilari-Naa
Airport						
KENYA	HKJK	HKJKYMYX	HKNAZQZX	HKNAZQZX	HKNA	10/03/2008
NAIROBI/Jomo Kenyatta						

LIBERIA	GLRB	GLRBYMYX	GLRBZQZX	GLRBZQZX	GLRB	
MONROVIA/Roberts						
International Airport						
MADAGASCAR	FMMI	FMMIYMYX	<b>FMMIZTZX</b>	FMMIZQZX	FMMM	14/03/2008
ANTANANARIVO/Ivato						
MALAWI	FWKI	FWKIYMYX	<b>FWLLZQZX</b>	FWLLZQZX	FWLL	
LILONGWE/Kamuzu Int.						
MAURITIUS	FIMP	FIMPYMYX	<b>FIMMZQZX</b>	FIMMZQZX	FIMM	17/03/2008
MAURITIUS/Seewoosagur						
Ramgoolam Int.						
MOZAMBIQUE	FQMA	<b>FQMAYMYX</b>	<b>FQBEZQZX</b>	FQBEZIZX	FQBE	07/03/2008
MAPUTO/Maputo Int						
NAMIBIA	FYWH	FYWHYMYX	<b>FYNMZQZX</b>	FYNMZQZX	FYNM	06/03/2008
WINDHOEK/Hosea Kutako						
NIGER	DRRN	DRRNYMYX	DRRRZQZX	DRRRZIZX	DRRR	15/04/2009. Fax N°
NIAMEY/Diori Hmani			DRRRZRZX	DRRRZQZX		2009/000119/ASECNA/DEED/DEETT
International Airport			DRRRZUZX	DRRRZFZX		
			DRRRZFZX			
NIGERIA	DNKN	DNKNYMYX	DNKNZQZX	DNKNZQZX	DNKK	07/01/2008. Email at 14:08 from
KANO/Mallam Aminu Kano						Rahim Adewara
International Airport						
RWANDA	HRYR	HRYRYMYX	HRYRZQZX	HRYRZQZX	HRYR	
KIGALI/Gregoire Kayibanda						
SENEGAL	GOOY	GOOYYMYX	GOOOZQZX	GOOOZIZX	GOOO	15/04/2009. Fax N°
DAKAR/ Leopold Sedar			GOOOZRZX	GOOOZFZX		2009/000119/ASECNA/DEED/DEETT
Sengor			GOOOZUZX	GOOOZQZX		
			GOOOZFZX	GOOOZOZX		
SEYCHELLES	FSIA	FSIAYMYX	<b>FSSSZQZX</b>	FSSSZQZX	FSSS	06/03/2008
MAHE/Seychelles Intl.						
SOMALIA	HCMM	HCMMYMYX	HCSMZQZX	HCSMZQZX	HCSM	
MOGADISHU/Mogadishu						
SOUTH AFRICA	FAOR	FAPRYMYX	<b>FAJAZQZZ</b>	FAJAZQZZ	FAJA	26/09/2013
JOHANNESBURG/O.R.					FACA	
Tambo Int					FAJO	
SUDAN	HSSS	HSSSYMYX	HSSSZQZX	HSSSZQZX	HSSS	

KHARTOUM						
TUNISIA	DTTA	DTTAYMYX	DTTCRZX	DTTCZRZX	DTTC	24/04/2009. Fax N° 01391 du 27 avril
TUNIS/Carthage						2009
UGANDA	HUEN	HUENYMYX	HUECZQZX	HUECZQZX	HUEC	
ENTEBBE/Entebbe Int						
	HTDA	HTDAYMYX	HTDCZQZX	HTDCZQZX	HTDC	
ZAMBIA	FLKK	FLKKYMYX	<b>FLFIZQZX</b>	<b>FLFIZQZX</b>	FLFI	25/03/2008
LUSAKA/Kenneth Kaunda						
ZIMBABWE	FVHA	<b>FVHAYMYX</b>	<b>FVHAZQZX</b>	<b>FVHAZQZX</b>	FVHA	
HARARE/Harare						
RODB/BRDO Dakar		GOOYYZYZ	GOOYYZYZ	GOOYYZYZ		15/04/2009. N°
DAKAR/Leopold Sedar						2009/000119/ASECNA/DEED/DEETT
Sengor						
RODB/ Pretoria RODB		<b>FAPRYMYX</b>	<b>FAPRYMYX</b>	<b>FAPRYMYX</b>		
Pretoria						
VAAC		LFPWYMYX				
Toulouse ,France						
TCAC		<b>FMEEYMYX</b>	<b>FMEEYAYX</b>	<b>FMEEYAYX</b>	FMEE	
La Reunion, France						

# ATTACHMENT C-2: SIGMET TEST FOCAL POINTS

(It was not developed; we may use OPMET/AMBEX focal points)

## OPMET FOCAL POINTS/LISTE DES POINTS DE CONTACT

(Updated July/Mise à jour 2013)

	State/Etat/ Organisation	Name/Nom et Prénom	Address/Adresse	E-mail	Fax	Telephone
1	Cameroon	ABONDO Cyrille	Chef de Service de la Météorologie Aéronautique	abondocyrille@yahoo.com	+237 22 30 33 62	+ 237 22 30 30 90
2	Congo OLEMBE Alexis Laurence		B.P. 218 Brazzaville Aéroport CONGO	aolembe@yahoo.fr	+242 282 00 51	+242 972 16 77 / +242 411 48 95
4	Ethiopia					
5	Kenya	Winstone Gicheru	Kenya Civil Aviation Authority, Box 30163 Nairobi	Wgicheru @kcaa.or.ke	+25420822300	+254 20 827470-5
6	France Patrick SIMON		Météo-France, DSI/D/MSI, 42 avenue Coriolis, 31057 Toulouse cedex, FRANCE	Patrick.simon@meteo.fr	+261 202 258 115	+ 261 33 12 108 05 10 Morocco
7	Liberia					
8	Madagascar	RAKOTONDRIANA Jérôme	Direction Générale de la Météo, BP 1254 Antananarivo	madagascarmto@asecna.or g; jerome@asecna.mg	+261 202 258 115	+ 261 33 12 108 05
		RABENASOLO Mamitiana Alain	B.P. 46 Ivato Aéroport MADAGASCAR	mamyalain6@yahoo.fr	+261 20 22 581 15	+261 3410 034 54

9	Niger	YERIMA Ladan	B.P. 1096 Niamey Aéroport	E-mail:	+227 20 73 55 12	+227 94 85 22 27
			NIGER	yeriladan@yahoo.fr	+227 20 73 33 12	+221 )+ 63 22 21
10	Nigeria	IKEKHUA O. Felix Mrs. M. O. Iso	NIMET	felix_ikekhua@yahoo.com maryottuiso@yahoo.com	+234 9 4130710 +234 9 4130711	+234 1 477 16 62 +234 9 4130709 + 234 9 4130710
11	Senegal	DIEME Saïdou	ASECNA Sénégal	saidoudieme@yahoo.fr	+221 33 820 06 00	+221 33 869 22 03
	(Rapporteur)		B.P. 8132 Dakar Aéroport Yoff	saidoudieme@yahoo.fr	+221 33 820 02 72/ +221 33 820 06 00	: +221 77 652 53 87
12	South Africa	Albert Moloto	SENEGAL South African Weather	albert.moloto@weathersa.c		+27 11 390 9333
12	South Africa	Albert Moloto	Service Service	o.za		+27 11 390 9333
13	United Kingdom (RU)					
14	ASECNA	NGOUAKA Dieudonné	ASECNA DG BP 3144 Dakar, Sénégal	ngouakadie@asecna.org	+221 33 8234654	+221 33 8695714
15	IATA					
16	Dakar RODB	DI EME Saïdou	ASECNA Sénégal	saidoudieme@yahoo.fr	+221 33 820 06 00	+221 33 869 22 03
17	Pretoria RODB	Albert Moloto	South African Weather Service	albert.moloto@weathersa.c		+27 11 390 9333
17	WMO/OMM	Mr Scylla Siliayo,	WMO Scientific Officer, Aeronautical Meteorological Division Weather and Disaster Risk Reduction Services Department	ssillavo@wmo	+ 41.22.730.81.28	: + 41.22.730.84.08
18	EUR DMG	Patrick SIMON	Météo-France, DSI/D/MSI, 42 avenue Coriolis, 31057 Toulouse cedex, FRANCE	Patrick.simon@meteo.fr	+261 202 258 115	+ 261 33 12 108 05 10 Morocco
19	IROG Toulouse	Patrick SIMON	Météo-France, DSI/D/MSI, 42 avenue Coriolis, 31057 Toulouse cedex, FRANCE	Patrick.simon@meteo.fr	+261 202 258 115	+ 261 33 12 108 05 10 Morocco
20	ASIA/PAC/M TSF					