Key Potential Operational Effects from 5G on Radio Altimeter

Regional preparations for WRC-23 – ATU

Claude Pichavant, Executive Expert Com, Nav, Surv 22 April 2022



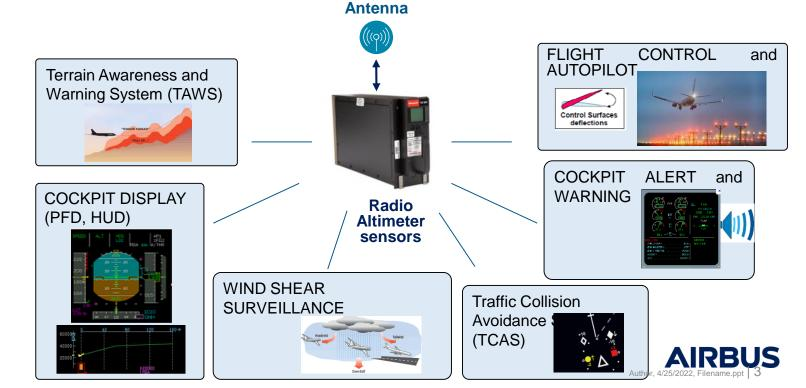
Agenda & Acknowledgements

- The Problem & Impacts
- 5G and Radio Altimeter Band
- Context & Technical concern
- AMOC process V1, V2 & V3
- Conclusion & Way Forward

Acknowledgements to Airbus teams from Engineering, Flight Ops, Certification, Support & Programs, in particular, Capucine Amielh, Patrick Heins, Laurent Azoulai & Jean-Luc Robin who have contributed to this presentation

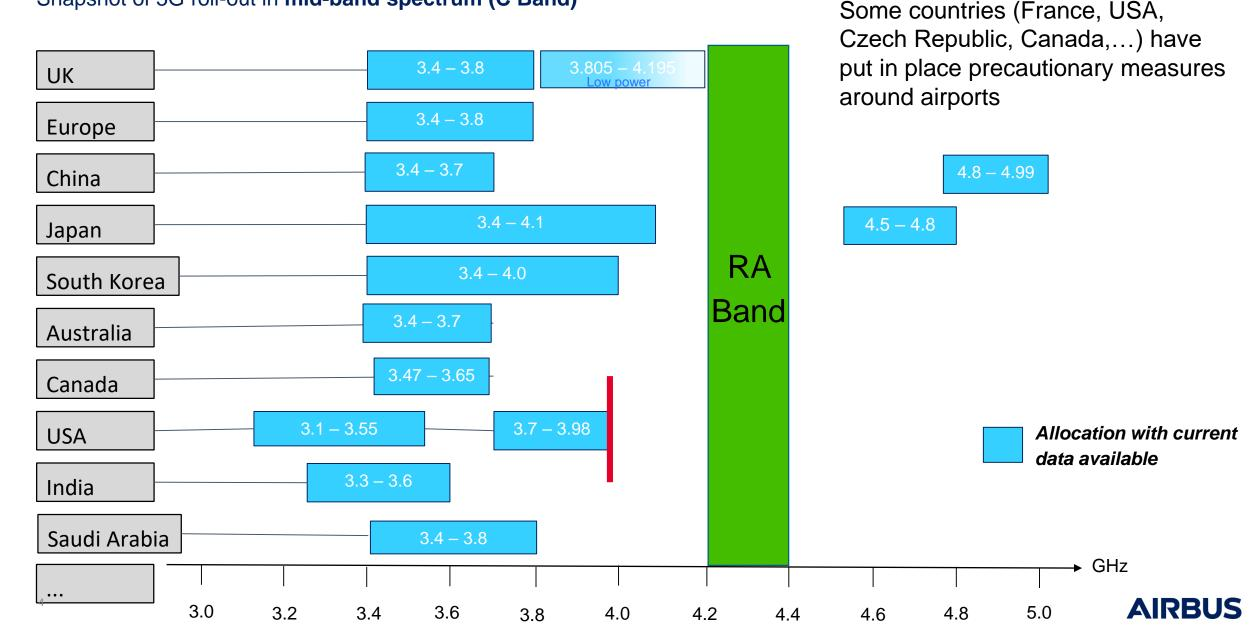
The Problem and Impacts

- Governments all over the world are considering (or have considered) allowing 5G cellular systems to operate in parts of the frequency ranges 3.4 - 4.2 GHz and 4.4 - 4.9 GHz (adjacent to the band used by radio altimeters from 4.2 - 4.4 GHz.)
- Based on the Radio Technical Commission for Aeronautics (RTCA) Paper No. 274-20/PMC-2073, the 5G midband emissions may interfere with the Radio Altimeters.
- Impacted aircraft potentially include commercial aircraft, military aircraft, helicopters and larger GA & UAS aircraft with radio altimeters
- Some altimeters appear to be vulnerable to high power cellular systems.
- New Radio Altimeter standards are being developed to sustain planned 5G environment.
- The level of the problem can be different depending on the platform and integration /architectures.

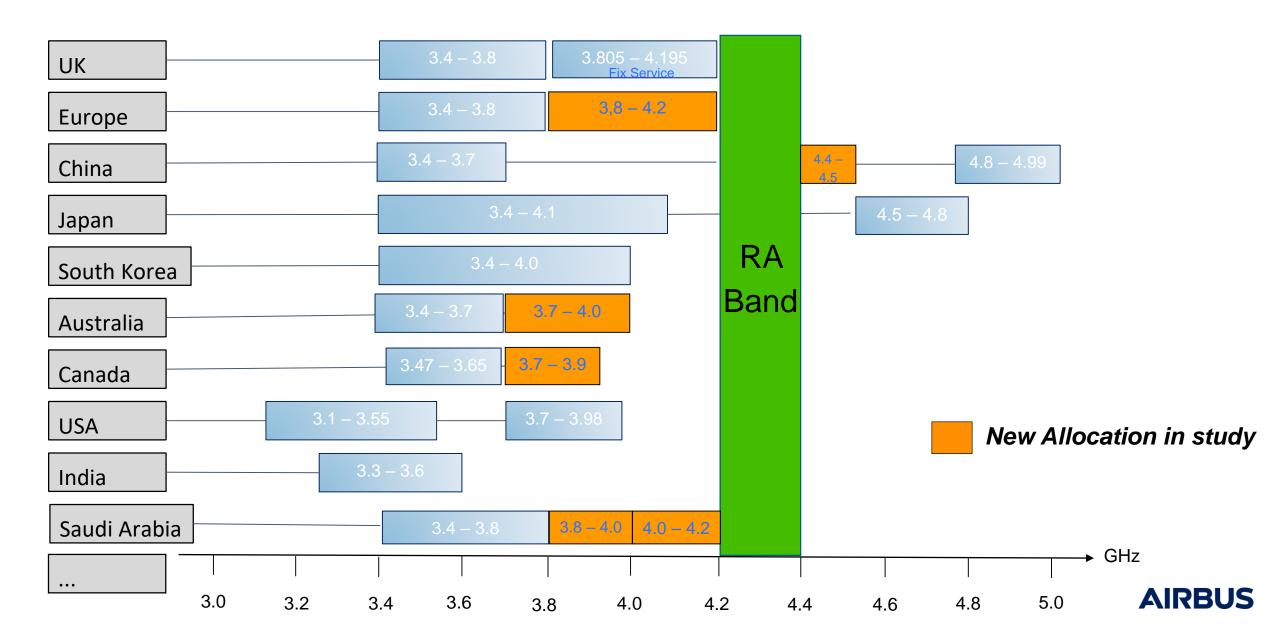


5G and Radio Altimeter band

Snapshot of 5G roll-out in mid-band spectrum (C Band)



Future 5G roll-out in study



Context and Technical concern

Power

Fundamental Satellite signals are filtered by RA

Fundamental Terrestrial 5G energy not filtered by all RA models

3700 filters Power **5G Terrestrial** emission Radar Typical RA filters Altimeter tolerance Mask* ► MHz 3700 3980 4200 4400 Air Transport RA receivers have not been designed to support such level of terrestrial interferences in its adjacent band (previously allocated to Fixed Satellites Services) even though they are fully compliant with **applicable** regulations

Fixed Satellite emission

Radar

Altimeter

4400

4200

Typical RA filters

tolerance Mask*

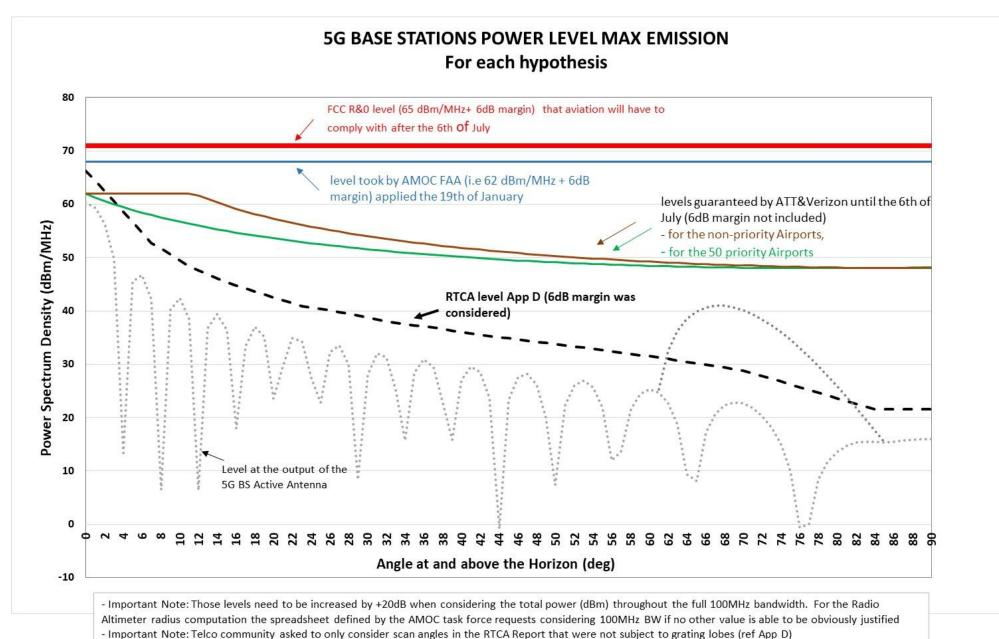
► MHz

*To ease understanding: Not to scale and not representative to current

[Airbus Amber]

AIRBUS

Context and Technical concern in US



[Airbus Amber]

AIRBUS

7

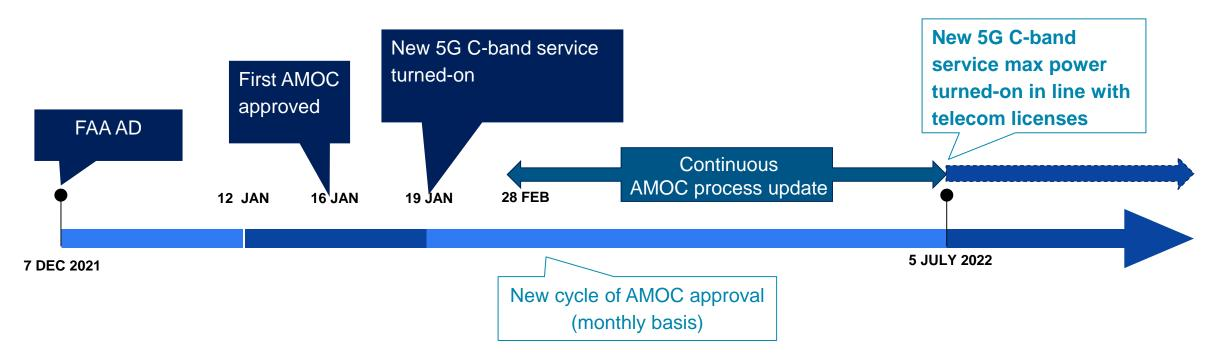
AMOC (Alternative Means Of Compliance) Process raised by FAA

[Airbus Amber]

- AD 2021-23-12 Issued December 7, 2021 with an effective date January 4, 2022, prohibits certain types of approaches in areas of 5G C-band interference as identified by NOTAMs
- AMOC process refers to Radio Altimeter performance metrics based on standardized test parameters to define a protection radius per RA model without interferences
- Aircraft Manufacturers have submitted AMOCs based on:
 - -Level taken by FAA (62 dBm/MHz + 6 dB margin)
 - -Each RA suppliers technical parameters defined to compute the minimum radius
 - FAA tool (including all 5G NOTAMs) evaluate Airplanes/RA combination eligible for an AMOC approval per runway based on radius and base station locations
- Airports/Runways clearance is then provided by the FAA
- An AMOC Approval per Airport/Runways is composed of :
 - An introduction Letter stating the RA Supplier/associated Part Number(s) combined with associated aircraft types, for which the AMOC is applicable. This Letter mentions an expiry Date.
- An appendix providing a 5G Cleared Airport/Runways List for given RA Part Number(s) and Aircraft ⁸ type(s)

AMOC Process in force in the United States

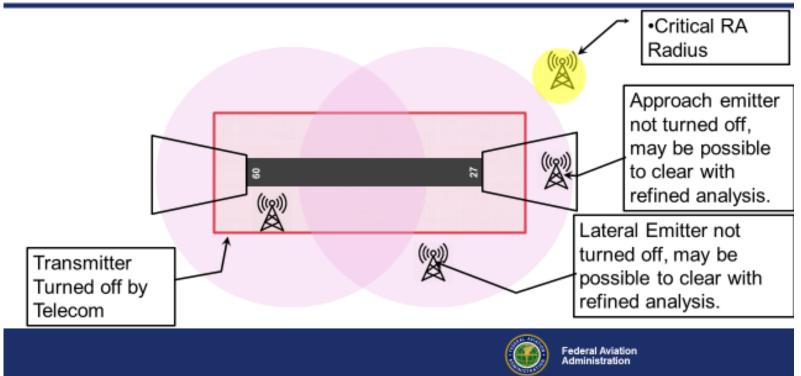
AMOC Task Force is composed of FAA, Airframers, RA Suppliers, Telecom operators



AIRBUS

[Airbus Amber]







FAA protection surfaces as per February 2022 (with AMOC V2)

Performance Buffer **Fixed Radius Method** 5G base station in this zone and radiating in the AMOC V2 exclusion zone shall be turned off AMOC FAA: 62 dBm/MHz + 6dB margin Runway Safety Zone No 5G base station allowed in this area FAA value 2 NM or 3.7 km Runway 0.625 NM or 1.1575 km BS radiation coverage Half Runway at full power Derived from FAR Part 77 Surfaces

[Airbus Amber]

FAA protection surfaces as per end March 2022 (with AMOC V3)

Performance Buffer Variable Radius Method 5G base station in this zone and radiating in the AMOC V3 exclusion zone shall be turned off AMOC FAA: 62 dBm/MHz + 6dB margin **Realistic parametric model** RA sensitivity characteristics Runway Safety Zone RA antenna pattern **Terrain elevation** No 5G base station allowed in this area Base station altitude FAA value 2 NM or 3.7 km Runway 0.625 NM or 1.1575 km BS radiation coverage Half Runway at full power Derived from FAR Part 77 Surfaces

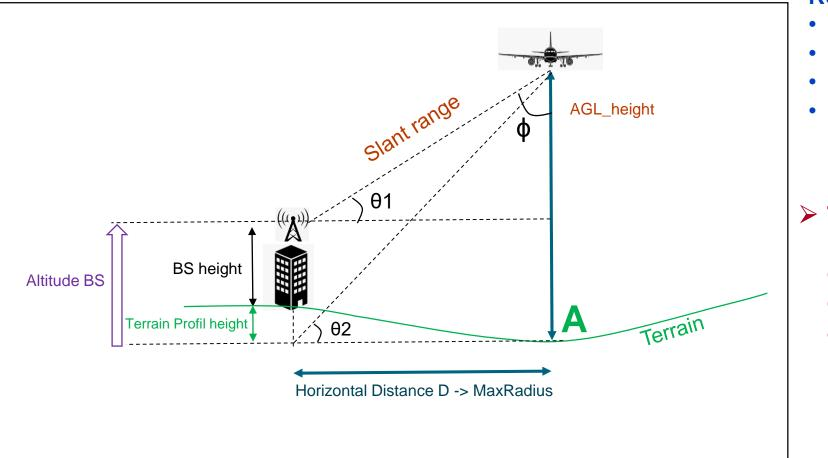
AMOC V3 "Variable Radius Method" will : - clear more runways whatever Aircraft/RA couple - allow more 5G base stations deployment

AIRBUS

[Airbus Amber]

FAA Variable Radius Method or AMOC V3

- Above Ground Level height [0....1000ft], independent from the operation and from the vertical trajectory
- Horizontal Distance D between the Base Station and the aircraft [0...max]
 >> MaxRadius = maximum D amongst all AGL heights with worse Altitude BS
- Altitude Base Station [0..500ft]



Realistic parametric model

- RA sensitivity characteristics
- RA antenna pattern
- Terrain elevation
- Base station altitude and exact location
- This approach will allow more 5G base stations deployment and clearance of runways whatever aircraft/RA couple



RTCA/EUROCAE status about **RA MOPS**

Currently published standards:

- RTCA DO-155, "Minimum Performance Standards Airborne Low-Range Radar Altimeters", published November 1, 1974
- EUROCAE ED-30, "Minimum Performance Specification for Airborne Low Range Radio (Radar) Altimeter Equipment", published March 1980

Existing Radio Altimeter Standards Do not address 5G/C-Band RF Interference



RTCA/EUROCAE status about **RA MOPS**

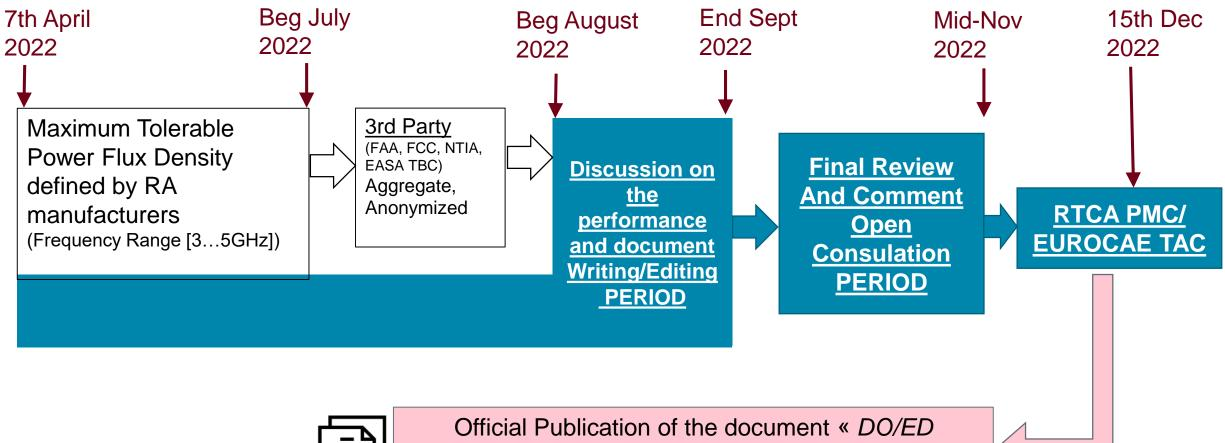
Radio Altimeter RTCA Special Committee SC-239 and EUROCAE Working Group WG-119 are working jointly to address minimum performance requirements for radio altimeters when subjected to RF interferences.

Original work plan was to completely re-write the MOPS document (including the addition of new RF interference requirements and test procedures) and to release the entire DO-155A/ED-30A MOPS update by Dec. 2022.

Since the immediate need by industry and regulators are the RF interference requirements & associated tests, the work plan has been revised to first release a new DO-XXX/ED-XXX document "Technical Standard on RF Interference Environment for Radar Altimeters" in Dec. 2022, followed by the DO-155A/ED-30A MOPS revision in Dec. 2023.



RTCA/EUROCAE SC-239/WG-119 Committee DO-XXX/ED-XXX Plan and Schedule for Long Term (RA)



Official Publication of the document « DO/ED Technical Standard on RF Interference Environment for Radar Altimeters"

> PMC: Program Management Committee TAC: Technical Advisory Committee



[Airbus Amber]

RTCA/EUROCAE Spectrum Guidance Committee

New joint RTCA Special Committee SC-242 and EUROCAE Working Group WG-124 has been initiated

- The WG is intended to provide guidance to ensure that the radio frequency characteristics of aeronautical Communications, Navigation and Surveillance systems use the spectrum efficiently while respecting the necessary safety margins.
- The guidance is intended to facilitate any future evaluation of compatibility with other systems and ensure that the usage of the allocated spectrum is as efficient as possible, fully taking into account the specificities of aeronautical CNS systems. The deliverables are envisaged to be referenced by EASA, FAA, other CAAs, ICAO, and national/international spectrum regulators, as appropriate, in guidance material for aviation systems.



ICAO letters

- ICAO Letter 25 March 2021, "Potential Safety Concerns Regarding Interference to Radio Altimeters"
 - Requested ICAO member States to "Consider as a priority, public and aviation safety when deciding how to enable cellular broadband/5G services in radio frequency bands near the bands used by radio altimeters"
- ICAO NAM/CAR/SAM Letter 25 January 2022 "Potential Safety Concerns Regarding Interference to Radio Altimeters
 - States were "urged to carry out evaluations of their operations, especially at international airports, to assess the impact that the implementation of 5G technology may have on operational safety"



ICAO HLCC outcome

Recommendation 5/5 from ICAO HLCC 2021

Recommendation 5/5 — Mitigating the risk of 5G implementation to safety-critical radio altimeter functions

That States:

- a) consider, as a priority, public and aviation safety when deciding how to enable cellular broadband/5G services;
- b) consult with aviation safety regulators, subject matter experts and airspace users, to provide all necessary considerations and regulatory measures to ensure that incumbent aviation systems and services are free from harmful interference; and

That ICAO:

c) continue coordinated aviation efforts, particularly at the International Telecommunication Union (ITU), to protect radio frequency spectrum used by aeronautical safety systems.

Take all practicable and necessary measures to ensure that mid-band 5G unwanted emissions will not cause harmful interference to Radio Altimeters and improve transparent data sharing between Telecom Operators & Manufacturers and Aviation Industry to safely co-exist in the future



Way forward

The introduction of 5G telecommunications networks across the world may introduce new threats towards the aviation sector and flight safety, nevertheless Airframe OEM's support 5G and its deployment.

Common objective is to ensure the continuous safe operations of airplanes in assessing & addressing potential interference between the 5G networks and aircraft systems, while allowing future 5G deployment including supporting aviation industry, once potential risks are mitigated.

Continuing activity with all stakeholders to address worldwide 5G levels threat.

Airbus continue to support airworthiness authorities and provide updates to airlines/ customers.

Airbus Amber



Conclusion

Fortunately, as of today, no misbehavior on RA due to 5G interference has been reported on the Airbus fleet worldwide.

Long Term:

- In addition to RTCA/EUROCAE committee activity to develop new Radar Altimeter Minimum Operational Performance Standards (MOPS) to cope with worldwide future Radio Frequency environment, it is also necessary to identify robustness need increase for radio receivers (Satcom, GNSS, DME, ILS...)

- RF environment becomes more and more constraining for Aviation CNS systems, Spectrum is a scarce resource, various actions are launched in different worldwide forums to prepare the future of aviation and anticipate design changes.

Airbus Amber

Thank you

This document and all information contained herein is the sole property of Airbus. No intellectual property rights are granted by the delivery of this document or the disclosure of its content. This document shall not be reproduced or disclosed to a third party without the expressed written consent of Airbus. This document and its content shall not be used for any purpose other than that for which it is supplied. Airbus, it's logo and product names are registered trademarks.

